

CITY of NOVI CITY COUNCIL

Agenda Item C October 28, 2013

SUBJECT: Approval of the request of Robertson Charneth Fen LLC for JSP 13-51 Charneth Fen Revised Preliminary Site Plan with PD-1 Option and Special Land Use Permit. The property is located in Section 10 of the City on the south side of 12 ½ Mile Road, west of Novi Road in the RM-1, Low Density Low-Rise Multiple-Family Residential District and totals 4.66 acres. The applicant is proposing an altered footprint and slightly altered layout for the site along with revised elevations and floor plans to complete the development of the site.

SUBMITTING DEPARTMENT: Community Development Department - Planning

CITY MANAGER APPROVAL:

BACKGROUND INFORMATION:

The petitioner is proposing to alter the previously approved site plan and unit style for Charneth Fen attached condominiums. The Preliminary Site Plan was originally approved by the City Council on October 6, 2003. The plans were stamped approved on August 13, 2004. The previous developer had mostly completed the construction of the site infrastructure and roadways and had also completed one building (five units) of the previously approved 27-unit plan before the site was acquired by the bank.

The new developer of the site has proposed a total of 25 units (including the five already constructed) using altered building footprints and slightly altered site layout (using the previously constructed roadway) along with revised elevations and floor plans. All staff and consultant review letters are recommending approval of the revised plan.

The originally approved plans and the updated plans have both utilized the Planned Development, PD-1 Option. There are several factors noted in the planning review letter the City Council should consider as part of their review. The PD-1 Option also allows the City Council to grant deviations from the Zoning Ordinance standards subject to the findings in Section 2404.5 which are also included in the planning review letter.

The applicant has requested (and staff supports) deviations for the following deficiencies:

- Deficient front yard building setback (75 feet required and 64 feet provided)
- Deficient front yard parking setback (75 feet required and 65 feet provided)
- Deviation from required building orientation (45° required, 90° and 180° provided)
- · Deviation to allow driveways to abut residential units
- Section 9 façade waiver for the underage of brick on the front and rear facades

Staff's opinion is that the front yard building setback is sufficient in this case, as the previous plan was approved with a greater, 25 foot building setback variance (as measured from the statutory right of way). The front yard parking space setback is also less than previously required.

Public Hearing and Planning Commission Recommendation

The public hearing for the request was held by the Planning Commission on October 9, 2013. At that meeting, the <u>Planning Commission recommended approval</u> of the revised Special Land Use Permit and revised Preliminary Site Plan with PD-1 Option. Relevant draft minutes from the Planning Commission meeting are attached.

City Council Action

The <u>City Council is asked to approve the revised Special Land Use Permit and revised Preliminary Site Plan with PD-1 Option in the following **two-part motion**.</u>

RECOMMENDED ACTION:

Part 1:

<u>Approval</u> of the request of Robertson Charneth Fen LLC for a <u>Revised Special Land Use Permit</u> for JSP 13-51 based on the following findings:

Relative to other feasible uses of the site:

- The proposed use will not cause any detrimental impact on existing thoroughfares, as indicated in the traffic review letter;
- Subject to satisfying the requirements in the engineering review letter the proposed
 use will not cause any detrimental impact on the capabilities of public services and
 facilities because the plan adequately addresses and provides for water and
 sanitary sewer service and management of stormwater volumes;
- The proposed use is compatible with the natural features and characteristics of the land, as no new impacts to natural features are proposed;
- The proposed use is compatible with adjacent uses of land, as indicated in the staff and consultant review letters;
- The proposed use is consistent with the goals, objectives and recommendations of the City's Master Plan for Land Use;
- The proposed use will promote the use of land in a socially and economically desirable manner;
- The proposed use is listed among the provision of uses requiring special land use review as set forth in the various zoning districts of this Ordinance, and is in harmony with the purposes and conforms to the applicable site design regulations of the zoning district in which it is located.

This motion is made because the plan is otherwise in compliance with Article 6, Article 24 and Article 25 of the Zoning Ordinance and all other applicable provisions of the Ordinance.

Part 2:

<u>Approval</u> of the request of Robertson Charneth Fen LLC for a <u>Revised Preliminary Site Plan with a PD-1 Option and Section 9 façade waiver,</u> based on and subject to the following:

- a. City Council finding that the standards of Section 2404.4.A of the Zoning Ordinance are adequately addressed, as identified in the planning review letter;
- b. Approval of an ordinance deviation for the deficient front yard building setback (75 feet required, 64 feet provided);
- c. Approval of an ordinance deviation for the deficient front yard parking setback (75 feet required, 65 feet provided);
- d. Approval of an ordinance deviation for the proposed building orientation (45° required, 90° and 180° provided);
- e. Approval of an ordinance deviation to allow driveways to abut residential units;

- f. Section 9 façade waiver for the underage of brick on the front and rear facades as:
 - The request is for a comparatively small deviation in the percentage of brick from the minimum amount required by the façade chart which is not significant when taken within the overall context of the design;
 - The proposed facades represent an enhancement in the overall composition and aesthetic quality as compared to the existing structures; and
 - The request is generally in keeping with the intent and purpose of Section 2520;
- g. Applicant providing a materials sample board that demonstrates that the proposed colors will be harmonious with the existing building;
- h. The findings of compliance with Ordinance standards in the staff and consultant review letters and the conditions and items listed in those letters being addressed on the next plan submittal.

This motion is made because the plan is otherwise in compliance with Article 6, Article 24 and Article 25 of the Zoning Ordinance and all other applicable provisions of the Ordinance.

	1	2	Υ	N
Mayor Gatt				
Mayor Pro Tem Staudt				
Council Member Casey				
Council Member Fischer				

	1	2	Y	N
Council Member Margolis				
Council Member Mutch				
Council Member Wrobel				

MAPS
Location
Zoning
Future Land Use
Natural Features



Map Author: Kristen Kapelanski Date: 09-30-13 Project: Charneth Fen JSP13-51 Version #: 1.0

MAP INTERPRETATION NOTICE

toop intermation depicted is not intensed to replace its substitute to any official or primary source. This night was intended to meet National Map Accuracy Standards and use the most recent, accurate sources available to the people of the City of Novi Boundary measurements and area calculations are approximate and should not be constitued as survey measurements performed by a licensed Microgan Surveyu as defined in Microgan Public Act 133 of 1970 as amended. Pleased contact the City GIS Minrager to sentime source and accuracy information related to the most processing source and accuracy information related to the most sentime source and accuracy information related to the sentimes. Map Legend

Subject Property





City of Novi

Community Development 45175 W Ten Mile Rd Novi, MI 48375 cityofnovi.org

Fee

45 90 180 270

1 inch = 239 fee

CHARNETH FEN PHOTOS OF EXISTING BUILDING



Charneth Fen Existing Building - Front



Charneth Fen Existing Building - Back







Project: Charneth Fen JSP13-51 Version #: 1.0

Subject Property



Wetlands



Woodlands

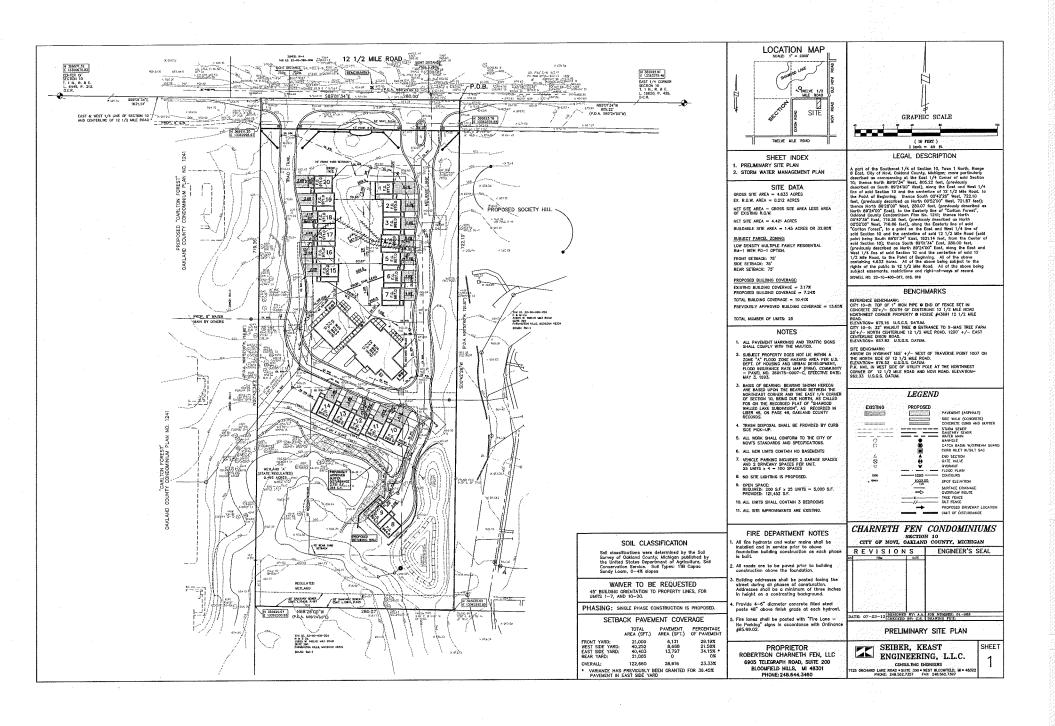




City of Novi
Planning Division
Community Development
45175 W Ten Mile Rd
Novi, MI 48375
cityofnovi.org

SITE PLAN AND BUILDING ELEVATION

(FULL SITE PLAN PACKET PROVIDED SEPARATELY)





RIGHT SIDE ELEVATION



REAR ELEVATION



LEFT SIDE ELEVATION

SCALE: 1/4"=1"-0"



FRONT ELEVATION

SCALE: 1/4"=1"-0"

SCALE: 1/4"+1"-0"



Planning • Interior Design N 2445 Franklin Road Bloomfield Hills, MI 48302 248•334•5000 Architecture Associates, P.C. + Bogaerts 7. Alexander

09-24-02 09-24-02

REVISIONS 09-22-0-97

R-8

PAGE MANUAL PROPERTY AND PROTHERS ELEVATIONS OF AN AUTHOR PROPERTY FOR AUTHOR PROPERTY

PLANNING COMMISSION MINUTES – EXCERPT October 9, 2013



PLANNING COMMISSION MINUTES

CITY OF NOVI Regular Meeting

October 9, 2013 7:00 PM

Council Chambers | Novi Civic Center | 45175 W. Ten Mile (248) 347-0475

CALL TO ORDER

The meeting was called to order at or about 7:00 PM.

ROLL CALL

Present: Member Baratta, Member Giacopetti, Member Greco, Chair Pehrson, Member Zuchlewski

Absent: Member Lynch

Also Present: Barbara McBeth, Deputy Director of Community Development; Kristen Kapelanski, Planner; Sara Roediger, Planner; Gary Dovre, City Attorney; Dave Beschke, Landscape Architect; Adam Wayne,

Staff Engineer, Doug Necci, Façade Consultant.

PLEDGE OF ALLEGIANCE

Member Giacopetti led the meeting attendees in the recitation of the Pledge of Allegiance.

APPROVAL OF AGENDA

Moved by Member Greco, seconded by Member Anthony:

VOICE VOTE ON THE AGENDA APPROVAL MOTION MADE BY MEMBER GRECO AND SECONDED BY MEMBER ANTHONY:

Motion to approve the October 9, 2013 Planning Commission Agenda. Motion carried 6-0.

PUBLIC HEARINGS

1. CHARNETH FEN, JSP13-51

Public Hearing at the request of Robertson Charneth Fen LLC for Planning Commission's recommendation to the City Council of a Revised Preliminary Site Plan with a PD-1 Option and Revised Special Land Use Permit approval. The subject property is 4.66 acres in Section 10 of the City of Novi and located on the south side of 12 ½ Mile Road, west of Novi Road in the RM-1, Low Density, Low-Rise Multiple-Family District. The applicant is proposing an altered footprint and slightly altered layout for the site along with revised elevations and floor plans.

Planner Kapelanski said the applicant is proposing to alter the previously approved site plan and unit style for Charneth Fen, an attached condominium development. One building along with the site infrastructure of the previously approved plan was constructed and a new developer has bought the rights to develop the remaining units. To the north of the property is Bolingbroke Estates, to the south and east is Society Hill (an unfinished development) and to the west is Carlton Forest. The subject property is currently zoned RM-1, Low Density, Low-Rise Multiple-Family Residential with RM-1 zoning to the east, west and south and R-1 zoning to the north. The future land use map indicates Planned Development Option 1 uses for the site and properties to the south, east and west with single family uses planned to the north. There are both woodlands and wetlands on the site but no additional impacts to those features are planned.

As previously noted, the infrastructure for this site, along with one building, is already in place and natural features impacts have been permitted and completed. The new developer of the site wishes to finish the construction with a different unit footprint and unit style. This site was approved using the PD-1, Planned Development Option. There are several factors outlined in the planning review letter for both the Planning Commission and City Council to consider in their recommendation and approval of the proposed changes. Additionally, any developments utilizing the PD options are required to seek Special Land Use Permit approval in addition to site plan approval and the Planning Commission is asked to

make a recommendation on the Special Land Use Permit as well. The planning review recommends approval noting several ordinance deviations have been requested for the deficient front yard building and parking setbacks, the proposed building orientation and to allow driveways to abut residential units. All of these are supported by staff. The landscape review recommends approval noting a waiver would be needed for the lack of street trees. Staff does not support this waiver. The façade review recommends approval noting a Section 9 façade waiver is required for the underage of brick and is supported contingent on the applicant providing a sample board demonstrating harmonious color selections. The engineering, traffic and fire reviews all recommend approval noting items to be addressed on the next submittal.

Jim Clark of Robinson Brothers, said he had supplied a letter to the Planning Division in response to the staff comments. We don't have any issue with making all the recommended changes. The one discrepancy from my engineers standpoint is he advised that the reason the buildings are not setback 75 feet from the future right-of-way is because you're not allowed to ask for a setback for a future right-of-way; you can only ask for a setback for an existing right-of-way. We can move the building on the west side of the property closer to the existing structure and meet the 75-foot setback from the future right-of-way. It is a natural beauty road and it seems unlikely that the 75 feet would come into play as a half right-of-way.

Mr. Clark did meet with the Society Hill representatives and I reached out with an email to the neighborhood associations to the west but didn't meet with them nor the neighbors to the north. None of them were opposed to the development and they would like to see something finished. It's in a terrible state of disrepair at this point in time. We've prefunded the association and we would propose to make the new units part of the existing association. They haven't been filing association reports or financials because they were just five units, but we'd bring the whole thing back into compliance. From a pricing standpoint, the units will approximate what all the existing owners paid. Most of the owners bought from the bottom of the bottom. So although those units are substantially larger, we would not be depreciating their property values with these new units which we hope to price in the low to mid \$200,000 range. We'd like to not do street trees. We'd like an allowance to not do the street trees where we have the front entry garages which is one of the requested changes. If we need to meet all the street trees, it's heavily landscaped as it is, we'll put more landscaping in there. With a small association, it's a bia obligation for a lot of landscaping and it's a well screened site. And the last thing I'll say is the building orientation as it was approved, sets the front of buildings to the back of buildings. Because the existing road pattern is already there, we're hoping to use the existing road pattern and create that landscaped courtyard, garden area between the buildings which would provide a visual landscaped greenbelt for the people in the existing residence as opposed to putting another building on a 45 degree angle and it would substantially increase the amount of roads and impervious surface and would end up costing us more.

There was no correspondence and no one from the audience wished to speak. Chair Pehrson closed the public hearing.

Member Greco said with respect to the waiver for the street trees that there are looking for, that's one of the things that I had concerns about since the staff has concerns. As far as what he was indicating as far as the landscape and using the roads and the frontage of the garages. Does that make sense or should they be including the required trees?

Landscape Architect Beschke said what he stated is absolutely true. There's a lot of landscape on this site. There's a nice brick wall feature up at the front and it's heavily landscaped. The only reference that I was making was to the ring road. It's a short frontage and there's two drives in there. Once you get site distance corners in there, we're only talking about a couple of trees. So you may choose to waive it. They've got a lot of landscape or we would work with them to get another couple trees in.

Member Baratta asked if the applicant would object to that.

Mr. Clark said no, not at all.

Moved by Member Baratta and seconded by Member Greco:

ROLL CALL VOTE ON THE REVISED SPECIAL LAND USE PERMIT APPROVAL MOTION MADE BY MEMBER BARATTA AND SECONDED BY MEMBER GRECO:

In the matter of Charneth Fen, JSP13-51, motion to recommend approval to the City Council of the Revised Special Land Use Permit based on the following findings:

Relative to other feasible uses of the site:

- The proposed use will not cause any detrimental impact on existing thoroughfares as indicated in the traffic review letter;
- Subject to satisfying the requirements in the Engineering Review, the proposed use will not cause
 any detrimental impact on the capabilities of public services and facilities because the plan
 adequately addresses and provides for water and sanitary sewer service and management of
 stormwater volumes:
- The proposed use is compatible with the natural features and characteristics of the land as no new impacts to natural features are proposed;
- The proposed use is compatible with adjacent uses of the land as indicated in the staff and consultant review letters:
- The proposed use is consistent with the goals, objectives and recommendations of the City's Master Plan for Land Use;
- The proposed use will promote the uses of land in a socially and economically desirable manner;
 and
- The proposed use is listed among the provisions of uses requiring special land use review as set forth in the various zoning districts of this Ordinance, and is in harmony with the purposes and conforms to the applicable site design regulations of the Zoning district in which it is located.

This motion is made because the plan is otherwise in compliance with Article 6, Article 24 and Article 25 of the Zoning Ordinance and all other applicable provisions of the Ordinance. Motion carried 6-0.

Moved by Member Baratta and seconded by Member Greco:

ROLL CALL VOTE ON THE REVISED PRELIMINARY SITE PLAN APPROVAL MOTION MADE BY MEMBER BARATTA AND SECONDED BY MEMBER GRECO:

In the matter of Charneth Fen, JSP13-51, motion to recommend approval to the City Council of the Revised Preliminary Site Plan with a PD-1 Option and Section 9 façade waiver based on and subject to the following:

- a. City Council finding that the standards of Section 2404.4.A of the Zoning Ordinance are adequately addressed, as identified in the planning review letter;
- b. City Council approval of ordinance deviation for the deficient front yard building setback (75 feet required, 64 feet provided);
- c. City Council approval of ordinance deviation for the deficient front yard parking setback (75 feet required, 65 feet provided);
- d. City Council approval of ordinance deviation for the proposed building orientation (45° required, 180° provided);
- e. City Council approval of ordinance deviation to allow driveways to abut residential units;
- f. City Council Section 9 façade waiver for the underage of brick in the front and rear facades as:
 - 1. The request is for a comparatively small deviation in the percentage of Brick from the

- minimum amount required by the Façade Chart which is not significant when taken within the overall context of the design
- 2. The proposed facade represents an enhancement in the overall composition and aesthetic quality as compared to the existing structures; and
- 3. The request is generally in keeping with the intent and purpose of Section 2520;
- g. Applicant providing a material sample board that demonstrates that the proposed colors will be harmonious with the existing building;
- h. The findings of compliance with Ordinance standards in the staff and consultant review letters, and the conditions and items listed in those letters being addressed on the Revised Final Site Plan; and
- i. The applicant working with the City's Landscape Architect to provide up to 3 required street trees along 12 ½ Mile Road.

This motion is made because the plan is otherwise in compliance with Article 6, Article 24 and Article 25 of the Zoning Ordinance and all other applicable provisions of the Ordinance. *Motion carried 6-0*.





PLAN REVIEW CENTER REPORT

September 16, 2013

Planning Review

Charneth Fen
JSP13-51

Petitioner

Robertson Charneth Fen LLC

Review Type

Revised Preliminary Plan with PD-1 Option

Property Characteristics

Site Location: South side of 12 ½ Mile Road, west of Novi Road (Section 10)

Site Zoning: RM-1, Low Density, Low-Rise Multiple-Family Residential

Adjoining Zoning: North: R-1; East, West and South: RM-1

Adjoining Uses: North: Bolingbroke Estates; South and East: Society Hill; West: Carlton

Forest

School District: Novi School District
Site Size: 4.663 acres (gross)

• Plan Date: 07-23-13

Project Summary

The applicant is proposing to alter the previously approved site plan and unit style for Charneth Fen attached condominiums. One building (five units) of the previously approved 27-unit plan was constructed as were the utilities, roadways and sidewalks for the existing site. The previously approved plan was stamped approved on August 13, 2004. The new developer of the site has proposed an altered footprint and slightly altered layout (using the existing roadway) for the site along with revised elevations and floor plans.

Recommendation

Staff recommends approval of the revised Preliminary Site Plan. There are several issues identified below and in the attached review letters that must be addressed in the revised Final Site Plan. City Council approval of the revised Preliminary Site Plan is required following a recommendation from the Planning Commission.

Ordinance Requirements

This project was reviewed for conformance with the Zoning Ordinance with respect to Article 6 (RM-1 Low Density Low-Rise Multiple-Family Residential District), Article 24 (Schedule of Regulations), Article 25 (General Provisions) and any other applicable provisions of the Zoning Ordinance. Items in **bold** below must be addressed by the applicant or the Planning Commission/City Council.

- 1. <u>Building Setbacks:</u> A 75 foot setback from the planned right-of-way is required for all proposed buildings. A 64 foot setback from the planned right-of-way has been proposed for the building containing Unit 20. The applicant may wish to seek an ordinance deviation from the City Council for this deficiency.
- 2. <u>Parking Setbacks:</u> A 75 foot setback from the planned right-of-way is required for all proposed parking. The driveway approach for the building containing Unit 20 has been setback 65 feet from the planned right-of-way. The applicant may wish to seek an ordinance deviation from the City Council for this deficiency.
- 3. Exterior Lighting: The site plan indicates no new site lighting is proposed. However, the applicant's cover letter states they would like to "...remove perimeter lighting and add photo cell building lights..." Any lighting proposed to be removed or added to the site will require the submission of an updated photometric plan and manufacturer's specifications.

Planning Review

Charneth Fen JSP13-51 September 16, 2013 Page 2 of 4

- 4. <u>Building Orientation:</u> The Zoning Ordinance requires buildings be oriented at a 45° angle to all property lines. The buildings containing Units 15-20 and Units 1-7 are oriented at 90° and 180° to the adjacent property lines. The applicant has indicated they will seek an ordinance deviation from the City Council for this deficiency.
- 5. <u>Distance of Drives from Dwelling Units:</u> The Zoning Ordinance requires all off-street parking to be at least 25 feet from any building walls containing windows or doors. The proposed driveway parking is setback 0 feet from the proposed buildings. **The applicant should seek a deviation from the City Council for this deficiency.**
- 6. <u>Signage:</u> Exterior Signage is not regulated by the Planning Division or Planning Commission. Please contact Jeannie Niland (248.347.0438) for information regarding sign permits.

Special Land Use Considerations

When the PD-1 Option is utilized, all uses fall under the Special Land Use requirements (Section 1903.11). Section 2516.2.c of the Zoning Ordinance outlines specific factors the Planning Commission shall consider in the review and recommendation to City Council of the Special Land Use Permit request:

- Whether, relative to other feasible uses of the site, the proposed use will cause any detrimental
 impact on existing thoroughfares in terms of overall volumes, capacity, safety, vehicular turning
 patterns, intersections, view obstructions, line of sight, ingress and egress,
 acceleration/deceleration lanes, off-street parking, off-street loading/unloading, travel times
 and thoroughfare level of service.
- Whether, relative to other feasible uses of the site, the proposed use will cause any detrimental
 impact on the capabilities of public services and facilities, including water service, sanitary
 sewer service, storm water disposal and police and fire protection to service existing and
 planned uses in the area.
- Whether, relative to other feasible uses of the site, the proposed use is compatible with the natural features and characteristics of the land, including existing woodlands, wetlands, watercourses and wildlife habitats.
- Whether, relative to other feasible uses of the site, the proposed use is compatible with adjacent uses of land in terms of location, size, character, and impact on adjacent property or the surrounding neighborhood.
- Whether, relative to other feasible uses of the site, the proposed use is consistent with the goals, objectives and recommendations of the City's Master Plan for Land Use.
- Whether, relative to other feasible uses of the site, the proposed use will promote the use of land in a socially and economically desirable manner.
- Whether, relative to other feasible uses of the site, the proposed use is (1) listed among the provision of uses requiring special land use review as set forth in the various zoning districts of this Ordinance, and (2) is in harmony with the purposes and conforms to the applicable site design regulations of the zoning district in which it is located.

Planned Development Option

Section 2404.4 of the ordinance outlines the review procedures for Site Plans using the PD Option. This requires the Preliminary Site Plan to receive a recommendation for approval or denial from the Planning Commission with City Council ultimately approving or denying the proposed plan.

Section 2404.4.A of the Zoning Ordinance outlines specific factors the Planning Commission and City Council shall consider in the review:

1. The plan meets all the requirements of Section 2516 of this Ordinance for Preliminary Site Plans and the requirements set forth in the City's Site Plan and Development Manual. Deficiencies and appropriate relief remedies are indicated in the review letters.

- 2. The plan satisfies the intent of the Special Land Use provisions as stated in Section 2516.2.c. See the Special Land Use Considerations noted in this Plan Review Letter.
- 3. The Community Impact Statement and Traffic Study are provided, regardless of site size, in accordance with the requirements set forth in the City's Site Plan and Development Manual. The Community Impact Statement and Traffic Impact Study were submitted with the overall site. Since the changes proposed do not change the overall impact of the project, an update is not required.
- 4. The plan satisfies the intent of this Section with respect to use of the land and principal and accessory use relationships within the site as well as with uses on adjacent sites.
- 5. That all existing or proposed streets, road, utilities and marginal access service drives, as are required, are correctly located on the site plan in accordance with the approved plans for these improvements. See the attached Engineering Review Letter for additional information.
- 6. The plan meets all the applicable standards of this Ordinance relative to height, bulk and area requirements, building setbacks, off-street parking and preliminary site engineering requirements. See the attached Plan Review Chart for additional information.
- 7. That there exists a reasonable harmonious relationship between the location of buildings on the site relative to buildings on lands in the surrounding area; that there is a reasonable architectural and functional compatibility between all structures on the site and structures within the surrounding area to assure proper relationships between:
 - a. The topography of the adjoining lands as well as that of the site itself including any significant natural or manmade features.
 - b. The relationship of one building to another whether on-site or on adjacent land, i.e., entrances, service areas and mechanical appurtenances. The applicant has adequately screened mechanical appurtenances from adjacent properties.
 - c. The rooftops of buildings that may lie below street levels or from windows of higher adjacent buildings.
 - d. Landscape plantings, off-street parking areas and service drives on adjacent lands. See the Landscape Review Letter for additional information.
 - e. Compliance with street, road and public utility layouts approved for the area. See the Engineering and Traffic Review Letters for additional information.
 - f. The architecture of the proposed building including overall design and façade materials used. Architectural design and façade material are to be complimentary to existing or proposed buildings within the site and the surrounding area. It is not intended that contrasts in architectural design and use of façade materials is to be discouraged, but care shall be taken so that any such contrasts will not be so out of character with existing building designs and façade materials so as to create an adverse effect on the stability and value of the surrounding area. See the Façade Review Letter for additional information.

Section 2404.4.B indicates the City Council shall review the proposed plan considering the Planning Commission's recommendation and the requirements of Section 2404.4.A. As part of its approval of the Preliminary Site Plan, the Council is permitted to impose conditions that are reasonably related to the purposes of this section and that will:

- 1. Insure that public services and facilities affected by a proposed land use or activity will be capable of accommodating increased services and facility loads caused by the land use or activity;
- 2. Protect the natural environment and conserving natural resources and energy;
- 3. Insure compatibility with adjacent use of land; and
- 4. Promote the use of land in a socially and economically desirable manner.

Planning Review

Charneth Fen JSP13-51

September 16, 2013 Page 4 of 4

Additionally, Section 2404.5 permits the City Council to grant deviations from the Zoning Ordinance provided the Council makes the following findings:

- 1. That each zoning ordinance provision from which a deviation is sought would, if the deviation were not granted, prohibit an enhancement of the development that would be in the public interest;
- 2. That approving the proposed deviation would be compatible with the existing and planned uses in the surrounding area;
- 3. That the proposed deviation would not be detrimental to the natural features and resources of the affected property and surrounding area, or would enhance or preserve such natural features and resources;
- 4. That the proposed deviation would not be injurious to the safety or convenience of vehicular or pedestrian traffic; and
- 5. That the proposed deviation would not cause an adverse fiscal or financial impact on the City's ability to provide services and facilities to the property or to the public as a whole.

Site Addressing

The applicant should contact the Building Division for an address prior to applying for a building permit. Building permit applications cannot be processed without a correct address. The address application can be found on the Internet at www.cityofnovi.org under the forms page of the Community Development Department.

Please contact Jeannie Niland [248.347.0438] in the Community Development Department with any specific questions regarding addressing of sites.

Pre-Construction Meeting

Prior to the start of any work on the site, Pre-Construction (Pre-Con) meetings must be held with the applicant's contractor and the City's consulting engineer. Pre-Con meetings are generally held after Stamping Sets have been issued and prior to the start of any work on the site. There are a variety of requirements, fees and permits that must be issued before a Pre-Con can be scheduled. If you have questions regarding the checklist or the Pre-Con itself, please contact Sarah Marchioni [248.347.0430 or smarchioni@cityofnovi.org] in the Community Development Department.

Chapter 26.5

Chapter 26.5 of the City of Novi Code of Ordinances generally requires all projects be completed within two years of the issuance of any starting permit. Please contact Sarah Marchioni at 248-347-0430 for additional information on starting permits. The applicant should review and be aware of the requirements of Chapter 26.5 before starting construction.

Response Letter

A letter from either the applicant or the applicant's representative addressing comments in this and other review letters is required prior to the Planning Commission meeting and with the next plan submittal.

If the applicant has any questions concerning the above review or the process in general, do not hesitate to contact me at 248.347.0586 or kkapelanski@cityofnovi.org.

Kristen Kapelanski,	AICP,	Planner		

Planning Review Chart Charneth Fen JSP#13-51 Revised Preliminary Site Plan Plan Date: 07-23-13

Item	Required	Proposed	Meets Requirements?	Comments
Master Plan	Multiple Family with PD1 Option	No change	Yes	
Zoning	RM-1, Low Density Multiple Family	No change	Yes	Application for review under the RM-1 zoning with PD-1 Option requires a public hearing and recommendation by the Planning Commission to the City Council. Special Land Use provisions of Section 2516.2.c must be met per Section 2404.4.A.2 of the PD-1 option.
Uses permitted (Section 2406.5.B)	Uses permitted: all uses permitted in the RM-1 district including: One- and two-family dwellings, multiple family dwellings, independent and congregant care facilities. Also allowed: midrise multiple family dwellings, retail, commercial and office uses, subject to conditions.	Multiple family units in three story buildings. A total of 25 units are proposed in five buildings. (5 units already constructed in 1 building)	Yes	Three story buildings allowed under PD-1 Option
Community Impact	A Community Impact Statement	N/A	Yes	The CIS and TIS were submitted
Impact Statement and	Impact Statement and Traffic Study			were submitted with the original

ltem	Required	Proposed	Meets Requirements?	Comments
Traffic Study required (Section 2406.4.A.3)	must be provided regardless of site size for any PD Option			approval of the overall site. Since the changes proposed do not change the overall impact of the project, an update to these items is not required.
Building Height (Section 2406.5.B.4 (a))	For uses exceeding the maximum building height in RM-1 district (2 stories and 35 feet), buildings generally shall not be less than 3 stories nor taller than 5 stories.	All buildings are three stories and 25 feet.	Yes	
Building Setbacks	(Sec. 2400)			
Front (North)	75 feet	64 feet from future right of way	No	The applicant may wish to seek a deviation from ordinance standards from the City Council. Alternately, the plans could be amended to meet the required setback.
Side (East)	75 feet	75 feet	Yes	
Side (West)	75 feet	75 feet	Yes	
Rear (South)	75 feet	100 feet	Yes	-

ltem	Required	Proposed	Meets Requirements?	Comments
Parking lot setbacks (Section 2400)	20 feet required for side and rear yards. 75 feet required for the front yard	25 feet minimum provided for the side yard and rear yard Driveway approach for Unit 20 in the front yard is setback 65 feet	No	The applicant may wish to seek a deviation from ordinance standards from the City Council. Alternately, the plans could be amended to meet the required setback.
Number of Parking Spaces (Sect. 2505.14.e)	Revised Preliminary Site Plan showed: 20 proposed 3 bedroom units 20 x 2.5 parking spaces = 50 spaces required	100 parking spaces indicated in Site Plan: 50 spaces total driveways, 50 in garages.	Yes	Parking has been provided per ordinance requirements for existing 5 units and has not been reevaluated.
Exterior Lighting (Section 2511)	Specifications and photometric plan required at time of preliminary site plan submittal.	No new site lighting is proposed per site plan	Yes?	The applicant's cover letter indicates they would like to remove perimeter lighting and add photo cell building lights. An updated photometric plan along with manufacturer's specifications would be required.
Bicycle and Pedestrian Safety Path (Master Plan for Land Use and Non- Motorized Plan)	5 foot wide pedestrian path recommended for the south side of Twelve ½ Mile Road	5 foot concrete pedestrian path constructed	Yes	
Total number of rooms allowed under the PD-1	Total number of rooms 80 sq ft or more (but not	Net site area = 3.926 acres = 171,016 sq ft.	Yes	

Item	Required	Proposed	Meets Requirements?	Comments
option (Section 2404.5.B.4.b)	including kitchen, dining and sanitary facilities) shall not be more than the net site area of the parcel/700. Water and sewer must be available.	171,016 / 700 = 244 rooms allowed 80 new rooms proposed Community water and sewer are available.		
Types of units (Section 2404.5.B.4.b)	Not more than 10 % may be efficiencies, Remaining units must be one bedroom with living room at minimum	All proposed new units include 3 bedrooms	Yes	
Maximum length of buildings (Sec. 2400)	The maximum overall horizontal length of each building shall not exceed 180 feet	Maximum building length is approximately 175 feet long	Yes	
45 degree angle for multiple buildings (Sec. 2400)	All multiple family buildings are to be oriented at angle of 45 degrees to the property lines.	Buildings containing units 15-20 and 1-7 oriented at 90° and 180° to adjacent property lines	No	The applicant has indicated they will seek an ordinance deviation from City Council.
Green space in front side and rear yards (Sec. 2400)	No more than 30% of any required front, side or rear yard setback shall be used for off-street parking, maneuvering lanes, service drives or loading areas. Each yard is calculated separately.	Front: 29.19% East Side: 34.15% West Side: 21.58% Rear: 0%	No	ZBA variance previously granted for east side yard, for 36.45 % in pavement (maximum 30% pavement allowed. The previous variance still applies.
Distance of drives from dwelling units (Sec. 2400)	Off-street parking or related drives shall not be located closer than 25 feet to any wall of a dwelling structure which contains openings involving living areas, nor	Driveways result in 0' of separation between units and parking	No	Due to the proposed design, a 0' separation is proposed between units and off-street parking. The applicant should seek a deviation from the Ordinance

ltem	Required	Proposed	Meets Requirements?	Comments
	closer than 8 feet to any such wall that does not contain openings.			standards from the City Council.
Concrete sidewalks (Sec. 2400)	Concrete sidewalks at least 5 feet in width are required	Sidewalks existing on the site	Yes	
Building separation (Sec. 2400)	Building separation is based on a formula including the height and length of the proposed buildings. The min. distance allowed is 30'; corner-to-corner relationship requires a minimum distance of 15'.	A minimum of 56 feet of separation is provided between the buildings, which exceeds the minimum requirements.	Yes	
Open Space (Sec. 2400)	Open space of at least 200 square feet for each dwelling unit required. Balconies are permitted with direct access to a dwelling unit. 200 sq. ft. x 25 units = 5,000 sq. ft.	121,452 sq. ft. open space provided	Yes	
Lot coverage (Sec. 2400)	Maximum percent of lot area covered by all buildings shall not exceed 25%	Building coverage of the site is approximately 10.41%	Yes	
Minimum floor area per unit (Sec. 2400)	Minimum sizes allowed: 2 bedroom 750 sq. ft.	3 bedroom units totaling 1,608 sq. ft. (all new units)	Yes	





PLAN REVIEW CENTER REPORT

September 17, 2013

Engineering Review

Charneth Fen JSP13-0051

Petitioner

Robertson Charneth Fen LLC, property owner

Review Type

Preliminary Site Plan

Property Characteristics

Sité Location:

S. of 12 1/2 Mile Rd. and W. of Novi Rd.

Site Size:

4.633 acres

Plan Date:

July 23, 2013

Project Summary

- Construction of four multi-family structures with an aggregate unit count of 20 units.
- Water service would be provided by domestic leads off of the existing 8-inch water main.
- Sanitary sewer service would be provided domestic leads (one per building) off of the existing 8-inch sanitary sewer.
- Storm water would be collected by the existing storm sewer collection system and discharged into the existing detention basin at the south east corner of the development.

Recommendation

Approval of the Preliminary Site Plan and Preliminary Storm Water Management Plan is recommended.

Comments:

The Preliminary Site Plan meets the general requirements of Chapter 11, the Storm Water Management Ordinance and the Engineering Design Manual with the following items to be addressed at the time of Final Site Plan submittal (further engineering detail will be required at the time of the final site plan submittal):

Additional Comments (to be addressed prior to the Final Site Plan submittal):

General

- 1. Provide a note on the plans that all work shall conform to the current City of Novi standards and specifications.
- 2. The City standard detail sheets are not required for the Final Site Plan submittal. They will be required with the Stamping Set submittal.
- 3. Clarify whether the existing utilities that conflict with the proposed building foot prints will be either abandoned in place or removed.
- 4. Provide the diameter and material type for all existing on-site utilities.

Water Main

- 5. Provide the diameter and material type for the proposed domestic service leads.
- 6. Clearly note the domestic service leads for each building. The current plan set does not directly indicate where existing building leads will be utilized.

<u>Sanitary Sewer</u>

7. Provide the diameter, material type, and invert elevations for the proposed sanitary sewer leads.

Storm Sewer

8. Verify that the existing catch basin to the south of Unit 7 is capable of accepting the runoff generated by the proposed backyard swale. The intake capacity of each catch basin may not exceed 0.011 cubic feet per second (cfs)e per square inch of opening.

Paving & Grading

- 9. A minimum slope of 2% must be maintained in the proposed swale. There are multiple runs of the swale that do not meet this requirement.
- 10. Provide top-of-wall and bottom-of wall grades for the proposed boulder retaining wall. All walls four (4) feet and higher require a permit for construction from the Community Development Department prior to site construction commencing.

The following must be submitted at the time of Final Site Plan submittal:

- 11. A letter from either the applicant or the applicant's engineer <u>must</u> be submitted with the Final Site Plan highlighting the changes made to the plans addressing each of the comments listed above <u>and indicating the revised sheets involved</u>.
- 12. An itemized construction cost estimate must be submitted to the Community Development Department at the time of Final Site Plan submittal for the determination of plan review and construction inspection fees. This estimate should only include the civil site work and not any costs associated with

construction of the building or any demolition work. <u>The cost estimate must be itemized</u> for each utility (water, sanitary, storm sewer), on-site paving, right-of-way paving (including proposed right-of-way), grading, and the storm water basin (basin construction, control structure, pretreatment structure and restoration).

The following must be addressed prior to construction:

- 13. A pre-construction meeting shall be required prior to any site work being started. Please contact Sarah Marchioni in the Community Development Department to setup a meeting (248-347-0430).
- 14. A City of Novi Grading Permit will be required prior to any grading on the site. This permit will be issued at the pre-construction meeting. Once determined, a grading permit fee must be paid to the City Treasurer's Office.
- 15. A Soil Erosion Control Permit must be obtained from the City of Novi. Contact Sarah Marchioni in the Community Development Department (248-347-0430) for forms and information.
- 16. Construction Inspection Fees to be determined once the construction cost estimate is submitted must be paid prior to the pre-construction meeting.
- 17. An incomplete site work performance guarantee, equal to 1.5 times the amount required to complete the site improvements (excluding the storm water detention facilities) as specified in the Performance Guarantee Ordinance, must be posted at the Treasurer's Office.
- 18. A street sign financial guarantee in an amount to be determined (\$400 per traffic control sign proposed) must be posted at the Treasurer's Office.

Please contact Adam Wayne at (248) 735-5648 with any questions.

cc:

Matt Preisz, Engineering Brian Coburn, Engineering

Kristen Kapelanski, Community Development Department

Michael Andrews, Water & Sewer Dept.

TRAFFIC REVIEW

September 16, 2013

Barbara McBeth, AICP
Deputy Director of Community Development
City of Novi
45175 W. Ten Mile Rd.
Novi, MI 48375

SUBJECT: Charneth Fen Condominiums, JSP13-0051,
Traffic Review of Revised Preliminary Site Plan, PSP13-0143

Dear Ms. McBeth:

At your request, we have reviewed the above and offer the following recommendation and supporting comments.

Recommendation

We recommend approval.

Site Description

What is the applicant proposing, and what are the surrounding land uses and road network?

1. The applicant is proposing architectural and landscaping revisions to the previously approved site plan. There will now be twenty-five (25) attached residential condominium units. There will be no changes to site access or circulation.

Trip Generation and Traffic Impact Study

How much new traffic would be generated? Was a traffic study completed and was it acceptable?

2. The development can be expected generate 193 one-way vehicle trips per day, 17 in the AM peak hour (3 entering and 14 exiting) and 19 in the PM peak hour (13 entering and 6 exiting).

Vehicular Access Locations

Do the proposed driveway locations meet City spacing standards?

3. Not applicable. No change in site access is being proposed.

Vehicular Access Improvements

Will there be any improvements to the abutting road(s) at the proposed access point(s)?

4. Not applicable.

Access Drive Design and Control

Are the proposed design, pavement markings, and signage satisfactory?

5. Not applicable.

Pedestrian Access

Are pedestrians safely and reasonably accommodated?

6. Given the development's small size, the internal traffic volumes will be very low and pedestrians will be able to walk safely in the internal roadways to and from the sidewalk along the south side of 12½ Mile Road.

Circulation and Parking

Can vehicles safely and conveniently maneuver through the site?

7. Yes. This was evaluated prior to the original site plan's approval.

Sincerely,

CLEARZONING, INC.


Rodney L. Arroyo, AICP

President

William A. Stimpson, P.E.

William a Stimpson

Director of Traffic Engineering





PLAN REVIEW CENTER REPORT

September 9, 2013

Revised Preliminary Site Plan

Charneth Fen - JSP13-51

Review Type

Preliminary Landscape Review

Property Characteristics

Site Location:

12.5 Mile

Site Zoning:

RM-1 Low Density Multiple Residential RM-1 Low Density Multiple Residential

Adjacent Zoning:Current Use:

One Multiple Residential structure.

Plan Date:

8/15/2013

Recommendation

Approval of the Revised Preliminary Site Plan for Charneth Fen JSP13-51 is recommended provided that the Applicant can address concerns noted below or receives the necessary waivers from the City Council.

Ordinance Considerations

Adjacent to Public Rights-of-Way – Berm (Wall) & Buffer (Sec. 2509.3.b.)

- 1. A 3' tall berm is normally required along the right-of-ways adjacent to parking areas. However, there are no parking areas proposed on the plan. In addition, a decorative wall is currently in place along the frontage.
- 2. Right-of-way greenbelt planting calculations have been provided. One canopy tree or large evergreen is required per 35 LF of frontage; one sub-canopy tree is required per 25 LF of frontage. These requirements have been met.
- 3. Required 25' clear vision areas have been depicted at each access point.

Street Tree Requirements (Sec. 2509.3.b.)

1. One street tree is required per 45 LF of frontage. No street trees have been proposed. The applicant must provide the calculation for required street trees and provide the plantings. Alternately the applicant could seek a waiver from the City Council. Staff would not support the waiver.

Parking Landscape (Sec. 2509.3.c.)

1. Parking landscape is not required for the project.

Parking Lot Perimeter Canopy Trees (Sec. 2509.3.c.(3))

1. Parking lot perimeter canopy trees are not required for the project.

Building Foundation Landscape (Sec. 2509.3.d.)

1. Three (3) canopy trees are required for each proposed unit. A total of sixty (60) canopy trees are required. This requirement has been met.

Plant List (LDM)

- 1. The Plant List meets the requirements of the Ordinance and Landscape Design Manual.
- 2. Material costs have been provided.

Planting Notations and Details (LDM)

- 1. Please adjust the plant sizes to the minimum required under the Landscape Design Manual as follows:
 - 3" cal. canopy trees
 - 2.5" cal. Sub-canopy trees
 - 6-8' evergreens
 - 36-42" large shrubs
 - 18-24" small shrubs
 - 1 gallon perennials
- 2. Please include the costs for landscape materials directly on the plant list. Show as cost per unit as well as totals.

Irrigation (Sec. 2509 3.f.(6)(b))

1. An Irrigation Plan must be provided upon Stamping Set submittal.

Storm Basin Landscape (LDM)

1. A total of 70-75% of the storm basin rim, if proposed, must be landscaped with large shrubs. This requirement has been met.

Woodlands and Wetlands

1. Please see the Woodland and Wetlands reviews for additional comments.

Please follow guidelines of the Zoning Ordinance and Landscape Design Guidelines. This review is a summary and not intended to substitute for any Ordinance. For the landscape requirements, see the Zoning Ordinance landscape section on 2509, Landscape Design Manual and the appropriate items in the applicable zoning classification.

Reviewed by: David R. Beschke, RLA

FACADE REVIEW





September 18, 2013

City of Novi Planning Department 45175 W. 10 Mile Rd. Novi, MI 48375-3024

Attn: Ms. Barb McBeth – Director of Community Development

Re: FACADE ORDINANCE – Final Site Plan Review

Charneth Fen Condominiums, PSP13-0143

Façade Region: 1, Zoning District: RM-1, Building Size: 7,000 S.F.

Dear Ms. McBeth:

The following is the Facade Review for Final Site Plan Approval of the above referenced project based on the drawings prepared by Alexander Bogaerts & Associates, PC Architects, dated August 22, 2013. The percentages of materials proposed for each façade are as shown on the table below. The maximum percentages allowed by the <u>Schedule Regulating Façade Materials</u> of Ordinance Section 2520 are shown in the right hand column. Materials in non-compliance with the Facade Schedule, if any, are highlighted in **bold**.

Façade Region	Front	Rear	Left	Right	Ordinance Maximum
					(Minimum)
Brick	25%	23%	36%	36%	100% (30% Min)
Wood Siding	35%	48%	50%	50%	50% (Note 11)
Asphalt Shingles	25%	25%	8%	8%	25%
Shutters and Trim	15%	4%	6%	6%	15%

As shown above the percentage of Brick is below the minimum amount required by the Façade Ordinance on the front and rear facades. A Section 9 Waiver would be required for this deviation from the Façade Ordinance. No color sample board was provided for this application.

The comparatively small deviation in the percentage of Brick from the minimum amount required by the Façade Chart is not significant taken within the overall context of the design. Although the buildings previously constructed on the project site are primarily brick, we believe the proposed facades represent an enhancement in the overall composition and aesthetic quality as compared those structures. It is noted that the proposed brick, Brick Craft — Wabash, appears to be a red colored brick whereas the brick on the existing buildings is beige colored.

Recommendation — It is our recommendation that the proposed design is consistent with the intent and purpose of the Façade Ordnance and that a Section 9 Waiver be granted for the underage of Brick. This recommendation is contingent upon the applicant providing a sample board demonstrating that the proposed colors, most significantly the brick, will be harmonious with the existing structures.

Notes to the Applicant: Façade Ordinance requires inspection(s) for all projects. Materials displayed on the approved sample board will be compared to materials delivered to the site. It is the applicant's responsibility to request the inspection of each façade material at the appropriate time. Inspections may be requested using the Novi Building Department's Online Inspection Portal with the following link. Please click on "Click here to Request an Inspection" under "Contractors", then click "Façade".

http://www.cityofnovi.org/Services/CommDev/OnlineInspectionPortal.asp.

If you have any questions regarding this project please do not hesitate to call.

Sincerely,

DRN & Associates, Architects PC

Douglas R. Necci, AIA

FIRE REVIEW



CITY COUNCIL

Mayor Dob Cod

Bob Gatt

Mayor Pro Tem Dave Staudt

Terry K. Margolis.

Andrew Mutch

Justin Fischer

Wayne Wrobel

Laura Marie Casey

City Manager Clay J. Pearson

Clay J. Pearson

Director of Public Safety Chief of PoliceDavid E. Molloy

Director of EMS/Fire OperationsJeffery R. Johnson

Assistant Chief of Police Victor C.M. Lauria

Assistant Chief of Police Jerrod S. Hart

September 3, 2013

TO: Barbara McBeth, Deputy Director of Community Development

RE: Charneth Fen Condominiums

SP#: PSP13-0143

Project Description:

20 Condo units to existing site on 12 1/2 Mile Rd

Comments:

Maintain Minimum width of roadway to units # 8 and #9 at 20'

Recommendation:

Approval with correction of above comments.

Sincerely,

Joseph Shelton- Fire Marshal City of Novi – Fire Dept.

cc: file

Novi Public Safety Administration 45125 W. Ten Mile Road Novi, Michigan 48375 248.348.7100 248.347.0590 fax

APPLICANT RESPONSE LETTER



Ms. Kristin Kapelanski City of Novi 45125 W. Ten Mile Road Novi, Ml. 48375

Re: Charneth Fen LLC

Response to Planning Review JSP13-51

- 1. Building Setbacks: The proposed structures were set back 75 feet from the existing road right of way because as a natural beauty road, without through traffic connectivity on 12 ½ Mile, it was assumed that the future road ROW would not be built out or necessary. The applicant has also been advised that Michigan law does not allow communities to require set back from future right of ways. The applicant would like to seek an ordinance deviation from council on this issue and maintain the set back to the existing condominium homes.
- 2. Parking Setback: This issue follows from the deviation request for the building setbacks and the applicant would request the council's permission for a deviation for both the building and the drive setback in the same request.
- 3. Exterior Lighting: The applicant will submit a revised photometric plan and manufacturer's specifications with the next submission.
- 4. Building Orientation: The current plan is seeking a variance to the 45degree requirement to use the existing roads and front the buildings on them. This orientation will result in a wonderful court yard area between the two buildings, which will benefit the existing residents as well as the new residents. In the applicants opinion the approved architectural plans cannot be economically developed and sold in today's market place. The units are too big and the orientation of backs to fronts results in additional drives, parking areas, and impervious surfaces.
- 5. Distance of Drives from Dwelling Units: The submitted plans which use the existing roads require a front entry garage and the plan provides adequate off street parking for owners and guests with two spaces inside each garage, and parking for at least two cars in each drive. Because of the design of the homes it is not possible to provide a 25'set back from what can be called the units driveway or off street parking.



6. The applicant will contact Jeannie Niland on its plans to modify the existing signage at the front of the project.

Engineering Review:

The applicant will address all of the engineering review comments as indicated in the Final Site Plan submittal and does not note any areas of concern addressing the comments.

Traffic Review:

No proposed or required changes.

Preliminary Landscape Review:

The applicant would like to request relief from the requirement for one street tree per 45 lf of frontage. The entire perimeter of the site is landscaped and the units facing the street with the drives don't provide adequate planting areas for that amount of street trees. The applicant would like to plant street trees every 45' feet where there are not existing or proposed drives. All landscape material sizes will be adjusted to meet Novi's ordinances.

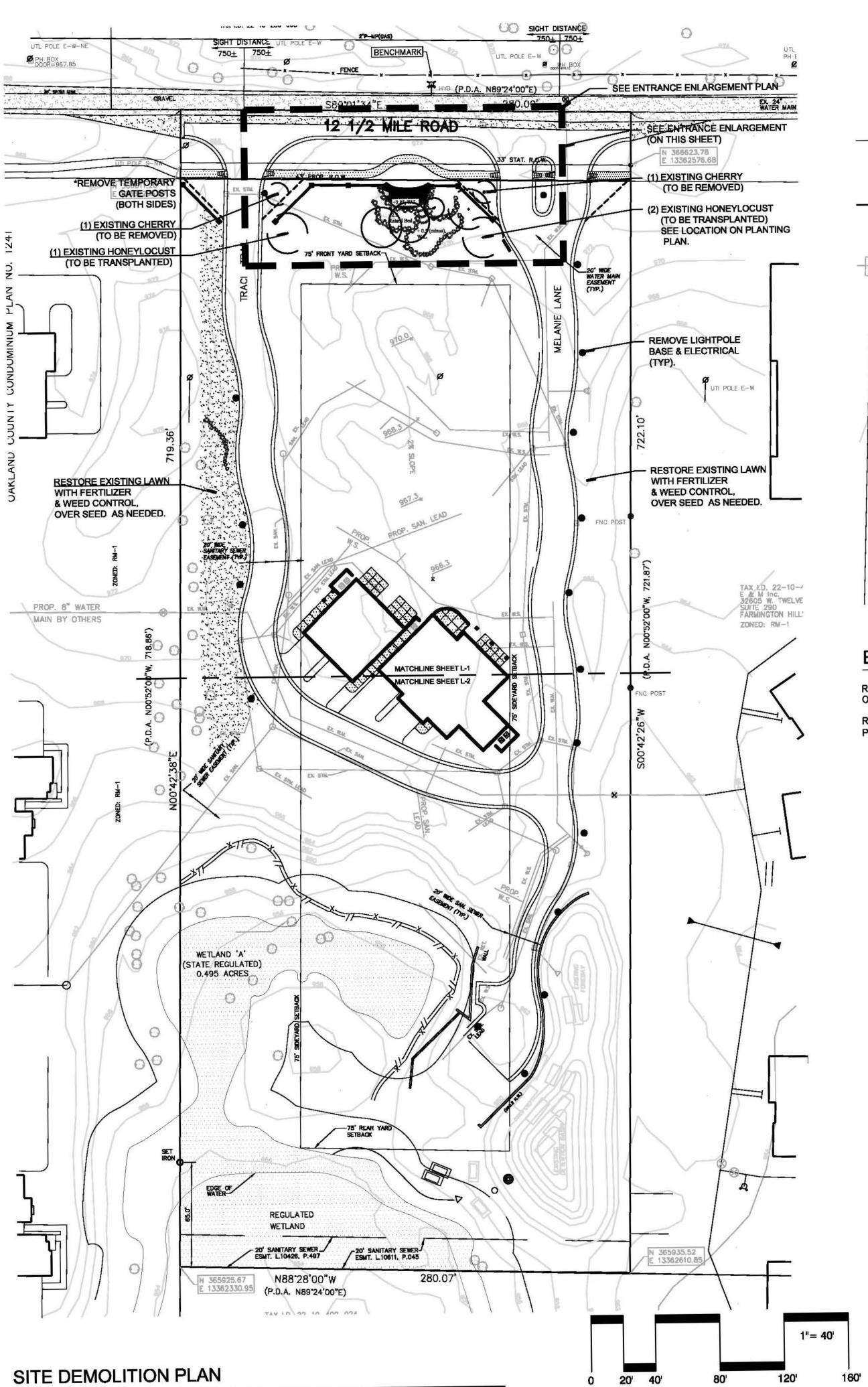
Facade Ordinance Review:

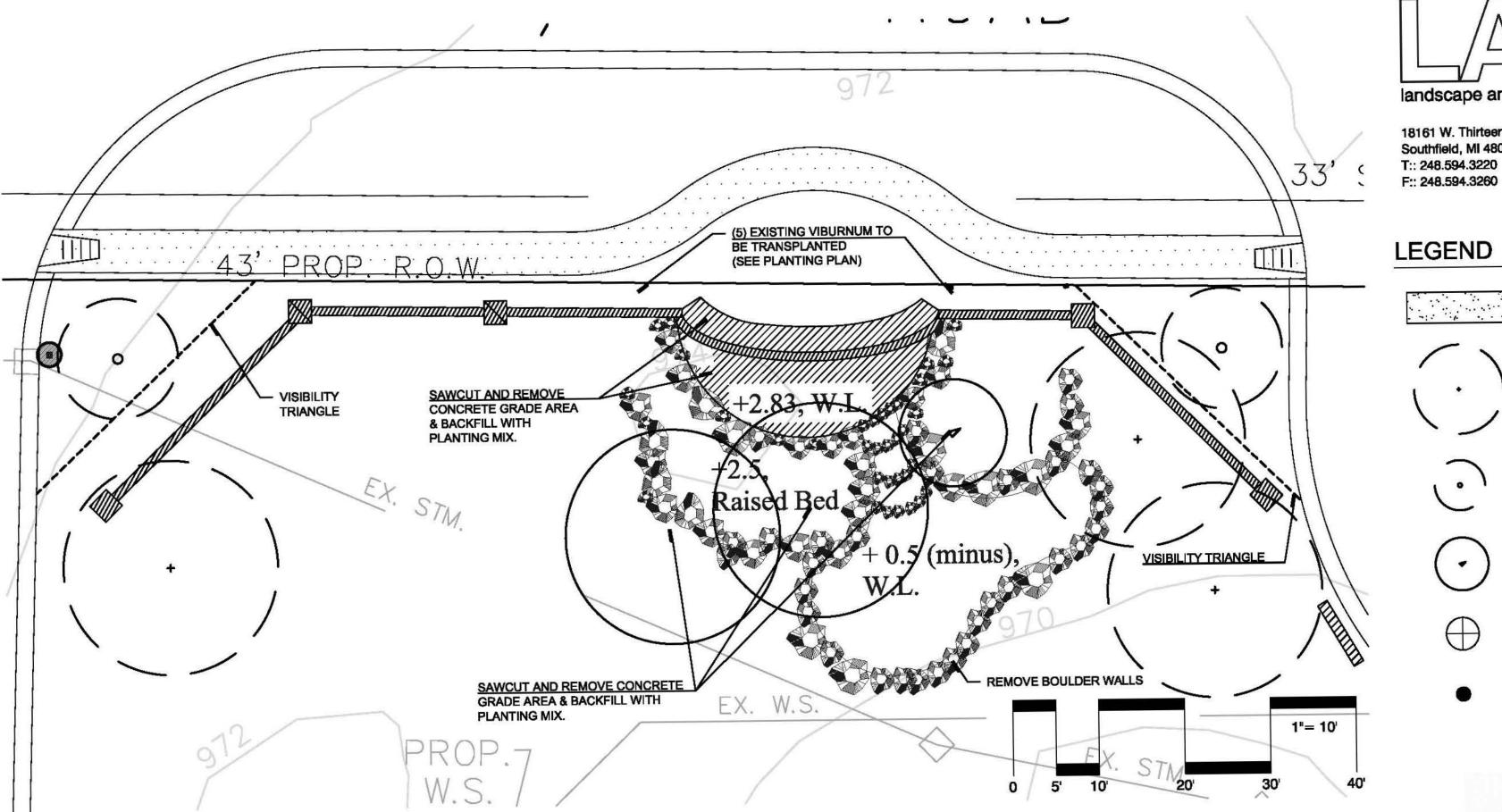
The applicant agrees with the recommendation to allow for the minor deviation in the amount of brick and will bring the sample board to the meeting for the commissioner's review and approval.

Sincerely,

James V. Clarke

President





ENTRANCE ENLARGEMENT PLAN

REMOVE ALL EXISTING WATER FEATURE ELEMENTS INCLUDING; STONE, PLANT MATERIAL NOT BEING SAVED OR TRANSPLANTED, LINERS, MECHANICAL EQUIPMENT & OTHER RELATED ITEMS.

RE-GRADE FUTURE AREA FIR POSITIVE DRAINAGE. PREPARE PLANTING BED & LAWN AREAS WITH PLANTING MIX / TOPSOIL.



18161 W. Thirteen Mile Rd, Suite B-4 Southfield, MI 48076 T:: 248.594.3220

LEGEND

LAWN RESTORATION

TREES TO BE TRANSPLANTED

TREES TO BE REMOVED

SPRUCE TO REMAIN

VIBURNUM TO BE TRANSPLANTED

> REMOVE EXISTING LIGHT POLE BASE



Salvage & Demolition Plan

project title:

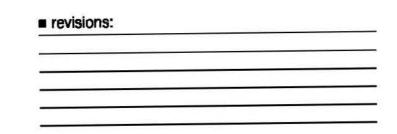
Charneth Fenn

Novi, Michigan prepared for:

> Robertson Brothers 6905 Telegraph Rd. Suite 200 Bloomfeild Hills Michigan

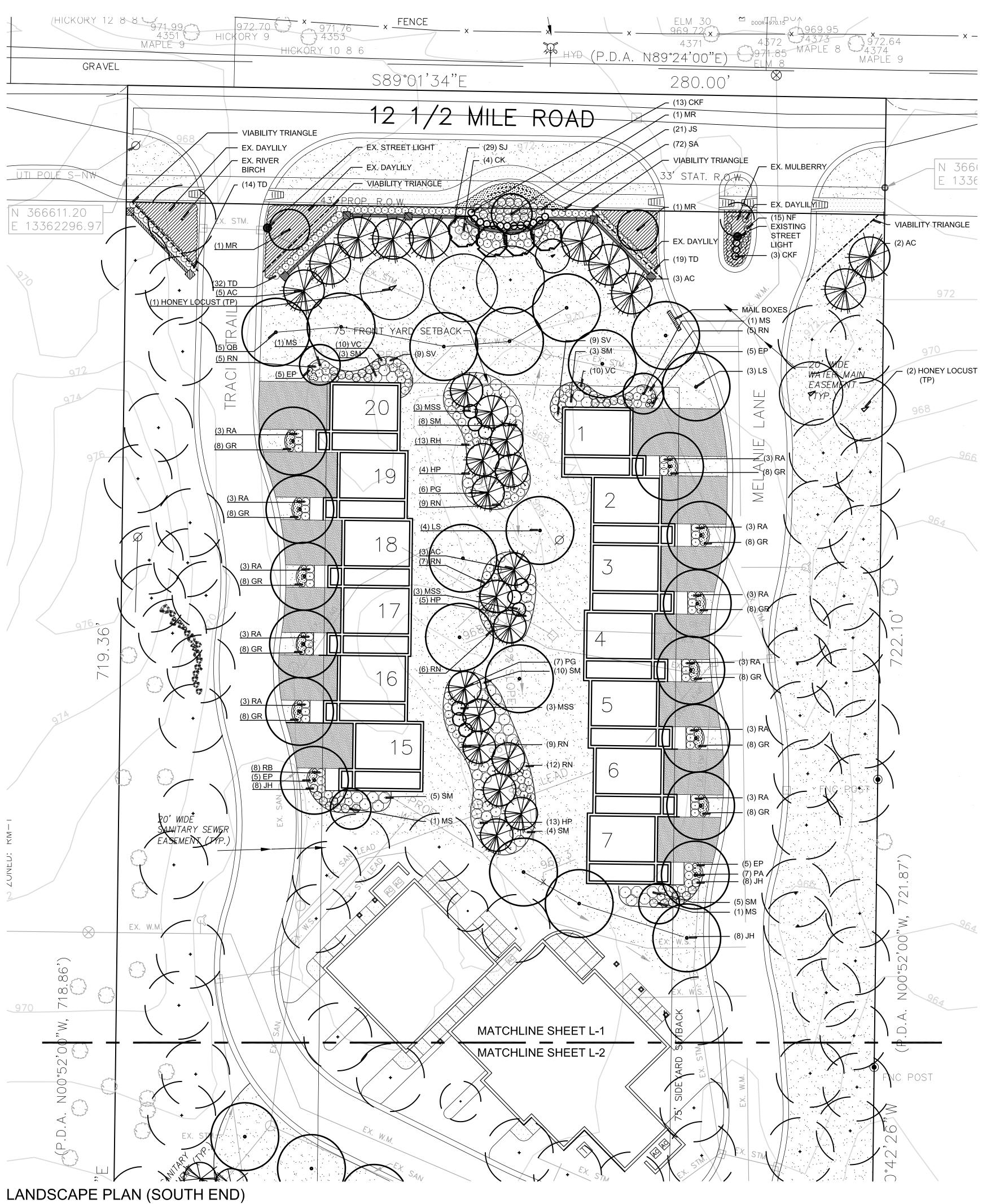
Phone: 248.644.3460

■ job number:	■ date:
LM018	08.15.2013
drawn by:	■ checked by:
.II P	WTK









City of Novi - Landscape Cost Estimate

Landscape Plantings	Cost	Quantity	Ext. Cost
Deciduous Canopy Trees	\$400.00	49	\$19,600.00
Street Trees	\$325.00		\$0.00
Evergreen Trees	\$325.00	36	\$11,700.00
Sub-Canopy Ornamental Trees	\$250.00	13	\$3,250.00
Shrubs	\$50.00	407	\$20,350.00
Perennials	\$15.00	270	\$4,050.00
Sod / Sq. Yd.	\$6.00	3,955	\$23,730.00
Irrigation			\$7,500.00
Shredded Hardwood Bark Mulch	\$35.00	60 cy	\$2,130.00

TOTAL

LANDSCAPE REQUIREMENT CALCULA							
Adjacent to Public Rights-of-Way		Required Canopy / Evergreen	Required Sub- Canopy	Required Landscape Planting Beds (sq. ft.)	Canopy / Evergreen Provided	Sub- Canopy Provided	Landscape Planting Beds (sq. ft. Provided
Masonry Wall provide in lieu of greenbelt/berm requir	ement.	210,8,00,	canopy	2000 (04) (07)	. , , , , ,	77077400	
One canopy or large evergreen tree per 35 l.f. of right-							
	280 l.f. / 35 =	8			8		
Two sub-canopy trees per 20 l.f. of right-of-way.							
	280 l.f. / 20 =		14			8	
Area between sidewalk & curb - No Parking:							
One canopy tree per 45 l.f. of right-of-way							
	280 l.f. / 45 =	7			0		
Duilding Foundation Landscane Descripements							
Building Foundation Landscape Requirements	_						
Perimeter of buildings multiplied by 8 feet.	005160			7.000			5 527
1,297 l.f 302 l.f. (drives) = 995 l.f.	995 l.f. x 8 =			7,960			5,537
Multi-Family / Attached Dwelling Units							
Three canopy or large evergreen trees per dwelling un	it						
	20 D.U. x 3 =	60			60		
One canopy tree per 35 l.f. of interior roadway							
(excluding where adjacent to right-of-way,							
driveways & parking entrance drive.)							
897 l.f 334 l.f. (drives) = 563 l.f.	563 l.f. / 35 =	16			10		
Additional Woodland Replacement Tree Requirements	for Phase 1	4			0		
R	equired Total:	95	14	7,960	78	8	5,537
P	rovided Total:	78	8	5,537			
Woodland Replacent trees required for Phase 1		99					
Multi-Family / Attached Dwelling Unit trees required for	or Phase 1	15					
Total Tree Requirements for Phase 1		114					
Total existing trees from Phase 1		110	(3 Transpla	nts Proposed)			
Additional Woodland Replacement Tree Requiremen	X7070000	4	1				

\$92,310.00

*NOTE: ALL LANDSCAPE AREAS SHALL BE IRRIGATED.

A DESIGN/BUILD IRRIGATION COMPANY SHALL SALVAGE AND RETROFIT EXISTING SYSTEM TO THE EXTENT FEASIBLE.

AN AS-BUILT DRAWING OF THE NEW SYSTEM SHALL BE PREPARED UPON COMPLETION AND COPIES SHALL BE SUBMITTED TO THE DEVELOPER AND CITY OF NOVI.

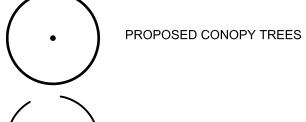


18161 W. Thirteen Mile Rd, Suite B-4 Southfield, MI 48076 T:: 248.594.3220

LEGEND

F:: 248.594.3260

PROPOSED DRIVEWAY PROPOSED LAWN AREA





EXISTING STREET LIGHTS TO REMAIN



sheet title:

Landscape Plan

project title:

Charneth Fenn

Novi, Michigan

prepared for: Robertson Brothers 6905 Telegraph Rd. Suite 200 Bloomfeild Hills Michigan

Phone: 248.644.3460

■ job number:	■ date:
LM018	08.15.2013
drawn by:	■ checked by:
II D	\/\/TK

■ revisions:



MATCHLINE SHEET L-1 MATCHLINE SHEET L-2 00 WETLAND 'A' (STATE REGULATED) LOW-PROFILE PRAIRIE SEED MIX WITH EROSION CONTROL BLANKET 0.495 ACRES 128 SUNSET DRIVE WALKERTON, INDIAN 46574 574.586.3400 WWW.CARDNOJFNEW.COM/NURSERY 75' REAR YARD SETBACK SET IRON EDGE OF WATER REGULATED WETLAND - 20' SANITARY SEWER _/ ESMT. L.10426, P.497 / 20' SANITARY SEWER / ESMT. L.10611, P.045 N 365935.5 E 13362610 N88°28'00"W 280.07 N 365925.67 E 13362330.95 (P.D.A. N89°24'00"E) TAX I.D. 22-10-400-024 H & S Co. 32605 W. TWELVE MILE ROAD SUITE 290 LANDSCAPE PLAN (SOUTH END)

PLANT SCHEDULE

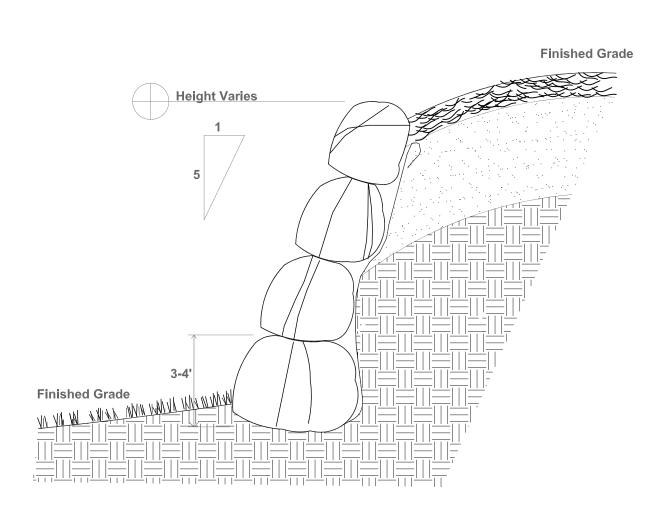
SYMBOL	QTY.	BOTANICAL NAME	COMMON NAME	SIZE	SPACING*	ROOT
TREES			•			
AC	13	Abies concolor	White Fir	8-9'		B&B
AR	5	Acer rubrum 'Red Sunset'	Red Sunset Red Maple	2.5" cal.		B&B
CK	4	Cornus kousa	Kousa Dogwood	7-8'		B&B
LS	7	Liquidambar styraciflua	American Sweetgum	2.5" cal.		B&B
MR	3	Malus 'Royal Raindrops'	Royal Raindrops Flowering Crab - multistem	7-8'		B&B
MS	6	Malus 'Sugar Tyme'	Sugar Tyme Flowering Crab	2.0" cal.		B&B
PA	9	Platanus x acerifolia 'Bloodgood'	Bloodgood London Planetree	2.5" cal.		B&B
PG	23	Picea glauca	White Spruce	7-8'		B&B
QB	14	Quercus bicolor	Swamp White Oak	2.5" cal.		B&B
П	6	Tilia tomentosa 'Sterling'	Sterling Silver Linden	2.5 " cal.		B&B
UA	7	Ulmus americana 'Princeton'	Princeton American Elm	2.5" cal.		B&B
ZS	1	Zelkova serrata 'Green Vase'	Green Vase Zelkova	2.5" cal.		B&B

SHRUBS						
HP	22	Hydrangea paniculata 'Quick Fire'	Quick Fire Panicle Hydrangea	5 gal.	4'	Cont.
JC	30	Juniper chinensis 'Gold Coast'	Gold Coast Juniper	3 gal.	3'	Cont.
JH	22	Juniperus horizontalis 'Hughes'	Hughes Juniper	3 gal.	3'	Cont.
JS	21	Juniperus sabina 'Broadmoor'	Broadmoor Juniper	3 gal.	3'	Cont.
RA	48	Ribes alpinum 'Green Jeans'	Green Jeans Alpine Current	5 gal.	3'	B&B/Cont.
RN	94	Rosa 'Nearly Wild'	Nearly Wild Rose	3 gal.	3'	Cont.
SJ	56	Spiraea japonica 'Goldflame'	Goldflame Spiraea	3 gal.	3'	Cont.
SM	41	Syringa meyeri 'Palibin'	Dwarf Korean Lilac	5 gal.	4'	B&B/Cont.
TD	65	Taxus densiformis	Dense Yew	24"	30"	B&B

PERENNIA	LS & ORN	AMENTAL GRASSES				
CKF	16	Calamagrostis x acutiflora 'Karl Foerster'	Karl Foerster Feather Reed Grass	2 gal.	30"	Cont.
EP	38	Euphorbia polychroma 'Bonfire'	Bonfire Cushion Spurge	1 gal.	18"	Cont.
GR	120	Geranium 'Rozanne'	Rozanne Cranesbill	1 gal.	18"	Cont.
MSS	9	Miscanthus sinensis 'Silberfeder'	Silverfeather Japanese Silver Grass	3 gal.	5'	Cont.
NF	15	Nepeta x faassenii 'Walker's Low'	Walker's Low Catmint	1 gal.	24"	Cont.
SA	72	Sedum 'Autumn Fire'	Autumn Fire Sedum	1 gal.	18"	Cont.

TRANSPLANTED TREE	ES / SHRUBS		
3	Honey Locust	2.5"	
5	Korean Spice Viburnum	3'	

^{*} Spacing is provided as a guideline and is approximate. Plants should be evenly and uniformly distributed throughout the area designated on the plans.



BOULDER RETAINING WALL DETAIL


NTS



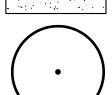
18161 W. Thirteen Mile Rd, Suite B-4 Southfield, MI 48076

T:: 248.594.3220 F:: 248.594.3260

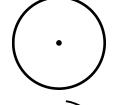
LEGEND



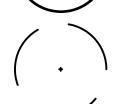
PROPOSED DRIVEWAY



PROPOSED LAWN AREA



PROPOSED CONOPY TREES



EXISTING CANOPY TREES TO REMAIN



EXISTING STREET LIGHTS TO REMAIN



sheet title:

Landscape Plan

■ project title:

Charneth Fenn

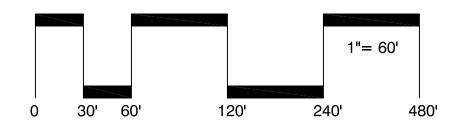
Novi, Michigan prepared for:

Robertson Brothers 6905 Telegraph Rd. Suite 200 Bloomfeild Hills Michigan

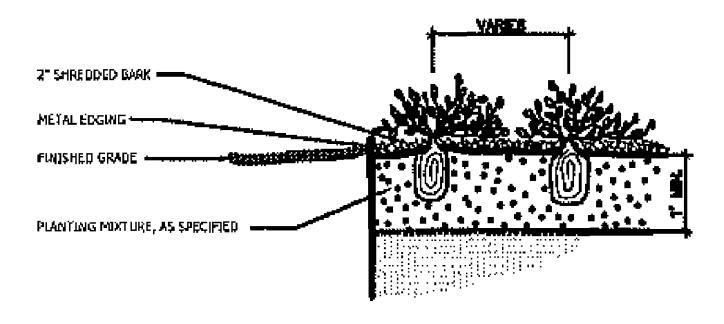
Phone: 248.644.3460

■ job number:	■ date:
LM018	08.15.2013
drawn by:	■ checked by:
	\A/TIZ

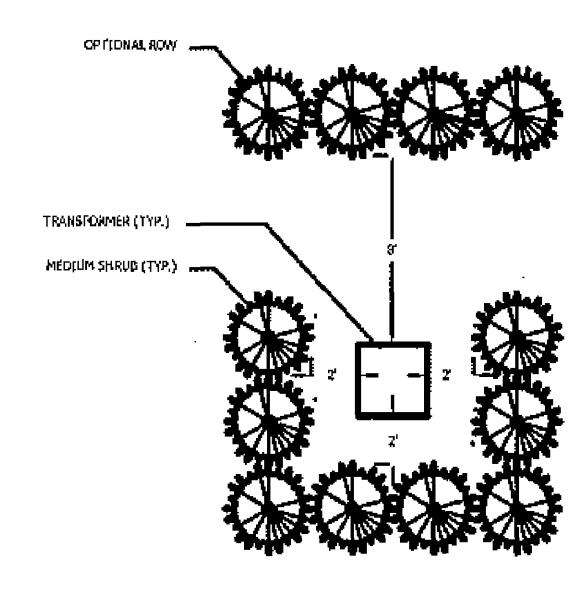
■ revisions:



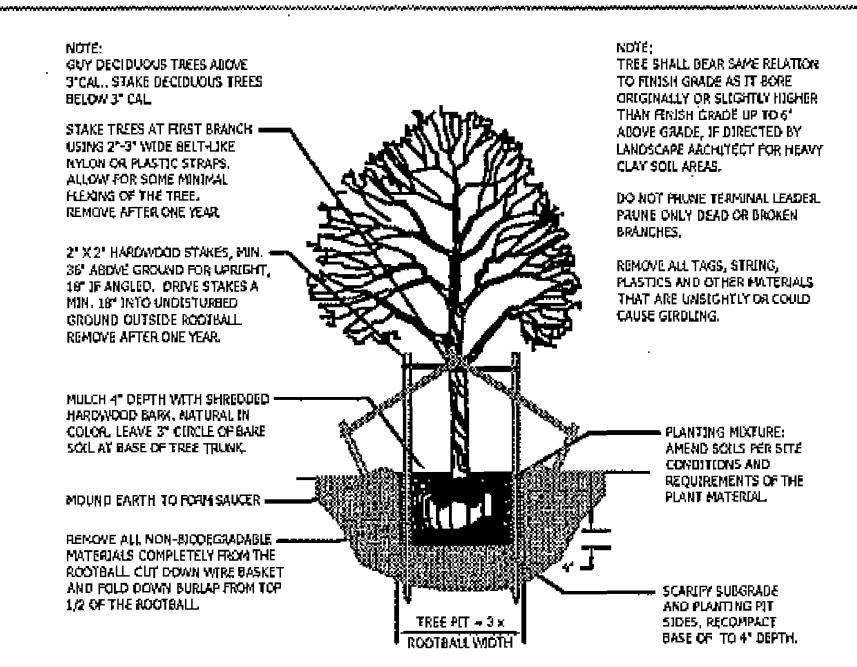
SHRUB PLANTING DETAIL



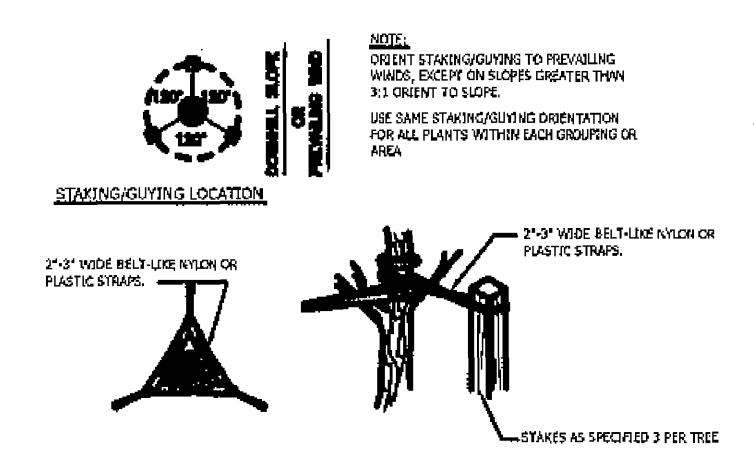
PERENNIAL PLANTING DETAIL



TRANSFORMER SCREENING DETAIL



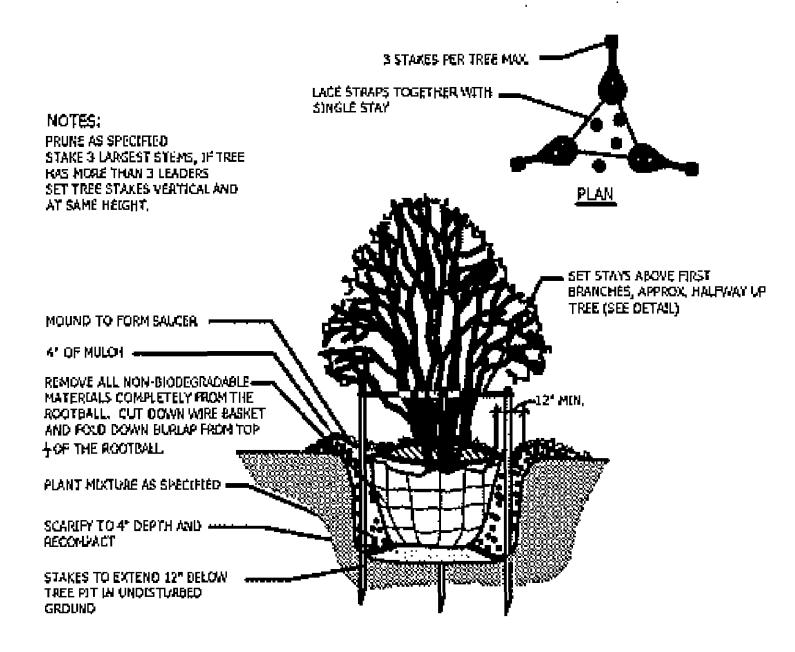
DECIDUOUS TREE PLANTING DETAIL



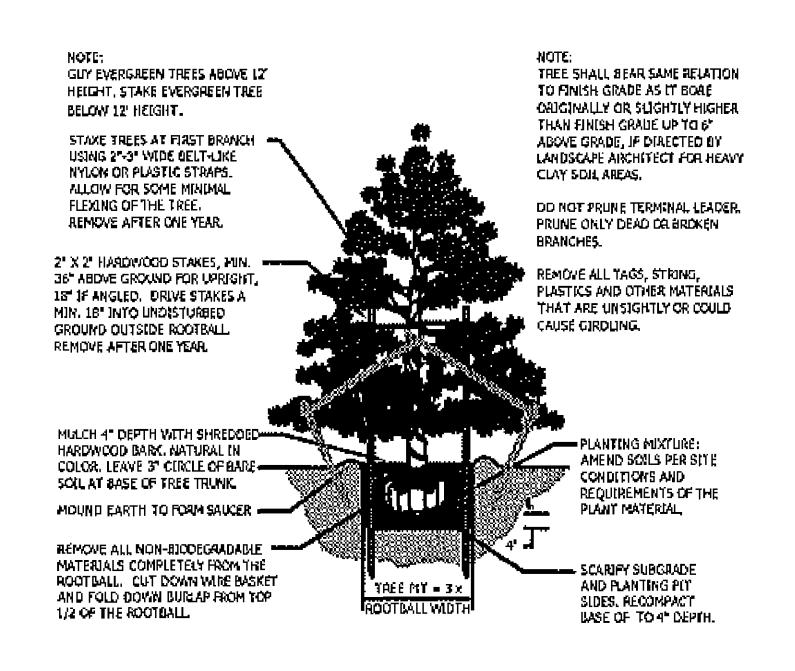
GUYING DETAIL

STAKING DETAIL

TREE STAKING DETAIL



MULTI-STEM TREE PLANTING DETAIL



EVERGREEN TREE PLANTING DETAIL

CITY OF NOVI LANDSCAPE NOTES:

- I. ALL PLANT MATERIALS ARE TO BE INSTALLED IN A SOUND, WORKMAY-LIKE MANNER AND IN ACCORDANCE WITH THE CURRENT CITY OF NOW PLANTING REQUIREMENTS
- 2, ALL PLAYT MATERIALS SHALL BE INSTALLED BETWEEN MARCH 15th AND NOVEMBER 15th.
- 3. ALL PLANT MATERIALS ARE TO BE NORTHERN NURSERY GROWN NO.) CRACE AND INSTALLED ACCORDING TO ACCEPTED PLANTING PROCEDURES. ALL PLANT MATERIALS SHALL CONFORM TO THE CURRENT AAN STANDARDS FOR NURSERY STOCK. THEY SHALL BE PLANTED ACCORDING TO THE CITY OF NOVI PLANTING DETAILS AND SPECIFICATIONS. THE CITY SHALL HAVE THE RIGHT TO INSPECT THE PLANT MATERIALS PRIOR TO PLANTING AND TO REJECT ANY PLANT MATERIALS DEEMED NOT TO MEET THE STANDARDS OF THE ZONLING ORDINANCE.
- 4. ALL TREES SHALL HAVE A CENTRAL LEADER AND A RADIAL BRANCHING STRUCTURE, PARK GRADE TREES ARE NOT ACCEPTABLE. ALL TREES SHALL BE BALLED AND BURLAFFED (BBB).
- 5. ANY DECIDUOUS CANOPY TREES WITH BRANCHES THAT MIGHT TEND TO DEVELOP INTO "V" CROTCHES SHALL BE SUBORDINATED SO AS NOT TO BECOME DOMINANT BRANCHES.
- 6. MULCH SHALL BE NATURAL COLOR, FINELY SHREDDED HARDWOOD BAAK FOR ALL PLANTINGS. 4" THICK FOR TREES IN 4-FOOT DIAMETER CIRCLE WITH 3" PULLED AWAY FROM TRUNK. 3" THICK FOR SHRUBS AND SHRUB BEOS AND 2" THICK BARK FOR PERENNIALS.
- 7. ALL PLANT MATERIAL SHALL BE WARRANTIED FOR TWO (2) FULL YEARS AFTER DATE OF ACCEPTANCE BY THE CITY IF NOVI. ALL UNHEALTHY AND DEAD MATERIAL SHALL BE REPLACED WITHIN ONE (1) YEAR OR THE NEXT APPROPRIATE PLANTING PERIOD WHICH EVER COMES FIRST.
- 8. ALL PLANT MATERIAL SHALL BE MAINTAINED IN A HEALTHY GROWING CONDITION, INCLUDING WATERING, CULTIVATION, WEED CONTROL AND SOIL ENRICHMENTS AS MAY BE NECESSARY.
- 9. A MINIMUM OF ONE WEED CONTROL CULTIVATION FER MONTH OCCURING IN DUNE, JULY AND AUGUST SHALL, BE PERFORMED DURING THE TWO-YEAR ESTABLISHMENT PERSOD.
- 10. ANY SUBSTITUTIONS OR DEVIATIONS FROM THE LANDSCAPE PLAN MUST BE AFROVED IN WRITING BY THE CITY OF NOVI PRIOR TO INSTALLATION.
- 11. ALE TREE WRAP, STAKES, AND GUYS MUST BE REMOVED BY JULY 1ST FOLLOWING THE FIRST WINTER SEASON AFTER INSTALLATION.
- 12. ALL LANOSCAPE AREAS ARE TO BE MAINTAINED IN HEALTHY GROWING CONDITION FREE OF DEBALS AND REPUSE AND IN CONFORMANCE WITH THE APPROVED LANDSCAPE PLAN.
- 13. ALL LANDSCAPE AREAS ARE TO BE WATERED BY A PULLY AUTOMATIC TRANSATION
- 14. CONTRACTOR TO REMOVE AIRCONSTRUCTION DEBRES AND EXCESS MATERIALS FROM THE SITE PRIOR TO FINAL ACCEPTANCE.
- 15. PLANT MATERIALS, EXCEPT SOD, GAOUND COVERS, AND CREEPING VINE TYPE PLANTINGS,
- SHALL NOT BE LOCATED WITHIN FOUR (4) PEET OF THE PROPERTY LINE.

 16. ALL TRANSFORMERS ARE TO BE SCREENED ON THREE SIDES (MIN.) IN ACCORDANCE WITH
- DETAIL THIS SIEET).

 17. ALL BERMS MUST BE PLANTED WITH A COMBINATION OF TREES, SHRUBS, SOD OR OTHER.

THE CITY OF NOVI ORDINANCE AND SO AS TO NOT CONFLICT WITH DIE RESTRICTIONS. (SEE

18. THE OWNER IS RESPONSIBLE FOR REQUEST OF FINAL INSPECTION AND ACCEPTANCE OF THE LANDSCAPE AT THE END OF THE 2-YEAR GUARANTEE PERSOD.

EVERGREEN GROUND COVERS,

- 19. THE PROVIDER OF THE FINANCIAL GUARANTEE FOR THE LANDSCAFE INSTALLATION SHALL BE FULLY RESPONSIBLE FOR COMPLETION OF THE LANDSCAFE INSTALLATION AND MAINTENANCE PER THE APPROVED LANDSCAPE PLAN AND APPLICABLE CITY ORDINANCES.
- The details and notes shown on this page are standards. These details are not all inclusive and are not ment to substitute for any ordinance or code requirement. For complete landscape requirements, see the zoning ordinance landscape section 2509, the landscape design manual and the appropriate references within the applicable zoning classification and any other applicable code requirements.

CALL MESS ON

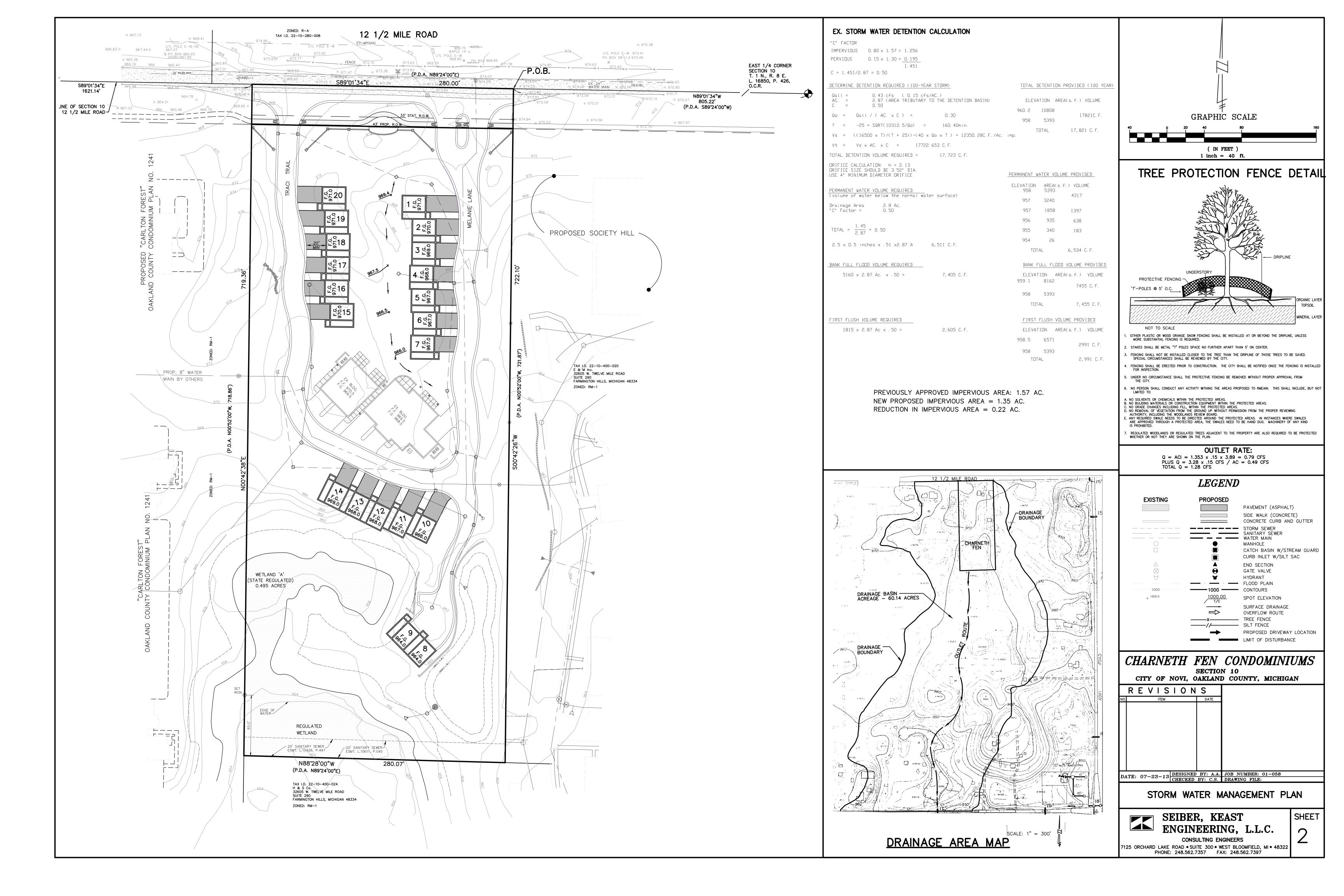
LANDSCAPE DETAILS

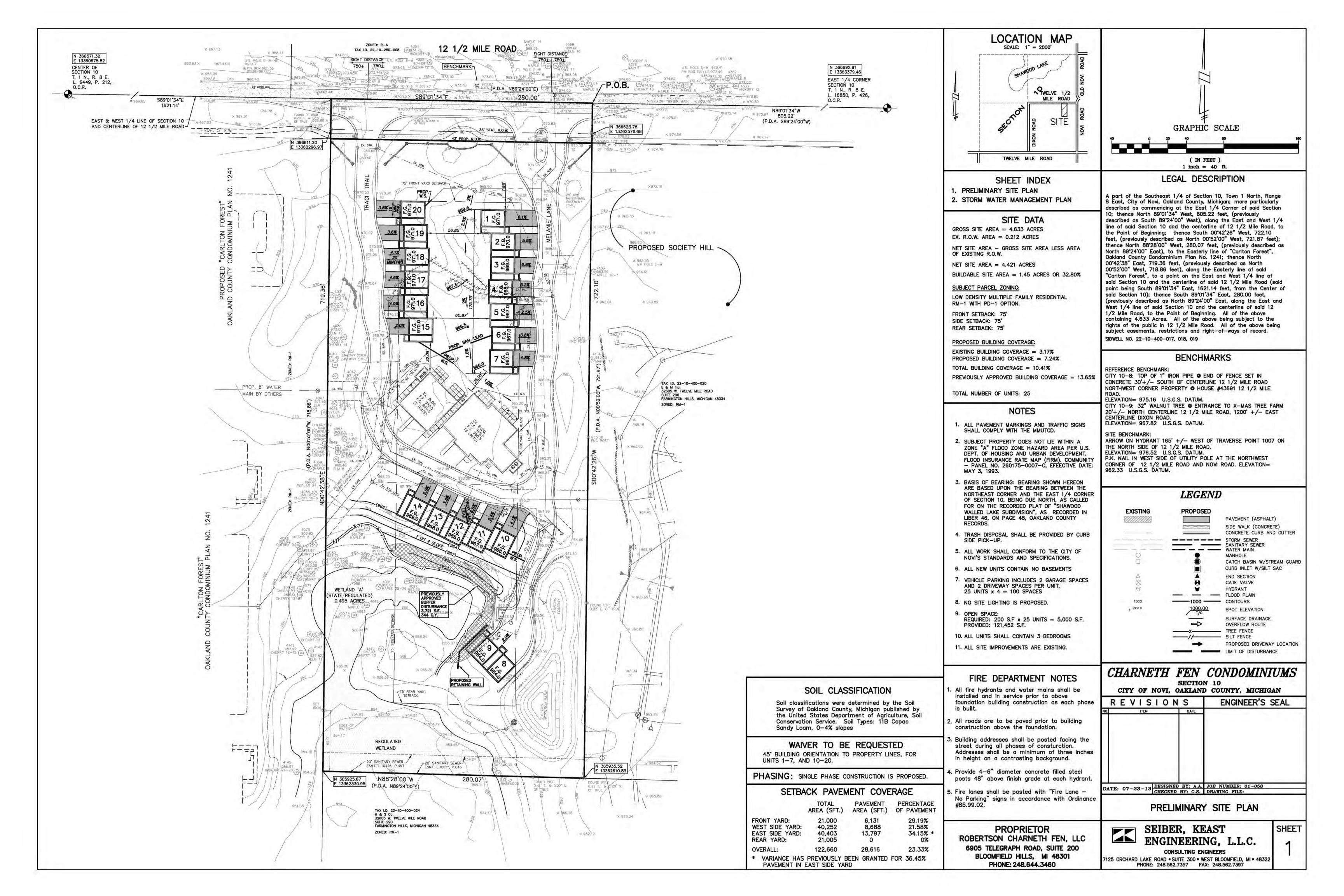
<u>-----</u>

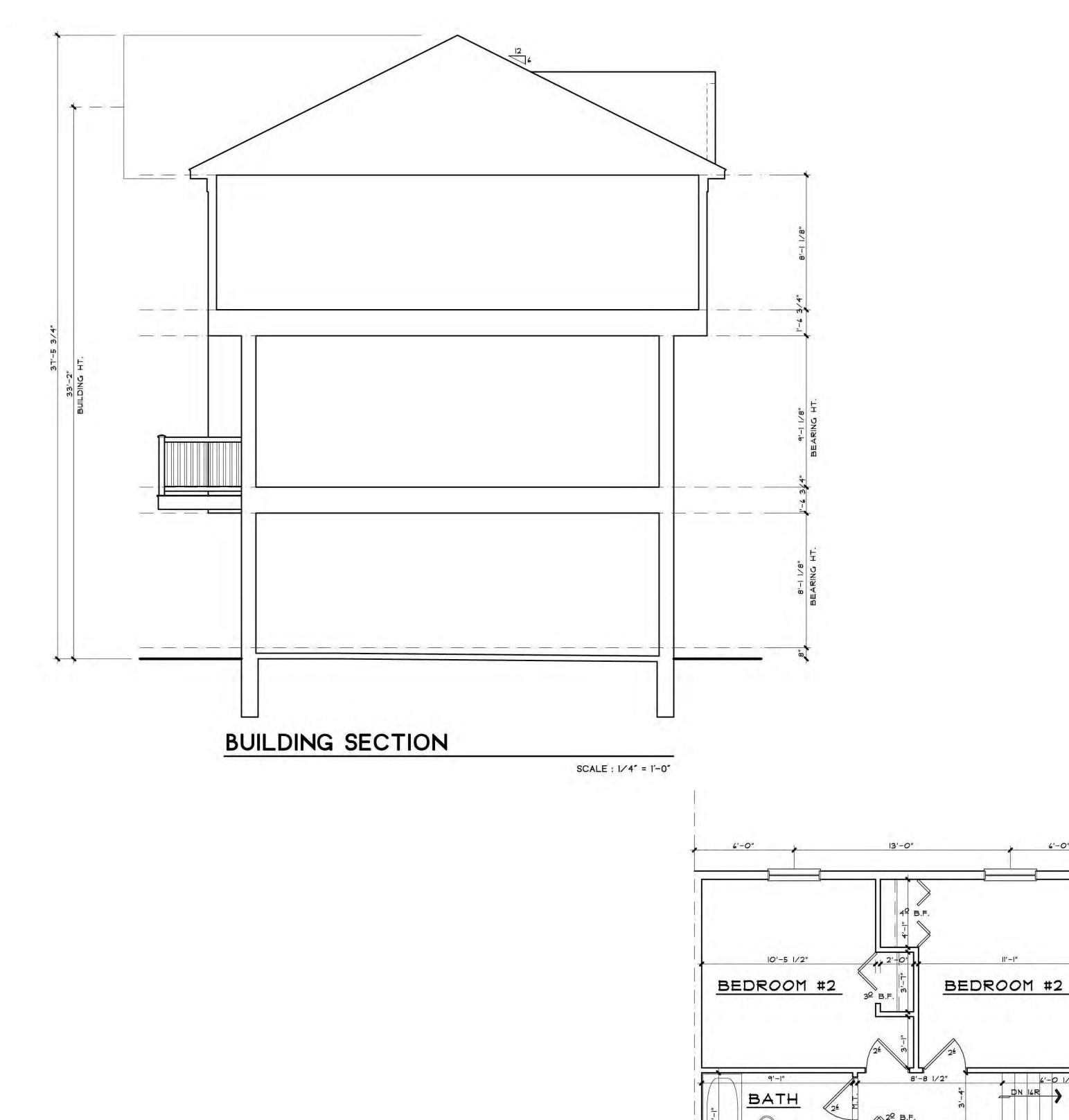
EDIY. DA ZAMONDES PURPORE LEATURE CONTROL SERVICE REVISIONS:

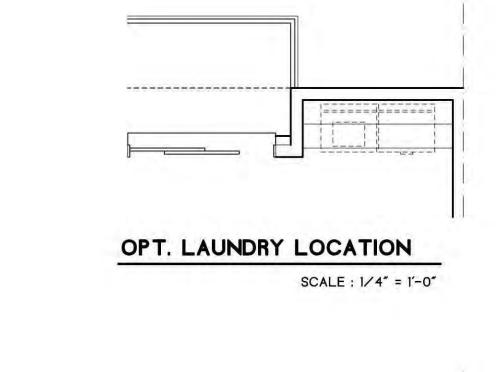
SHEET:

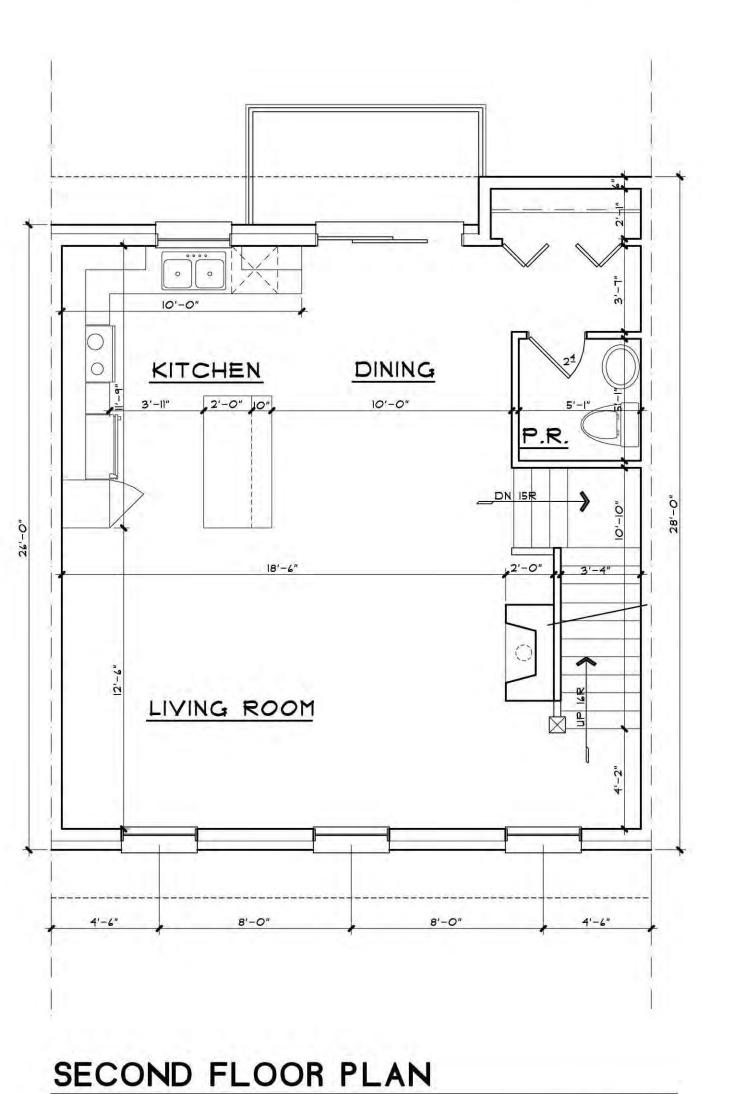
08-01-06 08-01-06

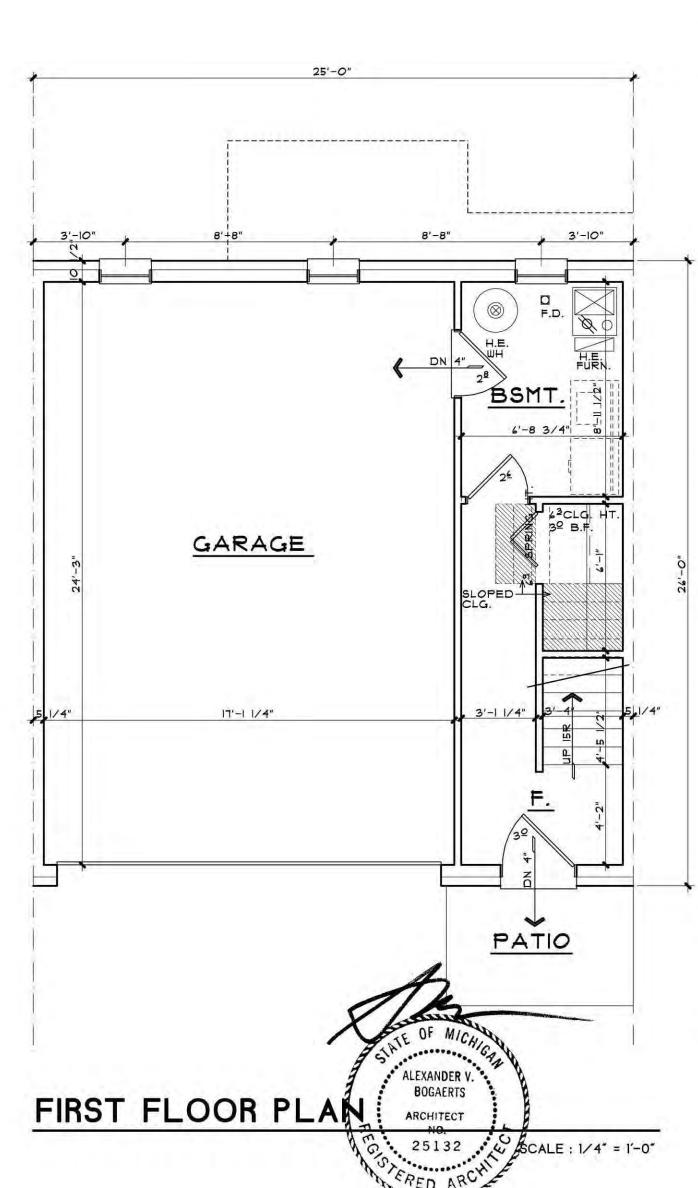








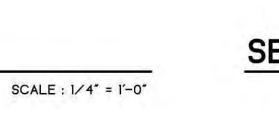




SQUARE FOC	TAGE
IST FLOOR	194 SQ FT
2ND FLOOR	664 SQ FT
3RD FLOOR	750 SQ FT
TOTAL	1608 SQ FT



OWNER'S BEDROOM



0 1/2"

DN 14R

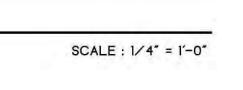
DN 14R

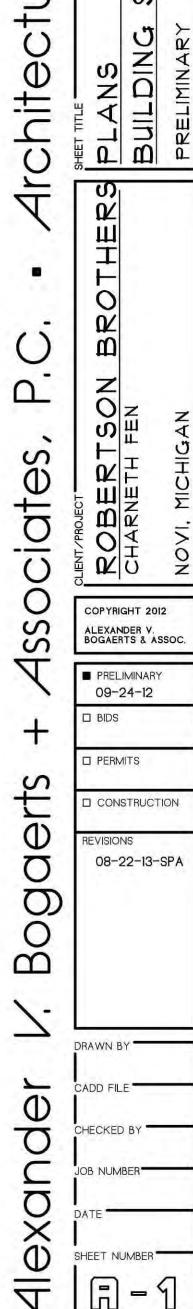
LEDGE

W.I.C.


4'-1 1/2"

BATH






Planning



RIGHT SIDE ELEVATION

SCALE: 1/4"=1'-0"



LEFT SIDE ELEVATION

SCALE: 1/4"=1'-0"



REAR ELEVATION

SCALE: 1/4"=1'-0"

Roof Shingles: Tamko Heritage – Color: Moire Black Cement Siding: James Hardy – Color: Monterey Taupe Brick: Brickcraft – Color: Wabash Shutters: Ply Gem Richwood – Color: Black Doors: Color: Caviar – SW6990 Garage Doors & Trim: Color: Xtra White SW 7006



FRONT ELEVATION

SCALE: 1/4"=1'-0"




Planning **4rchitecture** ELEVATIONS ROBERTSON CHARNETH FEN Bogaerts

■ PRELIMINARY 09-24-12

PERMITS CONSTRUCTION

08-22-13-SPA

41exander



RIGHT SIDE ELEVATION

SCALE: 1/4"=1'-0"

SCALE: 1/4"=1'-0"





LEFT SIDE ELEVATION

FRONT ELEVATION



SCALE: 1/4"=1'-0"

SCALE: 1/4"=1'-0"

Planning Bogaerts

ROBERTSON CHARNETH FEN

■ PRELIMINARY 09-24-12 PERMITS

□ CONSTRUCTION

08-22-13-SPA

41exander