CITY OF NOVI CITY COUNCIL DECEMBER 20, 2021



SUBJECT: Approval to adopt an Act 51 New Street Resolution accepting Crescent

Boulevard (from Adell Center Drive south to Grand River Avenue) and Lambert Drive as public, adding 0.40 miles of roadway to the City's public

street system.

SUBMITTING DEPARTMENT: Department of Public Works, Engineering Division

BACKGROUND INFORMATION:

Following the completion of both Main Street and Market Street, the City of Novi has been working towards connecting a "ring-road" around the Novi Road and Grand River Avenue intersection. A fully functioning ring-road will greatly increase the economic value of abutting properties and time lessen the amount of traffic in and around that intersection.

Since 1997, the City has been acquiring right-of-way along the future alignment of Crescent Boulevard and Industrial Spur (now officially renamed "Lambert Drive") in the northwest quadrant, through primarily the General Filters and Comau International properties.

The City issued the Notice-to-Proceed to its contractor on April 29, 2019, to begin construction of the current Crescent Boulevard and Lambert Drive and officially opened-to-traffic on May 20, 2021. The approximate length of the newly completed and opened Crescent Boulevard and Lambert Drive is 1,425 feet and 663 feet, respectively.

The enclosed resolution satisfies the Michigan Department of Transportation requirement for adding 0.40 miles of roadway to Act 51 funding.

RECOMMENDED ACTION: Approval to adopt an Act 51 New Street Resolution accepting Crescent Boulevard (from Adell Center Drive south to Grand River Avenue) and Lambert Drive as public, adding 0.40 miles of roadway to the City's public street system.

CITY OF NOVI

COUNTY OF OAKLAND, MICHIGAN

RESOLUTION

NEW STREET ACCEPTANCE

Crescent Boulevard and Lambert Drive

Minutes of a Meeting of the City Council of the City of Novi, County of Oakland, Michigan, held in the City Hall of said City on December 20, 2021, at 7:00 o'clock P.M. Prevailing Eastern Time.

PRESENT: Councilmembers
ABSENT: Councilmembers
The following preamble and Resolution were offered by Councilmemberand supported by Councilmember
WHEREAS ; the City's Act 51 Program Manager is requesting formal acceptance of Crescent Boulevard and Lambert Drive and,
WHEREAS ; that said streets are located within a City right-of-way that is under the control of the City of Novi, and,
WHEREAS ; that Crescent Boulevard and Lambert Drive were open to the public since June 2021.
NOW THEREFORE, IT IS THEREFORE RESOLVED that the Mayor and Novi City Council hereby accept Crescent Boulevard and Lambert Drive and direct such to be included in the City's public street system.
AYES:
NAYS:

RESOLUTION DECLARED ADOPTED.

Cortney Hanson, City Clerk	

CERTIFICATION

I hereby certify that the foregoing is a true and complete copy of a resolution adopted by the City Council of the City of Novi, County of Oakland, and State of Michigan, at a regular meeting held this 20th day of December, 2021 and that public notice of said meeting was given pursuant to and in full compliance with Act No. 267, Public Acts of Michigan, 1976, and that the minutes of said meeting have been kept and made available to the public as required by said Act.

Cortney Hanson, City Clerk City of Novi



Map Author. Aaron J. Staup Date: December 6, 2021 Project: Crescent Boulevard and Lambert Drive Version #: 1

Amended By: Date:

Department

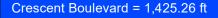
MAP INTERPRETATION NOTICE

Map information depicted is not intended to replace or substitute to any official or primary source. This map was intended to meet National Map Accuracy Standards and use the most recent, accurate sources available to the people of the City of Novi. Boundary measurements and area calculations are approximate and should not be construed as survey measurements performed by a lignered Michigan Surveyor as defined in Michigan Public Act 132

Lambert Drive = 663.44 ft



Centerline of New Streets







City of Novi


Engineering Division lepartment of Public Works 26300 Lee BeGole Drive Novi, MI 48375 cityofnovi.org

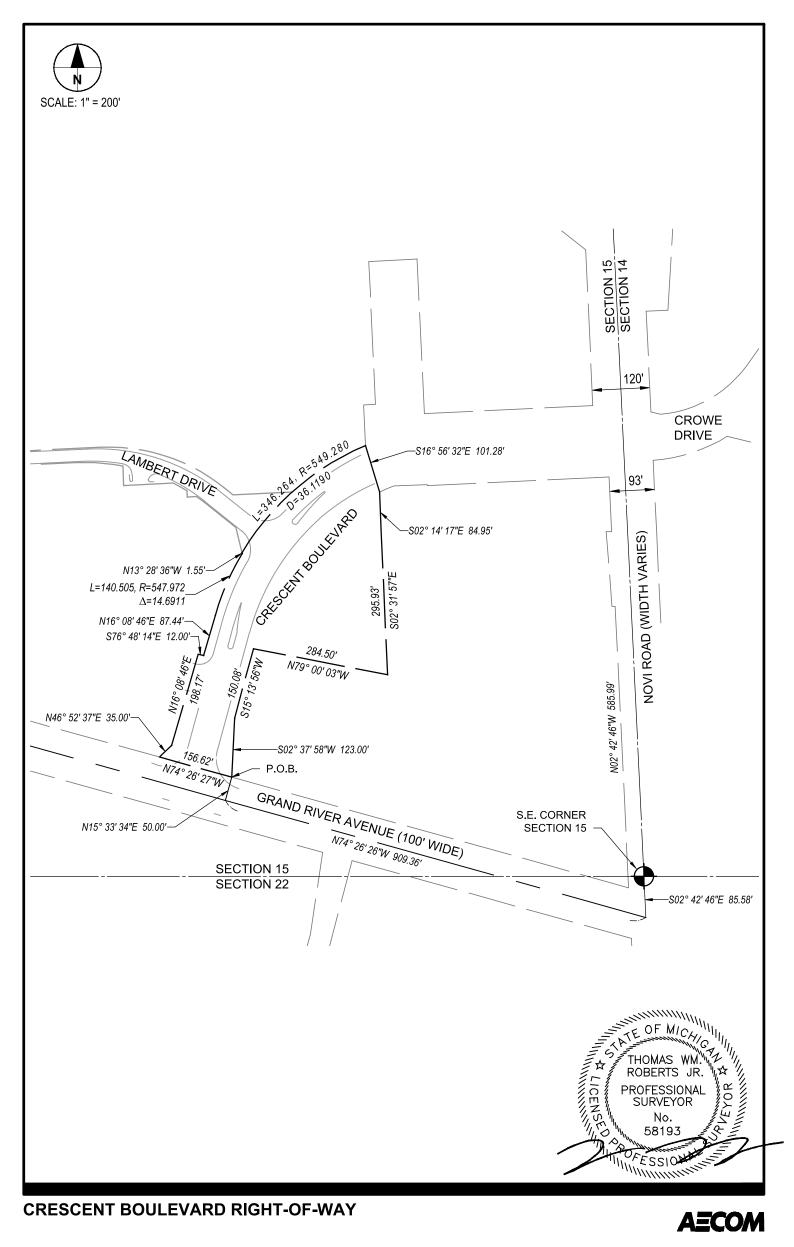




LEGAL DESCRIPTION
CRESCENT BOULEVARD RIGHT-OF-WAY

PART OF THE SOUTHEAST 1/4 CORNER OF SECTION 15, TOWN 1 NORTH, RANGE 8 EAST, CITY OF NOVI, OAKLAND COUNTY, MICHIGAN. DESCRIBED AS: COMMENCING FROM THE SOUTHEAST CORNER OF SAID SECTION 15, ALONG THE EAST LINE OF SAID SECTION 15, SAID LINE ALSO BEING THE CENTER LINE OF NOVI ROAD, S 2° 42' 46" E, 85.58 FEET TO A POINT ON THE CENTER LINE OF GRAND RIVER AVENUE; THENCE N 74° 26' 27" W, 909.36 FEET ALONG SAID CENTER LINE; THENCE N 15° 33' 34" E, 50.00 FEET TO A POINT ON THE NORTHERLY RIGHT-OF-WAY LINE OF GRAND RIVER AVENUE, SAID POINT BEING THE POINT OF BEGINNING; THENCE N 74° 26' 27" W, 156.62 FEET ALONG SAID RIGHT-OF-WAY LINE; THENCE N 46° 52' 37" E, 35.00 FEET; THENCE N 16° 08' 46" E, 198.17 FEET; THENCE S 76° 48' 14" E, 12.00 FEET; THENCE N 16° 08' 46" E, 87.44 FEET; THENCE ALONG A CURVE TO THE RIGHT, HAVING A RADIUS OF 547.97 FEET, AND WHOSE LONG CHORD BEARS N 23° 29' 30" E, 140.12 FEET; THENCE N 13° 28' 36" W, 1.55 FEET; THENCE ALONG A NON-TANGENTIAL CURVE TO THE RIGHT, HAVING A RADIUS OF 549.28 FEET, AND WHOSE LONG CHORD BEARS N 49° 02' 23" E, 340.56 FEET; THENCE S 16° 56' 32" E, 101.28 FEET; THENCE S 02° 14' 17" E, 84.95 FEET; THENCE S 02° 31' 57" E, 295.93 FEET; THENCE N 79° 00' 03" W, 284.50 FEET; THENCE S 15° 13' 56" W, 150.08 FEET; THENCE S 02° 37' 58" W, 123.00 FEET TO THE POINT OF BEGINNING.





LEGAL DESCRIPTION LAMBERT DRIVE RIGHT-OF-WAY

PART OF THE SOUTHEAST 1/4 CORNER OF SECTION 15, TOWN 1 NORTH, RANGE 8 EAST, CITY OF NOVI, OAKLAND COUNTY, MICHIGAN. DESCRIBED AS: COMMENCING FROM THE SOUTHEAST CORNER OF SAID SECTION 15, ALONG THE EAST LINE OF SAID SECTION 15, SAID LINE ALSO BEING THE CENTER LINE OF NOVI ROAD, S 02° 42' 46" E, 85.58 FEET TO A POINT ON THE CENTER LINE OF GRAND RIVER AVENUE; THENCE N 74° 26' 27" W, 909.36 FEET ALONG SAID CENTER LINE; THENCE N 15° 33' 34" E, 50.00 FEET TO A POINT ON THE NORTHERLY RIGHT-OF-WAY LINE OF GRAND RIVER AVENUE; THENCE N 74° 26' 27" W, 156.62 FEET ALONG SAID RIGHT-OF-WAY LINE; THENCE N 46° 52' 37" E, 35.00 FEET; THENCE N 16° 08' 46" E, 198.17 FEET; THENCE S 76° 48' 14" E, 12.00 FEET; THENCE N 16° 08' 46" E, 87.44 FEET; THENCE ALONG A CURVE TO THE RIGHT, HAVING A RADIUS OF 547.97 FEET, AND WHOSE LONG CHORD BEARS N 23° 29' 30" E, 140.12 FEET; THENCE N 13° 28' 36" W, 1.55 FEET TO THE POINT OF BEGINNING:

THENCE N 13° 28' 35.9" W, 53.76 FEET; THENCE N 51° 19' 42" W, 72.79 FEET; THENCE ALONG A CURVE TO THE LEFT, HAVING A RADIUS OF 412.10 FEET, AND WHOSE LONG CHORD BEARS N 53° 35' 25" W, 32.53; THENCE S 87° 21' 05" W, 18.64 FEET; THENCE N 02° 40' 54" W, 13.15 FEET; THENCE ALONG A CURVE TO THE LEFT, HAVING A RADIUS OF 411.70 FEET, AND WHOSE LONG CHORD BEARS N 61° 17' 12" W, 32.37 FEET; THENCE S 87° 21' 05" W, 103.37 FEET; THENCE N 02° 40' 54" W, 40.44 FEET; THENCE ALONG A CURVE TO THE LEFT, HAVING A RADIUS OF 411.70 FEET, AND WHOSE LONG CHORD BEARS N 85° 50' 34" W, 97.57 FEET; THENCE S 87° 21' 05" W, 170.39 FEET; THENCE S 56° 41' 09" W, 38.04 FEET; THENCE S 03° 15' 52" E, 22.13 FEET; THENCE S 87° 06' 42" W, 25.08 FEET; THENCE N 02° 53' 18" W, 120.04 FEET; THENCE N 87° 06' 42" E, 25.00 FEET; THENCE S 02° 53' 19" E, 28.54 FEET; THENCE S 57° 56' 56" E, 35.71 FEET; THENCE N 87° 22' 22" E, 227.22 FEET; THENCE ALONG A CURVE TO THE RIGHT, HAVING A RADIUS OF 380.3000 FEET, AND WHOSE LONG CHORD BEARS S 73° 01' 46" E, 255.12; THENCE ALONG A CURVE TO THE RIGHT, HAVING A RADIUS OF 459.04 FEET, AND WHOSE LONG CHORD BEARS S 52° 21' 40" E, 17.02 FEET; THENCE S 51° 18' 15" E, 22.55 FEET; THENCE N 87° 21' 05" E, 123.19 FEET TO THE POINT OF BEGINNING.

