

## COMMUNITY DEVELOPMENT DEPARTMENT

45175 Ten Mile Road Novi, MI 48375 (248) 347-0415 Phone (248) 735-5600 Facsimile www.cityofnovi.org

# ZONING BOARD OF APPEALS STAFF REPORT

FOR: City of Novi Zoning Board of Appeals ZONING BOARD APPEALS DATE: April 14, 2020

REGARDING: 26181 Mandalay Circle, Parcel # 50-22-16-300-086 (PZ20-0004)

BY: Larry Butler, Deputy Director Community Development

### . GENERAL INFORMATION:

#### **Applicant**

Maen Jabboori

#### Variance Type

Dimensional Variance

#### **Property Characteristics**

Zoning District: Single Family Residential

Location: East of Beck Road and North of Eleven Mile Road

Parcel #: 50-22-16-300-086

### Request

The applicant is requesting a variance from the City of Novi Zoning Code Section 3.6.2.M.iii to remove vegetation from within a wetland setback. This property is zoned Single Family Residential (R-1).

#### **II. STAFF COMMENTS:**

### **III. RECOMMENDATION:**

The Zoning Board of Appeals may take one of the following actions:


1.	I	move	that	we	<u>grant</u>	the	variance	in	Case	No.	PZ20-00	<b>04</b> , so	ought	by for
								b	ecause	Petitic	ner has	shown	prac	
	dif	ficulty re	equiring	9							·			
							ner will be un e		_	-		nited w	ith res	pect
		(b) The	e prope	erty is u	ınique b	ecaus	se				·			
		(c) Pe	titioner	did no	ot create	e the c	condition be	caus	se					

Case # PZ20-0004

	(d) The relief granted will not unreasonably interfere with adjacent or surround properties because	ing
	(e) The relief if consistent with the spirit and intent of the ordinance beca	use
	(f) The variance granted is subject to:	
	1	
	2	
	3	
	4	
2. I	move that we <u>deny</u> the variance in Case No. <b>PZ20-0004</b> , sought	by
	r because Petitioner has not sho	
þi	actical difficulty requiring	•
	(a) The circumstances and features of the proper including are not unique because the exist generally throughout the City.	_
	(b) The circumstances and features of the property relating to the variance request self-created because	are
	(c) The failure to grant relief will result in mere inconvenience or inability to attain hig economic or financial return based on Petitioners statements t	her hat
	(d) The variance would result in interference with the adjacent and surrounding proper by	ties
	(e) Granting the variance would be inconsistent with the spirit and intent of the ordinar to	ıce

Should you have any further questions with regards to the matter please feel free to contact me at (248) 347-0417.

Larry Butler Deputy Director Community Development City of Novi



45175 Ten Mile Road Novi, MI 48375 (248) 347-0415 Phone (248) 735-5600 Facsimile www.cityofnovi.org

# ZONING BOARD OF APPEALS APPLICATION

RECEIVED

JAN 2 1 2020

CITY OF NOVI COMMUNITY DEVELOPMENT

#### APPLICATION MUST BE FILLED OUT COMPLETELY

ADDRESS 26181 MANDRIAM CIRCLE LOTINITESPACE # SIDNAL ADDRESS CROSS ROADS OF PROPERTY WITHIN A HOMEOWNER'S ASSOCIATION JURISDICTION?  DESTRUCTION WITHIN A HOMEOWNER'S ASSOCIATION JURISDICTION?  DESTRUCTION WITHIN A HOMEOWNER'S ASSOCIATION JURISDICTION?  REQUEST IS THE PROPERTY WITHIN A HOMEOWNER'S ASSOCIATION JURISDICTION?  WYES NO NO PROPERTY ON A NOTICE OF VIOLATION OR CITATION ISSUED?  DOES YOUR APPEAL RESULT FROM A NOTICE OF VIOLATION OR CITATION ISSUED?  DOES YOUR APPEAL RESULT FROM A NOTICE OF VIOLATION OR CITATION ISSUED?  DOES YOUR APPEAL RESULT FROM A NOTICE OF VIOLATION OR CITATION ISSUED?  II. APPLICANT INFORMATION  A. APPLICANT INFORMATION  A. APPLICANT INFORMATION  A. APPLICANT WITHIN A HOMEOWNER'S ASSOCIATION JURISDICTION?  DOES YOUR APPEAL RESULT FROM A NOTICE OF VIOLATION OR CITATION ISSUED?  DOES YOUR APPEAL RESULT FROM A NOTICE OF VIOLATION OR CITATION ISSUED?  DOES YOUR APPEAL RESULT FROM A NOTICE OF VIOLATION OR CITATION ISSUED?  DOES YOUR APPEAL RESULT FROM A NOTICE OF VIOLATION OR CITATION ISSUED?  DOES YOUR APPEAL RESULT FROM A NOTICE OF VIOLATION OR CITATION ISSUED?  DOES YOUR APPEAL RESULT FROM A NOTICE OF VIOLATION OR CITATION ISSUED?  DOES YOUR APPEAL RESULT FROM A NOTICE OF VIOLATION ISSUED?  DOES YOUR APPEAL RESULT FROM A NOTICE OF VIOLATION ISSUED?  DOES YOUR APPEAL RESULT FROM A NOTICE OF VIOLATION ISSUEDS.  TILLEPHONE NO.  TILLEPHONE NO.  TILLEPHONE NO.  DOES YOUR APPEAL RESULT FROM A NOTICE OF VIOLATION WITH JUNIOR INTO THE PROPERTY OWNER.  B. VARIANCE REQUESTED  INDICATE CROINANCE SECTION IS) AND VARIANCE REQUESTED:  D. SECTION VARIANCE SECTION IS) AND VARIANCE REQUESTED:  D. SECTION VARIANCE SECTION IS) AND VARIANCE REQUESTED:  D. SECTION VARIANCE SECTION VARIANCE REQUESTED:  D. SECTION VA	I. PROPERTY INFORMATION (Ad	Case)	Application Fee: \$200.00							
SIDVELL #   SIDVEL #   SIDV	PROJECT NAME / SUBDIVISION									
SIDMEL #   SO-22   6	ADDRESS 26181 MANDAL	AN CIRCLE	LOT/SIDIE/SPACE #							
CROSS ROADS OF PROPERTY  IS THE PROPERTY WITHIN A HOMEOWNER'S ASSOCIATION JURISDICTION®  PREQUEST IS FOR:    YES	SIDWELL #	May be	02141111011171000001119	ZBA Case #: PZ <u>Z</u>	.0- 0009					
Ves	CROSS ROADS OF PROPERTY									
DOES YOUR APPEAL RESULT FROM A NOTICE OF VIOLATION OR CITATION ISSUED? YES NO  II. APPLICANT BMAILON  A. APPLICANT BABBOOKER YPHOO, COM 248-640-01/8  NAME APPLICANT BABBOOKER YPHOO, COM 248-640-01/8  NAME APPLICANT FAX NO.  ADDRESS 2618 MANDALINY CIRCLE CITY STATE  REPHONENO, STATE  UPSCODE  III. TONING INFORMATION  A. ZONING DISTRICT  R-A ZR-1 R-2 R-3 R-4 RM-1 RM-2 MH  III. 1-2 RC TC-1 OTHER  III. Section 6.3.6.2. M. III Variance requested  2. Section Variance requested  3. Section Variance requested  4. Section Variance requested	9.0950-59.040	SSOCIATION JURISDICTION	Parameter Communication Commun							
III. ZONING INFORMATION  A. APPLICANT BEMAIL ADDRESS M 54BBOOKE LYAHOO, COM 248 640-01/8  TELEPHONE NO. 248 640-01/8  TELEPHONE NO. 248 640-01/8  TELEPHONE NO. 248 640-01/8  TELEPHONE NO. 348 640-01/8  FAX NO. 54BBOOKE CITY STATE ZIP CODE  TO GRANIZATION/COMPANY  B. PROPERTY OWNER OHECK HERE IF APPLICANT IS ALSO THE PROPERTY OWNER  Identify the person or organization that owns the subject property:  NAME SAME  ORGANIZATION/COMPANY  FAX NO.  ADDRESS  CITY STATE ZIP CODE  III. ZONING INFORMATION  A. ZONING INFORMATION  A. ZONING DISTRICT  R-A ZR-1 R-2 R-3 R-4 RM-1 RM-2 MH  I-1 I-2 RC TC TC-1 OTHER  INDICATE ORDINANCE SECTION (S) AND VARIANCE REQUESTED:  1. Section Variance requested  2. Section Variance requested  3. Section Variance requested  4. Section Variance requested					ROPERTY L SIGNAGE					
A. APPLICANT  NAME  MAG N  TROPOSES  ORGANIZATION/COMPANY  B. PROPERTY OWNER  Identify the person or organization that owns the subject property:  NAME  ORGANIZATION/COMPANY  B. PROPERTY OWNER  Identify the person or organization that owns the subject property:  NAME  SAME  ORGANIZATION/COMPANY  ADDRESS  CITY  STATE  ZIP CODE  CITY  STATE  ZIP CODE  III. ZONING INFORMATION  A. ZONING DISTRICT  R-A  R-A  R-1  R-2  R-3  R-4  RM-1  RM-2  MH  ITELEPHONE NO.  STATE  ZIP CODE  III. ZONING INFORMATION  A. ZONING DISTRICT  R-A  R-A  R-1  R-2  R-3  R-4  RM-1  RM-2  MH  ITELEPHONE NO.  STATE  ZIP CODE  III. ZONING INFORMATION  A. ZONING DISTRICT  R-A  R-A  R-1  R-C  R-C  R-C  R-C  R-C  R-C  R-C		OTICE OF VIOLATION OR	CITATION ISSUED?	S LI NO						
NAME SAME  ORGANIZATION/COMPANY  B. PROPERTY OWNER CHECK HERE IF APPLICANT IS ALSO THE PROPERTY OWNER  Identify the person or organization that owns the subject property:  NAME SAME  ORGANIZATION/COMPANY  ADDRESS  CITY STATE ZIP CODE  III. ZONING INFORMATION  A. ZONING INFORMATION  A. ZONING DISTRICT  R-A ZR-1 R-2 R-3 R-4 RM-1 RM-2 MH  III. IDENTIFY OF THE REQUESTED  INDICATE ORDINANCE SECTION (S) AND VARIANCE REQUESTED:  1. Section 3.6.2. M. III Variance requested  2. Section Variance requested  3. Section Variance requested  4. Section Variance requested  4. Section Variance requested  IV. FEES AND DRAWNINGS  A. FEES										
ORGANIZATION/COMPANY  ADDRESS 26181 MAMAKINY CIRCLE CITY STATE LYB CODE  B. PROPERTY OWNER CHECK HERE IF APPLICANT IS ALSO THE PROPERTY OWNER  Identify the person or organization that owns the subject property:  NAME SAME  ORGANIZATION/COMPANY  ADDRESS  CITY  STATE  LIP CODE  III. ZONING INFORMATION  A. ZONING DISTRICT  R-A ZR-1 R-2 R-3 R-4 RM-1 RM-2 MH  LIP CODE  III. JOHNANCE REQUESTED  INDICATE ORDINANCE SECTION (S) AND VARIANCE REQUESTED:  1. Section 3.6.2. M. III Variance requested 2. Section Variance requested 3. Section Variance requested 4. Section Variance requested 4. Section Variance requested  IV. FEES AND DRAWNINGS  A. FEES		M JABBOO	RIG YAHOO. COM		10-0118					
DORGANIZATION/COMPANY  ADDRESS  2 6 1 81 MANDACHY CIRCLE CITY DOUS  B. PROPERTY OWNER CHECK HERE IF APPLICANT IS ALSO THE PROPERTY OWNER  Identify the person or organization that owns the subject property:  NAME SAME  ORGANIZATION/COMPANY  FAX NO.  ADDRESS  CITY  STATE  ZIP CODE  III. ZONING INFORMATION  A. ZONING DISTRICT  R-A AR-1 R-2 R-3 R-4 RM-1 RM-2 MH  I-1 I-2 RC TC TC-1 OTHER  B. VARIANCE REQUESTED  INDICATE ORDINANCE SECTION (S) AND VARIANCE REQUESTED:  1. Section 3.6.3. M. III Variance requested  2. Section Variance requested  3. Section Variance requested  4. Section Variance requested  7. FEES AND DRAWNINGS  A. FEES		ORP		SAME	id.					
B. PROPERTY OWNER				FAX NO.						
B. PROPERTY OWNER	ADDRESS 26181 MAMA	LAY CIRCLE	CITY		ZIP CODE 48374					
OWTIS THE SUBject property:  NAME  AMB  ORGANIZATION/COMPANY  ADDRESS  CITY  STATE  ZIP CODE  III. ZONING INFORMATION  A. ZONING DISTRICT  R-A ZR-1 R-2 R-3 R-4 RM-1 RM-2 MH  I-1 I-2 RC TC TC-1 OTHER  B. VARIANCE REQUESTED  INDICATE ORDINANCE SECTION (S) AND VARIANCE REQUESTED:  1. Section Section Variance requested  2. Section Variance requested  3. Section Variance requested  4. Section Variance requested  IV. FEES AND DRAWNINGS  A. FEES				•						
NAME SAME  ORGANIZATION/COMPANY  ADDRESS  CITY  STATE  ZIP CODE  III. ZONING INFORMATION  A. ZONING DISTRICT  R-A R-1 R-2 R-3 R-4 RM-1 RM-2 MH  I-1 I-2 RC TC TC-1 OTHER  B. VARIANCE REQUESTED  INDICATE ORDINANCE SECTION (S) AND VARIANCE REQUESTED:  1. Section Section Variance requested  2. Section Variance requested  3. Section Variance requested  4. Section Variance requested  1V. FEES AND DRAWNINGS  A. FEES		EMAIL ADDRESS		CELL PHONE NO.						
ORGANIZATION/COMPANY  ADDRESS  CITY  STATE  ZIP CODE  III. ZONING INFORMATION  A. ZONING DISTRICT  R-A ZR-1 R-2 RC TC TC-1 OTHER  B. VARIANCE REQUESTED  INDICATE ORDINANCE SECTION (S) AND VARIANCE REQUESTED:  1. Section 3.6.2.M. III Variance requested  2. Section Variance requested  3. Section Variance requested  4. Section Variance requested  W. FEES AND DRAWNINGS  A. FEES	NAME			TELEPHONE NO.						
ADDRESS  CITY  STATE  ZIP CODE  III. ZONING INFORMATION  A. ZONING DISTRICT  R-A R-1 R-2 RC TC TC-1 OTHER  B. VARIANCE REQUESTED  INDICATE ORDINANCE SECTION (S) AND VARIANCE REQUESTED:  1. Section Section Variance requested  2. Section Variance requested  3. Section Variance requested  4. Section Variance requested  IV. FEES AND DRAWNINGS  A. FEES				FAVAIO						
III. ZONING INFORMATION  A. ZONING DISTRICT  R-A R-1 R-2 R-3 R-4 RM-1 RM-2 MH  I-1 I-2 RC TC TC-1 OTHER  B. VARIANCE REQUESTED  INDICATE ORDINANCE SECTION (S) AND VARIANCE REQUESTED:  1. Section Section Variance requested  2. Section Variance requested  3. Section Variance requested  4. Section Variance requested  1V. FEES AND DRAWNINGS  A. FEES	ORGANIZATION/COMPANY			PAX NO.						
A. ZONING DISTRICT    R-A	ADDRESS		CITY	STATE	ZIP CODE					
R-A R-1 R-2 R-3 R-4 RM-1 RM-2 MH    I-1	III. ZONING INFORMATION	III. ZONING INFORMATION								
B. VARIANCE REQUESTED INDICATE ORDINANCE SECTION (S) AND VARIANCE REQUESTED:  1. Section	A. ZONING DISTRICT									
B. VARIANCE REQUESTED INDICATE ORDINANCE SECTION (S) AND VARIANCE REQUESTED:  1. Section 3.6.2.M. III Variance requested 2. Section Variance requested 3. Section Variance requested 4. Section Variance requested  IV. FEES AND DRAWNINGS  A. FEES										
INDICATE ORDINANCE SECTION (S) AND VARIANCE REQUESTED:  1. Section_3.6.2.M. III Variance requested  2. Section										
1. Section 3.6.2.M. III Variance requested 2. Section Variance requested 3. Section Variance requested 4. Section Variance requested  IV. FEES AND DRAWNINGS  A. FEES										
2. Section	1 Section 3, 6, 2, M, 111	Variance requested	REMOVE VEGITI	gtion with -	SETBACK					
3. Section										
4. SectionVariance requested  IV. FEES AND DRAWNINGS  A. FEES										
IV. FEES AND DRAWNINGS  A. FEES										
A. FEES		variance requested								
$\square$ Single Family Residential (Existing) \$200 $\square$ (With Violation) \$250 $\square$ Single Family Residential (New) \$250										
☐ Multiple/Commercial/Industrial \$300 ☐ (With Violation) \$400 ☐ Signs \$300 ☐ (With Violation) \$400										
☐ House Moves \$300 ☐ Special Meetings (At discretion of Board) \$600										
B. DRAWINGS 1-COPY & 1 DIGITAL COPY SUBMITTED AS A PDF										
<ul> <li>Dimensioned Drawings and Plans</li> <li>Site/Plot Plan</li> <li>Existing &amp; proposed distance to adjacent property lines</li> <li>Location of existing &amp; proposed signs, if applicable</li> <li>Floor plans &amp; elevations</li> <li>Any other information relevant to the Variance application</li> </ul>										



## **ZONING BOARD OF APPEALS APPLICATION**

V. VARIANCE							
A. VARIANCE (S) REQUESTED							
□ DIMENSIONAL □ USE □ SIGN							
There is a five-(5) hold period before work/action can be taken on variance approvals.							
B. SIGN CASES (ONLY)  Your signature on this application indicates that you agree to install a Mock-Up Sign ten-(10) days before the schedule ZBA meeting. Failure to install a mock-up sign may result in your case not being heard by the Board, postponed to the next schedule ZBA meeting, or cancelled. A mock-up sign is NOT to be actual sign. Upon approval, the mock-up sign must be removed within five-(5) days of the meeting. If the case is denied, the applicant is responsible for all costs involved in the removal of the mock-up or actual sign (if erected under violation) within five-(5) days of the meeting.							
C. ORDINANCE							
City of Novi Ordinance, Section 3107 – Miscellaneous							
No order of the Board permitting the erection of a building shall be valid for a period longer than one-(1) year, unless building permit for such erection or alteration is obtained within such period and such erection or alteration is started proceeds to completion in accordance with the terms of such permit.							
No order of the Board permitting a use of a building or premises shall be valid for a period longer than one-hundred eighty-(180) days unless such use is establish within such a period; provided, however, where such use permitted is dependent upon the erection or alteration or a building such order shall continue in force and effect if a building performs such erection or alteration is obtained within one-(1) year and such erection or alteration is started and proceed completion in accordance with the terms of such permit.	ermit						
D. APPEAL THE DETERMINATION OF THE BUILDING OFFICIAL							
PLEASE TAKE NOTICE:							
The undersigned hereby appeals the determination of the Building Official / Inspector or Ordinance made  ☐ CONSTRUCT NEW HOME/BUILDING ☐ ADDITION TO EXISTING HOME/BUILDING ☐ SIGNAGE  ☐ ACCESSORY BUILDING ☐ USE ☐ OTHER							
El Accessor i Bolebing							
VI. APPLICANT & PROPERTY SIGNATURES							
A. APPLICANT							
1-20-20							
Applicant Signature Date							
	_						
B. PROPERTY OWNER  If the applicant is not the owner, the property owner must read and sign below:  The undersigned affirms and acknowledges that he, she or they are the owner(s) of the property described in this application, and is/are aware of the contents of this application and related enclosures.							
B. PROPERTY OWNER  If the applicant is not the owner, the property owner must read and sign below:  The undersigned affirms and acknowledges that he, she or they are the owner(s) of the property described in this							
B. PROPERTY OWNER  If the applicant is not the owner, the property owner must read and sign below:  The undersigned affirms and acknowledges that he, she or they are the owner(s) of the property described in this application, and is/are aware of the contents of this application and related enclosures.  Property Ownersignature  Date							
B. PROPERTY OWNER  If the applicant is not the owner, the property owner must read and sign below:  The undersigned affirms and acknowledges that he, she or they are the owner(s) of the property described in this application, and is/are aware of the contents of this application and related enclosures.  1-20-20							
B. PROPERTY OWNER  If the applicant is not the owner, the property owner must read and sign below:  The undersigned affirms and acknowledges that he, she or they are the owner(s) of the property described in this application, and is/are aware of the contents of this application and related enclosures.  Property Owner signature  VII. FOR OFFICIAL USE ONLY  DECISION ON APPEAL:  GRANTED  DENIED							
B. PROPERTY OWNER  If the applicant is not the owner, the property owner must read and sign below:  The undersigned affirms and acknowledges that he, she or they are the owner(s) of the property described in this application, and is/are aware of the contents of this application and related enclosures.  Property Owner signature  VII. FOR OFFICIAL USE ONLY  DECISION ON APPEAL:							
B. PROPERTY OWNER  If the applicant is not the owner, the property owner must read and sign below:  The undersigned affirms and acknowledges that he, she or they are the owner(s) of the property described in this application, and is/are aware of the contents of this application and related enclosures.  Property Owner signature  VII. FOR OFFICIAL USE ONLY  DECISION ON APPEAL:  GRANTED  DENIED							
B. PROPERTY OWNER  If the applicant is not the owner, the property owner must read and sign below:  The undersigned affirms and acknowledges that he, she or they are the owner(s) of the property described in this application, and is/are aware of the contents of this application and related enclosures.  Property Owner signature  VII. FOR OFFICIAL USE ONLY  DECISION ON APPEAL:  GRANTED  DENIED							
B. PROPERTY OWNER  If the applicant is not the owner, the property owner must read and sign below:  The undersigned affirms and acknowledges that he, she or they are the owner(s) of the property described in this application, and is/are aware of the contents of this application and related enclosures.  Property Owner signature  VII. FOR OFFICIAL USE ONLY  DECISION ON APPEAL:  GRANTED  DENIED							



## **Community Development Department**

45175 Ten Mile Road Novi, MI 48375 (248) 347-0415 Phone (248) 735-5600 Facsimile www.cityofnovi.org

# REVIEW STANDARDS DIMENSIONAL VARIANCE

The Zoning Board of Appeals (ZBA) will review the application package and determine if the proposed Dimensional Variance meets the required standards for approval. In the space below, and on additional paper if necessary, explain how the proposed project meets each of the following standards. (Increased costs associated with complying with the Zoning Ordinance will not be considered a basis for granting a Dimensional Variance.)

## Standard #1. Circumstances or Physical Conditions.

Explain the circumstances or physical conditions that apply to the property that do not apply generally to other properties in the same zoning district or in the general vicinity. Circumstances or physical conditions may include:

	Shape of Lot. Exceptional narrowness, shallowness or shape of a specific property in existence on the effective date of the Zoning Ordinance or amendment.  Not Applicable Applicable If applicable, describe below:  RECTANGULAR LOT FOR PARKING PROVES INADE QUATE FOR MEKING  PROPOSING TO BUILD ADDITIONAL GARAGE WITH CAR PORT  (PORTICO SHARE) ATTACKT TO HOME.
	and/or
b.	Environmental Conditions. Exceptional topographic or environmental conditions or other extraordinary situations on the land, building or structure.  ✓ Not Applicable ☐ Applicable If applicable, describe below:
	and/or
c.	Abutting Property. The use or development of the property immediately adjacent to the subject property would prohibit the literal enforcement of the requirements of the Zoning Ordinance or would involve significant practical difficulties.  Not Applicable   Applicable If applicable, describe below:

## Standard #2. Not Self-Created.

Describe the immediate practical difficulty causing the need for the Dimensional Variance, that the need for the requested variance is not the result of actions of the property owner or previous property owners (i.e., is not self-created).

THAT WENEED TO BUILD ANOTHER ATTACHED GARAGE

## Standard #3. Strict Compliance.

Explain how the Dimensional Variance in strict compliance with regulations governing area, setback, frontage, height, bulk, density or other dimensional requirements will unreasonably prevent the property owner from using the property for a permitted purpose, or will render conformity with those regulations unnecessarily burdensome.

WITH OUT ENTERING BUFFER I WILL NOT BE ABLE TO BUILD ADDITIONAL ATTACHED GARAGE

## Standard #4. Minimum Variance Necessary.

Explain how the Dimensional Variance requested is the minimum variance necessary to do substantial justice to the applicant as well as to other property owners in the district.

MINIMUM IMPACT TO BUFFER OUF TO THER ARE NOT TREET IN BUFFER ONLY WIRY SAW GROWTH

## Standard #5. Adverse Impact on Surrounding Area.

Explain how the Dimensional Variance will not cause an adverse impact on surrounding property, property values, or the use and enjoyment of property in the neighborhood or zoning district.

LIMITED PARKING WOULD LAKE TO EXPAND DRIVENING
AND AD ANOTHER 3 CAR ATTACHED WITH A CAR PORT TO

EXISTING HOME THAT WILL NOT INTERFERE WITH BUFFER.

CURRENTLY WE HAVE 7 CARS THAT ARE PARKED IN

CURRENTLY WE HAVE 7 CARS THAT ARE PARKED IN

CARS TO PULL OUT OTHER CARS, WE LIVE IN A BEAUTIFUL

CARS TO PULL OUT OTHER CARS, WE LIVE IN A BEAUTIFUL

CARS TO PULL OUT OTHER CARS, WE LIVE IN A BEAUTIFUL

SUPPORT SUPPORT SOON AND BO NOT WANT TO DISTURB THE

SUPPORT SUPPORT OR

REIGHBOR HOOD OF THE SEVERE CARS ON STREAM OR

DRIVENAY FULL OF CARS, WITH THIS PLAN ALL CARS

DRIVENAY FULL OF CARS, WITH THIS PLAN ALL CARS

DRIVENAY FULL OF CARS, WITH THIS PLAN ALL CARS

DRIVENAY FULL OF CARS, WITH THIS PLAN ALL CARS

DRIVENAY FULL OF CARS. WITH THIS PLAN ALL CARS

DRIVENAY FULL OF CARS. WITH THIS PLAN ALL CARS

DRIVENAY FULL OF CARS. WITH THIS PLAN ALL CARS

DRIVENAY FULL OF CARS. WITH THIS PLAN ALL CARS

DRIVENAY FULL OF CARS. WITH THIS PLAN ALL CARS

DRIVENAY FULL OF CARS. WITH THIS PLAN ALL CARS

DRIVENAY FULL OF CARS. WITH THIS PLAN ALL CARS

DRIVENAY FULL OF CARS. WITH THIS PLAN ALL CARS

DRIVENAY FOUL OF CARS. WITH THIS PLAN ALL CARS

DRIVENAY FULL OF CARS. WITH THIS PLAN ALL CARS

DRIVENAY FULL OF CARS. WITH THIS PLAN ALL CARS

DRIVENAY FULL OF CARS. WITH THIS PLAN ALL CARS

DRIVENAY FULL OF CARS. WITH THIS PLAN ALL CARS

DRIVENAY FULL OF CARS. WITH THIS PLAN ALL CARS

DRIVENAY FULL OF CARS. WITH THIS PLAN ALL CARS

DRIVENAY FULL OF CARS. WITH THIS PLAN ALL CARS

DRIVENAY FULL OF CARS. WITH THIS PLAN ALL CARS

DRIVENAY FULL OF CARS. WITH THIS PLAN ALL CARS

DRIVENAY FULL OF CARS. WITH THIS PLAN ALL CARS

DRIVENAY FULL OF CARS. WITH THIS PLAN ALL CARS

DRIVENAY FULL OF CARS. WITH THIS PLAN ALL CARS


DRIVENAY FULL OF CARS. WITH THIS PLAN ALL CARS

DRIVENAY FULL OF CARS. WITH THIS PLAN ALL CARS

DRIVENAY FULL OF CARS. WITH THE CARS. WITH THE CARS. WITH THE CARS. THE CARS.











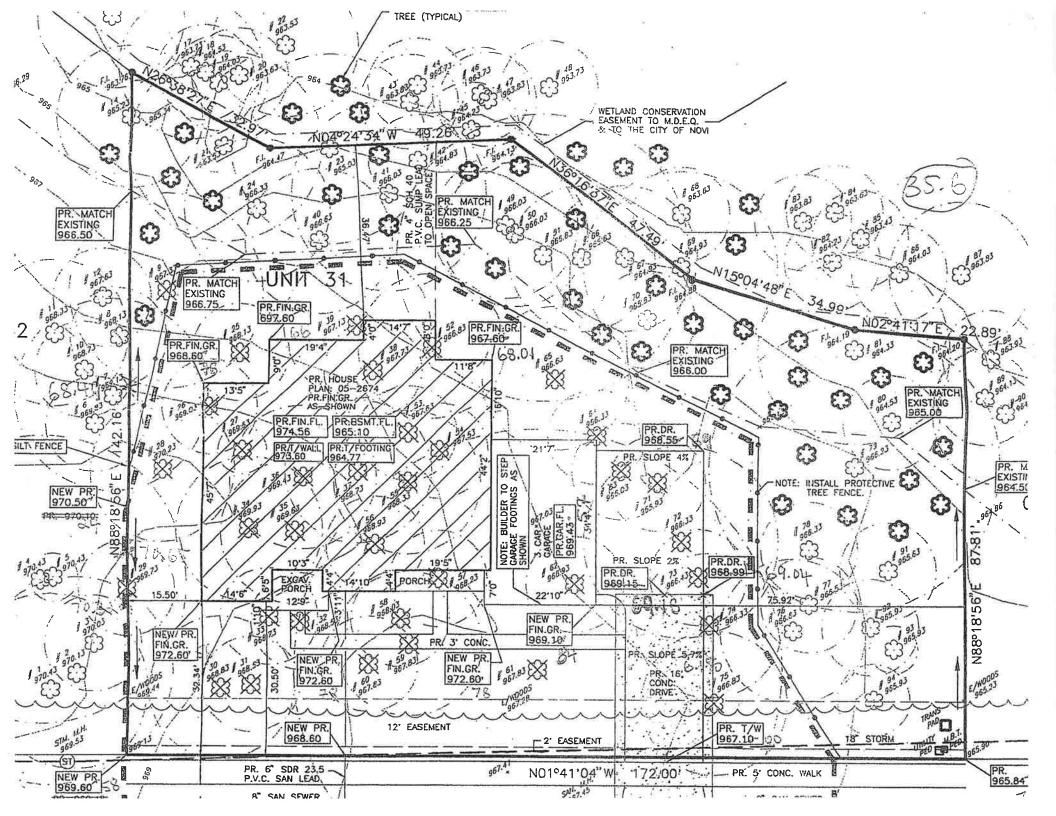


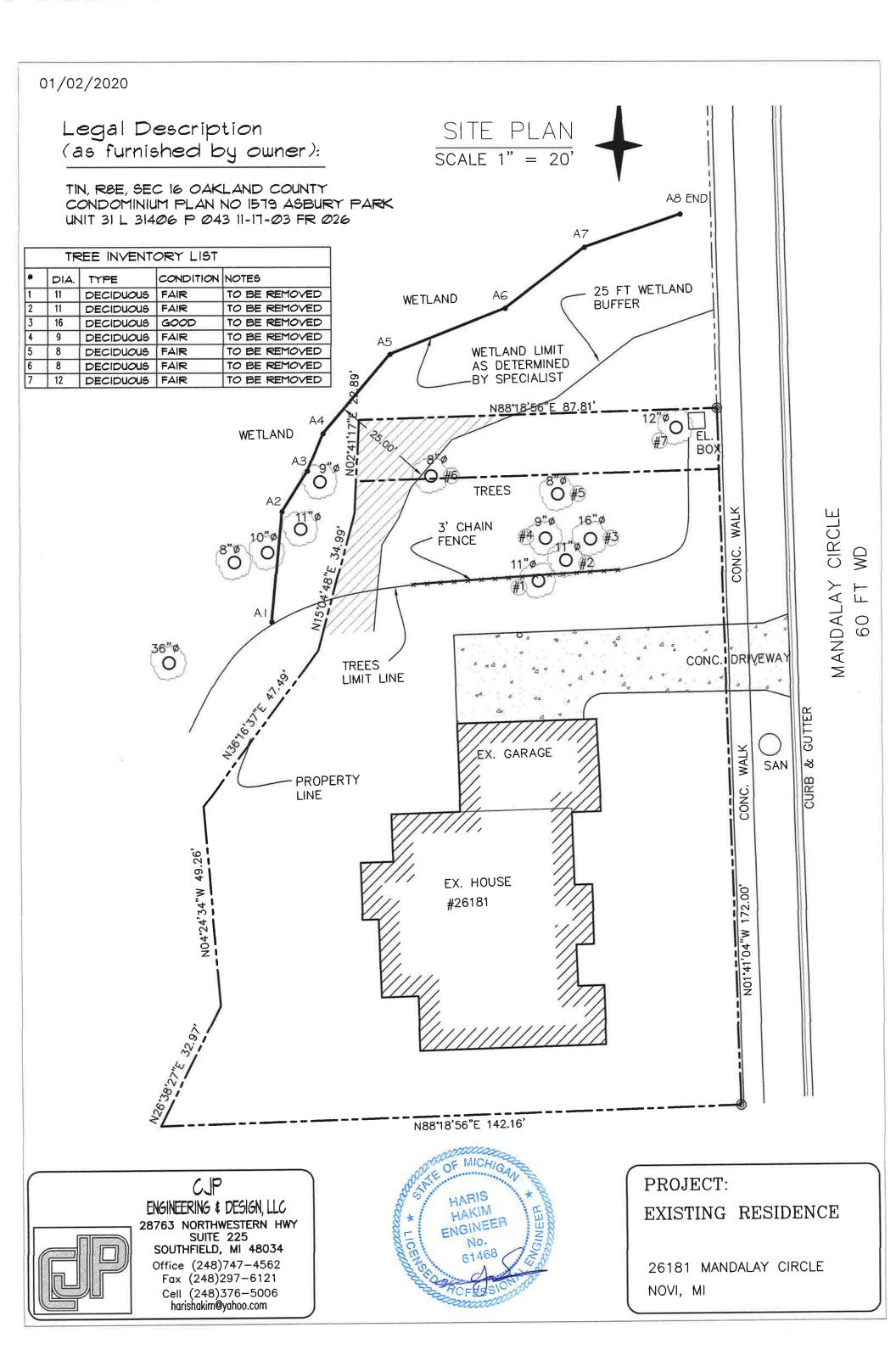
EXAMPLE





EXAMPLE







## Kramer-Triad Management Group, L.L.C.

Ann Arbor Novi • Troy

July 22, 2019

Julya & Maen Jabboori 26181 Mandalay Circle Novi, MI 48374

RE: 26181 Mandalay Circle

Dear Julya & Maen Jabboori:

As Community Association Manager for the Asbury Park Homeowners Association, we are contacting you on behalf of the Board of Directors.

- 1. The ACC concurs with your tree removal proposal from an HOA perspective. You will still need to get approval/tree replacement concurrence with the city.
- 2. The ACC concurs with the layout of the proposed deck but we need to see the color and materials being planned.
- 3. 3. The ACC has modified your driveway expansion request and is proposing the following alternative:
  - a. 19' wide (not including apron) expanding to 25' after 20' of length. See drawing. Overall length of 102' is acceptable as requested.

The Board and Management appreciate your cooperation.

If you have any questions or concerns regarding this matter, please address them in writing to the Board of Directors in care of Kramer-Triad Management Group, L.L.C., to the address listed below.

Sincerely,

Associa Kramer-Triad Management Group, L.L.C.

For and on the behalf of Asbury Park HOA

Deborah Laudermilch

Community Administration Manager

From: Deborah Laudermilch
Sent: Deborah Laudermilch
Monday, July 22, 2019 6:40001M

To: 'jjabboori@yahoo.com'

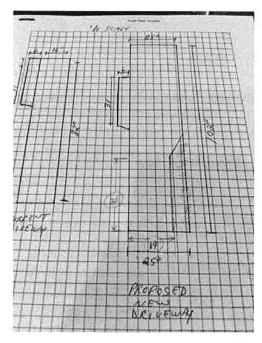
Subject: RE: Asbury Park - 26181 Mandalay Circle Modification Requests

Hello Julya & Maen Jabboori,

I just wanted to touch base with you as we haven't heard from you since we emailed you last on 6/20/2019 regarding the improvements you wanted to make, Please provide and respond to the items below.

We responded with the following:

- 1. The ACC concurs with your tree removal proposal from an HOA perspective. You will still need to get approval/tree replacement concurrence with the city.
- 2. The ACC concurs with the layout of the proposed deck but we need to see the color and materials being planned.
- 3. The ACC has modified your driveway expansion request and is proposing the following alternative:
  - a. 19' wide (not including apron) expanding to 25' after 20' of length. See drawing. Overall length of 102' is acceptable as requested.



Thank you,

#### Debbie Laudermilch, Community Association Manager

Associa® – Delivering unsurpassed management and lifestyle services to communities worldwide.

Kramer-Triad Management Group - An Associa® Company

Ann Arbor Office: 1100 Victors Way, Suite 50, Ann Arbor, Ml. 48108 Novi Office: 40000 Grand River Avenue, Suite 100, Novi, Ml. 48375

Troy Office: 320 E. Big Beaver, Suite 190, Troy, Ml. 48083

O: 866-788-5130

Associa® – Delivering unsurpassed management and lifestyle services to communities worldwide.

Work-Order Request & General Inquiries (Preferred Method): customerservice@kramertriad.com

Three ways to connect:

Subscribe to the blog • Like us on Facebook • Tell us about your experience!

Notice: This e-mil message is for the stole use of the intended recipient(s) and may contain confidential and privileged information. Any unauthorized review, use, disclosure or distribution is prohibited. If you are not the intended recipient, please contact the sender by reply e-mil and destroy all copies of the original message. Please virus check all attachments to prevent widespread contamination and corruption of files and operating systems. The unauthorized access, use, disclosure, or distribution of this enail may constitute a violation of the Federal Beterioric Communications Privacy Act of 1986 and similar state and similar states and



From: Deborah Laudermilch

**Sent:** Thursday, June 20, 2019 4:48 PM

To: jjabboorj@yahoo.com

Subject: Asbury Park - 26181 Mandalay Circle Modification Requests

Hello Julya & Maen Jabboori,

TO: CITY OF NOVI

ZONING BOARD OF APPEALS

45175 TEN MILE ROAD NOVI, MI 48375

Please note my comments to:

20101 Mai	naalay Circ	ie, Parcei # 50	0-22-16-300	-086 (PZ20-0004)		
Please not	te my:	Approval) (	Objection)	to the requested v	ariance.	
Comment	rs:					
(PLEASE PR	RINT CLEARL	Y)				
Name:	Serves	H BARU				
Address:_	26/28	3 MANDAZ	AY CIRC	IE		
Date:	3/10/26	)				

Zoning Board of Appeals meetings are broadcast live on Bright House channel 13-1 and AT&T Uverse channel 99. They are also streamed live on the City's website at <a href="cityofnovi.org">cityofnovi.org</a>.