MEMORANDUM



TO: MEMBERS OF THE PLANNING COMMISSION

FROM: SRI RAVALI KOMARAGIRI, PLANNER

THROUGH: BARBARA MCBETH, AICP, CITY PLANNER

SUBJECT: REVIEW OF PROPOSED TOWN CENTER AREA TEXT

AMENDMENT 18.276

DATE: OCTOBER 21, 2016

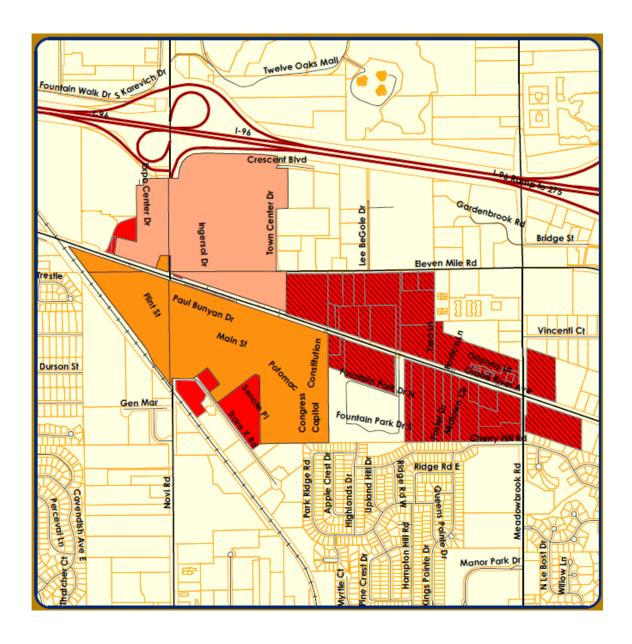
On March 26, 2014 Planning Commission approved the "Town Center Area Study". The study was designed to evaluate and make recommendations on land use, zoning, design guidelines and wayfinding. The intent was to use the results of the study to communicate City's visions and goals for development in the study area and update land use options. The study results also offered modifications to Zoning Ordinance among other items to facilitate the development of existing and vacant parcels into a viable and active "town center" area and coordinate growth with surrounding subareas.

Some of the recommendations are straightforward while some need further research and review and some are identified to be studied as part of the Master plan for Land Use update. Staff has separated the suggestions accordingly and they are color coded in the attached document "Recommended Zoning Updates: Phased Approach" for easy understanding. The current amendment regarded as 'PHASE 1' will include the first set of suggestions, which are straightforward and only involves minor changes. Staff will do further research on the second set of recommendations and will present it before the Planning Commission at a later time. Planning staff reviewed the recommended modifications by the Area Study and are proposing to amend the following sections of the Zoning Ordinance

- 3.1.25. TC Town Center District
- 3.1.26. TC-1 Town Center-1 District
- 3.27 TC And TC-1 District Required Conditions
- 4.82 Residential Dwellings

• 5.15 Exterior Building Wall Façade Materials

Two maps identifying the current zoning and future land use surrounding the study are also attached as part of the packet. The picture below identifies all the parcels that will be currently effected (zoned TC and TC-1) and may be effected if the property owner chose to rezone to TC or TC-1 (identified as TC Commercial and TC Gateway in future land use map).



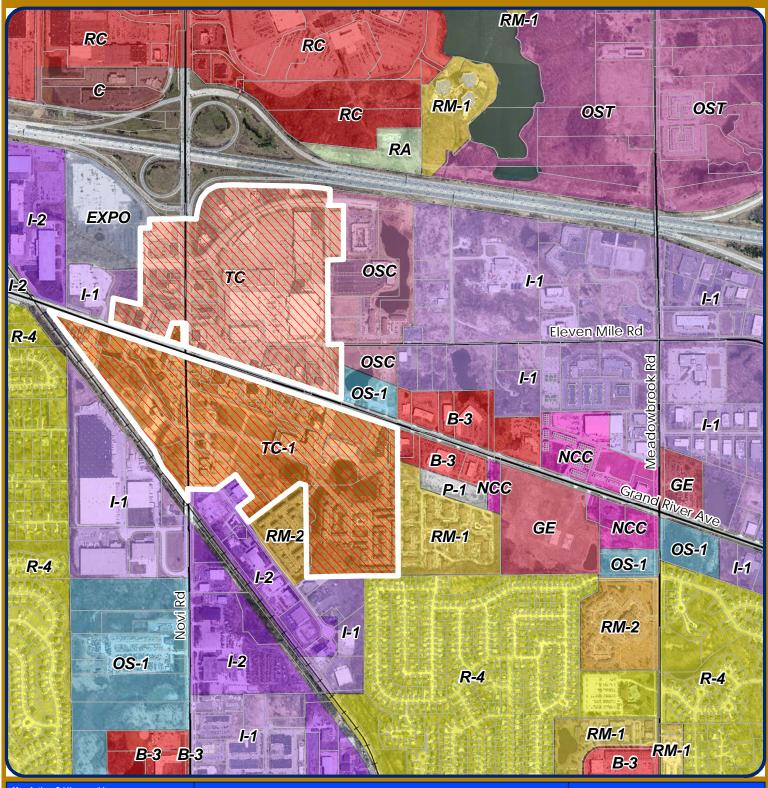
Planning staff and the City Attorney's office will provide further review of these standards as the Ordinance amendment is brought forward for public hearing. Staff has attached a revised amendment and suggested conditions.

The Planning Commission was asked to consider setting a date for Public hearing on June 8, 2016 regular meeting. At that meeting, staff was directed to hold a study session to further discuss the proposed text amendment to TC and TC-1 requirements (initiated by recommendations from Town Center Area Study) along with another proposed text amendment to allow Drive-thru's within Town Center Area (initiated by the applicant). A study session was held on July 13, 2016, during which the Commission discussed the intent and objectives of Town Center Area study. Based on the Commission's direction Staff determined that further research is required for the Town Center Drive-Thru Amendment based on the additional information to be provided by the applicant. However, the current amendment does not include drive-thru and only includes few minor changes to Ordinance based on the Area Study recommendations.

The Planning Commission was asked to reconsider setting a date for Public hearing at their August 24, 2016 regular meeting. At that meeting, a date was set for Public hearing for October 26, 2016. At that time, the Planning Commission may make a recommendation to the City Council, who will ultimately approve or deny the amendment and may propose alterations as well. The attached staff version of the proposed amendment is subject to review and changes by City staff and/or the City Attorney's Office. Please contact Sri Komaragiri (248) 347-5607 or skomaragiri@cityofnovi.org) with any questions or concerns.

18.276: TC and TC-1 Text Amendment

TC and TC-1 Zoned Areas



Map Author: Sri Komaragiri
Date: 11/12/2015
Project: TC and TC-1 Text Amendment
Version #: 1

Amended By: Date: Department:

MAP INTERPRETATION NOTICE

in principliation register or too a letter to register to register to meet Motional Map Accuracy Standards and use an extended to meet National Map Accuracy Standards and use the constitution of North Map Accuracy Standards and the constitution of North Boundary measurements and the collections are approximate and should not be construed as survey measurements performed to at itemsed Michigan Surveyor as defined in Michigan Public Act 22 of 1970 as amended. Please contact the City GIS Manager to confirm source and accuracy information criated to this pan.



City of Novi

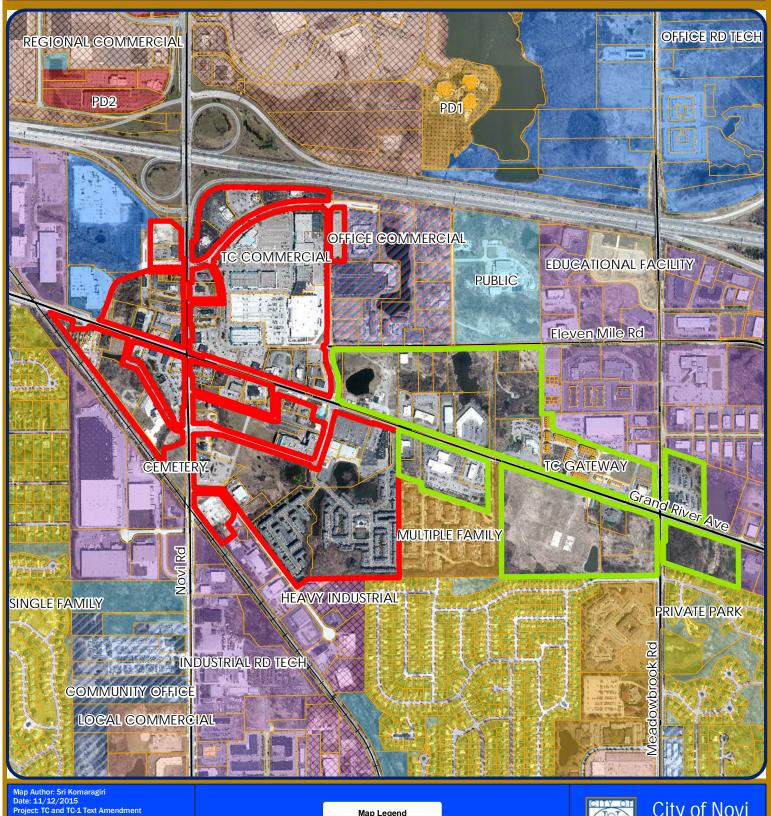
Planning Division Community Development 45175 W Ten Mile Rd Novi, MI 48375 cityofnovi.org

Feet
0 225 450 900 1,350
1 inch = 1,083 feet



18.276: TC and TC-1 Text Amendment

Future Land Use:TC Commercial and TC Gateway



Project: TC and TC-1 Text Amendment Version #: 1

Amended By: Date: Department:

MAP INTERPRETATION NOTICE

Map Legend

TC COMMERCIAL TC GATEWAY

Tax Parcels

Major Streets

→ Railroad




City of Novi

Planning Division Community Development 45175 W Ten Mile Rd Novi, MI 48375 cityofnovi.org

1 inch = 1,083 feet





PHASED APPROACH TO TEXT AMENDMENTS RECOMMENDED ZONING UPDATES

EXISTING TOWN CENTER ZONING DISTRICTS

The current TC and TC-1 Town Center Districts are designed to promote the development of a pedestrian accessible, commercial service district in which a variety of uses are permitted. The TC-1 District, established in the late 1990s, was developed to reflect the City's goals for a mixed-use "City Center" along Main Street. Current TC-1 regulations prohibit residential uses on the first floor for buildings fronting a public street and establish strict dimensional and design standards, such as maximum leasable floor area and brick paver requirements. These restrictions are intended to create an active streetscape featuring multiple storefronts. Due to changing market conditions and demands, however, a large portion of the Main Street area currently sits undeveloped. In addition, the TC and TC-1 Districts have failed to develop into a cohesive, interconnected and pedestrian-friendly city center, with most viable development having a strictly automobile-oriented design. The map on the next page illustrates the locations of these zoning districts. Table 2 that follows outlines the existing intent, uses, and dimensional regulations laid out in the TC and TC-1 Districts and Figure 9 denotes the existing TC and TC-1 District boundaries.

To facilitate the development of existing and vacant parcels into a viable and active "town center" area and coordinate growth with the surrounding subareas, it is recommended that the TC and TC-1 District regulations be amended and simplified. The amended ordinance should continue to address design features vital to walkability and community vibrancy, such as building form, streetscape transparency, parking-lot design and landscaping, but should be more flexible with regards to permitted uses, floor area dimensions, and ornamental design features. The proposed changes, introduced below, intend to maintain the City's goals for a lively city center, but are shaped to accommodate the ever-changing cycles of the land-use market.

The Office Service Commercial (OSC) also contains significant vacant property that has not developed into additional hotel and/or office uses. To address this area, the study recommends that mid-rise residential uses be allowed in this district as either a permitted use or special land use.

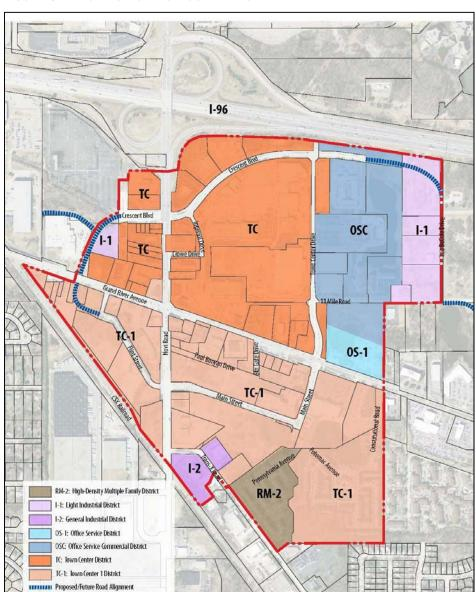


FIGURE 9. EXISTING ZONING BOUNDARIES

EXISTING TC AND TC-1 ZONING STANDARDS

TABLE 3. TC AND TC-1 ZONING STANDARDS

Intent

- Promote the development of a pedestrian accessible, commercial service district in which a variety of retail, commercial, civic and residential uses are permitted.
- Discourage development of separate off-street parking facilities for each individual use.
- TC-1 District is designed to encourage "Main Street" with mixed land uses and shared parking.

Permitted Uses

- · Generally recognized retail
- Professional offices
- Hotels

<

⋖

U

RREN

- Banks (No Drive-Through)
- Restaurants (No Drive-Through)
- Single-Family and Multi-Family Residential, given that buildings fronting onto a publicly-dedicated roadway shall have non-residential uses on the first floor.
- Other uses as listed

Special Uses

- Open air businesses/outdoor sales when incidental to a similar principal use indoors
- Microbreweries/Brewpubs
- Fast-food drive-through in TC-1 only, and may not be located closer than 150 ft. from any other parcel with a drive-through.
- · Other uses as listed

Off-Street Parking

- Off-street parking areas set back a minimum of 20 ft.
- · Screened from public right-of-way and internal roads by ornamental brick-on-brick wall or landscaped berm
- In TC-1 District: No front yard or side yard parking on any non-residential collector. Access to rear-yard parking provided by alleyways.

Architecture/Pedestrian Orientation

• TC-1 District: Buildings may not exceed 125 ft. in width, unless pedestrian entranceways are provided at least every 125 ft. of frontage.

| Schedule of Regulations | TC | TC-1 | | |
|--|-------------------|---|--|--|
| Height: | 65 ft./ 5 stories | 78 ft./5 stories* | | |
| Retail Space Floor Area: | No restrictions | 7,500 s.f. max. gross leasable floor area for retail bldgs. May be exceeded under certain conditions. | | |
| Building Setbacks: | | | | |
| Front (Interior/Exterior) | **15 ft./50 ft. | 15 ft./*** | | |
| Side (Interior/Exterior) | 10 ft./50 ft. | 10 ft./50 ft. | | |
| Rear (Interior/Exterior) | 10 ft./50 ft. | 10 ft./50 ft. | | |
| Non-Residential Collector and Local Streets: | | | | |
| Front (Min./Max.) | | 0 ft. / 10 ft. | | |
| Side (Min./Max.) | | 0 ft. / None | | |
| Rear (Min./Max.) | | 0 ft. /None | | |

^{*}Height bonus for mixed-use buildings with retail/office on the first floor.

^{**}For setbacks between separate buildings on same lot.

^{***}No less than 80 ft., no greater than 137 ft. as measured from centerline of arterial.

PROPOSED ZONING CHANGES

While the amended TC and TC-1 Districts should reflect the land use goals outlined previously within this report, they should maintain the original intent of the TC Districts to create mixed-use "pedestrian accessible, commercial service district(s)." However, the revised TC Districts should allow more flexibility in terms of use and dimensions in order to realistically achieve such goals. The following changes could be made to the TC and TC-1 Districts to implement the main goals and intent of the Town Center area as a whole. In addition, the proposed mid-rise residential use added to the Office Service Commercial (OSC) district will provide greater flexibility of uses in this area.

1 TC and TC-1 Intent

The intent of the TC and TC-1 districts should be modified as follows:

- Clarify intents of TC and TC-1 Districts. The overall intent is to serve as a mixed-use/pedestrian-oriented focal point for the City of Novi. The intent should promote a mix of uses including retail, commercial, office, residential, institutional uses and open space. Further, the intent should be clarified to mention that the separate districts are not intended to regulate for different uses, but rather regulate the *intensity* of such uses and dimensions of form/design. While the TC and TC-1 Districts are intended to function as a cohesive area, the TC District is intended to accommodate regional commercial uses/form while the TC-1 District is intended to accommodate neighborhood-scaled development. Amendment to Sec. 3.1.25.A and Sec 3.1.26.A
- **1b De-emphasize intent to "discourage development of separate off-street parking facilities."** While shared parking and efficient distribution of peak parking demand are sustainable and worthwhile long-term goals, the lack of a central parking agency or special assessment district within the Town Center area makes is difficult to achieve such goals. **Amendment to Sec. 3.1.25.A and Sec 3.1.26.A**

2 TC and TC-1 Permitted Uses

The list of permitted uses in the TC and TC-1 districts should be modified as follows:

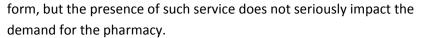
- Clarify definition of "theater" to indicate performing arts theater.

 Multi-plex theaters are appropriate for TC but may not be for TC-1

 (§1601.2a(4)). However, single or dual screen theaters and performing arts theaters may add character to the neighborhood-scaled TC-1 areas.
- 2b Add pharmacies as permitted use in the TC District, provided that such uses do not have drive-through service as the principle use (§1601).

 Pharmacies with drive-through services should be regulated by building





- 2c Add extended-stay hotels as a permitted use (§1601). Amendment to Sec. 3.1.25.B and Sec 3.1.26.B
- Add green market as a permitted use (§1601). An indoor market with booths could serve as a catalyst for development within the TC and TC-1 Districts. An outdoor farmers' market could be added as a special use. Supplemental definitions and standards could be added to regulate location, pedestrian features, hours of operation, etc.
- Remove standard that prohibits residential uses on the first floor in buildings that front onto a local collector within the TC-1 District, but add regulation that prohibits individual garages on a front-facing façade (§1601.10d). Entrances to parking garages are acceptable on front-facing facades. Attached-style residential uses such as townhomes are appropriate for Main Street, given that form, building placement, and certain design features are regulated within the Ordinance. Amendment to Sec. 4.82.4 and Sec. 4.82.5

3 TC and TC-1 Special Uses

The list of special uses should be modified as follows:

- 3a Review regulation that prohibits clustering of drive-through restaurants within TC-1 District (§1602.4g).
- **3b** Add incubator/prototype development workshops as a special use (§1603.2). Incubator workshops have the potential to promote adjacent development. Additional regulations could be included to regulate for building form, hours of operation, and performance-based criteria.
- 3c Add pharmacies as special use in the TC-1 District, provided that such use does not have drive-through service as a principal use.
- 3d Add outdoor farmers' market as permitted use (§1601). A visible outdoor market could serve as a catalyst for development within the TC and TC-1 Districts. Supplemental definitions and standards could be added to regulate location, pedestrian features, hours of operation, etc.

4 OSC Permitted and/or Special Use

The list of permitted and/or special uses should be modified to include mid-rise residential condominium or apartment buildings.

Amendment to

Amendment to Sec. 4.82.2.

Sec. 3.27.1.C. Note 1

Schedule of Regulations

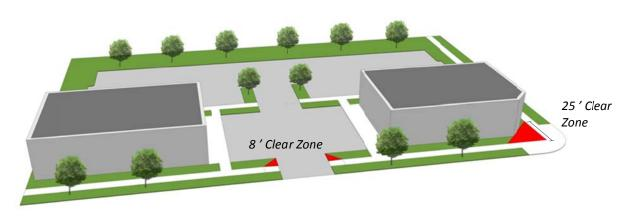
The schedule of regulations should be modified as follows:

- 5q Increase maximum gross leasable floor area (GLA) within TC-1 from **7,500 s.f. to 13,000 s.f. (§1603.3)**. The existing 7,500 s.f. regulation prohibits the development of many types of uses. Additionally, existing standards within the TC and TC-1 Districts regulate for maximum building frontage, varied façade design treatments, and maximum spacing between building entrances, rendering the 7,500 s.f. standard excessive.
- 5b Add more information regarding clear vision areas on non-residential collectors and local streets (§1603.4). Cross reference Section 2513 -Corner Clearance and add a graphic, such as Figure 10, for reference.
- property lines, except when interfering with corner clearance areas (§1601.10b). The reduced setback is intended to promote the construction of attractive townhouse-style apartments along Main Street; a continuous street-wall activates the streetscape.
- 5d Add note that requires 10-foot side setback for residential buildings that feature side windows (§1601.10b).
- 5e Clarify meanings of "interior" and "exterior" lot setbacks and adjust dimensions (§1603.4). Section 201, Definitions, establishes a definition of "interior lot/yard"; however, the "exterior lot/yard" definition is ambiguous. The existing front setback requirements for properties fronting arterials within the TC and TC-1 Districts are excessive, and should be reduced to a minimum of 15 feet. The reduced setback allows for more pedestrian-oriented building placement and appropriately reflects the front setbacks of recently-constructed

5c Reduce minimum residential setback from 30 feet to 15 feet from all

development.





Source: Carlisle/Wortman Associates, Inc.

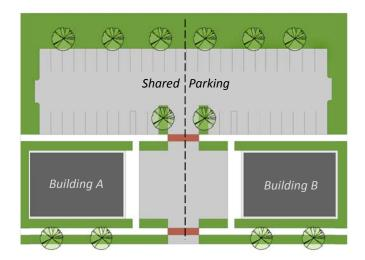


Off-Street Parking

Off-street parking regulations should be modified as follows:

- Add additional guidelines for implementing shared parking lots (i.e. information on obtaining cross-access and maintenance agreements (§1603.10)). The use of shared parking lots limits the number of curbcuts, improves efficiency in terms of parking demand, and enhances the pedestrian experience. Figure 11 illustrates a collective parking lot layout that could be included in the Ordinance. Amendment to Sec. 3.27.1.H
- Said reduction may be considered by the Planning Commission only after the submittal by the applicant of a Shared Parking Study, prepared by an individual or firm with demonstrated experience in parking analysis. The methodology used in the report shall generally follow the guidelines set forth in the following documents: Shared Parking Potential for Application with the Town Center Districts (December, 1993), prepared for the City of Novi, and Shared Parking (4th Printing 1990), prepared by the Urban Land Institute. Amendment to Sec. 3.27.1.H

FIGURE 11. EXAMPLE SHARED PARKING GRAPHIC



Source: Carlisle/Wortman Associates, Inc.

7 Streetscape, Pedestrian Amenities and Alternative Transportation

Sections relating to architecture and pedestrian orientation should be modified as follows:

- Require larger non-residential establishments that exceed certain street frontage, setback, or land area thresholds to provide public/pedestrian amenities including, but not limited to, patio/seating area, pedestrian plaza with benches, arcade, sculpture, public art or water features. These features serve the purpose of engaging, accommodating and enhancing the pedestrian experience within the TC and TC-1 Districts. Feature details should be left to the discretion of the Planning Commission, and may be waived or modified. Consider offering a "Cash in Lieu of Amenity Construction" option (§1603.8) and discuss options for money management.
- Modify requirement for brick/decorative paving which will allow a greater flexibility of pavement design and reduce maintenance costs (§1603.7). Attractive brick pavers can be an effective accent in a streetscape setting, but if they are not properly installed and maintained, they can quickly become a safety, maintenance and visual problem. A safe, tidy and well-landscaped plaza or sidewalk can achieve the same effect of decorative paving at a lower cost.
- Adjust regulation for surface parking screening to allow semitransparent screening (brick pilaster with metal decorative fence (§1603.5)). While parking areas should be somewhat screened to maintain attractive streetscapes, unadorned, solid brick screening fences sometime detract from the streetscape and do not accommodate transparency between parcels/uses.
- 7d Cross reference Section 2526 Bicycle Parking Facility Requirements. Bicycle facilities should be required to reduce the Town Center's automobile orientation.
- The Internal shuttle bus system. The Town Center area may be too large for some pedestrians to walk and access all the amenities offered. These people could be served by an internal shuttle bus system, possibly originating at one of the hotels, that circulates through the Town Center area. The bus could serve the various hubs within the Town Center area and provide safe travel across Grand River Avenue and Novi Road.
- Alternative public transportation/transit. Development should promote alternative public transportation concepts including connections to park-and-ride facilities, lanes for public bus standing, linkages to safety paths, facilities for bicycle storage, and possible connections to public bus, taxi, rideshare or public senior transit. A public transit hub could be developed to serve the buses in the Lee BeGole Area.

Amendment to Sec. 3.27.1.E

Amendment to Sec. 3.27.1.D

Amendment to Sec. 3.27.1.J

Amendment to Sec. ???

Amendment to Sec. ????

9 Design Guideline Amendments

Section 2520 of the Zoning Ordinance should be modified:

- Metal Roofs. Note #3 in this section should be modified to allow greater flexibility for standing seam metal roofs. The current standard requires 100% copper or copper-bearing paint in the TC and TC-1 districts. It should be modified to include colors and/or materials which are complimentary to a copper finish. Amendment to Sec. 5.15. Note # 3 to Table
- **8b** Allowable Building Materials. Notes #13 and #14 should be modified to allow greater flexibility in building materials while preserving the quality of the built environment. Amendment to Sec. 5.15. Note # 13 & 14 to Table

10 Zoning Map Amendments

The zoning map should be modified as follows:

- Rezone the Anglin Area from OSC/OS-1 to TC. Since this property is directly across Grand River from the large gatehouse structure on Main Street, it then becomes the "bookend" to the core Town Center area eastern gateway. Therefore, the land uses and form on this parcel should follow the patterns established in the area. The proposed zoning districts will provide greater variety of permitted uses and pedestrian-oriented form. This will activate and promote the area as a gateway into the core Town Center area.
- **9b** These uses and proposed character will work with, and not compete with, the current businesses in the area, creating a critical density of like uses to make the district economically viable.
- **Rezone Trans-X Area from I-2 to TC-1.** The Trans-X Area is also at a logical "gateway" to the core Town Center area. Its strategic location demands that the uses be modified to reflect the commercial and mixed-use character of the Town Center area. Therefore, rezoning these parcels to TC-1 will accommodate a wider variety of uses while exhibiting a pedestrian-oriented form. It will also allow the parcels to act as the southern gateway to the core Town Center area.
- 9d Transitioning these parcels from industrial to mixed-use will benefit nearby businesses. The TC-1 uses will compliment and support surrounding businesses and residential areas rather than potentially generating noise, odors, or other negative impacts to the commercial/ office/residential uses that are developing around them.

The proposed zoning changes are represented in Figures 12 and 13 on the following pages.

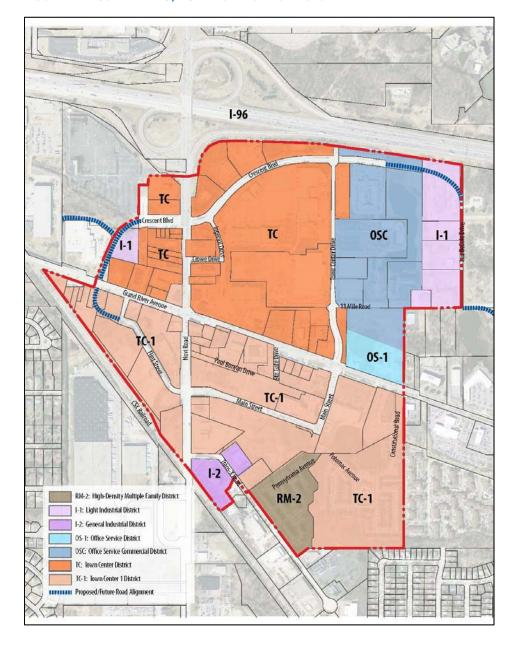
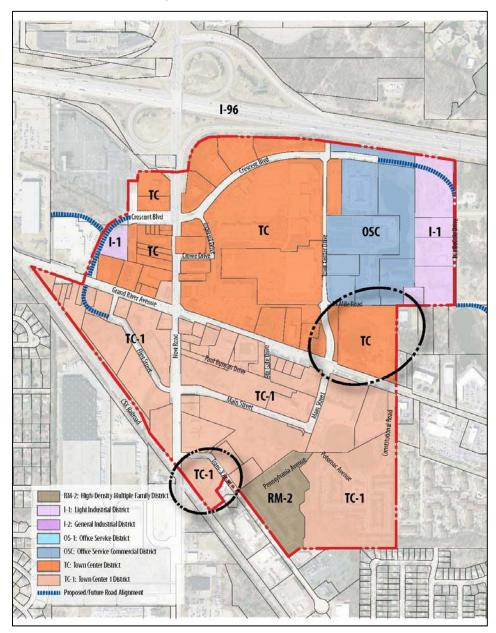


FIGURE 12. CURRENT TC/TC-1 ZONING DISTRICTS MAP

FIGURE 13. PROPOSED TC/TC-1 ZONING DISTRICTS MAP



STRIKE TRHOUGH VERSION

Section 3.1.25. TC Town Center District Section 3.1.26. TC-1 Town Center-1 District Section 3.27 TC and TC-1 District Required Conditions

STATE OF MICHIGAN

COUNTY OF OAKLAND

CITY OF NOVI

ORDINANCE NO. 15- 18 - 276

AN ORDINANCE TO AMEND ORDINANCE NO. 97-18 AS AMENDED, THE CITY OF NOVI ZONING ORDINANCE AT ARTICLE 3, ZONING DISTRICTS, SECTION 3.1.25, TC TOWN CENTER DISTRICT, SECTION 3.1.26 TC-1 TOWN CENTER DISTRICTS AND SECTION 3.27, TC AND TC-1 TOWN CENTER DISTRICT REQUIRED CONDITIONS; ARTICLE 4, USE STANDARDS, SECTION 4.82, RESIDENTIAL DWELLINGS; ARTICLE 5, SITE STANDARDS, SECTION 5.15 EXTERIOR BUILDING WALL FAÇADE MATERIALS; IN ORDER TO INCORPORATE RECOMMENDATIONS PROVIDED IN TOWN CENTER AREA STUDY TO FACILITATE THE DEVELOPMENT OF EXISTING AND VACANT PARCELS INTO A VIABLE AND ACTIVE "TOWN CENTER" AREA.

THE CITY OF NOVI ORDAINS:

Part I. That the City of Novi Zoning Ordinance, as amended, Article 3, Zoning Districts, Section 3.1.25, TC Town Center District, Section 3.1.26 TC-1 Town Center Districts and Section 3.27, TC and TC-1 Town Center District Required Conditions; Article 4, Use Standards, Section 4.82, Residential Dwellings; Article 5, Site Standards and Section 5.15 Exterior Building Wall Façade Materials, are hereby amended to read as follows:

3.1.25. TC Town Center District

A. INTENT

The TC, Town Center district is designed and intended to promote the development of a <u>mixed use/pedestrian-oriented-accessible</u>, <u>regional commercial</u> service district in which a variety of retail, commercial, office, <u>civic, and-residential</u> uses <u>and open space</u> are permitted.-<u>Fach use shall be complementary to the stated function and purpose of the district and shall not have adverse impact upon adjacent street capacity and safety, utilities, and other City services.</u>

The TC Town Center district is further designed and intended to discourage the development of separate offstreet parking facilities for each individual use, and to encourage the development of common off-street parking facilities designed to accommodate the needs of several individual uses. Furthermore, it is recognized that uses which have as their principal function the sale or servicing of motor vehicles, such as automobile service establishments, car washes, or new and used motor vehicle sales or service establishments, and drive-in restaurants and restaurants with drive-through facilities, have a disruptive effect on the intended pedestrian orientation of the districts.

B. PRINCIPAL PERMITTED USES

- i. Retail businesses use
- ii. Retail business service uses
- iii. Dry cleaning establishments, or pick-up stations, dealing directly with the consumer

- iv. Business establishments which perform services on the premises
- v. Professional services
- vi. Post office and similar governmental office buildings, serving persons living in the adjacent residential area
- vii. Off-street parking lots
- viii. Private clubs , fraternal organizations and lodge halls
- ix. Places of worship
- x. Retail business
- xi. Service establishments of and office showroom or workshop nature
- xii. Restaurants (sit-down), banquet facilities or other places serving food or beverage
- xiii. Theaters, assembly halls, concert halls, museums or similar places of assembly
- xiv. Business schools and colleges or private schools operated for profit
- xv. Offices and office buildings
- xvi. Municipal uses
- xvii. Indoor commercial recreation facilities
- xviii. Outdoor theaters, plazas, parks, public gathering places, including those along a river walk, and like public facilities

| <u>xix.</u> Hotels | |
|--------------------|---|
| xix.xx. | <u>Transient residential uses</u> |
| xx.xxi. | _Financial institutions |
| xxi.xxii. | _Residential dwellings |
| xxii.xxiii. | _Day care centers and adult day care centers |
| XXIII.XXIV. | _Instructional centers |
| XXİV.XXV. | Other uses similar to the above uses subject to conditions noted |
| xxv.xxvi. | _Accessory structures and uses customarily incidental to the above permitted uses |
| | |

C. SPECIAL LAND USES

The following uses shall be permitted by the City Council, following review and recommendation of the Planning Commission.

- i. Open air business uses
- ii. Sale of produce and seasonal plant materials outdoors
- iii. Veterinary hospitals or clinics
- iv. Microbreweries
- v. Brewpubs

3.1.26. TC-1 Town Center-1 District

A. INTENT

The TC-1, Town Center district is designed and intended to promote the development of a pedestrian-accessible_roriented, neighborhood-scaled commercial service district in which a variety of retail, commercial, office, civicand-residential uses and open space are permitted. Each use shall be complementary to the stated function and purpose of the district and shall not have adverse impact upon adjacent street capacity and safety, utilities, and other City services.

The TC-1 Town Center district is further designed and intended to discourage the development of separate off-street parking facilities for each individual use, and to encourage the development of common off-street parking facilities designed to accommodate the needs of several individual uses. Furthermore, it is recognized that uses which have as their principal function the sale or servicing of motor vehicles, such as automobile service establishments, car washes, or new and used motor vehicle sales or service establishments, and drive-in restaurants and restaurants with drive-through facilities, have a disruptive effect on the intended pedestrian orientation of the districts.

The TC-1 District is especially designed to encourage developments of an urban "Main Street" with mixed land uses and shared parking. Flexible regulations regarding streetscape design, landscape design, provision of parking facilities, architectural and facade design, residential dwelling units, and setback standards are intended.

B. PRINCIPAL PERMITTED USES

- i. Retail businesses
- ii. Retail business service uses
- iii. Dry cleaning establishments, or pick-up stations, dealing directly with the consumer
- iv. Business establishments which perform services on the premises
- v. Professional services
- vi. Post office and similar governmental office buildings, serving persons living in the adjacent residential area
- vii. Off-street parking lots
- viii. Private clubs, fraternal organizations and lodge halls
- ix. Places of worship
- x. Retail business
- xi. Service establishments of and office showroom or workshop nature
- xii. Restaurants (sit-down), banquet facilities or other places serving food or beverage
- xiii. Theaters, assembly halls, concert halls, museums or similar places of assembly
- xiv. Business schools and colleges or private schools operated for profit
- xv. Offices and office buildings
- xvi. Public and quasi-public
- xvii. Indoor commercial recreation facilities
- xviii. Brewpubs
- xix. Outdoor theaters, plazas, parks, public gathering places, including those along a river walk, and like public facilities

| xxHotels | |
|---------------|---|
| xx.xxi. | <u>Transient residential uses</u> |
| xxi.xxii. | _Financial institutions |
| xxii.xxiii. | _Residential dwellings |
| xxiii.xxiv. | _Day care centers and adult day care |
| xxiv.xxv. | _centers |
| xxv.xxvi. | _Instructional Centers |
| xxvi.xxvii. | Other uses similar to the above uses subject to conditions noted |
| xxvii.xxviii. | _Accessory structures and uses customarily incidental to the above permitted uses |

C. SPECIAL LAND USES

The following uses shall be permitted by the City Council, following review and recommendation of the Planning Commission:

- i. Open air business uses
- ii. Sale of produce and seasonal plant materials outdoors
- iii. Veterinary hospitals or clinics
- iv. Fast food drive-through restaurants
- v. Microbreweries

3.27 TC AND TC-1 DISTRICT REQUIRED CONDITIONS

- 1. The following standards shall apply to all uses permitted in the TC and TC-1 districts:
 - A. Site Plans. For all uses permitted in the TC and TC-1 districts, site plans shall be submitted for preliminary approval by the Planning Commission, in accordance with the provisions of this ordinance and other applicable ordinances. In those instances where the site under development is five (5) acres or more in area, preliminary site plan approval shall be by the City Council after review and recommendation by the Planning Commission. In those instances where the site under development is five (5) acres or more in area and the site plan meets the eligibility requirements of Section 6.1.1.C for administrative site plan review and approval, a facade waiver may be granted by the Planning Commission.
 - B. Height. The maximum height of structures shall not exceed five (5) stories or sixty-five (65) feet in height, except in the TC-1 district as provided in Section 3.27.2.A.
 - C. Building Setbacks. Minimum building setback requirements, except as otherwise specified herein, shall be:

| 3.27.1.C Minin | num Building Setback Requirements | | | |
|---|-----------------------------------|--|--|--|
| TC District | | | | |
| | Interior (feet) | Exterior (feet) | | |
| | 15 (for setbacks between separate | | | |
| Front | building on same site) | 50 (See §3.6.2.E) | | |
| Each Side | 10 | 50 (See §3.6.2.H) | | |
| Rear | 10 | 50 (See §3.6.2.H) | | |
| TC-1 District | | | | |
| Arterials | Interior (feet) | Exterior (feet) | | |
| Front | 15 | No less than 80 , and no greater than 137, as measured from the centerline of the arterial | | |
| Side | 10 | 50 (See §3.6.2.H) | | |
| Rear | 10 | 50 (See §3.6.2.H) | | |
| Nonresidential collectors and local streets | | | | |
| | Minimum (feet) | Maximum (feet) | | |
| Front (1) | 0 | 10 | | |
| Side | 0 | None | | |
| Rear | 0 | None | | |
| Notes to Table | | | | |

- 1. The front yard setback shall be increased at intersections where necessary to obtain a clear vision area for vehicular traffic. <u>Clear vision area shall comply with standards set forth in Section 5.9 Corner Clearance.</u> Awning and projecting signs shall not be deemed in violation of setback requirement, provided that:
- (1) awning signs project no further than five (5) feet into the right-of-way;
- (2) they are at least eight and one-half (8½) feet above the surface of any sidewalk; and
- (3) they comply with the sign regulations set forth in Chapter 28 of the Novi Code of Ordinances.

The setback requirements noted above may be reduced where strict adherence would serve no good purpose or where the overall intent of the TC and TC-1 district would be better served by allowing a lesser setback, provided the conditions listed in subparts i. through iii. here in are found to exist. Such reduction may be made by the Planning Commission for developments on lots of less than five acres in area. For any development on a lot of five acres or more, such reduction may only be made by the City Council:

- That a reduction in setback, or waiver of a setback altogether, will not impair the health, safety or general welfare of the City as related to the use of the premises or adjacent premise;
- ii. That waiver of the setback along a common parcel line between two premises would result in a more desirable relationship between a proposed building and an existing building; and
- iii. The adherence to a minimum required setback would result in the establishment of non-usable land area that could create maintenance problems.

In addition to providing for adequate light and air, a setback may also be required by the Planning Commission or City Council in those instances where exterior access to the rear of the building or to land or to uses beyond the premises would be desirable and where it can be found that such exterior open space would be in keeping with the pedestrian-oriented intent and purpose of the district.

Where the Planning Commission or City Council finds that such exterior open areas (setbacks) are desirable, they shall be developed as pedestrian plazas or court areas and made an integral part of the site's landscaping. Wherever such open spaces shall be created, they shall be physically connected, when possible, to adjacent open space areas and shall be designed and constructed so as to be in harmony of appearance and function with the connecting open space areas.

- D. Parking Setbacks. Off-street parking areas shall be set back a minimum of twenty (20) feet from the right-of-way line of any street or roadway, presently existing or as planned by the Road Commission for Oakland County or the City of Novi Master Plan. Surface parking lots shall be screened from all public rights-of-way and internal roads by either (1) a two and one-half (2.5) foot: ornamental brick-on-brick wall, or(2) or a semi-transparent screening such as brick pilaster with metal decorative fence in order to maintain attractive streetscapes as approved by the City's landscape Architect or (3) a landscaped berm. The landscaping of such areas shall comply with the standards set forth in Section 5.5. Notwithstanding the above, within the TC-1 district there shall be no front yard or side yard parking on any non-residential collector. Access to such rear yard parking shall be provided by alleyways which provide access to parking areas of adjacent parcels.
- E. Architecture/Pedestrian Orientation. Proposed uses, through innovative architecture, shall create a significant pedestrian orientation in keeping with the intent and purpose of these districts. No building in the TC-1 district shall be in excess of one-hundred twenty-five (125) feet in width, unless pedestrian entranceways are provided

at least every one-hundred twenty-five (125) feet of frontage. Architectural amenities shall include pedestrian walkways, brick or other approved decorative paving to achieve the same effect of safe, tidy and well-landscaped plaza, coordinated pedestrian scale lighting, benches, trash receptacles, small scale landscape treatments, and major architectural features at entranceways and focal points of the development (e.g., arch, gateway, bell tower, fountain).

Architectural design and facade material are to be complimentary to existing or proposed buildings within the site and the surrounding area. It is not intended that contrasts in architectural design and use of facade materials is to be discouraged, but care shall be taken so that any such contrasts will not be so out of character with existing building designs and façade materials so as to create an adverse effect on the stability and value of the surrounding area.

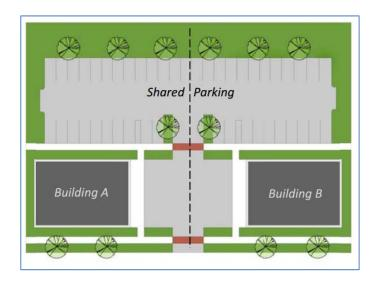
- F. Open Space. A minimum of fifteen (15) percent of the gross site area of a development shall be devoted to permanently landscaped open spaces and pedestrian plaza areas accessible to the public. All landscaped open spaces and pedestrian plaza areas shall be maintained by the owner of the commercial office or other development it serves.
- G. Facades. All exterior walls of any main or accessory building shall be composed of the same architectural building façade materials. Exterior building facades shall be primarily of brick or stone, which may be augmented by materials complementary to brick or stone. When renovations, alterations, or additions are made to an existing building within the TC or TC-1 districts, the exterior building facades of the entire building shall be brought into compliance with this subsection.

When facade materials other than brick or stone are proposed for a building within the TC or TC-1 districts, the Planning Commission (or City Council for site of five (5) acres or greater) may permit such alternative facade materials provided it finds that all of the following conditions are satisfied:

- i. The selected facade materials and material combinations will be consistent with and enhance the building design concept.
- ii. The selected facade materials and material combinations will be complementary to existing or proposed buildings within the site and the surrounding area.
- iii. The use of the selected façade materials and material combinations will not detract from the future development in the districts of buildings with facades of brick and stone, augmented by materials complementary to brick and stone.
- iv. The request is accompanied by a written design statement describing how the selected facade materials will satisfy the above requirements.

The planning commission may request the report and recommendation of a professional design or architectural consultant as a part of its review of the proposed waiver.

H. Parking, Loading, Signs, Landscaping, Lighting, Etc. All sites must comply with Article 5, Site Standards, regarding off-street parking requirements, off-street parking standards, off-street loading/ unloading, signs, landscaping, exterior lighting, and obscuring screens as those standards relate to uses permitted in the TC and TC-1 districts. Notwithstanding the above, all loading and unloading within the TC-1 district shall be in rear yards. In those areas where on-street parking is permitted, off-street parking requirements may be reduced by the number of on-street parking spaces adjacent to a use. Parking requirements may be reduced when the Planning Commission (or City Council for site of five (5) acres or greater) determines that given parking areas serve dual functions by providing parking capacity for separate uses which have peak parking demand periods which do not overlap only after the submittal by the applicant a Shared Parking Study based on requirements set forth in Section 5.2.7. Applicant shall also provide additional information on cross-access and maintenance agreements. Shared parking is the use of a parking space to serve two or more individual land uses without conflict or encroachment.



In those instances when a parking structure, underground parking or municipal surface parking lot is constructed pursuant to a special assessment district, a parking exempt district shall be created for that area served by the improvement and assessed for its cost.

H.J. Sidewalks. Sidewalks are required at all developments which abut any street or an internal service road. All sidewalks shall comply with the City of Novi Design and Construction Standards (Chapter 11 of the Novi Code of Ordinances) and all other applicable ordinances and statutes. Sidewalks within the TC-1 district adjacent to non-residential collector and local streets shall be twelve and one-half (12.5) feet in width. Direct pedestrian access shall be provided between all buildings and uses within a development and between a development and adjacent areas. Such access may be provided by the utilization of interior walkways in conjunction with exterior sidewalks.

- H.J. Bicycle Paths. Bicycle paths shall be designed throughout the Town Center area to link up with other adjacent residential and nonresidential areas. Proposed bicycle parking shall comply with standards set forth in Section 5.16 Bicycle parking facility requirements.
- →<u>K.</u> Vehicular Access. Vehicular access to a development site shall be designed to provide safe and efficient distribution of traffic to and from the site. Access design that results in an undue intensification of traffic congestion shall be prohibited.
- K.L. Development Amenities. All sites shall provide development amenities in the form of exterior lighting, paved activity nodes, street/sidewalk furniture, safety paths, screening walls and planters in accordance with the Town Center Area Study, which is made a part of this Ordinance. Modifications of stated standards in a TC-1 district may be approved by Planning Commission (or City Council for site of five (5) acres or greater) upon a showing that such a change enhances a project and is consistent with a unified overall district plan.
- <u>M.</u> Combining of Use Groups within a Single Structure. Commercial and office uses may occupy any number of total floors within a building used for residential uses, subject to the restriction contained within Section 3.27.2.B. No commercial or office shall be located on the same floor as residential use, and no floor may be used for commercial or office purposes which is located above a floor used for residential purposes.
- M.N. Street and Roadway Rights-of-Way. Nonresidential collector and local streets within the TC and TC-1 districts shall provide rights-of-way and road cross sections consistent with the City's Design and Construction Standards. Additional rights-of-way area shall be provided where boulevards, squares or traffic circles are created.
- 2. The following standards shall apply to the TC-1 district.
 - A. Height. The maximum height of structures shall not exceed five (5) stories or sixty-five (65) feet in height, except as provided below:
 - i. Buildings within the TC-1 district may exceed five (5) stories or sixty-five (65) feet in height, but may not exceed five (5) stories and seventy-eight (78) feet in height. Buildings exceeding sixty-five (65) feet in height shall have a minimum of one-hundred and fifty (150) feet of building frontage on a roadway no less than twenty-eight (28) feet wide, constructed in accordance with all applicable City standards.
 - ii. Mixed-use buildings within the TC-1 district which are designed with retail or office uses on the first floor may be permitted an additional height bonus, subject to review and recommendation by the Planning Commission and approval by the City Council, as provided in subsection v below. For each additional floor of office or retail use above the first floor, an additional floor of residential use may be permitted, with the total building height, including all bonuses, not to exceed seven (7) stories or one hundred and four (104) feet. All other standards of the ordinance apply to the height bonus, including setback, parking, landscaping, density, and subsection i above.
 - iii. Residential buildings within the TC-1 district which are not located on a publicly dedicated roadway may be permitted to have parking on the ground level of the building. Such parking level shall not count against the maximum story requirement. The parking inside the building must be aesthetically and effectively

- screened from view through architectural design, landscaping, or other means, from adjacent drives, walkways and buildings, and particularly from the street level view.
- iv. In all cases, the maximum height shall include all rooftop appurtenances, architectural features, skylights, or other such roof mounted building amenities.
- v. For all buildings exceeding five (5) stories or sixty-five (65) feet in height within the TC-1 district, the City Council, following a recommendation by the Planning Commission, shall make a finding that the additional height will complement and be compatible with existing and proposed buildings and land uses, with respect to the size, height, area, and configuration of adjacent or surrounding parcels and structures and any other relevant characteristics and interest. The City Council shall determine whether the architectural design of the buildings provides adequate building relief to minimize the mass and height of the building. The applicant shall provide, where feasible, a taller floor-to-floor building height for the ground level to insure that a unique and attractive street level environment has been achieved that focuses on the pedestrian experience.
- B. Retail Space. No retail commercial building within the TC-1 district shall exceed seven thousand five-hundred (7,500) square feet in gross leasable floor area (GLA), except as provided herein.
 - i. The seven-thousand five-hundred (7,500) square-foot limit may be exceeded by an open-air building utilized for the retail sales of produce, plant material, lawn furniture, garden supplies or like items. The limit shall not be exceeded by an enclosed building which merely utilizes additional outdoor space for the display of goods.
 - ii. The seven-thousand five-hundred (7,500) square foot limit may be exceeded by a department store with a minimum of two (2) stories, if it complies with all the following standards:
 - a. The minimum gross leasable area of a department store shall be eighty-thousand (80,000) square feet
 - b. In a two story building, the second floor shall contain at least forty (40) percent of the gross leasable floor area of a department store. Additional retail space may be provided on floors above the second floor if all other City ordinance requirements are met.
 - c. A department store shall have a main exterior pedestrian entrance along a single building facade (elevation). Additional entrances shall be provided along facades facing public streets or internal pedestrian-only corridors, and shall comply with the following standards:
 - (1) They shall be designed to serve a single department,
 - (2) Said department shall have a varied facade design treatment which has the appearance of an individual storefront,
 - (3) Said entrances shall meet the TC-1 spacing standard of one hundred twenty-five (125) feet from entry door to entry door, and
 - (4) Each separate department shall provide display windows showing merchandise or services offered within the department. Internal connections between departments shall be permitted.

The internal design of a department store shall have the appearance of several individual sales areas or department, consistent with the merchandise categories offered by the retailer. For departments with individual pedestrian entrances, the floor plan for the space directly accessed by the pedestrian entryway shall be consistent with the use or product advertised by the external facade features, e.g., display windows, signs, etc. An alternate floor plan showing how departments with individual pedestrian entrances could be converted to independent stores shall be provided with the floor plan review package.

- d. No department store building shall be located closer than one thousand five-hundred (1,500) feet of another department store building within the same zoning district, unless separated by a major thoroughfare.
- e. Notwithstanding the above, floor space devoted to department store use shall not exceed twenty (20) percent of the total gross leasable area of the development, as shown on the approved site plan. In addition, for phased projects, floor space devoted to department store use shall not exceed fifty (50) percent of the total developed gross leasable area at any phase of construction.
- f. All department store uses shall otherwise meet all TC-1 district design standards and other applicable ordinances.
- iii. The seven-thousand five-hundred (7,500) square foot limit may be exceeded in a multi-storied building provided that such uses comply with all of the following conditions:
 - a. All floors above the first floor are occupied by uses permitted in the TC-1 district:
 - b. No retail commercial use shall be permitted above the second floor;
 - c. Retail commercial uses on the second floor shall not exceed twelve-thousand (12,000) square feet or twenty-five (25) percent of the floor area of such floor, whichever is lesser;
 - d. Retail commercial space devoted to a single user shall not exceed fifteen-thousand (15,000) square feet within the first floor of such building; and
 - e. At least fifty (50) percent of the retail commercial space located on the first floor of such building shall be devoted to users of five thousand (5,000) square feet or less.

4.82 RESIDENTIAL DWELLINGS

In the TC and TC-1 districts, residential dwellings are a permitted use, provided the following conditions are met:

- 1. Single-family detached dwellings shall meet requirements for the R-4 district.
- 2. Multiple-housing dwelling units and attached single family units (i.e., cluster housing, duplex, and town house) shall meet requirements of the RM-1 district and/or cluster housing option as modified herein, notwithstanding other provisions of this section. In a multiple-family development within the TC and TC-1 districts the total number of rooms (not including kitchen, dining and sanitary facilities) shall not have more than the area of the parcel in square feet, divided by a factor of one-thousand two-hundred (1,200). If such multiple housing is within a mixed-use development, the total number of rooms shall not be more than the area of the parcel in square feet, divided by a factor of eight hundred (800). All public utilities must be available. In mixed-use developments, all units shall be a minimum of seven-hundred (700) square feet.

| 4.82.2 Residential Guidelines for Development | | | | |
|--|-----------------------|---------------------------------|-----------------------------|--|
| Residential Guidelines for Non Mixed-Use Development | | | | |
| Minimum Dwelling Unit Size | Room Count | Maximum Density (Units/Acre) | Max. % of Dwelling Units | Off-Street Parking Spaces Per Unit |
| Efficiency-400 | 1 | | 5% | 1 |
| 1 BR - 500 | 2 | 18.15 (a) | 25% | 1 |
| 2 BR - 750 | 3 | 12.1 | 100% | 2 |
| 3 BR-900 | 4 | 9.07 | 100% | 2 |
| 4+ BR - 1,000 | 5 | 7.26 | 100% | 2 |
| Residential Guidelines for Mixed-Use Development | | | | |
| Minimum Dwelling Unit Size | Maximum Room Count | Maximum Density (Units/Acre) | Max. % of Dwelling Units | Off-Street Parking Spaces Per Unit |
| 700 | 2 | | 5% | 1 |
| 900 | 3 | 27.23 | 50% | 1 |
| 1000 | 4 | 18.15 | 100% | 2 |
| 1100 | 5 | 13.61 | 100% | 2 |
| 1300 | 6 | 10.89 | 100% | 2 |
| Notes to Table | | | | |
| (a) This density not attainable owing to cap on number of 1 BR units | | | | |

In a mixed-use development, an applicant shall be required to provide, as part of site plan approval for a development, conceptual floor plan layouts for each dwelling unit to establish the maximum number of rooms permitted per building. After the maximum rooms per building has been established, an applicant may modify the individual unit floor plans, provided that the maximum rooms and maximum percentage of each type of dwelling unit are not exceeded for the development.

The minimum distance between buildings shall be ten (10) feet.

Building setback to any property all property lines shall be thirty (30) fifteen (15) feet, except when interfering with corner clearance areas as listed in Section 5.9 Corner Clearance, except where adjacent to single family residential property, in which case the setback shall be seventy five (75) feet. Driveways, parking and walls may be within the setback as long as a ten (10) foot green belt area is placed between the property line and any improvement.

Off-street parking shall not be placed within ten (10) feet to any wall of a dwelling structure which contains openings involving living areas, and no closer than five (5) feet to any wall that does not contain such openings. Units which have garages may be permitted parking on garage aprons. No off-street parking, maneuvering lanes, service drives or loading areas shall be located closer than ten (10) feet from any street right-of-way and five (5) feet from any other property line, except where adjacent to single-family residential property, in which case such facilities shall be no closer than thirty (30) feet from the property line.

- 3. Business and office uses may occupy a building used for residential uses provided that no such business or office use may be located on same floor as used for residential purposes, and no floor may be used for business or office use on a floor located above a floor used for residential purposes. Further, where there is mixed business/office and residential use in a building there shall be provided a separate, private pedestrian entranceway for the residential use.
- 4. All buildings fronting onto a publicly dedicated roadway shall have non-residential uses on the first floor.
- 5.4. Off-street parking shall either be provided within the building, within a parking structure physically attached to the building, or in a designated off-street parking area within three hundred (300) feet of the building. Individual garages shall not be placed on a front-facing façade.
- 6.5. Open space as set forth in the Development Standards of each district shall be provided for each multiple dwelling unit. The dimensional requirements for rooftop open space may be modified where such dimensions cannot be met due to the size of the building.

5.15 EXTERIOR BUILDING WALL FAÇADE MATERIALS

| 5.15 Schedule Regulating Facade Materials | | | | |
|---|---|--------------|----------|------------|
| FACADE REGION | S | | | |
| REGION 1 | BUILDINGS LOCATED IN THE TC, TC-1 (NOTE 7), RC, RA, R, RM-1, RM-2 PSLR, AND GE DISTRICTS AND ALL BUILDINGS LOCATED WITHIN 500 FEET OF THE R.O.W. OF A FREEWAY OR MAJOR THOROUGHFARE, AS DEFINED IN THE CITY'S MASTER PLAN FOR LAND USE. | | | |
| REGION 2 | ALL BUILDINGS IN DISTRICTS OTHER THAN I-1 AND I-2, OTHER THAN THOSE IN REGION 1. | | | |
| REGION 3 | BUILDINGS IN I-1 AND I-2 DISTRICTS, OTHER THAN THOSE IN REGION 1. | | | |
| MAXIMUM ALLOWABLE PERCENTAGES | | | | |
| WALL MATERIALS | | REGION 1 | REGION 2 | REGION 3 |
| Brick natural clay | | 100 (note 9) | 100 | 100 |
| Glazed brick & co | eramic tile | 25 | 75 | 100 (1) |
| Panel brick | | 0 | 15 | 15 |
| Limestone | | 50 | 100 | 100 |
| Stone field, cobb | le, etc. | 50 | 75 | 100 |
| Granite/marble, | Granite/marble, polished | | 100 | 100 |
| Fluted & split faced c.m.u. | | 10 | 50 | 75 (2, 13) |
| Striated scored c.m.u. | | 0 | 0 | 25 (2, 13) |
| Concrete "C" brick (note 14) | | 25 | 50 | 75 |
| Precast colored exposed agg. | | 0 | 25 | 50 |
| Precast, other | | 0 | 0 | 0 |
| Flat metal panels (urethane backed) | | 50 (10) | 50 | 75 |
| Standing seam metal | | 25 (3) | 50 | 75 (8) |
| Ribbed metal pa | Ribbed metal panels | | 25 | 50 (8) |
| Spandral glass | | 50 | 50 | 50 |
| Glass block | | 0 | 25 | 50 |
| Display glass | | 25 | 25 | 25 (4) |
| Molded cornices | , trim, columns, surrounds | 15 | 15 | 15 |
| Wood siding, pair | nted, t & g and batten siding | 0 (11) | 25 (11) | 50 |
| Vinyl & aluminum | siding | 0 | 0 | 50 (12) |
| E.I.F.S. (dryvit) | | 25 | 50 | 75 (5) |
| Cast stone & G.F. | .R.C. | 25 | 50 | 75 |
| Cement plaster | | 0 | 25 | 25 |
| Canvas awnings 10 15 15 (6) | | | | |
| Asphalt shingles 25 25 50 | | | | |
| Referenced Notes to Table | | | | |
| Allowed only if earth tone color and matte finish. | | | | |

- 2. Plain faced C.M.U.'s are not permitted. Ground, polished, burnished and striated faced C.M.U.'s are only permitted if laid in a stacked bond pattern.
- 3. Must be one hundred (100) percent copper or copper bearing painted finish in TC and TC-1 districts. Copper or Copper bearing painted finish is preferred in the TC and TC-1 districts. The Community Development may approve alternate colors or materials provided it is determined to be complementary to copper finish
- 4. Where vision glass areas are intended through exposure to thoroughfares or pedestrian ways and lighting methods to strongly emphasize the materials and items displayed within the window area, and where such items are a permanent part of the building design, such items shall be deemed as part of the building facade and shall be so regulated by this section.
- 5. Must be designed to simulate stone via joint pattern. Maximum joint spacing shall be three (3) feet on center horizontally and four (4) feet on center vertically.
- 6. Adjacent permanent facade materials shall extend behind awnings, backlit translucent awnings are not permitted except as regulated as a building sign.
- 7. Refer also to Section 3.27.1.G for additional TC and TC-1 districts facade requirements and Section 3.21.2.C for additional PSLR overlay district facade requirements.
- 8. Must have factory applied permanent colored finish.
- 9. All buildings in Region 1, except those in I-1 and I-2 districts, shall have a minimum of thirty (30) percent brick.
- 10. Zero (0) percent allowed in the TC and TC-1 districts.
- 11. The percentage of wood siding may be increased to fifty (50) percent in zoning districts RA through R4, RM-1 and RM-2, when the use of wood siding is consistent with residential style architecture.
- 12. One-eighths (1/8) inch gauge wood grain textured solid vinyl siding and three-eighths (3/8) inch gauge wood grain textured fibrous concrete siding shall be considered wood siding with respect to this ordinance.
- 13. The combined maximum amount of all C.M.U. shall not be greater than 75% of any one building and/or facade.
- 14. Concrete "C" brick shall be a maximum size of 16" wide by 4" high. Color shall be rich dark earth tone hues consistent with brown or red bodied fired clay brick. Colors using white cement base and/or substantial quantities of light colored aggregate are not allowed.

General Notes to Table

- Roof areas having slopes 6:12 and greater shall be considered facades.
- Vision glass and doors shall be omitted from facade material area calculations and percentages.
- Detached dwellings are not subject to facade chart.
- Backlit translucent plastic, backlit awnings, neon lighting and other such facade materials designed to visually attract attention for the purpose of commercial activity are not permitted (or shall be considered signage).

Part II

<u>Severability</u>. Should any section, subdivision, clause, or phrase of this Ordinance be declared by the courts to be invalid, the validity of the Ordinance as a whole, or in part, shall not be affected other than the part invalidated.

PART III.

<u>Savings Clause</u>. The amendment of the Novi Code of Ordinances set forth in this Ordinance does not affect or impair any act done, offense committed, or right accruing, accrued, or acquired or liability, penalty, forfeiture or punishment, pending or incurred prior to the amendment of the Novi Code of Ordinances set forth in this Ordinance.

PART IV.

Repealer. All other Ordinance or parts of Ordinance in conflict herewith are hereby repealed only to the extent necessary to give this Ordinance full force and effect.

PART V.

Nays:

Absent:

Abstentions:

Effective Date: Publication. Public hearing having been held hereon pursuant to the provisions of Section 103 of Act 110 of the Public Acts of 2006, as amended, the provisions of this Ordinance shall be published within fifteen (15) days of its adoption by publication of a brief notice in a newspaper circulated in the City of Novi stating the date of enactment and effective date, a brief statement as to its regulatory effect and that a complete copy of the Ordinance is available for public purchase, use and inspection at the office of the City Clerk during the hours of 8:00 A.M. to 5:00 P.M., Local Time. The provisions of this Ordinance shall become effective seven (7) days after its publication.

| ever (7) days after its poblication. | |
|--|--|
| MADE, PASSED, AND ADOPTI COUNTY, MICHIGAN, ON THE DAY | ED BY THE CITY COUNCIL OF THE CITY OF NOVI, OAKLAND Y OF, 2015. |
| | |
| | ROBERT J. GATT, MAYOR |
| | |
| _ | |
| | MARYANNE CORNELIUS, CITY CLERK |
| Ayes: | |