

#### COMMUNITY DEVELOPMENT DEPARTMENT

45175 Ten Mile Road Novi, MI 48375 (248) 347-0415 Phone (248) 735-5600 Facsimile www.cityofnovi.org

# ZONING BOARD OF APPEALS STAFF REPORT

FOR: City of Novi Zoning Board of Appeals ZONING BOARD APPEALS DATE: March 17, 2020

REGARDING: 40255 Thirteen Mile Road, Parcel # 50-22-12-200-041 (PZ20-0007)

BY: Larry Butler, Deputy Director Community Development

#### . GENERAL INFORMATION:

#### **Applicant**

Allied Signs

#### Variance Type

Sign Variance

#### **Property Characteristics**

Zoning District: Office Service Technology

Location: West of Haggerty Road and South of Thirteen Mile Road

Parcel #: 50-22-12-200-041

#### Request

The applicant is requesting variances from the City of Novi Code of Ordinances Section 28.5 to allow two additional wall signs (14.2 and 62.6 square feet respectively) beyond the permitted two and for an 8 foot high ground sign, 6 foot high maximum allowed by code. This property is zoned Office Service Technology (OST).

#### II. STAFF COMMENTS:

#### **III. RECOMMENDATION:**

The Zoning Board of Appeals may take one of the following actions:

1.	I	move	that	we	grant	the	variance	in	Case	No.	PZ20-0007,	sought	by for
								_ b	ecause	Petitic	oner has sho	own prac	
	dif	ficulty re	equiring	J							·		
							ner will be ur e		9	•	nted or limite  	d with res	pect
		(b) The	e prope	erty is u	ınique b	ecaus	se				·		
		(c) Pe	titioner	did no	ot create	e the c	condition be	caus	se				

			·································
		(d)	The relief granted will not unreasonably interfere with adjacent or surrounding properties because
		(e)	The relief if consistent with the spirit and intent of the ordinance because
		(f)	The variance granted is subject to:
			1
			2
			3
			4
2.		mov	
	for_		
	pra	actic	cal difficulty requiring
		٠,	The circumstances and features of the property
			including are not unique because they exist generally throughout the City.
		(b)	The circumstances and features of the property relating to the variance request are self-created because
		(c)	The failure to grant relief will result in mere inconvenience or inability to attain highe economic or financial return based on Petitioners statements tha
		(d)	The variance would result in interference with the adjacent and surrounding properties by
		(e)	Granting the variance would be inconsistent with the spirit and intent of the ordinance to
			<del></del> '

Should you have any further questions with regards to the matter please feel free to contact me at (248) 347-0417.

Larry Butler Deputy Director Community Development City of Novi



45175 Ten Mile Road Novi, MI 48375 (248) 347-0415 Phone (248) 735-5600 Facsimile www.cityofnovi.org

# ZONING BOARD OF APPEALS APPLICATION

#### APPLICATION MUST BE FILLED OUT COMPLETELY

I. PROPERTY INFORMATION (Add	ase)	Application Fee:				
PROJECT NAME / SUBDIVISION						
Tru by Hilton			Meeting Date:			
ADDRESS 40255 W. 13 Mile Road		LOT/SIUTE/SPACE #				
SIDWELL #	May be a	obtain from Assessing 7	BA Case #: PZ			
50-22-12 - 200 - 041		ent (248) 347-0485				
CROSS ROADS OF PROPERTY						
IS THE PROPERTY WITHIN A HOMEOWNER'S ASS	OCIATION JURISDICTION?	REQUEST IS FOR:				
☐ YES 🗹 NO			MERCIAL   VACANT PRO	OPERTY T SIGNAGE		
	TOT OF VIOLATION OF			o, i, o.o.,,,o.		
DOES YOUR APPEAL RESULT FROM A NOT	ICE OF VIOLATION OR	CHAHON 1920FD \$ LI YE	2 M NO			
II. APPLICANT INFORMATION	EMAIL ADDRESS		CELL PHONE NO.			
A. APPLICANT	Kim@alliedsignsinc.co	m	CELL PHONE NO.			
NAME			TELEPHONE NO.			
Patrick Stieber			586-791-7900			
ORGANIZATION/COMPANY			FAX NO.			
Allied Signs, Inc.		OLTY	586-791-7788	710 0005		
ADDRESS 33650 Giftos		CITY Clinton Twp.	STATE	ZIP CODE 48375		
	THE IS A DRIVE AND IS ALSO	O THE PROPERTY OWNER		1.00.0		
	EMAIL ADDRESS	J THE PROPERTY OWNER	CELL PHONE NO.			
Identify the person or organization that owns the subject property:	EMAIL ADDRESS		CLLETTIONE NO.			
NAME			TELEPHONE NO.			
ORGANIZATION/COMPANY			FAX NO.			
Novi Hospitality Investments, LLC ADDRESS		CITY	CTATE	7IB CODE		
1573 S. Telegraph Road		Bloomfield Hills	STATE MI	ZIP CODE 48302		
III. ZONING INFORMATION		ALEX DESCRIPTION OF THE PARTY O				
A. ZONING DISTRICT						
□ R-A □ R-1 □ R-2	□ R-3 □ R-4	□ RM-1 □ RM-2	□ мн			
☐ I-1 ☐ I-2 ☑ RC	☐ TC ☐ TC-1	OTHER				
B. VARIANCE REQUESTED						
INDICATE ORDINANCE SECTION (S) AND			!			
	/ariance requested	To be allowed (2) addition	onai wali signs.			
2. Section_28-5(a)	ariance requested	To be allowed a taller gr	ound sign.			
3. Section\						
	U- 32 E EM					
4. Section\	/ariance requested					
IV. FEES AND DRAWNINGS						
A. FEES						
☐ Single Family Residential (Existing	a) \$200 $\square$ (With Viole	ation) \$250 🗆 Single Fami	ly Residential (New) \$2	250		
☐ Multiple/Commercial/Industrial S			Remarks			
	24-720			400		
☐ House Moves \$300		eetings (At discretion of Bo	oard) \$600			
	TAL COPY SUBMITTED		l distance to edice = ==	t proporty lines		
<ul><li>Dimensioned Drawings and Plans</li><li>Site/Plot Plan</li></ul>			I distance to adjacent & proposed signs, if a			
	addition on the prope			ipplicable		
	Existing or proposed buildings or addition on the property  • Floor plans & elevations  Number & location of all on-site parking, if applicable  • Any other information relevant to the Variance application					



### **ZONING BOARD OF APPEALS APPLICATION**

V. VARIANCE				
A. VARIANCE (S) REQUESTED				
□ DIMENSIONAL □ USE ☑ SIGN				
There is a five-(5) hold period before work/action can be taken on variance approvals.				
3. SIGN CASES (ONLY)  Your signature on this application indicates that you agree to install a Mock-Up Sign ten-(10) days before the schedule ZBA meeting. Failure to install a mock-up sign may result in your case not being heard by the Board, postponed to the next schedule ZBA meeting, or cancelled. A mock-up sign is NOT to be actual sign. Upon approval, the mock-up sign must be emoved within five-(5) days of the meeting. If the case is denied, the applicant is responsible for all costs involved in the emoval of the mock-up or actual sign (if erected under violation) within five-(5) days of the meeting.				
C. ORDINANCE				
City of Novi Ordinance, Section 3107 – Miscellaneous				
No order of the Board permitting the erection of a building shall be valid for a period longer than one-(1) year, unless a building permit for such erection or alteration is obtained within such period and such erection or alteration is started and proceeds to completion in accordance with the terms of such permit.				
No order of the Board permitting a use of a building or premises shall be valid for a period longer than one-hundred and eighty-(180) days unless such use is establish within such a period; provided, however, where such use permitted is dependent upon the erection or alteration or a building such order shall continue in force and effect if a building permit for such erection or alteration is obtained within one-(1) year and such erection or alteration is started and proceeds to completion in accordance with the terms of such permit.  D. APPEAL THE DETERMINATION OF THE BUILDING OFFICIAL				
PLEASE TAKE NOTICE:				
The undersigned hereby appeals the determination of the Building Official / Inspector or Ordinance made  CONSTRUCT NEW HOME/BUILDING ADDITION TO EXISTING HOME/BUILDING SIGNAGE				
□ A C C ESS O RY BUILDIN G □ USE □ O THER				
VI. APPLICANT & PROPERTY SIGNATURES				
VI. APPLICANT & PROPERTY SIGNATURES  A. APPLICANT  1/22/2020				
VI. APPLICANT & PROPERTY SIGNATURES				
VI. APPLICANT & PROPERTY SIGNATURES  A. APPLICANT  Applicant Signature  Date				
VI. APPLICANT & PROPERTY SIGNATURES  A. APPLICANT  Applicant Signature  B. PROPERTY OWNER				
VI. APPLICANT & PROPERTY SIGNATURES  A. APPLICANT  Applicant Signature  B. PROPERTY OWNER  If the applicant is not the owner, the property owner must read and sign below:				
VI. APPLICANT & PROPERTY SIGNATURES  A. APPLICANT  Applicant Signature  B. PROPERTY OWNER  If the applicant is not the owner, the property owner must read and sign below:  The undersigned affirms and acknowledges that he, she or they are the owner(s) of the property described in this				
VI. APPLICANT & PROPERTY SIGNATURES  A. APPLICANT  Applicant Signature  B. PROPERTY OWNER  If the applicant is not the owner, the property owner must read and sign below:  The undersigned affirms and acknowledges that he, she or they are the owner(s) of the property described in this application, and is/are a warre of the contents of this application and related enclosures.				
VI. APPLICANT & PROPERTY SIGNATURES  A. APPLICANT  Applicant Signature  B. PROPERTY OWNER  If the applicant is not the owner, the property owner must read and sign below:  The undersigned affirms and acknowledges that he, she or they are the owner(s) of the property described in this				
VI. APPLICANT & PROPERTY SIGNATURES  A. APPLICANT  Applicant Signature  B. PROPERTY OWNER  If the applicant is not the owner, the property owner must read and sign below:  The undersigned affirms and acknowledges that he, she or they are the owner(s) of the property described in this application, and is/are a wart of the contents of this application and related enclosures.				
A. APPLICANT  Applicant Signature  B. PROPERTY OWNER  If the applicant is not the owner, the property owner must read and sign below:  The undersigned affirms and acknowledges that he, she or they are the owner(s) of the property described in this application, and is/are award of the contents of this application and related enclosures.  According to the contents of this application and related enclosures.  Property Owner Signature  Date				
WI. APPLICANT & PROPERTY SIGNATURES  A. APPLICANT  Applicant Signature  B. PROPERTY OWNER  If the applicant is not the owner, the property owner must read and sign below:  The undersigned affirms and acknowledges that he, she or they are the owner(s) of the property described in this application, and is/are a warry of the contents of this application and related enclosures.  Property Owner Signature  WII. FOR OFFICIAL USE ONLY				
VI. APPLICANT & PROPERTY SIGNATURES  A. APPLICANT  Applicant Signature  B. PROPERTY OWNER  If the applicant is not the owner, the property owner must read and sign below: The undersigned affirms and acknowledges that he, she or they are the owner(s) of the property described in this application, and is/are a warp of the contents of this application and related enclosures.  Property Owner Signature  VII. FOR OFFICIAL USE ONLY DECISION ON APPEAL:				
VI. APPLICANT & PROPERTY SIGNATURES  A. APPLICANT  Applicant Signature  B. PROPERTY OWNER  If the applicant is not the owner, the property owner must read and sign below: The undersigned affirms and acknowledges that he, she or they are the owner(s) of the property described in this application, and is/are award of the contents of this application and related enclosures.  Properly Owner Signature  VII. FOR OFFICIAL USE ONLY  DECISION ON APPEAL:  GRANTED  DENIED				
VI. APPLICANT & PROPERTY SIGNATURES  A. APPLICANT  Applicant Signature  B. PROPERTY OWNER  If the applicant is not the owner, the property owner must read and sign below: The undersigned affirms and acknowledges that he, she or they are the owner(s) of the property described in this application, and is/are a warp of the contents of this application and related enclosures.  Property Owner Signature  VII. FOR OFFICIAL USE ONLY DECISION ON APPEAL:				
VI. APPLICANT & PROPERTY SIGNATURES  A. APPLICANT  Applicant Signature  B. PROPERTY OWNER  If the applicant is not the owner, the property owner must read and sign below: The undersigned affirms and acknowledges that he, she or they are the owner(s) of the property described in this application, and is/are award of the contents of this application and related enclosures.  Properly Owner Signature  VII. FOR OFFICIAL USE ONLY  DECISION ON APPEAL:  GRANTED  DENIED				
VI. APPLICANT & PROPERTY SIGNATURES  A. APPLICANT  Applicant Signature  B. PROPERTY OWNER  If the applicant is not the owner, the property owner must read and sign below: The undersigned affirms and acknowledges that he, she or they are the owner(s) of the property described in this application, and is/are award of the contents of this application and related enclosures.  Properly Owner Signature  VII. FOR OFFICIAL USE ONLY  DECISION ON APPEAL:  GRANTED  DENIED				
VI. APPLICANT & PROPERTY SIGNATURES  A. APPLICANT  Applicant Signature  B. PROPERTY OWNER  If the applicant is not the owner, the property owner must read and sign below: The undersigned affirms and acknowledges that he, she or they are the owner(s) of the property described in this application, and is/are award of the contents of this application and related enclosures.  Properly Owner Signature  VII. FOR OFFICIAL USE ONLY  DECISION ON APPEAL:  GRANTED  DENIED				



#### **Community Development Department**

45175 Ten Mile Road Novi, MI 48375 (248) 347-0415 Phone (248) 735-5600 Facsimile www.cityofnovi.org

## REVIEW STANDARDS SIGN VARIANCE

The Zoning Board of Appeals (ZBA) will review the application package and determine if the proposed Sign Variance meets the required standards for approval. In the space below, and on additional paper if necessary, explain how the proposed project meets each of the following standards. (Increased costs associated with complying with the Zoning Ordinance will not be considered a basis for granting a Sign Variance.)

### Standard #1. Extraordinary Circumstances or Conditions.

Explain how the circumstances or physical conditions applying to the property that do not apply generally to other properties in the same Zone District or in the general vicinity. Circumstances or physical conditions may include:

a.	Ordinance due to the shape, topography or other physical conditions of the lot or due to the location of an existing structure.					
	✓ Not Applicable	☐ Applicable	If applicable, describe below:			
		and/or				
		ana, or				
b.	b. Environmental Conditions. A sign could not be placed in the location required by the Zoning Ordinance without removing or severely altering natural features, such as trees, topography, drainage courses or encroaching upon stormwater facilities					
	✓ Not Applicable	☐ Applicable	If applicable, describe below:			
		and/or				
c.	Abutting Property. A sign could not be reasonably seen by passing motorists due to the configuration of existing buildings, trees, signs or other obstructions on an abutting property.					
	✓ Not Applicable	☐ Applicable	If applicable, describe below:			

d.	area and/or height	could be considered	nat exceeds permitted dimensions for dispropriate in scale due to the length of ength of the lot frontage (ground sign
	☐ Not Applicable	Applicable	If applicable, describe below:
	located on the West elevation is traffic flowing North on Cabot D	s more for directing patrons to t rive and M-5. The taller ground '0' back from the edge of the ro	signs are needed for maximum visibility. The small wall sign he entrance door. The wall sign on the South elevation is for I sign is needed due to the fact at how far back the right-of-way and and the sign needs to be another 3' from the right-of-way lin
e.	the Variance was no the sign, sign structu	ot created by the ap are, or property.	te practical difficulty causing the need for oplicant or any person having an interest in
	☐ Not Applicable	✓ Applicable	If applicable, describe below:
	The requested variance is not s shape of said parcel or building		written to only allow (3) signs per parcel despite the size and

### Standard #2. Limit Use of Property.

Explain how the failure to grant relief will unreasonably prevent or limit the use of the property and will result in substantially more than mere inconvenience or inability to attain a higher economic or financial return.

Failure to grant relief won't prevent the use of the property but will be burdensome with the lack of identification.

## Standard #3. Adverse Impact on Surrounding Area.

Explain how the Sign Variance will not result in a use or structure that is incompatible with or unreasonably interferes with adjacent or surrounding properties, will result in substantial justice being done to both the applicant and adjacent or surrounding properties, and is not inconsistent with the spirit and intent of this chapter.

The proposed signs will not interfere with surrounding properties as they are just signs that have been designed to be esthetically cohesive with the overall building design and surrounding area.



## **SITE ADDRESS:**

TRU - NOVI 40255 W 13 MILE ROAD NOVI, MI 48377

Hilton Contact:

MC Project Manager:

MC Sales: Dave Holbrook



440.209.6200 800.627.4460

theMCgroup.com

#### **OWNER'S SCOPE OF WORK:**

- Owner to provide (1) primary circuit (120v) for EACH sign location.
- Sign contractor is responsible for all secondary wiring. If primary is not present at time of install, the owner is responsible for making the final connection.
- Owner is to provide unrestricted access to the area behind where each sign is located.
- The access panel is to be approx. 24" x 36".
- 5/8" plywood blocking is to be provided behind where each sign and cornice lighting is to be installed.

#### **SIGN PACKAGE:**

- (3) THREE 7'-0" TRU ILLUMINATED LOGO 62.6 SQ FT
- (1) ONE 3'-3" TRU NON-ILLUM LOGO 14.2 SQ FT
- (1) ONE TRU M-23 D/F MONUMENT 23.4 SQ FT

#### **PERMITTING DETAILS:**

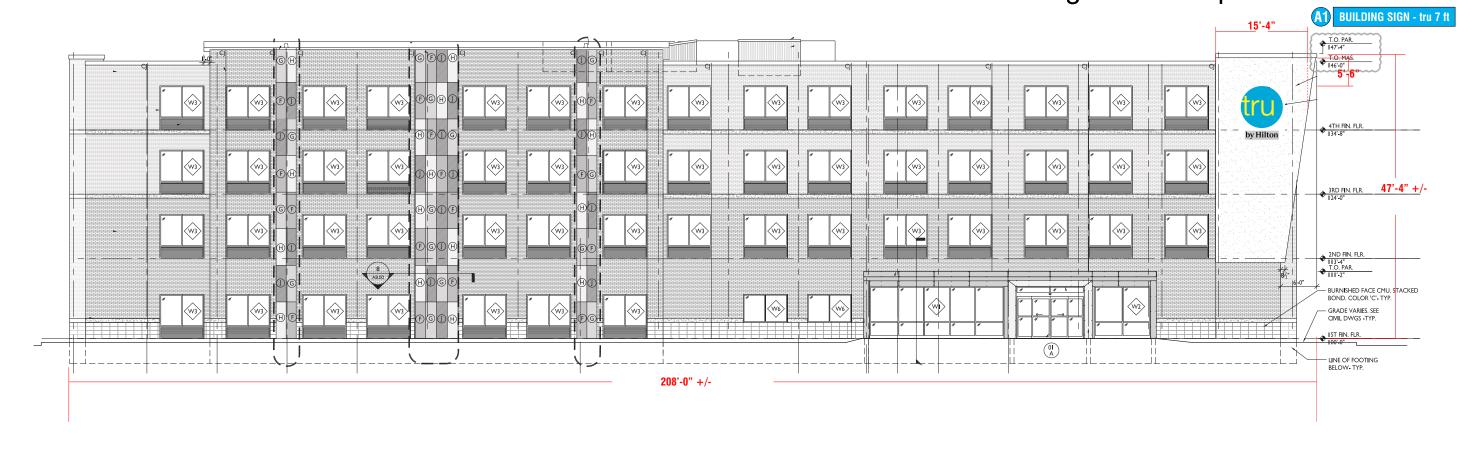
TBD

CUSTOMER APPROVAL / SIGNATU	<u>RE</u>
-----------------------------	-----------

SIGNATURE:\_\_\_\_\_ DATE:\_\_\_\_



This sign is approved with a permit and is included as an FYI only. The sign is 62.6 square feet.





8959 Tyler Boulevard Mentor, Ohio 44060

**CLIENT:** 

440.209.6200 800.627.4460

theMCgroup.com



40255 W 13 MILE ROAD NOVI, MI 48377

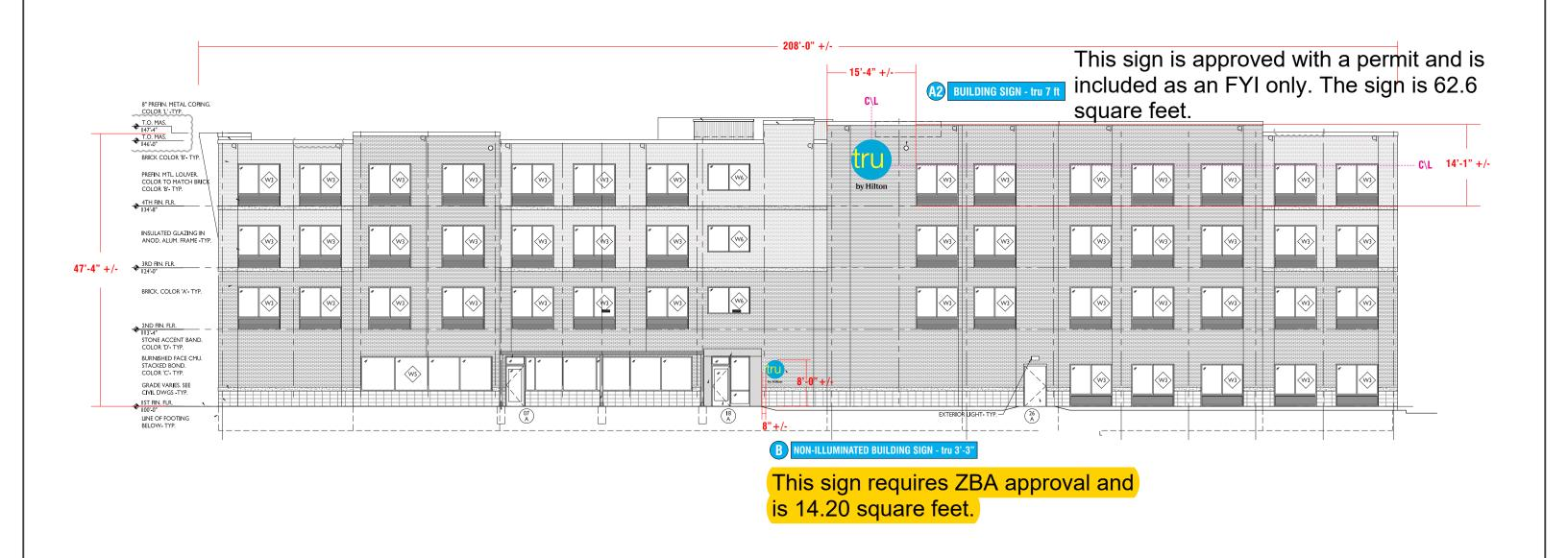
TICKET NO.: 531965	DATE: 03/14/19
PROJECT MANAGER:  DAVE HOLBROOK - RHONDA WALLACE	DESIGNER: JR
ELECTRONIC FILE NAME:	

HILTON\TRU\ 2019\MI\TRU - NOVI

EVISION HI	EVISION HISTORY:				

**CLIENT SIGNATURE:** APPROVAL DATE:







8959 Tyler Boulevard Mentor, Ohio 44060

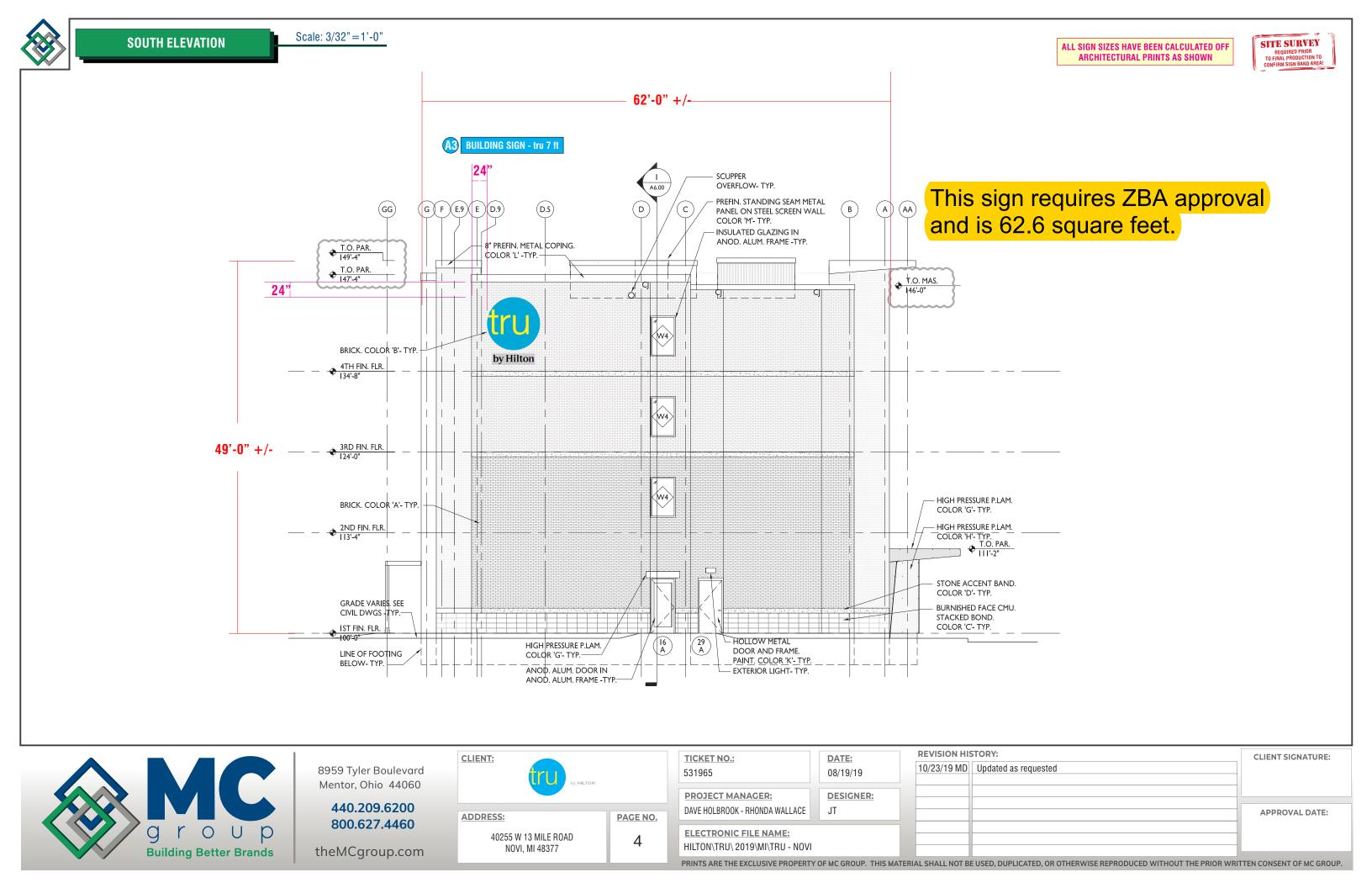
> 440.209.6200 800.627.4460

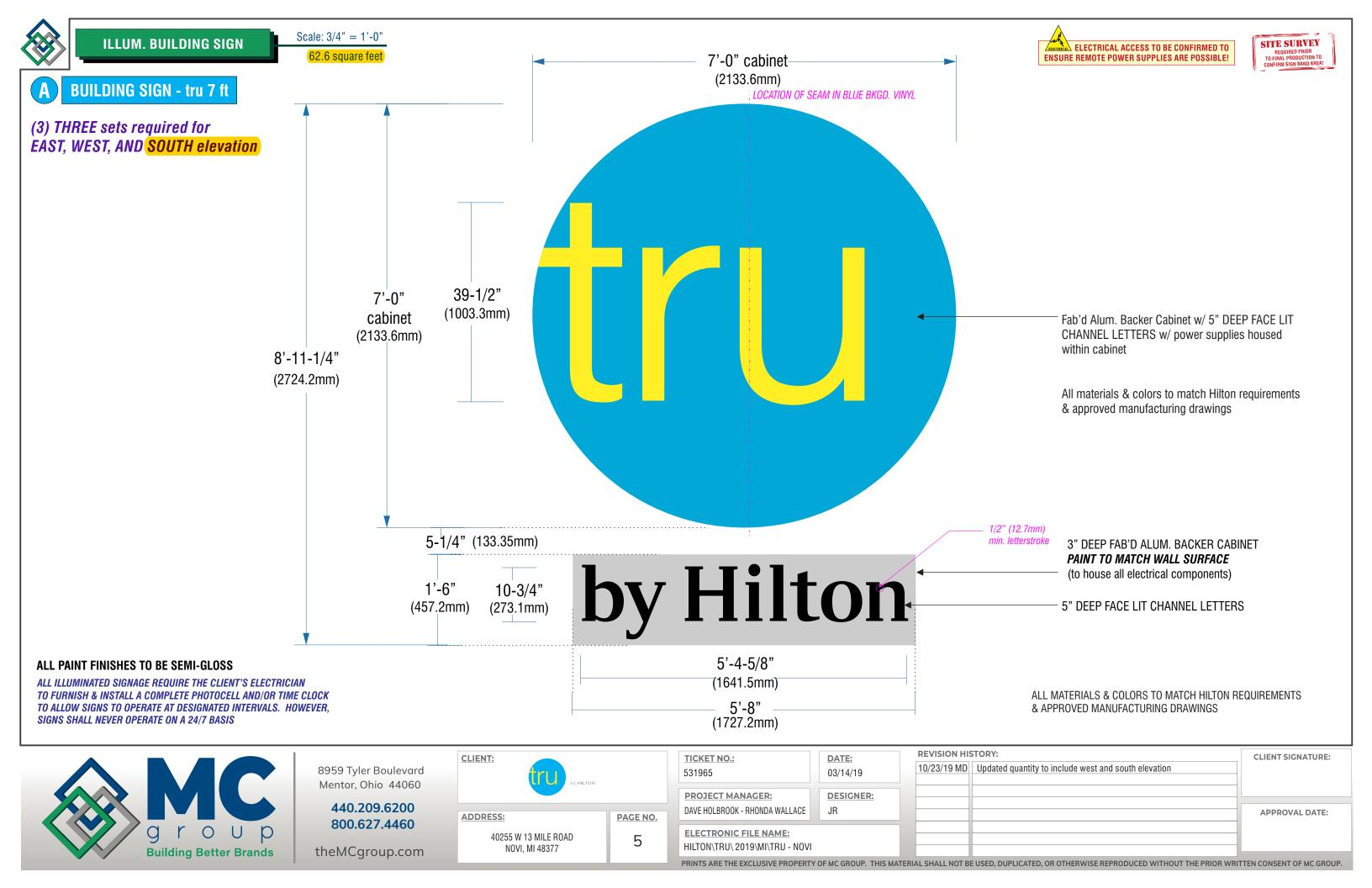
theMCgroup.com



KET NO.:	DATE:
965	03/14/19
DJECT MANAGER:	DESIGNER:
E HOLBROOK - RHONDA WALLACE	JR
CTRONIC FILE NAME:	

REVISION HISTORY:		CLIENT SIGNATURE:
10/23/19 MD	Updated sign type and location of sign on building	
11/14/19 LH	Updated location of sign on building	
		APPROVAL DATE:





Scale: 1-1/2"=1'-0"

14.2 Square Feet


SITE SURVEY

REQUIRED PRIOR

TO FINAL PRODUCTION TO
CONFIRM SIGN BAND AREA!

B NON-ILLUMINATED BUILDING SIGN - tru 3'-3"

(1) ONE set required for WEST Elevation



DATE:

03/14/19

**DESIGNER:** 

**ALL PAINT FINISHES TO BE SEMI-GLOSS** 



8959 Tyler Boulevard Mentor, Ohio 44060

> 440.209.6200 800.627.4460

theMCgroup.com



531965	
PROJECT MANAGER: DAVE HOLBROOK - RHONDA WALLACE	
ELECTRONIC FILE NAME:	

HILTON\TRU\ 2019\MI\TRU - NOVI

TICKET NO.:

REVISION HISTORY:	

APPROVAL DATE:

**CLIENT SIGNATURE:** 



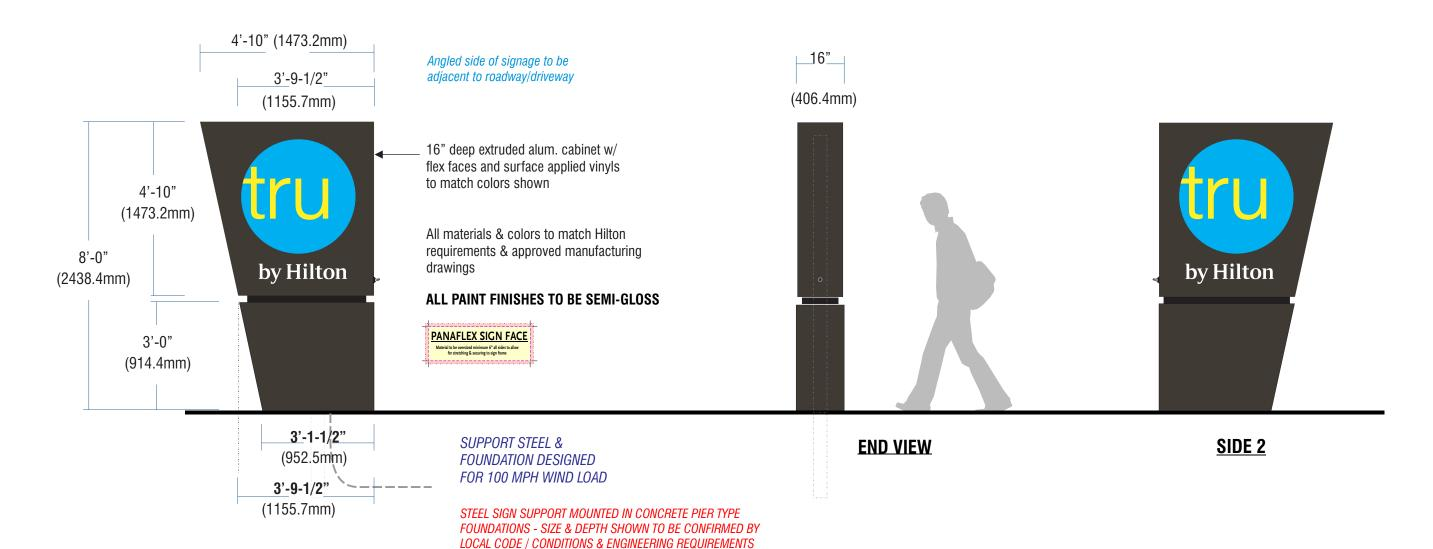
D/F ILLUM. MONUMENT

Scale: 3/8" = 1'-0"

MONUMENT - tru M-23

(1) ONE D/F Monument

## This sign requires ZBA approval due to height.



ALL ILLUMINATED SIGNAGE REQUIRE THE CLIENT'S ELECTRICIAN TO FURNISH & INSTALL A COMPLETE PHOTOCELL AND/OR TIME CLOCK TO ALLOW SIGNS TO OPERATE AT DESIGNATED INTERVALS. HOWEVER, SIGNS SHALL NEVER OPERATE ON A 24/7 BASIS



8959 Tyler Boulevard Mentor, Ohio 44060

> 440.209.6200 800.627.4460

theMCgroup.com



40255 W 13 MILE ROAD NOVI, MI 48377

**TICKET NO.:** 531965 **PROJECT MANAGER:** DAVE HOLBROOK - RHONDA WALLACE **ELECTRONIC FILE NAME:** 

HILTON\TRU\ 2019\MI\TRU - NOVI

DATE: 03/14/19 **DESIGNER:** 

**REVISION HISTORY: CLIENT SIGNATURE:** 

APPROVAL DATE:

