## CITY OF NOVI CITY COUNCIL SEPTEMBER 13, 2021



**SUBJECT:** Approval of a Storm Drainage Facility Maintenance Easement Agreement from the Adell Center Association for the Adell Center located south of I-96 and west of Novi Road.

SUBMITTING DEPARTMENT: Department of Public Works, Engineering Division

#### **BACKGROUND INFORMATION:**

The developer of the Adell Center, Adell Center Associated, requests approval of the Storm Drainage Facility Maintenance Easement Agreement (SDFMEA) for the storm water management system associated with the project.

The SDFMEA is a Storm Water Management Ordinance requirement and details the responsibilities of the property owner to properly maintain their privately owned on-site storm water system.

The enclosed agreement has been favorably reviewed by the City Attorney (Beth Saarela, March 21, 2019) and the City Engineering consultant (Spalding DeDecker, August 18, 2020), and is recommended for approval.

**RECOMMENDED ACTION:** Approval of a Storm Drainage Facility Maintenance Easement Agreement from the Adell Center Association for the Adell Center located south of I-96 and west of Novi Road.



Map Author: Kate Purpura Date: 08/30/2021 Project:Adell Center Version: 1.0 Amended By: Date: Department:

#### MAP INTERPRETATION NOTICE

Iap information depicted is not intended to replace or substitute to any official or primary source. This map was intended to meet National Map Accuracy Standards and use the most recent, accurate sources available to the people of the City of Novi. Boundary measuments and area calculations are approximate dh should not be construed as survey measurements performed by licensed Michigan Surveyor as defined in Michigan Public Act 132 of 1970 as amended. Pleased contact the City GIS Manager to





CITY OF CONTROL CONTRO

90

0 45



1 inch = 219 feet

180

ELIZABETH KUDLA SAARELA esaarela@rsjalaw.com

27555 Executive Drive, Suite 250 Farmington Hills, Michigan 48331 P 248.489.4100 | F 248.489.1726 rsjalaw.com



ROSATI | SCHULTZ JOPPICH | AMTSBUECHLER

March 21, 2019

Jeffrey Herczeg, Director of Public Works City of Novi Field Services Complex 26300 Lee BeGole Drive Novi, MI 48375

### Re: Adell Center JSP18-27 Storm Drainage Facility Maintenance Easement Agreement

Dear Mr. Herczeg:

We have received and reviewed, and enclosed please find the Storm Drainage Facility Maintenance Easement Agreement for storm water drainage facilities serving the Adell Center Development. The Storm Drainage Facility Maintenance Easement Agreement is in the City's standard format and is acceptable as provided. The City's Consulting Engineer has reviewed and approved the attached exhibits. The Agreement appears to be in order and may be placed on an upcoming City Council Agenda for approval. Once approved and executed by the City, the Agreement should be recorded with Oakland County Records by the City Clerk's Office.

Please feel free to contact me with any questions or concerns in regard to this matter.

Very truly yours,

ROSATI SCHULTZ JOPPICH & AMTSBUECHLER PC Elizabeth Kudla Saarela

Enclosures

Jeffrey Herczeg, Director of Public Works City of Novi March 21, 2019 Page 2

C: Cortney Hanson, Clerk (w/Original Enclosure) Charles Boulard, Community Development Director (w/Enclosure) Barb McBeth, City Planner (w/Enclosure) Sri Komaragiri, Planner (w/Enclosure) Lindsay Bell, Planner (w/Enclosure) Hannah Smith, Planning Assistant (w/Enclosure) Sarah Marchioni, Community Development Building Project Coordinator (w/Enclosure) Angie Sosnowski, Community Development Bond Coordinator (w/Enclosure) Darcy Rechtien, Construction Engineer (w/Enclosure) Rebecca Runkel, Engineering Technician (w/Enclosure) George Melistas, Senior Engineering Manager (w/Enclosure) Joseph Akers, Staff Civil Engineer (w/Enclosure) Michael Freckelton, Taylor Reynolds & Ted Meadows, Spalding DeDecker (w/Enclosure) Sue Troutman, City Clerk's Office (w/Enclosure) Gregory J. Gamalski, Esquire (w/Enclosure) Thomas R. Schultz, Esquire (w/Enclosure)

#### STORM DRAINAGE FACILITY MAINTENANCE EASEMENT AGREEMENT

THIS EASEMENT AGREEMENT is made this \_\_\_\_\_day of \_\_\_\_\_\_, 2019, by and between Adell Center Association, a Michigan non-profit corporation whose address is 20733 West Ten Mile Road, Southfield, MI 48075 (hereinafter the "Association"), and the City of Novi, its successors, assigns, or transferees, whose address is 45175 Ten Mile Road, Novi, MI 48375 (hereinafter the "City").

**RECITATIONS:** 

A. Orville Properties, LLC, a Delaware limited liability company, whose address is 20733 West Ten Mile Road, Southfield, MI 48075 has received final site plan approval for construction of a 9-Unit commercial Condominium Project.

B. Association is the Administrator of Adell Center, a Condominium Project situated in Section 15, Town 1 North, Range 9 East of the City of Novi, Oakland County, Michigan, according to the Master Deed for Adell Center was recorded on November 1, 2018 in Liber 52318, Page 378, Oakland County Records, as Amended by the First Amendment to Master Deed recorded in Liber 52367, Page 70, and Second Amendment to Master Deed recorded in Liber 52426, Page 470, Oakland County Records, Oakland County Condominium Subdivision Plan No. 2254 (the "Condominium Project") as depicted on Exhibit A.

C. The Condominium Project, shall contain certain storm drainage, detention and/or retention facilities, including but not limited to, a detention/sedimentation basin, for the collection, conveyance, storage, treatment and/or discharge of storm water from the Condominium Project in accordance with all approved plans, and all applicable ordinances, laws and regulations.

NOW, THEREFORE, the Association hereby covenants and agrees that the Association shall, at its own expense, perpetually preserve, maintain, and repair all storm drainage, detention and retention facilities, including all wetlands which are part of the system, to insure that the same continue to function as intended. The Association shall establish a regular and systematic program of maintenance (the "Schedule of Maintenance") for such facilities and areas to insure that the physical condition and intended function of such areas and facilities shall be preserved and maintained. The Schedule of Maintenance and the annual estimated costs for maintenance and repairs for the first three (3) years are described in the attached Exhibit B.

In the event that the Association shall at any time fail to carry out the responsibilities specified within this agreement, and/or in the event of a failure to preserve and/or maintain the storm

water drainage, detention and retention facilities in reasonable order and condition, the City may serve written notice upon the Association setting forth the deficiencies in maintenance and/or preservation along with a demand that the deficiencies be cured within a stated reasonable time period, and the date, time and place for a hearing before the City for the purpose of allowing Association an opportunity to be heard as to why the City should not proceed with the correction of the deficiency or obligation which has not been undertaken or properly fulfilled. At any such hearing, the time for curing and the hearing itself may be extended and/or continued to a date certain. If, following such hearing, the person conducting the hearing shall determine that the obligation has not been fulfilled or failure corrected within the time specified in the notice, as determined by the City in its reasonable discretion, the City shall thereupon have the power and authority, but not the obligation, to enter upon the Condominium Project, or cause its agents or contractors to enter the Condominium Project through the Ingress/Egress Easement Area as described and depicted in Exhibit C and perform such obligation or take such corrective measures as reasonably found by the City to be appropriate or necessary with respect to the detention/sedimentation basin within the Detention/Sedimentation Basin Easement Area described and depicted in Exhibit D, for the purposes described above. The cost and expense of making and financing such actions by the City, including notices by the City and reasonable legal fees incurred by the City, plus an administrative fee in an amount equivalent to twenty-five (25%) percent of the total of all such costs and expenses incurred, shall be paid by Association within thirty (30) days of a billing to the Association. All unpaid amounts may be placed on the delinquent tax roll of the City pro rata as to each Unit in the Condominium Project, and shall accrue interest and penalties, and shall be collected as, and deemed delinquent individual Unit property taxes, according to the laws made and provided for the collection of delinquent real property taxes. In the discretion of the City, such costs and expenses may be collected by suit initiated against the Association, and, in such event, the Association shall pay all court costs and reasonable attorney fees incurred by the City in connection with such suit.

The Association, its agents, representatives, successors, and assigns shall defend, indemnify, and hold harmless the City and the City's, elected officials, agents and employees, from any and all costs, claims, suits, actions, losses, damages, or demands, including court costs and attorneys' fees, relating in any way to or arising out of the design, construction, use, inspection, maintenance, repair, or operation (or omissions in such regard) of the storm drainage system which is the subject of this Agreement.

The parties hereto make this Agreement on behalf of themselves, their heirs, successors, assigns and transferees, and hereby warrant that they have the authority and capacity to execute this Agreement and bind the Condominium Project as described in the terms and conditions of this agreement.

Invalidation of any of these covenants or conditions by Judgment or Court Order shall in no way affect the validity of any other provision which shall remain in full force and effect.

This agreement shall run with the land and be binding upon all Associations, their agents, heirs, successors, assigns and transferees.

Detroit\_15857466\_3

IN WITNESS WHEREOF, Association has executed this Agreement as of the day and year first above set forth.

ASSOCIATION ADELL CENTER ASSOCIATION a Michigan non-profit corporation Its: President

STATE OF MICHIGAN ) ) ss COUNTY OF OAKLAND )

The foregoing instrument was acknowledges before me this / day of // day of // 2019, by Kevin Adell, as the President of Adell Center Association, a Michigan non-profit corporation.

Richard RManzan Notary Public

<u>Richard RM0.1747</u> Notary Public Oakland County, Michigan My Commission Expires: <u>3-28-24</u> Acting in <u>Oakland</u> County

724

RICHARD V MAZZARI Notary Public - State of Michigan County of Washtenaw My Commission Expires Mar 28, 2024 Acting in the County of Day Kila of 2024

CITY OF NOVI a municipal corporation

By: Its:

#### STATE OF MICHIGAN ) ) ss COUNTY OF OAKLAND )

The foregoing instrument was acknowledged before me on this \_\_\_\_ day of \_\_\_\_\_, 2019, by \_\_\_\_\_\_, on behalf of the City of Novi, a Municipal Corporation.

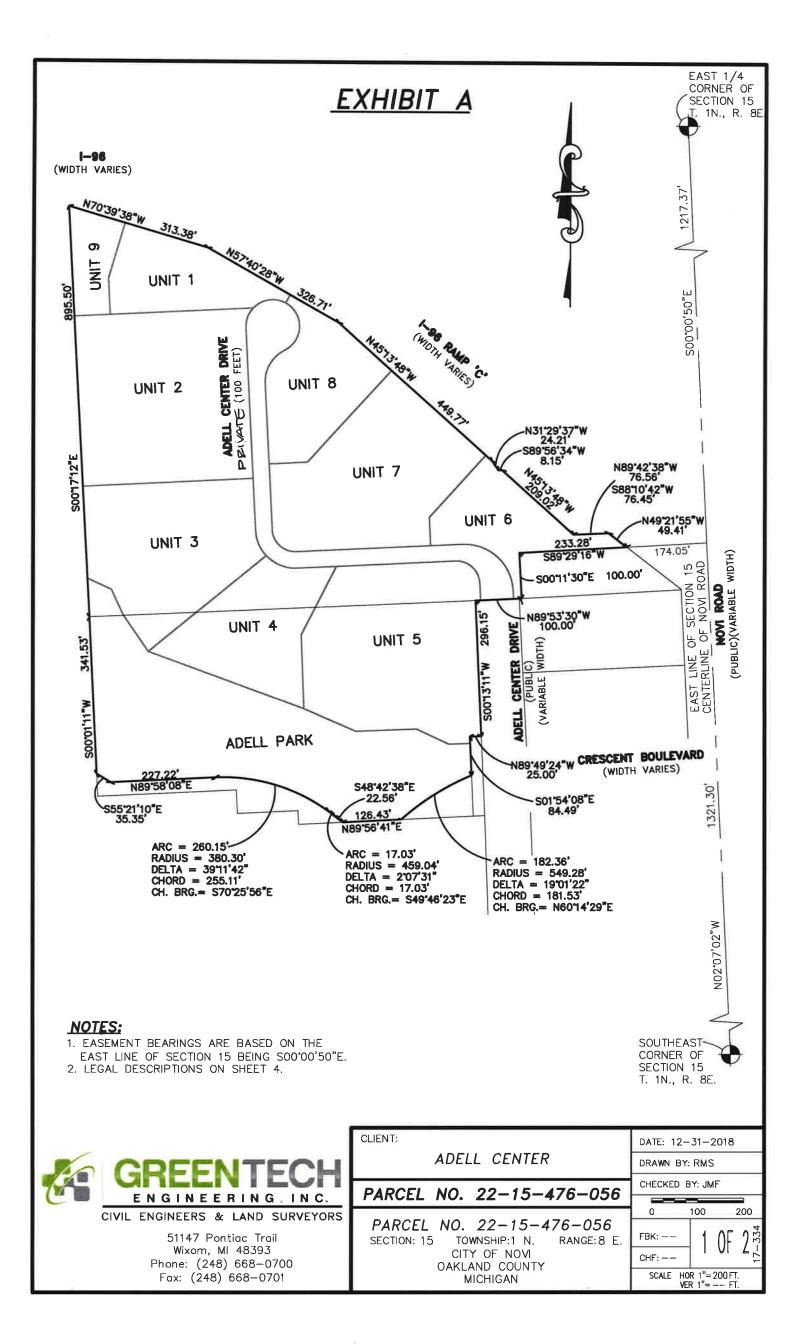
 \_\_\_\_\_\_ Notary Public

 Oakland County, Michigan

 My Commission Expires: \_\_\_\_\_\_

 Acting in \_\_\_\_\_\_ County

THIS INSTRUMENT DRAFTED BY: Elizabeth K. Saarela, Esquire ROSATI SCHULTZ & JOPPICH, P.C. 27555 Executive Drive, Suite 250 Farmington Hills, Michigan 48331 WHEN RECORDED RETURN TO: Cortney Hanson, Clerk 45175 Ten Mile Novi, Michigan 48375



# EXHIBIT A

## LEGAL DESCRIPTION - PARCEL NO. 22-15-476-056 (AS SURVEYED):

PART OF THE SOUTHEAST 1/4 OF SECTION 15, T. 1N., R. 8E., CITY OF NOVI,

OAKLAND COUNTY, MICHIGAN, DESCRIBED AS:

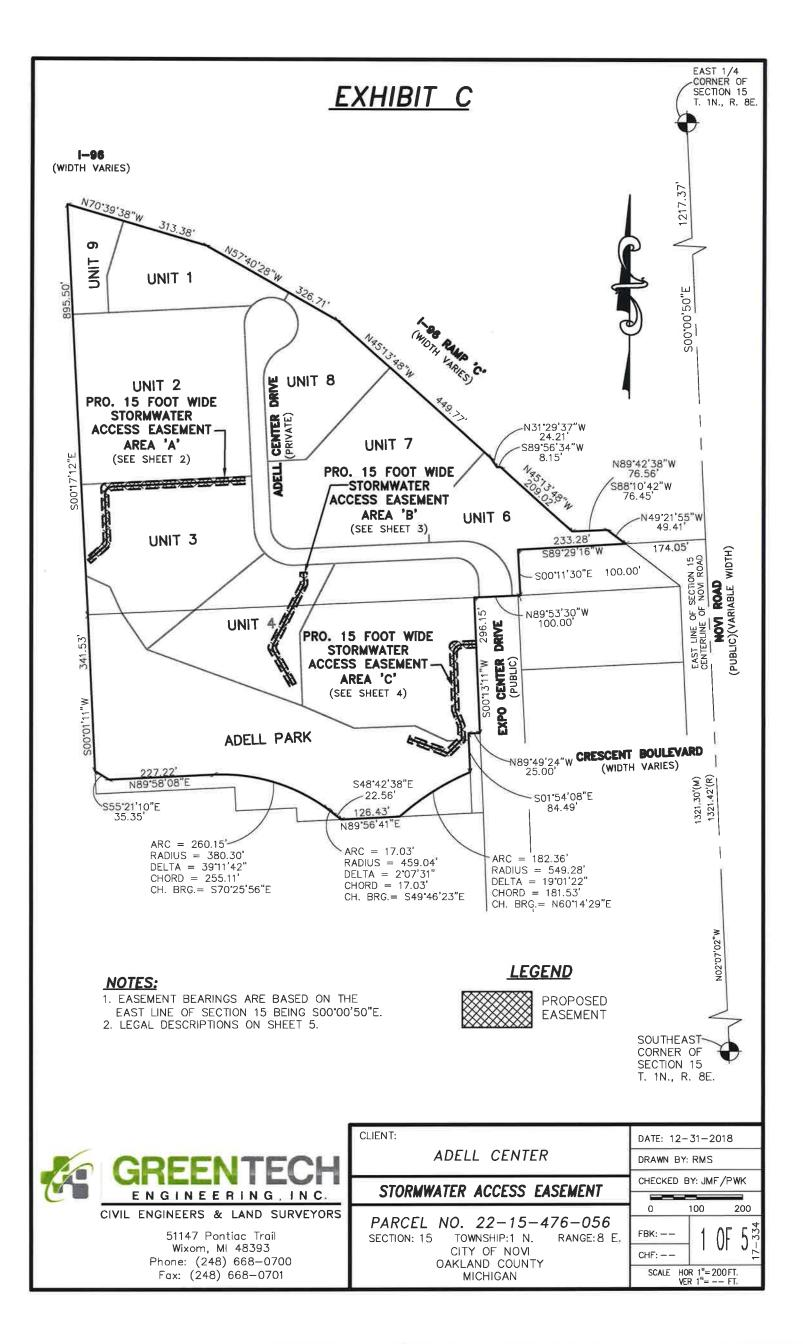
BEGINNING AT A POINT BEING DISTANT S00°00'50"E 1217.37 FEET ALONG THE EAST LINE OF SAID SECTION 15, AND S89°29'16"W 174.05 FEET FROM THE EAST 1/4 CORNER OF SAID SECTION 15; THENCE ALONG THE SOUTHERLY LINE OF INTERSTATE 96 THE FOLLOWING (8) COURSES;

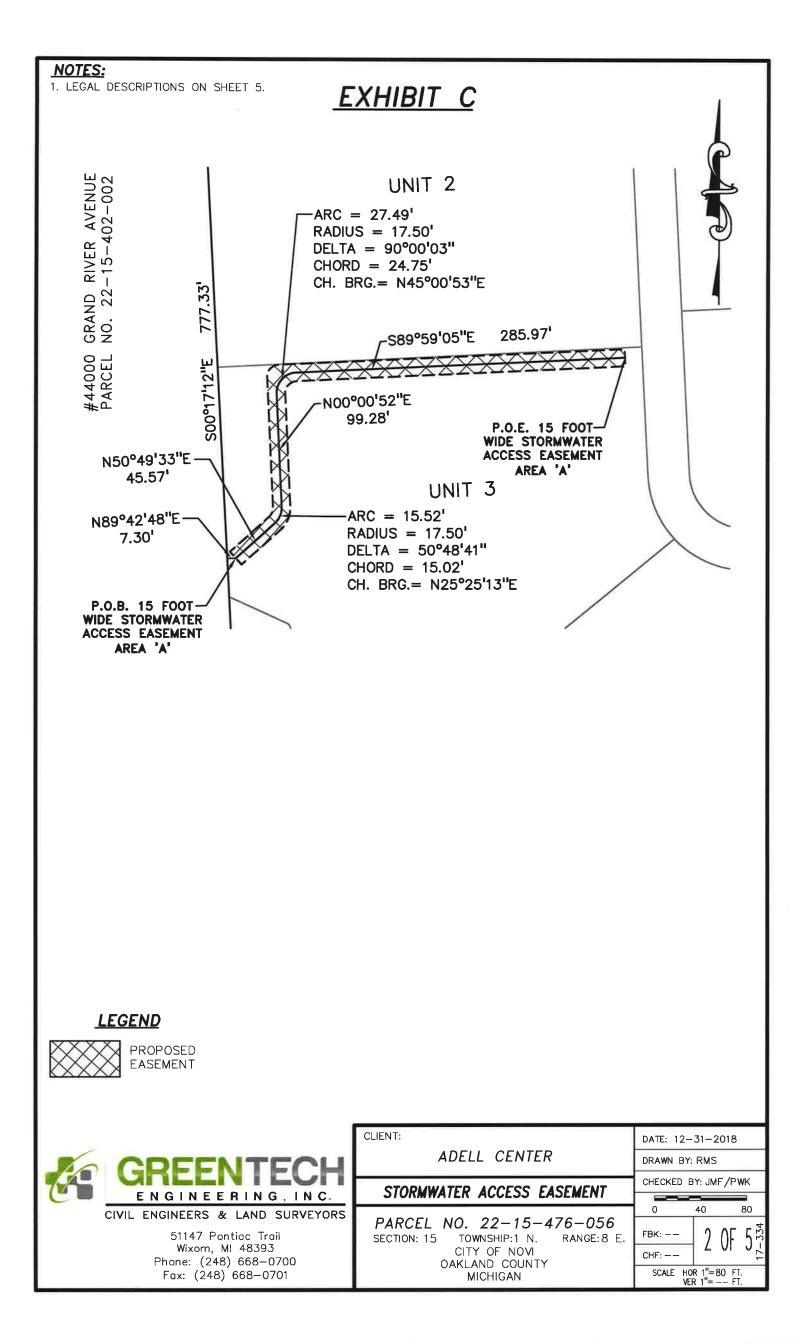
- (1) THENCE N49°21'55"W 49.41 FEET;
- (2) THENCE N89°42'38"W 76.56 FEET;
- (3) THENCE N45°13'48"W 209.02 FEET;
- (4) THENCE S89°56'34"W 8.15 FEET;
- (5) THENCE N31°29'37"W 24.21 FEET;
- (6) THENCE N45°13'48"W 449.77 FEET;
- (7) THENCE N57°40'28"W 326.71 FEET;
- (8) THENCE N70°39'38"W 313.38 FEET;

THENCE S00°17'12"E 895.50 FEET TO THE NORTHWEST CORNER OF LOT 11 OF "SUPERVISOR'S PLAT NO. 4", AS RECORDED IN LIBER 54A OF PLATS, PAGE 83, OAKLAND COUNTY RECORDS; THENCE ALONG THE WEST LINE OF SAID LOT 11, S00°01'11"W 341.53 FEET; THENCE S55°21'10"E 35.35 FEET; THENCE N89°58'08"E 227.22 FEET; THENCE 260.15 FEET ALONG A CURVE TO THE RIGHT, SAID CURVE HAVING A RADIUS OF 380.30 FEET, A DELTA ANGLE OF 39°11'42" AND A CHORD BEARING S70°25'56"E 255.11 FEET; THENCE 17.03 FEET ALONG A CURVE TO THE RIGHT, SAID CURVE HAVING A RADIUS OF 459.04 FEET, A DELTA ANGLE OF 02°07'31" AND A CHORD BEARING S70°25'56"E 22.56 FEET; THENCEN89°56'41"E 126.43 FEET; THENCE 182.36 FEET ALONG A CURVE TO THE RIGHT, SAID CURVE HAVING A RADIUS OF 459.04 FEET; THENCEN89°56'41"E 126.43 FEET; THENCE 182.36 FEET ALONG A CURVE TO THE RIGHT, SAID CURVE HAVING A RADIUS OF 549.28 FEET, A DELTA ANGLE OF 19°01'22" AND A CHORD BEARING N60°14'29"E 181.53 FEET; THENCE N00°09'48"E 84.49 FEET; THENCE S89°49'24"E 25.00 FEET; THENCE N00°13'11"E 296.15 FEET; THENCE S89°53'30"E 100.00 FEET; THENCE N00°11'30"W 100.00 FEET; THENCE N89°29'16"E 233.28 FEET TO THE POINT OF BEGINNING. CONTAINS 21.81 ACRES, AND SUBJECT TO ANY RIGHTS OF WAY, RESTRICTIONS, AND EASEMENTS OF RECORD.

	CLIENT:	DATE: 12-31-2018	
	ADELL CENTER	DRAWN BY: RMS	
ENGINEERING, INC.	PARCEL NO. 22-15-476-056	CHECKED BY: JMF	
CIVIL ENGINEERS & LAND SURVEYORS 51147 Pontiac Trail Wixom, MI 48393 Phone: (248) 668–0700 Fax: (248) 668–0701	PARCEL NO. 22-15-476-056 SECTION: 15 TOWNSHIP:1 N. RANGE:8 E. CITY OF NOVI OAKLAND COUNTY MICHIGAN	0 100 200 FBK: 2 0 F 2 <sup>4</sup> CHF: SCALE HOR 1"= 200 FT. VER 1"= FT.	

<u>EXHIBIT</u> SCHEDULE OF MAINTENANCE							
EXHIBIT B							
MAINTENANCE ACTIVITIES AND ANNUAL COST ESTIMATE STORM DRAINAGE MAINTENANCE EASMENT							
MAINT	ENANCE PLAN BUDGET						
TASKS		ANNUAL FREQUENCY (	COST PER OCCURENCE	ANNUAL COST			
ANNUAL INSPECTION FOR SEDIMENT ACCUMULATIO	N	2	\$300.00	\$600.00			
REMOVAL OF SEDIMENT ACCUMULATION IN PRE-TRE	ATMENT STRUCTURE	1	\$600.00	\$600.00			
INSPECT FOR FLOATABLES AND DEBRIS ANNUALLY AN	D AFTER MAJOR STORMS	AS NEEDED	\$25.00	\$200.00			
REMOVAL OF FLOATABLES ANDDEBRIS ANNUALLY AN	ND AFTER MAJOR STORMS	AS NEEDED	\$150.00	\$300.00			
INSPECT SYSTEM FOR EROSION ANNUALLY AND AFTE	R MAJOR STORMS	AS NEEDED	\$25.00	\$300.00			
TOTAL ANNUAL BUDGET				\$2,000.00			
				72/00000			
l i	CLIENT		DATE: 3-	13-2019			
	ADELL CE	NTER	DRAWN B				
GREENTECH	STORM DRAINAG		CHECKED				
ENGINEERING, INC.	STORM DRAINAGE						
CIVIL ENGINEERS & LAND SURVEYORS	PARCEL NO. 22-	15-476-056	6	X X			
51147 W. Pontiac Trail Wixom, MI 48393 Phone: (248) 668–0700	SECTION: 15 TOWNSHIP: CITY OF N OAKLAND CO	1 N. RANGE:8 OVI		-1 OF 1 <sup>422-1</sup>			
Fax: (248) 668–0701	MICHIGA	N	SCALE H	OR 1"=X FT. ER 1"= FT.			





# <u>EXHIBIT</u> C

## LEGAL DESCRIPTION - CENTERLINE OF 15 FOOT WIDE STORMWATER ACCESS EASEMENT 'A':

PART OF THE SOUTHEAST 1/4 OF SECTION 15, T. 1N., R. 8E., CITY OF NOVI, OAKLAND COUNTY, MICHIGAN, DESCRIBED AS:

**BEGINNING** AT A POINT BEING DISTANT S00°00'50"E 1217.37 FEET ALONG THE EAST LINE OF SAID SECTION 15, AND S89°29'16"W 174.05 FEET, AND THE FOLLOWING (8) COURSES ALONG THE SOUTHERLY LINE OF INTERSTATE 96, WIDTH VARIES, (1) N49°21'55"W 49.41 FEET, AND (2) N89°42'38"W 76.56 FEET, AND (3) N45°13'48"W 209.02 FEET, (4) S89°56'34"W 8.15 FEET, AND (5) N31°29'37"W 24.21 FEET, AND (6) N45°13'48"W 449.77 FEET, AND (7) N57°40'28"W 326.71 FEET, AND (8) N70°39'38"W 313.38 FEET, AND S00°17'12"E 777.33 FEET, AND N89°42'48"E 7.30 FEET TO FROM THE EAST 1/4 CORNER OF SAID SECTION 15; THENCE N50°49'33E 45.57 FEET; THENCE 15.52 FEET ALONG A CURVE TO THE LEFT, SAID CURVE HAVING A RADIUS OF 17.50 FEET, A DELTA ANGLE OF 50°48'41" AND A CHORD BEARING N25'25'13"E 15.02 FEET; THENCE N00°00'52"E 99.28 FEET; THENCE 27.49 FEET ALONG A CURVE TO THE RIGHT, SAID CURVE HAVING A RADIUS OF 17.50 FEET, A DELTA ANGLE OF 90'00'03" AND A CHORD BEARING N45'00'53"E 24.75 FEET; THENCE N89°59'05"E 285.97 FEET TO THE **POINT OF ENDING**. SUBJECT TO ANY RIGHTS OF WAY, RESTRICTIONS, AND EASEMENTS OF RECORD.

## LEGAL DESCRIPTION - CENTERLINE OF 15 FOOT WIDE STORMWATER ACCESS EASEMENT 'B':

PART OF THE SOUTHEAST 1/4 OF SECTION 15, T. 1N., R. 8E., CITY OF NOVI, OAKLAND COUNTY, MICHIGAN, DESCRIBED AS:

**BEGINNING** AT A POINT BEING DISTANT S00°00'50"E 1217.37 FEET ALONG THE EAST LINE OF SAID SECTION 15, AND S89°29'16"W 174.05 FEET, AND S89°29'16"W 233.28 FEET, AND S00°11'30"E 100.00 FEET, AND THENCE N89°53'30"W 100.00 FEET, AND THENCE N89°51'35"W 391.01 FEET FROM THE EAST 1/4 CORNER OF SAID SECTION 15, ALSO BEING **REFERENCE POINT 'A';** THENCE S29°31'37"W 92.71 FEET; THENCE 17.23 FEET ALONG A CURVE TO THE LEFT, SAID CURVE HAVING A RADIUS OF 17.50 FEET, A DELTA ANGLE OF 56°24'01" AND A CHORD BEARING S01°19'36"W 16.54 FEET; THENCE S26°52'24"E 84.11 FEET TO THE **POINT OF ENDING**;

ALSO, BEGINNING AT SAID REFERENCE POINT 'A'; THENCE N29°31'37"E 52.34 FEET; THENCE 1.31 FEET ALONG A CURVE TO THE LEFT, SAID CURVE HAVING A RADIUS OF 2.50 FEET, A DELTA ANGLE OF 29'59'12" AND A CHORD BEARING N14'32'00"E 1.29 FEET; TO THE POINT OF ENDING 'A'. SUBJECT TO ANY RIGHTS OF WAY, RESTRICTIONS, AND EASEMENTS OF RECORD.

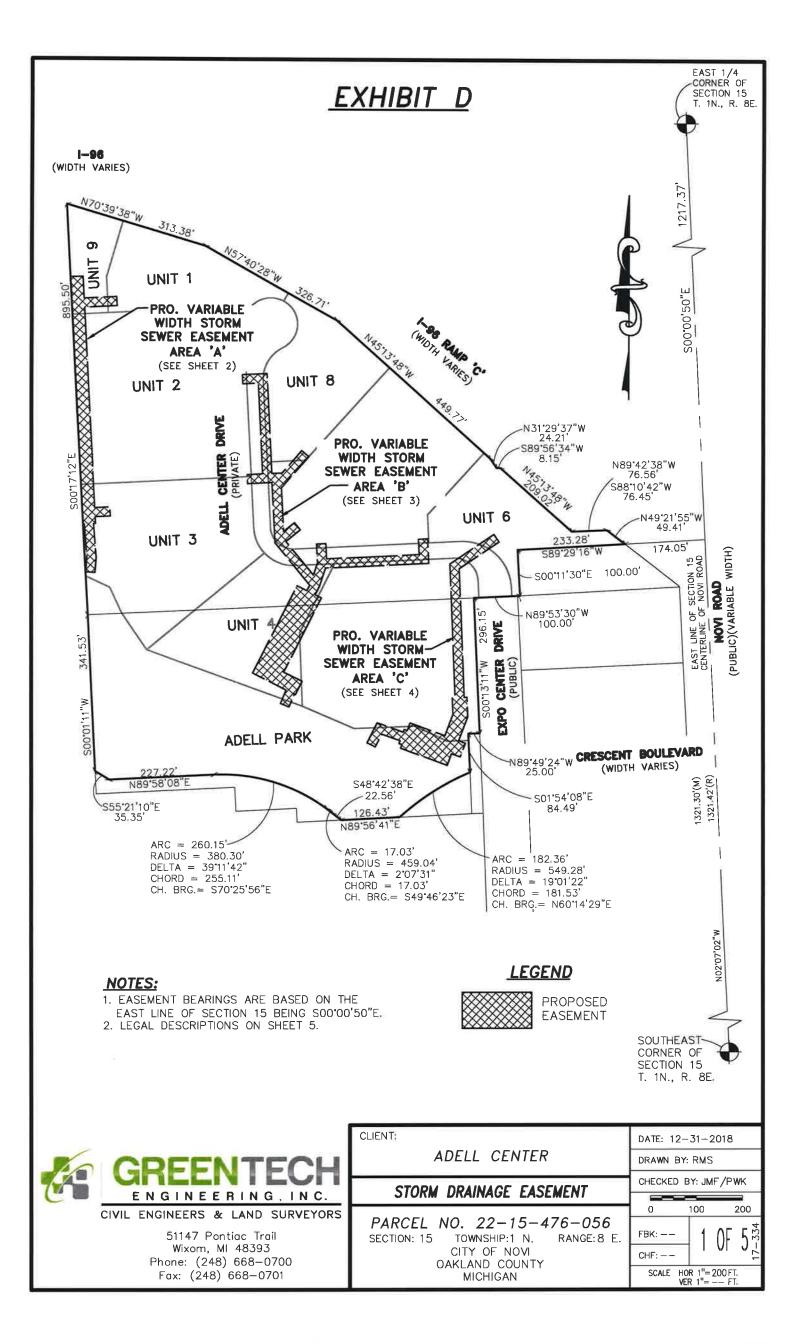
## THENCE NO0° 27'36"W, 23.96 FEET

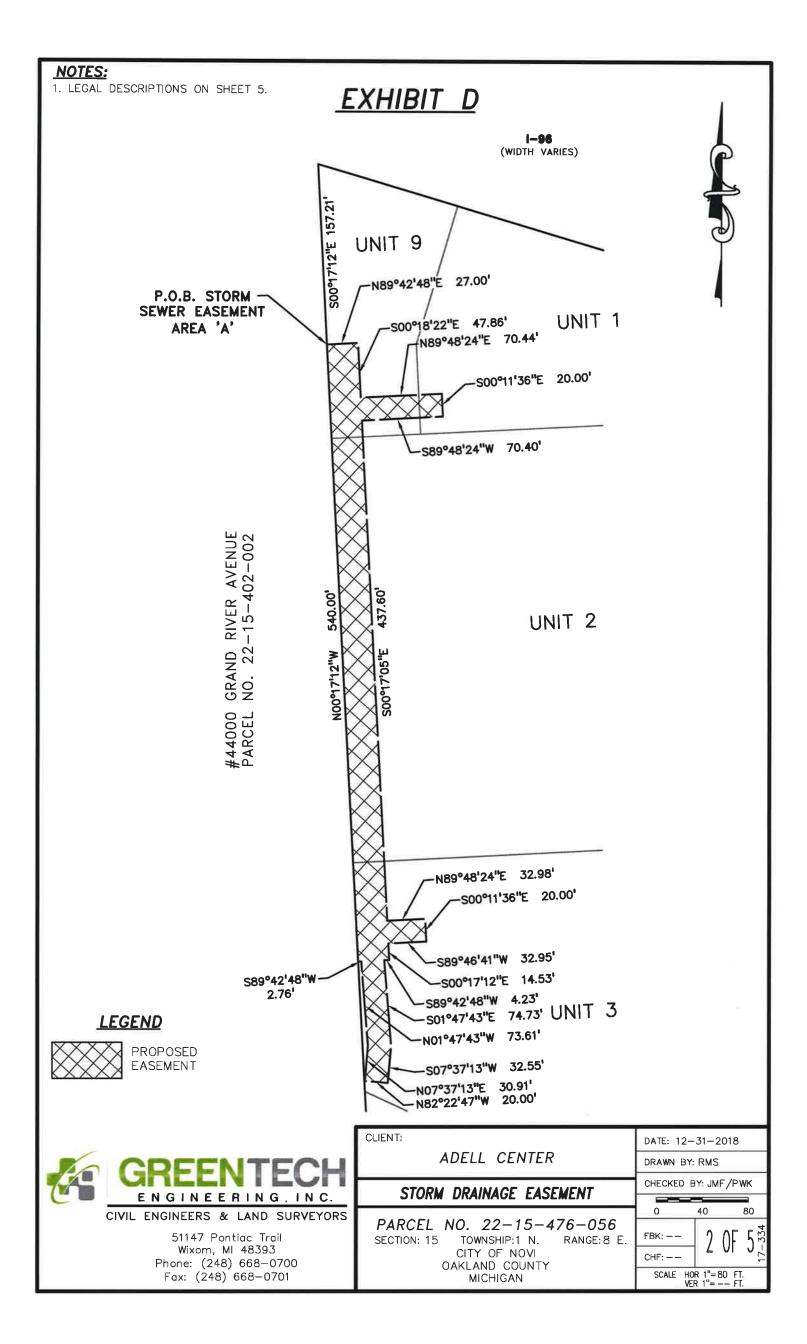
### LEGAL DESCRIPTION - CENTERLINE OF 15 FOOT WIDE STORMWATER ACCESS EASEMENT 'C':

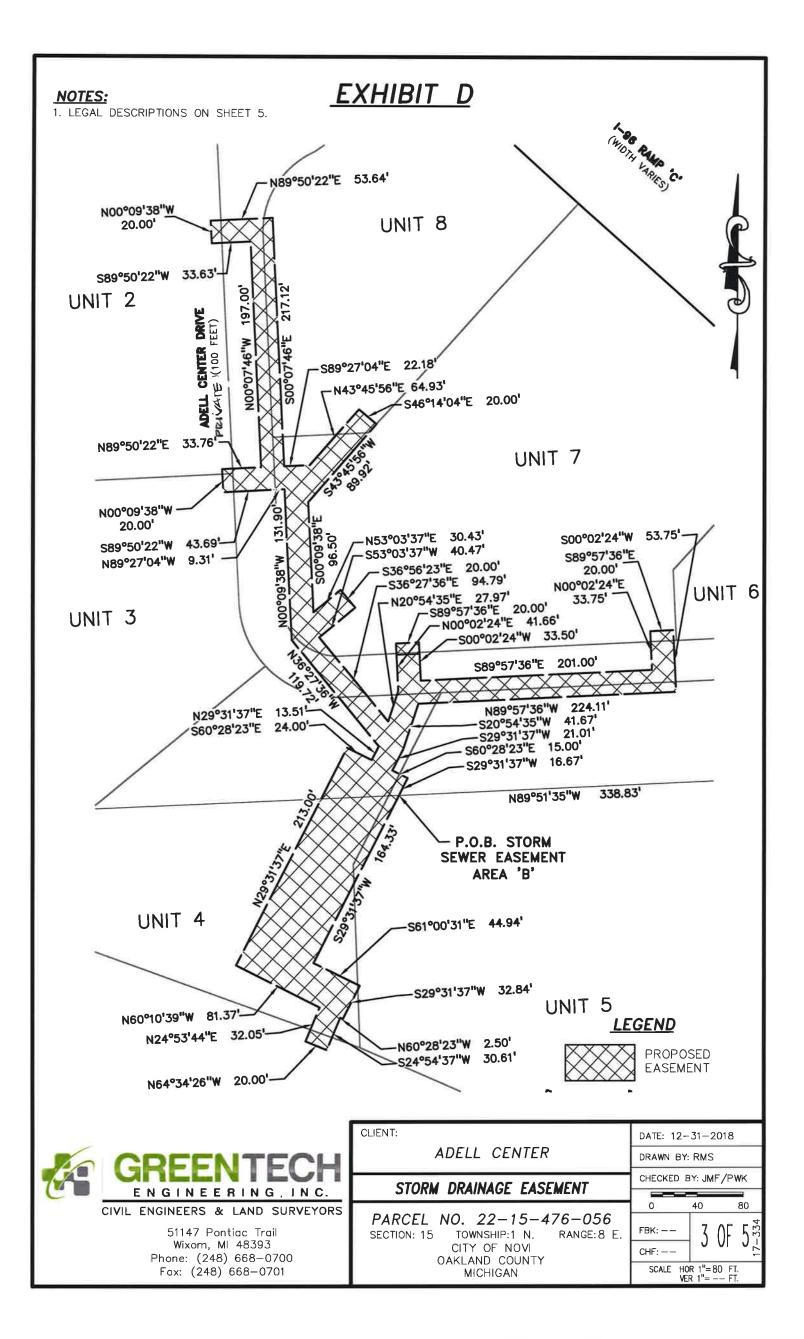
PART OF THE SOUTHEAST 1/4 OF SECTION 15, T. 1N., R. 8E., CITY OF NOVI, OAKLAND COUNTY, MICHIGAN, DESCRIBED AS:

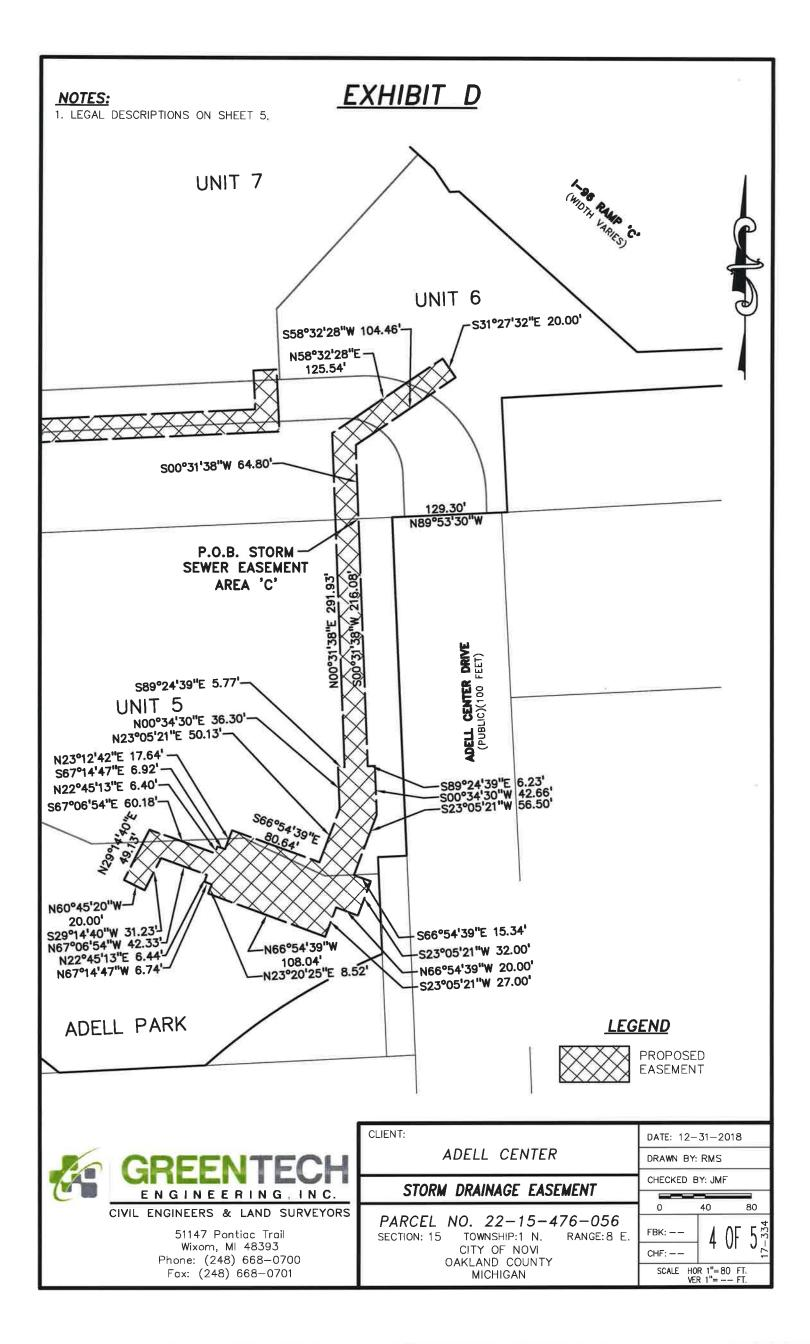
**BEGINNING** AT A POINT BEING DISTANT S00°00'50"E 1217.37 FEET ALONG THE EAST LINE OF SAID SECTION 15, AND S89°29'16"W 174.05 FEET; THENCE CONTINUING S89°29'16"W 233.28 FEET; THENCE S00°11'30"E 100.00 FEET; THENCE S89°53'30"W 100.00 FEET AND S00°13'11"W 101.66 FEET; THENCE N89°47'28"W 32.63 FEET; THENCE 27.38 FEET ALONG A CURVE TO THE LEFT, SAID CURVE HAVING A RADIUS OF 17.50 FEET, A DELTA ANGLE OF 89'38'02" AND A CHORD BEARING N45'23'31"W 24.67 FEET; THENCE S00°34'30"W 124.36 FEET; THENCE 5.55 FEET ALONG A CURVE TO THE LEFT, SAID CURVE HAVING A RADIUS OF 17.50 FEET, A DELTA ANGLE OF 18'10'12" AND A CHORD BEARING S08'30'36"E 5.53 FEET; THENCE S17°35'42"E 33.09 FEET; THENCE 0.79 FEET ALONG A CURVE TO THE RIGHT, SAID CURVE HAVING A RADIUS OF 18'10'12" AND A CHORD BEARING S08'30'36"E 0.79 FEET; THENCE S00°34'30"W 26.61 FEET; THENCE 2.08 FEET ALONG A CURVE TO THE RIGHT, SAID CURVE HAVING A RADIUS OF 2.50 FEET, A DELTA ANGLE OF THE RIGHT, SAID CURVE HAVING A CURVE TO THE RIGHT ANGLE OF 47'44'57" AND A CHORD BEARING S24'26'59"W 2.02 FEET; THENCE S48°19'27"W 39.72 FEET; THENCE 2.83 FEET ALONG A CURVE TO THE RIGHT, SAID CURVE HAVING A RADIUS OF 2.66 FEET; A DELTA ANGLE OF THE RIGHT, SAID CURVE HAVING A RADIUS OF 2.50 FEET, A DELTA ANGLE OF 64'45'54" AND A CHORD BEARING S08'12'W 39.72 FEET; THENCE 2.83 FEET ALONG A CURVE TO THE RIGHT, SAID CURVE HAVING A RADIUS OF 2.50 FEET, A DELTA ANGLE OF 64'45'54" AND A CHORD BEARING S08'42'24"W 2.68 FEET; THENCE N66°54'39"W 88.59 FEET TO THE **POINT OF ENDING**. SUBJECT TO ANY RIGHTS OF WAY, RESTRICTIONS, AND EASEMENTS OF RECORD.

	CLIENT:	DATE: 12-31-2018	
<b>GREENTECH</b>	ADELL CENTER	DRAWN BY: RMS	
	STORMWATER ACCESS EASEMENT	CHECKED BY: JMF/PWK	
CIVIL ENGINEERS & LAND SURVEYORS 51147 Pontiac Trail Wixom, MI 48393 Phone: (248) 668-0700 Fax: (248) 668-0701	PARCEL NO. 22-15-476-056 SECTION: 15 TOWNSHIP:1 N. RANGE:8 E. CITY OF NOVI OAKLAND COUNTY MICHIGAN	0 60 120 FBK: 5 0Г 5 $\stackrel{+}{\Gamma}$ CHF: FI SCALE HOR 1"=120 FT. VER 1"= FT.	









# EXHIBIT D

## LEGAL DESCRIPTION VARIABLE WIDTH STORM DRAINAGE EASEMENT AREA "A":

A VARIABLE WIDTH EASEMENT FOR DRAINAGE AND STORM SEWER BEING PART OF THE SOUTHEAST 1/4 OF SECTION 15, T. 1N., R. 8E., CITY OF NOVI, OAKLAND COUNTY, MICHIGAN, DESCRIBED AS:

**BEGINNING** AT A POINT BEING DISTANT S00°00'50"E 1217.37 FEET ALONG THE EAST LINE OF SAID SECTION 15, AND S89°29'16"W 174.05 FEET; AND THE FOLLOWING (8) COURSES ALONG THE SOUTHERLY LINE OF INTERSTATE 96, WIDTH VARIES, (1) N49°21'55"W 49.41 FEET, AND (2) N89°42'38"W 76.56 FEET, AND (3) N45°13'48"W 209.02 FEET, AND (4) S89°56'34"W 8.15 FEET, AND (5) N31°29'37"W 24.21 FEET, AND (6) N45°13'48"W 449.77 FEET, AND (7) N57°40'28"W 326.71 FEET, AND (8) N70°39'38"W 313.38 FEET, AND S00°17'12"E 157.21 FEET FROM THE EAST 1/4 CORNER OF SAID SECTION 15; THENCE N89°42'48"E 27.00 FEET; THENCE S00°18'22"E 47.86 FEET; THENCE N89°48'24"E 70.44 FEET; THENCE S00°11'36"E 20.00 FEET; THENCE S89°48'24"W 70.40 FEET; THENCE S00°17'05"E 437.60 FEET; THENCE N89°48'24"E 32.98 FEET; THENCE S00°11'36"E 20.00 FEET; THENCE S01°47'43"E 74.73 FEET; THENCE S07°37'13"W 32.55 FEET; THENCE N82°22'47"W 20.00 FEET; THENCE N07°37'13"E 30.91 FEET; THENCE N01°47'43"W 73.61 FEET; THENCE S89°42'48"W 2.76 FEET; THENCE N00°17'12"W 540.00 FEET TO THE **POINT OF BEGINNING**.

## LEGAL DESCRIPTION VARIABLE WIDTH STORM DRAINAGE EASEMENT AREA "B":

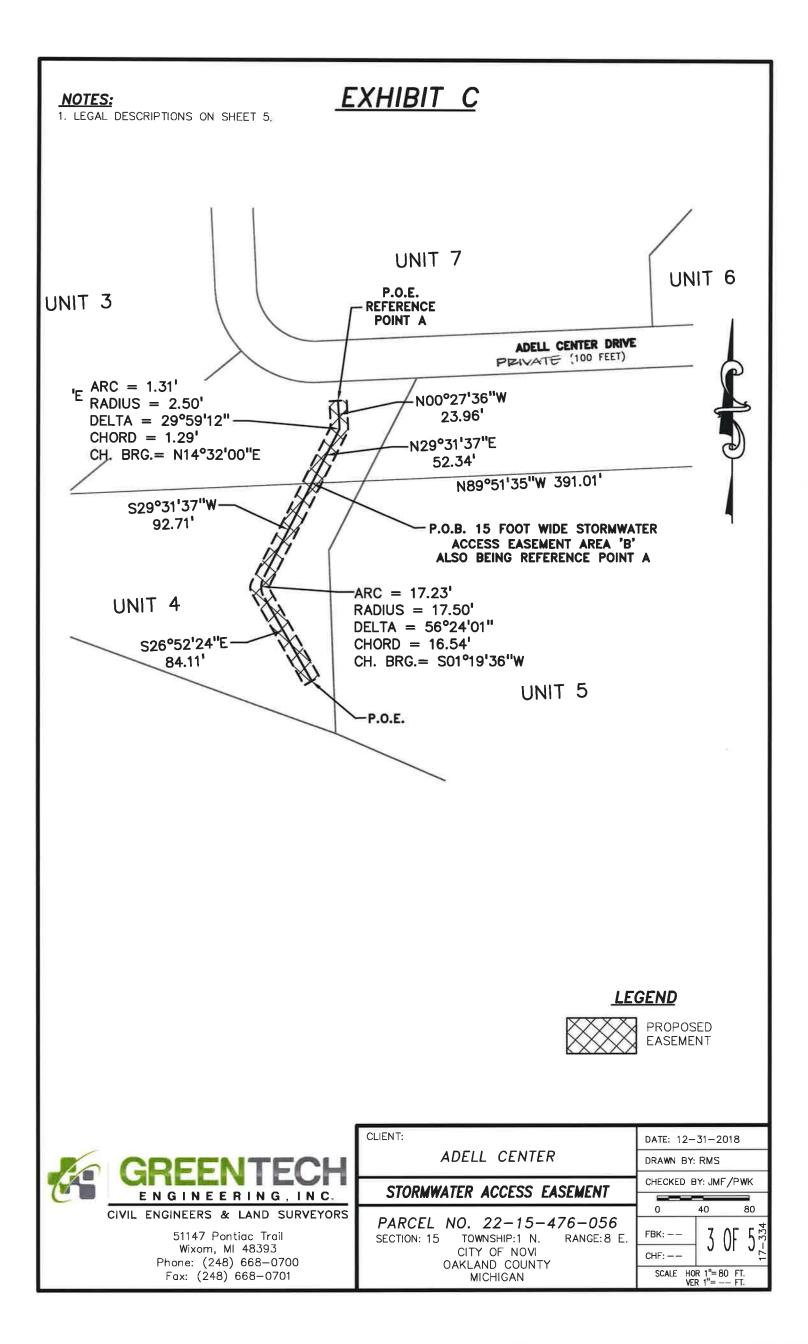
A VARIABLE WIDTH EASEMENT FOR DRAINAGE AND STORM SEWER BEING PART OF THE SOUTHEAST 1/4 OF SECTION 15, T. 1N., R. 8E., CITY OF NOVI, OAKLAND COUNTY, MICHIGAN, THE CENTERLINE BEING DESCRIBED AS: BEGINNING AT A POINT BEING DISTANT S00°00'50"E 1217.37 FEET ALONG THE EAST LINE OF SAID SECTION 15, AND S89°29'16"W 174.05 FEET, AND S89°29'16"W 233.28 FEET, AND S00°11'30"E 100.00 FEET, AND THENCE N89°53'30"W 100.00 FEET, AND THENCE N89°51'35"W 338.83 FEET FROM THE EAST 1/4 CORNER OF SAID SECTION 15; THENCE S29°31'37"W 164.33 FEET; THENCE S61°00'31"E 44.94 FEET; THENCE S29°31'37"W 32.84 FEET; THENCE N60°28'23"W 2.50 FEET; THENCE S24°54'37"W 30.61 FEET; THENCE N64°34'26"W 20.00 FEET; THENCE N24°53'44"W 32.05 FEET; THENCE N60°10'39"W 81.37 FEET; THENCE N29°31'37"E 213.00 FEET; THENCE S60°28'23"E 24.00 FEET; THENCE N29°31'37"E 13.51 FEET; THENCE N36°27'36"W 119.72 FEET; THENCE N00°09'38"W 131.90 FEET; THENCE N89°27'04"W 9.31 FEET; THENCE S89°50'22"W 43.69 FEET; THENCE N00°09'38"W 20.00 FEET; THENCE N89°50'22"E 33.76 FEET; THENCE N00°07'46"W 197.00 FEET; THENCE S89°50'22"W 33.63 FEET; THENCE N00°09'38"W 20.00 FEET; THENCE N89°50'22"E 53.64 FEET; THENCE S00°07'46"E 217.12 FEET; THENCE S89°27'04"E 22.18 FEET; THENCE N43°45'56"E 64.93 FEET; THENCE S46°14'04"E 20.00 FEET; THENCE S43°45'56"W 89.92 FEET; THENCE S00°09'38"E 96.50 FEET; THENCE N53°03'37"E 30.43 FEET; THENCE S36°56'23"E 20.00 FEET; THENCE S53°03'37"W 40.47 FEET; THENCE S36°27'36"E 94.79 FEET; THENCE N20°54'35"E 27.97 FEET; THENCE N00°02'24"E 41.66 FEET; THENCE S89°57'36"E 20.00 FEET; THENCE S00°02'24"W 33.50 FEET; THENCE S89°57'36"E 201.00 FEET; THENCE N00°02'24"E 33.75 FEET; THENCE S89°57'36"E 20.00 FEET; THENCE S00°02'24"W 53.75 FEET; THENCE N89°57'36"W 224.11 FEET; THENCE S20°54'35"W 41.67 FEET; THENCE S29°31'37"W 21.01 FEET; THENCE S60°28'23"E 15.00 FEET; THENCE S29°3137"W 16.67 FEET TO THE POINT OF BEGINNING.

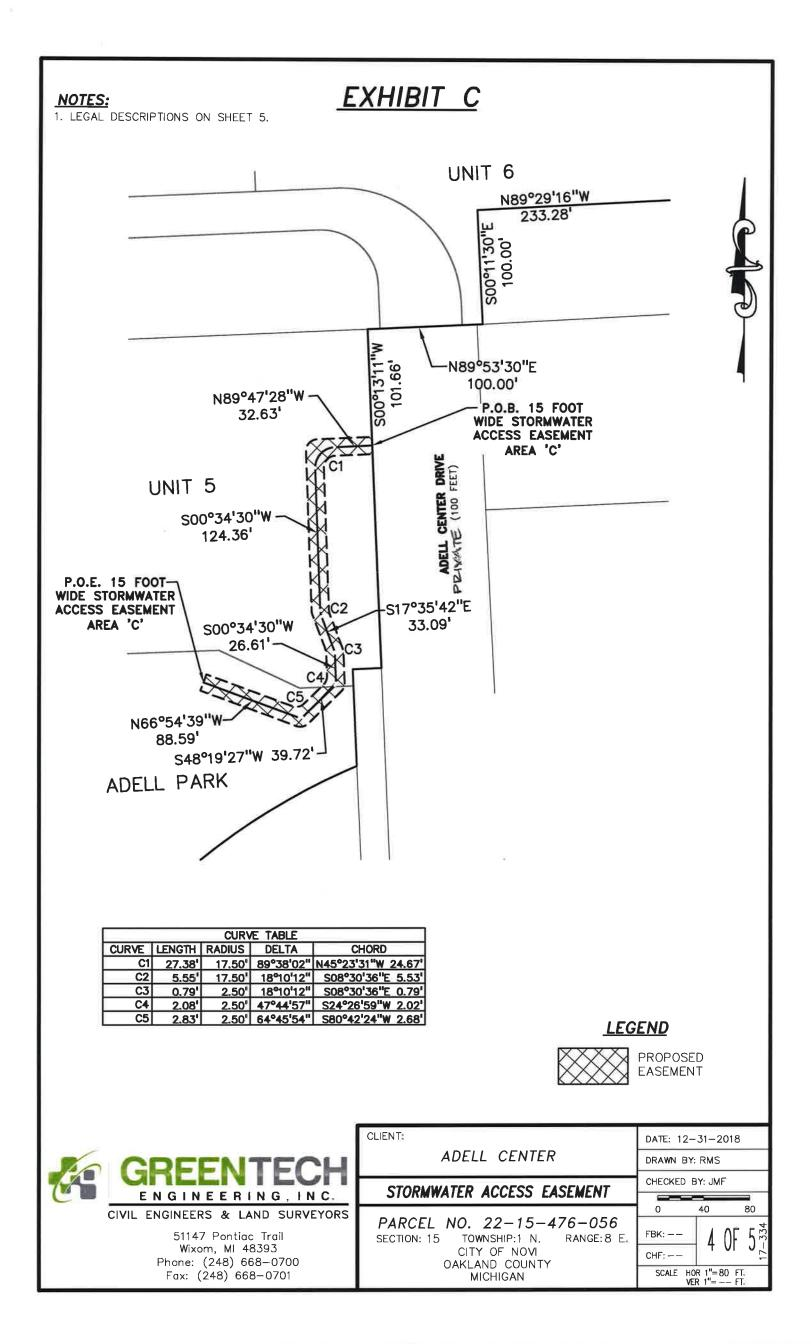
## LEGAL DESCRIPTION VARIABLE WIDTH STORM DRAINAGE EASEMENT AREA "C":

PART OF THE SOUTHEAST 1/4 OF SECTION 15, T. 1N., R. 8E., CITY OF NOVI, OAKLAND COUNTY, MICHIGAN, DESCRIBED AS:

**BEGINNING** AT A POINT BEING DISTANT, S00°00'50"E 1217.37 FEET ALONG THE EAST LINE OF SECTION 15, SAID EAST LINE ALSO BEING THE CENTERLINE OF NOVI ROAD, WIDTH VARIES, AND S89°29'16"W 407.33 FEET, AND S00°11'30"E 100.00 FEET, AND N89°53'30"W 129.29 FEET FROM THE EAST 1/4 CORNER OF SAID SECTION 15; THENCE S00°31'38"W 216.07 FEET; THENCE S89°24'39"E 6.23 FEET; THENCE S00°34'30"W 42.66 FEET; THENCE S23°05'21"W 56.50 FEET; THENCE S66°54'39"E 15.34 FEET; THENCE S23°05'21"W 32.00 FEET; THENCE N66°54'39"W 20.00 FEET; THENCE S23°05'21"W 27.00 FEET; THENCE N66°54'39"W 108.04 FEET; THENCE N23°20'25"E 8.52 FEET; THENCE N67°14'47"W 6.74 FEET; THENCE N22°45'13"E 6.44 FEET; THENCE N67°06'54"W 42.33 FEET; THENCE S29°14'40"W 31.23 FEET; THENCE N60°45'20"W 20.00 FEET; THENCE N29°14'40"E 49.13 FEET; THENCE S67°06'54"E 60.18 FEET; THENCE N22°45'13"E 6.40 FEET; THENCE N23°12'42"E 17.64 FEET; THENCE S66°54'39"E 80.64 FEET; THENCE N23°05'21"E 50.13 FEET; THENCE N00°34'30"E 36.30 FEET; THENCE S89°24'39"E 5.77 FEET; THENCE N00°31'38"E 291.93 FEET; THENCE N58°32'28"E 125.54 FEET; THENCE S31°27'32"E 20.00 FEET; THENCE S58°32'28"W 114.46 FEET; THENCE S00°31'38"W 64.80 FEET TO THE **POINT OF BEGINNING**.

		CLIENT:	DATE: 12-	-31–2018
<b>GREENTECH</b>	ADELL CENTER	DRAWN BY	RMS	
	STORM DRAINAGE EASEMENT	CHECKED BY: JMF/PWK		
CIV	IL ENGINEERS & LAND SURVEYORS	PARCEL NO. 22-15-476-056	0	60 120
	51147 Pontiac Trail Wixom, MI 48393	SECTION: 15 TOWNSHIP:1 N. RANGE:8 E.	FBK:	5 OF 5#
	Phone: (248) 668-0700	CITY OF NOVI OAKLAND COUNTY	CHF:	17
	Fax: (248) 668-0701	MICHIGAN		DR 1"=120 FT. TR 1"= FT.







August 18, 2020

Jeff Herczeg City of Novi 26300 Lee BeGole Drive Novi, Michigan 48375

Re: Adell Center - Acceptance Documents Review Novi # JSP18-0027 SDA Job No. NV18-223 INITIAL DOCUMENTS APPROVED FINAL DOCUMENTS APPROVED

Dear Mr. Herczeg:

We have reviewed the Acceptance Document Package received by our office on August 13, 2020 against the Final Site Plan (Stamping Set) approved on March 28, 2019. We offer the following comments:

#### **Initial Acceptance Documents:**

- 1. On-Site Water System Easement (unexecuted: exhibit dated 12/31/18) Legal Description Approved.
- 2. On-Site Sanitary Sewer Easement (unexecuted: exhibit dated 12/31/18) Legal Description Approved.
- **3.** Storm Sewer Easement (unexecuted: exhibit dated 12/31/18) Legal Description Approved.
- 4. Storm Drainage Facility / Maintenance Easement Agreement (executed 03/12/2019) Exhibits A, B, C, & D Approved.

#### Final Acceptance Documents

Upon completion of construction, the above easement descriptions will be reviewed against the as-built plans. Any revisions will be required as necessary. Additionally, the following items must be provided prior to the issuance of a Temporary Certificate of Occupancy. All documents must be completed using black ink as the County will reject them otherwise.

- 5. Bills of Sale: Sanitary Sewer System and Water Supply System SUPPLIED Approved as Noted: Exhibits are generally provided along with the legal language of the bills of sale.
- 6. Full Unconditional Waivers of Lien from contractors installing public utilities SUPPLIED APPROVED.
- 7. Sworn Statement signed by Developer SUPPLIED APPROVED



Unless otherwise stated above, the documents as submitted were found to be acceptable by our office pending review by the City Attorney. Legal review will not occur until a current title policy is submitted to the City. For those documents which require revisions, please forward those revised documents to the City for further review and approval.

The City Attorney's Office will retain the original documents in their files until such time as they are approved and ready (notarized and executed properly) for the Mayor's signature.

**It should be noted** that the Plan Review Center Report dated December 20, 2018 contains all documentation requirements necessary prior to construction and occupancy of the facility.

If you have any questions regarding this matter, please contact this office at your convenience.

Sincerely,

#### SPALDING DEDECKER

Suchelin

Mike Freckelton, EIT Engineer

Cc (via Email):

Victor Boron, City of Novi Taylor Reynolds, Spalding DeDecker Courtney Hanson, City of Novi Madeleine Kopko, City of Novi Sarah Marchioni, City of Novi Ted Meadows, Spalding DeDecker Kate Richardson, City of Novi Beth Saarela, Rosati, Schultz, Joppich, Amtsbuechler Angie Sosnowski, City of Novi