

CITY of NOVI CITY COUNCIL

Agenda Item N August 14, 2017

SUBJECT:

Acceptance of a streambank maintenance easement for a property along Ingersol Creek as part of the streambank restoration project (Parcel 50-22-15-153-032).

SUBMITTING DEPARTMENT: Department of Public Services, Engineering Division

CITY MANAGER APPROVAL:

BACKGROUND INFORMATION:

The Bishop Creek and Ingersol Creek streambank project involves the restoration and stabilization of multiple locations along Bishop Creek south of Ten Mile and along Ingersol Creek between Bishop Creek and Meadowbrook Road where streambank erosion has occurred. The 2013 Stormwater Master Plan identified these areas as needing repair. This project will include the acquisition of an estimated fourteen easements needed to complete the work behind the houses along the creek. Enclosed is one proposed easement for streambank maintenance. The easement consists of a twenty-foot-wide easement that overlaps the existing private easement.

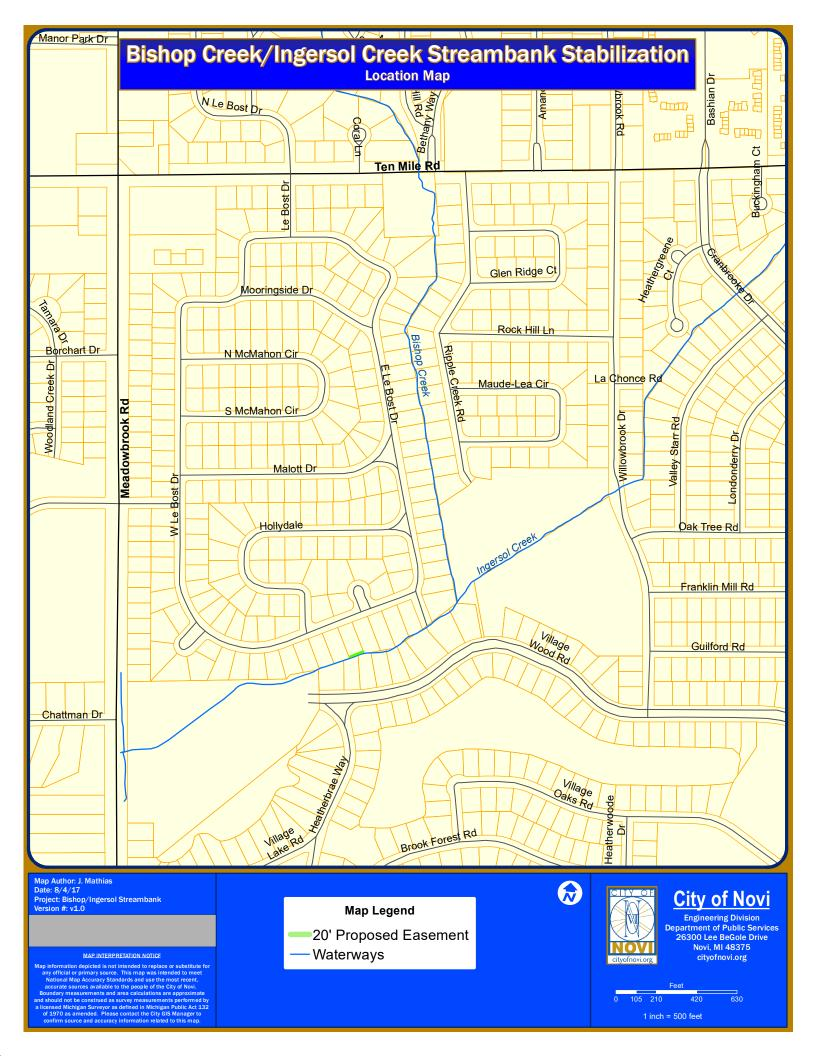
Spalding DeDecker, the City's engineering consultant, is assisting with the design and construction engineering services and the easement acquisitions for this project.

This project is expected to be completed in the late fall 2017.

The proposed easement has been favorably reviewed by the City Attorney (Beth Saarela's July 27, 2017) and is recommended for approval.

RECOMMENDED ACTION:

Acceptance of a streambank maintenance easement for a property along Ingersol Creek as part of the streambank restoration project (Parcel 50-22-15-153-032).





JOHNSON ROSATI SCHULTZ JOPPICH PC

27555 Executive Drive Suite 250 ~ Farmington Hills, Michigan 48331 Phone: 248.489.4100 | Fax: 248.489.1726

Elizabeth Kudla Saarela esaarela@jrsjlaw.com

www.jrsjlaw.com

July 27, 2017

George D. Melistas, Engineering Senior Manager CITY OF NOVI City of Novi 45175 Ten Mile Road Novi, MI 48375-3024

> Re: Bishop Creek and Ingersol Creek Streambank Restoration Easement for Streambank Maintenance

Dear Mr. Melistas:

We have received and reviewed, and enclosed please find the following original Easement for Streambank Maintenance for the Bishop Creek and Ingersol Creek Streambank Restoration Project as acquired through Spalding DeDecker on the City's behalf with the assistance of First ROW:

Calderone – Parcel 22-25-153-032

The above permanent easement was donated by the property owner with respect to the City's project. The Easement appears to be properly executed and consistent with the last deed of recorded for the subject property.

The enclosed easement should be placed on an upcoming City Council Agenda for acceptance. Once accepted, it should be recorded by the City Clerk's Office with the Oakland County Register of Deeds in the usual manner.

Please feel free to contact me with any questions or concerns in regard to this matter.

Very truly yours,

JØHNSON, ROSATI, SCHULTZ & JOPPICH, P.C.

Elizabeth/Kudla Saarela

George Melistas, Engineering Senior Manager July 27, 2017 Page 2

EKS

Enclosures

C:

Cortney Hanson, Clerk (w/Original Enclosures)
Aaron Staup, Construction Engineer (w/Enclosures)
Joey Mathias, Graduate Engineer (w/Enclosures)
Taylor Reynolds, Spalding DeDecker (w/Enclosures)
Margaret Stekettee, First ROW (w/Enclosures)
Thomas R. Schultz, Esquire (w/Enclosures)

EASEMENT FOR STREAMBANK MAINTENANCE

THIS EASEMENT made this ______ day of _______, 2017, by Susan Calderone, whose address is 23175 W. Le Bost Dr., Novi, MI. 48375, (hereinafter referred to as "Grantor"), being title holder and developer of the property described in the attached and incorporated, Exhibit A, (hereinafter referred to as the "Property").

Grantor, in consideration of One (\$1.00) Dollar, receipt and sufficiency of which is hereby acknowledged, does reserve and grant, on behalf of itself, it heirs, successors, assigns and transferees, a private, non-exclusive, perpetual easement for purposes reconstruction and on-going preservation and maintenance of the streambank over, upon, across, in, and through, the Property, which easement is described and depicted, as stated in the attached and incorporated Exhibit A (hereinafter referred to as the "Easement Area") to the City of Novi, a Michigan municipal corporation, whose address is 45175 Ten Mile, Novi, Michigan 48375, (hereinafter referred to as "Grantee").

As a result of the reconstruction of the streambank for the purpose of stabilizing it and preventing further erosion, the City installed streambank stabilization measures including but not limited to Vegetative Mechanically Stabilized Earth, Vegetative Rip-Rap, Live Staking/Joint Planting, Live Crib Walls, and Log Vanes (the "Stabilization Improvements"), which the City will maintain and repair, from time-to-time, as needed.

This easement is for the benefit of the Property and all heirs, successors, assigns and transferees of the Property and the City of Novi (hereinafter referred to as "Grantees").

The Grantor shall maintain the Easement Area, so at all times, it continues to function as intended. The Grantor, shall be prohibited from altering or placing anything in the Easement Area which shall obstruct or impede, damage or interfere with the Stabilization Improvements. Grantor agrees not to build or to convey to others permission to build any structures or improvements on, over, across, in, through, or under the above-described Easement Area, or to develop or allow the development of the Easement Area in any manner which removes, damages, impedes or obstructs the Stabilization Improvements without prior written approval from the City, or, alternatively, as part of an approved site plan, the Grantor may construct and/or install surface improvements to the property, which improvements do not interfere with use, operation, and maintenance, of the Easement Area.

The City, and it agents and employees shall be permitted to enter upon the Easement Area and sufficient land adjacent to said Easement Area for the purpose of exercising the rights and privileges granted herein.

* a Sigle woman

This Easement does not grant or convey to Grantee, or any member of the general public, any right of ownership, possession or use of the Easement Area.

All portions of the Property damaged or disturbed by Grantee's exercise of easement rights, shall be reasonably restored by Grantee to the condition that existed prior to the damage or disturbance.

This instrument shall run with the land first described above and shall be binding upon and inure to the benefit of the Grantor, Grantee, and their respective heirs, representatives, successors and assigns.

This Easement is exempt from transfer taxes under MCLA 207.505(a) and MCLA 207.526(a).

IN WITNESS WHEREOF, the under	signed Grantor has affixed their signature this	day of
July , 2017.	GRANTOR: Susan Calderone *	
	Sman Cassame	-
STATE OF MICHIGAN)		

Margaret Ann Steketee

Notary Public, Kent County, MI

My commission expires 1.9.2020

Acting in Oak land County, MI.

THIS INSTRUMENT DRAFTED BY: ELIZABETH K. SAARELA JOHNSON, ROSATI, SCHULTZ & JOPPICH 27555 EXECUTIVE DRIVE, SUITE 250 FARMINGTON HILLS, MI 48331

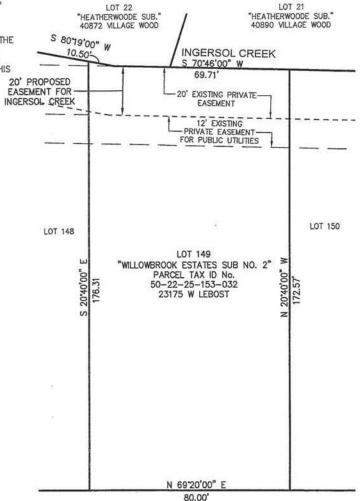
COUNTY OF OAKLAND)

WHEN RECORDED, RETURN COPY TO: CORTNEY HANSON, CLERK, CITY OF NOVI 45175 TEN MILE RD, NOVI, MI 48375 MARGARET ANN STEKETEE
NOTARY PUBLIC, STATE OF MI
COUNTY OF KENT
MY COMMISSION EXPIRES Jan 9, 2020
ACTING IN COUNTY OF OR Kland

EASEMENT FOR INGERSOL CREEK

NOTE:
SDA HAS NOT PERFORMED A
BOUNDARY SURVEY OF THIS
PARCEL AND THE PARCEL
DESCRIPTION DOES NOT
NECESSARILY REFLECT
FIELD—MEASURED VALUES. THE
EASEMENT DESCRIPTION IS
WRITTEN BASED UPON THE
RECORD DESCRIPTION OF THIS
OVERALL PARCEL.

Exhibit A



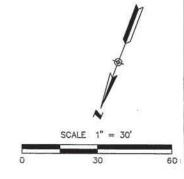
W. LE BOST DRIVE 60' WIDE

PROPERTY DESCRIPTION

LOT 149 OF "WILLOWBROOK ESTATES SUBDIVISION No. 2" OF PART OF NORTHWEST 1/4 OF SECTION 25, TOWN 1 NORTH, RANGE 8 EAST, NOVI TOWNSHIP (NOW CITY OF NOVI), OAKLAND COUNTY, MICHIGAN. AS RECORDED IN LIBER 35, PAGE 961.

EASEMENT FOR INGERSOL CREEK

A 20 FOOT WIDE EASEMENT FOR INGERSOL CREEK BEING DESCRIBED AS THE SOUTHERLY 20 FEET OF LOT 149 OF "WILLOWBROOK ESTATES SUBDIVISION No. 2" OF PART OF NORTHWEST 1/4 OF SECTION 25, TOWN 1 NORTH, RANGE 8 EAST, NOVI TOWNSHIP (NOW CITY OF NOVI), OAKLAND COUNTY, MICHIGAN. AS RECORDED IN LIBER 35, PAGE 961.



REVISED 03-16-17

DATE: 09-14-15



SPALDING DEDECKER Engineers | Surveyors

905 South Blvd. East Phone Rochester Hills, MI 48307 Fax: www.sda-eng.com

Phone: (248) 844-5400 Fax: (248) 844-5404

-	CITY OF NOVI O	AKLAND COUNTY, MI
	SECTION 25 TOWN 01 NORTH RANGE 08 EAST	
0	JOB No. NV15002	SHEET: 1 OF 1
	MANAGER: D. RICHMOND	SCALE: 1" = 30'
	CHECKED: D. RICHMOND	DATE: 09-14-15

DRAWN: T. LINDOW

Plotted: Jul 5, 2017, 2:1 PM by user: 516 — Saved: 6/2/2017 by user: 917 J. VIVV, Design \ VIVI 5002 — Streambank Restoration \ \ DMC\ WVI 5002EAS INGERSOL. dx