# **MEMORANDUM**



**TO**: CITY OF NOVI PLANNING COMMISSION

**FROM:** SRI RAVALI KOMARAGIRI, PLANNER

THROUGH: BARBARA MCBETH, AICP, CITY PLANNER

SUBJECT: JSP 15-40 NOVI PLAZA FACADE SITE PLAN EXTENSION

**DATE:** FEBRUARY 07, 2019

The subject property is located in Section 26, South of Ten Mile Road and west of Meadowbrook Road, in the B-1, Local Business District. The subject property is approximately 1.6 acres and the applicant is proposing to remodel the existing façade for Novi plaza shopping center along with modifications to the existing parking lot.

Planning Commission approved the Preliminary Site Plan with a Section 9 waiver on February 8, 2018 based on the following motion:

In the matter of Novi Plaza Facade JSP 15-40, motion to approve the revised Preliminary Site Plan and a Section 9 Waiver, based on and subject to the following:

- a. To allow the underage of brick on all facades and overage of painted CMU on east and west facades (50% allowed, 65% provided), because the proposed alteration will significantly improve the overall appearance of the building and is consistent with the intent and purpose of the Façade Ordinance, which is hereby granted, and
- b. The findings of compliance with Ordinance standards in the staff review letter and the conditions and the items listed in that letter being addressed.

This motion is made because the plan is otherwise in compliance with Article 3, Article 4 Article 5 and Article 6 of the Zoning Ordinance and all other applicable provisions of the Ordinance.

The applicant is requesting a one-year extension of Preliminary Site Plan approval, as they want to complete the feasibility analysis for the development. The Zoning Ordinance allows for three, one-year extensions of Preliminary and Final Site Plan approvals.

At this time, the Planning staff is not aware of any changes to the ordinances, or surrounding land uses, which would affect the approval of the requested extension for one year. Approval of the extension of Preliminary Site Plan is **recommended**.

Please refer to the attached letter dated January 31, 2019 from John C Moran, CFO of Novi Meadowbrook Corners LLC, requesting the one-year extension of the Preliminary Site Plan approval. Also attached are relevant minutes from the Planning Commission meetings.

MAPS Location Zoning Future Land Use **Natural Features** 







# **City of Novi**

Dept. of Community Development City Hall / Civic Center 45175 W Ten Mile Rd Novi, MI 48375 cityofnovi.org

Map Author: Sri Komaragiri Date: 06/19/15 Project: JSP15-40 Novi Plaza Facade Version #: 1

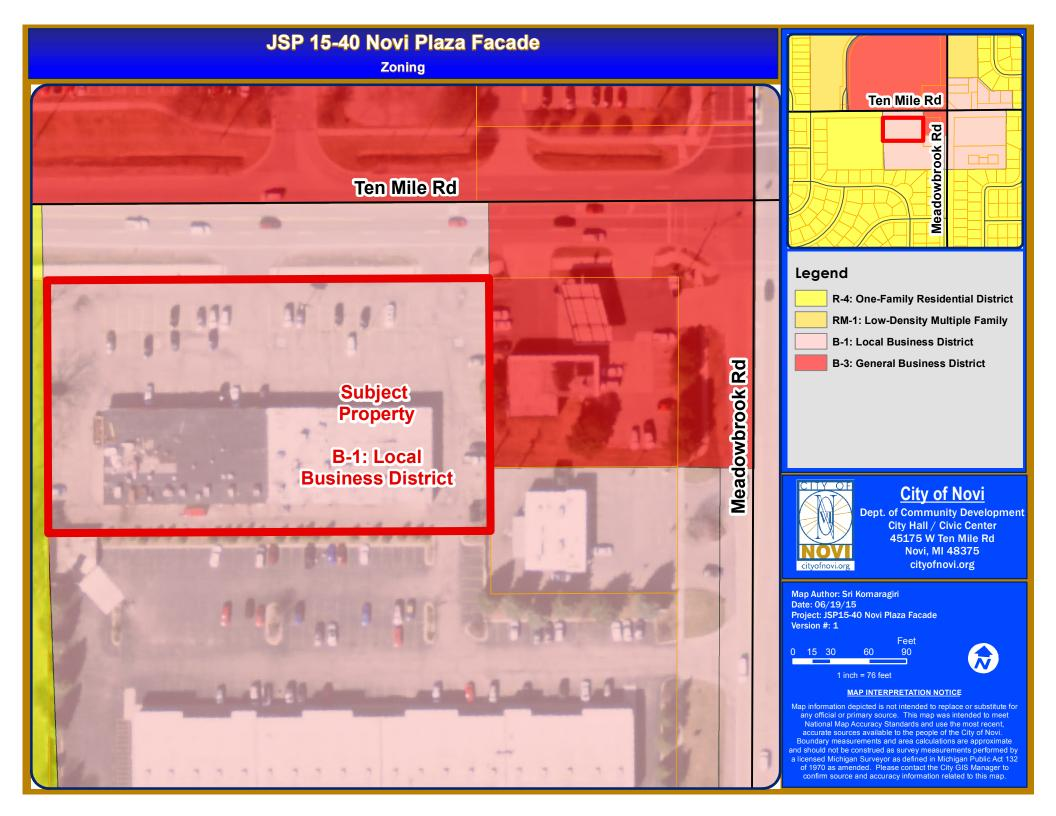
15 30 60 9






### MAP INTERPRETATION NOTICE

Map information depicted is not intended to replace or substitute for any official or primary source. This map was intended to meet National Map Accuracy Standards and use the most recent, accurate sources available to the people of the City of Novi. Boundary measurements and area calculations are approximate and should not be construed as survey measurements performed by a licensed Michigan Surveyor as defined in Michigan Public Act 132 of 1970 as amended. Please contact the City GIS Manager to confirm source and accuracy information related to this map.









# Legend



Wetlands



Woodlands



# **City of Novi**

Dept. of Community Development City Hall / Civic Center 45175 W Ten Mile Rd Novi, MI 48375 cityofnovi.org

Map Author: Sri Komaragiri Date: 06/19/15 Project: JSP15-40 Novi Plaza Facade Version #: 1


1 inch = 76 feet

15 30 60



# MAP INTERPRETATION NOTICE

Map information depicted is not intended to replace or substitute for any official or primary source. This map was intended to meet National Map Accuracy Standards and use the most recent, accurate sources available to the people of the City of Novi. Boundary measurements and area calculations are approximate and should not be construed as survey measurements performed by a licensed Michigan Surveyor as defined in Michigan Public Act 132 of 1970 as amended. Please contact the City GIS Manager to confirm source and accuracy information related to this map.



# NOVI MEADOWBROOK CORNERS LLC

7499 Middlebelt Road West Bloomfield, MI 48322 (248) 426-8200

January 31, 2019

Ms. Sri Komaragiri City of Novi Planning Department 45175 Ten Mile Road Novi, Michigan 48375

RE:

Novi Plaza Facade Remodeling

Novi # JSP 15-40

Dear Sri,

Please accept this letter as our request to extend the time limit of our Site Plan Review process, which is due to expire February 2019. We need the extension to complete the feasibility analysis for the development.


Please advise on next steps and any additional information necessary to complete the extension. If you could call me at your first opportunity to go over requirements and timing it would be greatly appreciated.

I appreciate your consideration.

Best regards,

John C. Moran

**CFO** 



# REGULAR MEETING - PLANNING COMMISSION

CITY OF NOVI

February 8, 2017

Proceedings taken in the matter of the PLANNING COMMISSION, at City of Novi, 45175 West Ten Mile Road, Novi, Michigan, on Wednesday, February 8, 2017

BOARD MEMBERS

Mark Pehrson, Chairperson

David Greco

Robert Giacopetti

John Avdoulos

Ted Zuchlewski

ALSO PRESENT: Barbara McBeth, City Planner
Beth Saarela, City Attorney, Kirsten Mellem, Planner

Certified Shorthand Reporter: Jennifer L. Wall

	Page 2
1	Novi, Michigan.
2	Wednesday, February 8, 2017
3	7:00 p.m.
4	** **
5	CHAIRPERSON PEHRSON: I'd like to
6	call to order the regular meeting of the
7	Planning Commission for February 8, 2017.
8	Kirsten, can you call the
9	roll.
10	MS. MELLEM: Member Anthony?
11	CHAIRPERSON PEHRSON: Absent,
12	excused.
13	MS. MELLEM: Member Avdoulos?
14	MR. AVDOULOS: Here.
15	MS. MELLEM: Member Giacopetti?
16	MR. GIACOPETTI: Here.
17	MS. MELLEM: Member Greco?
18	MR. GRECO: Here.
19	MS. MELLEM: Member Lynch?
20	CHAIRPERSON PEHRSON: Absent,
21	excused.
22	MS. MELLEM: Chair Pehrson?
23	CHAIRPERSON PEHRSON: Here.

	Page 3
1	MS. MELLEM: Member Zuchlewski?
2	MR. ZUCHLEWSKI: Here.
3	CHAIRPERSON PEHRSON: With that,
4	if we could rise for the Pledge of
5	Allegiance.
6	Ms. McBeth, would you lead.
7	(Pledge recited.)
8	CHAIRPERSON PEHRSON: Thank you
9	very much. Look for a motion to approve the
10	agenda or modify.
11	MR. GRECO: Motion to approve.
12	MR. ZUCHLEWSKI: Second.
13	CHAIRPERSON PEHRSON: We have a
14	motion and a second. Any comments? All
15	those in favor.
16	THE BOARD: Aye.
17	CHAIRPERSON PEHRSON: We have an
18	agenda.
19	Come to our first audience
20	participation. There is one public hearing
21	tonight.
22	If you wish to address the
23	Planning Commission on any other topic at


	Page 4
1	this point in time, please step forward.
2	Seeing no one, we will close
3	the first audience participation.
4	And correspondence?
5	MR. GRECO: I do not see any
6	correspondence.
7	CHAIRPERSON PEHRSON: Thank you,
8	sir. Any committee reports? I don't believe
9	so.
10	City Planner report,
11	Ms. McBeth.
12	MS. MCBETH: Thank you. I don't
13	have anything to report this evening.
14	CHAIRPERSON PEHRSON: You are
15	awesome.
16	Brings us to our first item,
17	which is the consent agenda for Novi Plaza
18	Facade, JSP15-40, it's an approval at the
19	request of Scott Manchanik (ph) and
20	Associates for the revised preliminary site
21	plan and section nine facade waiver.
22	The subject property is
23	located in Section 26 south of Ten Mile Road,

Page 5 1 and west of Meadowbrook Road in the B1 local 2 business district. The subject property is 3 4 approximately 1.6 acres, and the applicant is 5 proposing to remodel the existing facade in 6 the Novi plaza shopping center along with 7 modifications to an existing parking lot. 8 We have a motion? 9 MR. GIACOPETTI: Motion to 10 approve the consent agenda. 11 CHAIRPERSON PEHRSON: We have a 12 motion by Giacopetti and a --13 MR. GRECO: Second. 14 CHAIRPERSON PEHRSON: Second by 15 Greco. 16 Any other comments? 17 MR. ZUCHLEWSKI: Yes. 18 CHAIRPERSON PEHRSON: Please. 19 MR. ZUCHLEWSKI: I would like to 2.0 make a motion to postpone approval. 21 CHAIRPERSON PEHRSON: We have a 22 motion already on the table to approve. 23 MR. ZUCHLEWSKI: I understand

	Page 6
1	that, but I am waiting for maybe somebody in
2	the audience that was their rep to talk, then
3	I was going to interject that at that time.
4	CHAIRPERSON PEHRSON: We have a
5	motion right now. We have to vote on it.
6	MR. GIACOPETTI: It's part of the
7	consent agenda.
8	MR. ZUCHLEWSKI: I understand,
9	but the drawings and elevations, nothing
10	matches and the site is it's deplorable.
11	I think we need to bring this up before we
12	approve it.
13	CHAIRPERSON PEHRSON: Kirsten,
14	can you call the roll, please.
15	MS. MELLEM: Member Avdoulos?
16	MR. AVDOULOS: Yes.
17	MS. MELLEM: Chair Pehrson?
18	CHAIRPERSON PEHRSON: Yes.
19	MS. MELLEM: Member Zuchlewski?
20	MR. ZUCHLEWSKI: No.
21	MS. MELLEM: Member Greco?
22	MR. GRECO: Yes.
23	MS. MELLEM: Member Giacopetti?

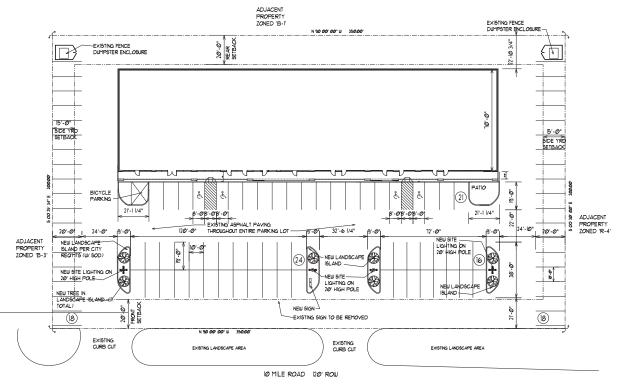
Page 7 1 MR. GIACOPETTI: Yes. 2 MS. MELLEM: Motion passes four 3 to one. 4 CHAIRPERSON PEHRSON: Next item 5 is a public hearing for Commerce Park, 6 JSP17-02, a zoning map amendment 18.706. 7 It's a public hearing at the 8 request of Premier Realty for Planning 9 Commission's recommendation to City Council 10 for rezoning of property in Section 16 11 located in the southwest corner of Twelve 12 Mile Road and Taft Road, residential acreage to OST office, service technology. The 13 14 subject parcel is approximately 30.64 acres. 15 Thank you, Mr. MS. MCBETH: 16 Sri is absent this evening, so I get 17 to do her report. 18 The subject property is 30.64 19 acres, vacant land located on the south side 2.0 of Twelve Mile and on the west side of Taft 21 Road in Section 16 of the city. 22 The subject property consists 23 of two parcels of land. The request is to

```
Page 25
                           THE BOARD: Aye.
 1
 2
                    (The meeting was adjourned at 7:17 p.m.)
 3
 4
     STATE OF MICHIGAN
 5
                         )
                                   ss.
 6
     COUNTY OF OAKLAND
 7
               I, Jennifer L. Wall, Notary Public within and for the
 8
     County of Oakland, State of Michigan, do hereby certify that the
 9
     meeting was taken before me in the above entitled matter at the
     aforementioned time and place; that the meeting was
10
11
     stenographically recorded and afterward transcribed by computer
12
     under my personal supervision, and that the said meeting is a
13
     full, true and correct transcript.
14
               I further certify that I am not connected by blood or
15
     marriage with any of the parties or their attorneys, and that I
16
     am not an employee of either of them, nor financially interested
     in the action.
17
18
               IN WITNESS THEREOF, I have hereunto set my hand at the
19
     City of Walled Lake, County of Oakland, State of Michigan.
20
21
     2-28-17
22
                         Jennifer L. Wall CSR-4183
       Date
23
                         Oakland County, Michigan
```



# NOVI PLAZA FACADE REMODELING

# **NOVI. MICHIGAN**





### PROPERTY DESCRIPTION

### PARCEL I

A PARCEL OF LAND BEING PART OF OUTLOT A OF ORCHARD HILLS, A SUBDIVISION OF PART OF THE NORTHEAST 1/4 OF SECTION 26, TOWN I NORTH RANGE & EAST, CITY OF NOVI,
OAKLAND COUNTY, MICHIGAN, AS RECORDED IN LIBER & OF PLATS, PLACE 40 OF OAKLAND
COUNTY RECORDS, MORE PARTICULARY TO ESCRIBED AS: BEGINNING AT A POINT ON THE
SOUTH LINE OF MEDIT THE NILE ROAD AND ON THE NORTH LINE OF SAID OUTLOT A, SAID
POINT BEING DUE WEST 180/00 FEET FROM THE NORTH LINE OF SAID OUTLOT A. THENCE SOUTH # DEGREES 30 MINUTES IN THE NORTHEAST CONNER OF SAID WILLOT AT THENCE SOUTH # DEGREES 30 MINUTES 50 SECONDS EAST 2000 FEET TO A POINT. THENCE DUE WEST 179.33 FEET. THENCE NORTH LINE OF SAID WINUTES 20 SECONDS EAST 20000 FEET TO THE POINT ON THE NORTH LINE OF SAID WINUTES AT THENCE ALONG SAID NORTH LINE, DUE EAST 173.33 FEET TO THE POINT OF BEGINNING.

A PARCEL OF LAND BEING PART OF OUTLOT A OF ORCHARD HILLS A SUBDIVISION OF PART A PARCEL OF LAND BEING FART OF OUT OF THE NORTH RANGE BELLS, A BUBDIVISION OF PART OF THE NORTHEAST HA OF SECTION 26, TOUN I NORTH, RANGE BEAT, CITY OF NO O'AKLAND COUNTY RECORDS, MORE PARTICULARY DESCRIBED AS: BEGINNING AT A POINT ON THE SOUTH LINE OF LIEST TEN MILE ROAD AND ON THE NORTH LINE OF SAID OUTLOT A, SAID POINT BEING DUE LIEST 3233 FEET FROM THE NORTH-LAST CORNER OF OUTLOT A: THENCE FOIN BEING DUE WEST 3/3-33 FEET FROM THE NORTHEAST CORNER OF OUTLOT A: HENCE SOUTH & DEGREES 04 HINTES 2/0 SECONDS WEST 2/00 FEET TO A FOINT. THENCE DUE WEST 1445 FEET. THENCE NORTH & DEGREES 3/0 HINTES WEST 2/00 FEET TO A FOINT ON THE NORTH LINE OF SAID OUTLOT A: THENCE ALONG \$ALON NORTH LINE DUE EAST INCESTEET.



ARCHITECTS

SCOTT MONCHNIK & ASSOCIATES, INC. 1700 STUTZ DRIVE SUITE 104-B TROY, MICHIGAN 48084

TEL: 248-654-1010 FAX: 248-654-3002 SCOTT@SMAARCH.COM

### LAND - BUILDING - PARKING DATA

+/-69,818 SQ. FT. GROSS = +/-1,6 ACRES

BUILDING AREA

TOTAL BUILDING AREA . 18163 SEG

PARKING REQUIED

VEHICLE PARKING REQUIRED RETAIL (I SPACE / 250 I8,I63 SFG / 250 SFG = (1 SPACE / 25Ø SFG)

= 13 SPACES

■ 91 SPACES

BICYCLE PARKING REQUIRED

RETAIL (5% OF REQ'D VEHICLE PARKING)
13 SPACE X Ø5 = 4 = 4 SPACES

PROVIDED PARKING

VEHICLE - PARKING PROVIDED

BICYCLE - PARKING PROVIDED

### SITE PLAN -GENERAL NOTES:

TONED: BULL OCAL BUSINESS

BUILDING SETBACKS:

2. BUILDING HEIGHT: 25 FEET (I STORY) ALLOWED

SIGNAGE: SIGNAGE FOR EACH TENANT WILL BE ISSUED FOR APPROVAL

SITE LIGHTING: SITE LIGHTS TO BE POLE MOUNTED. PHOTOMETRIC CALCULATIONS TO BE PROVIDED AT A LATER DATE.

HITH NEILL ANDSCAPE ISLANDS INSTALLED REMAINING ASPHALT PAVING AREA: 48,639 SF

EXISTING WATER SUPPLY / WATER SYSTEM TO REMAIN AS IS

1. EXISTING SANITARY WASTE SYSTEM TO REMAIN AS IS.

8 EXISTING STORMULATER COLLECTION / DISPOSAL SYSTEM TO REMAIN AS IS

# LIST OF DRAWINGS

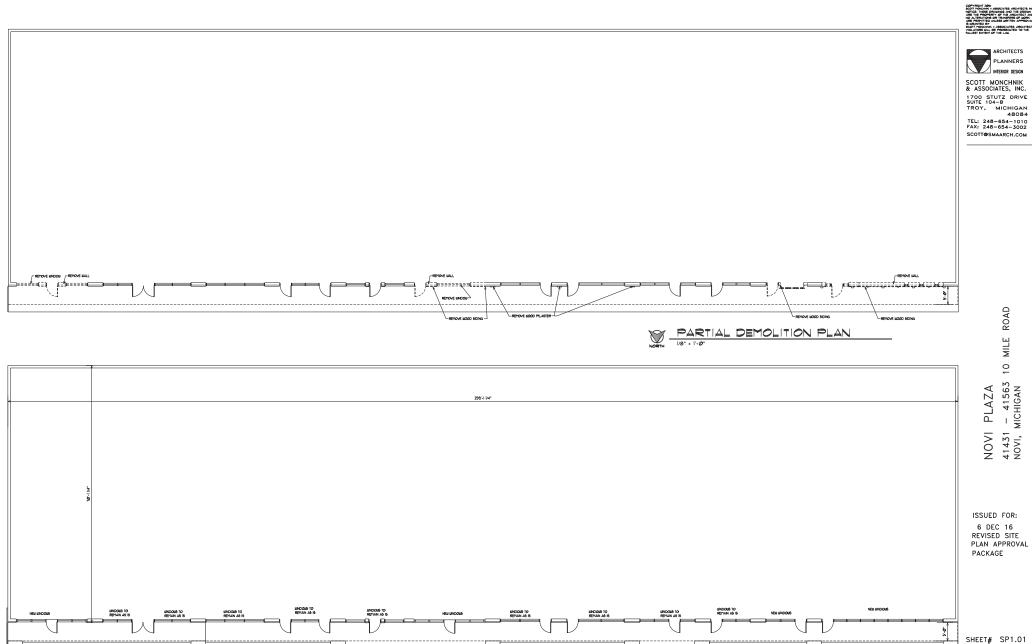
SPIOO COVER SHEET, SITE PLAN FLOOR PLAN & DEMO PLAN FRONT ELEVATION SIDE ELEVATIONS

MILE 10

PLAZA

ISSUED FOR: 6 DEC 16 REVISED SITE PLAN APPROVAL PACKAGE

SHEET# SP1.00 6 DEC 16 JOB# 13037



DATE: 6 DEC 16 13037

JOB#

PARTIAL FLOOR PLAN

1/8" : 1'-0"



# OVERALL FRONT ELEVATION NO SCALE

### 5,314 SF TOTAL AREA OF FRONT FACADE

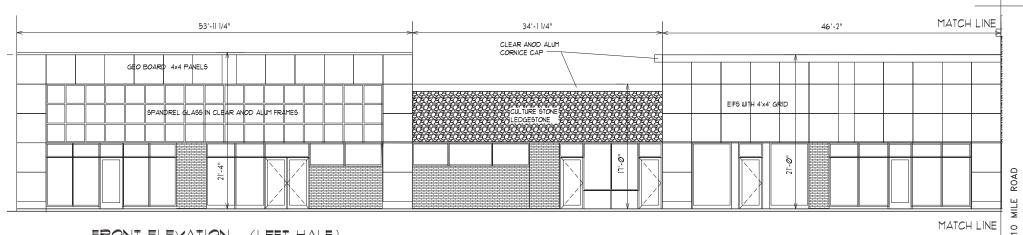
FRONT ELEVATION MATERIAL LEGEND						
MATERIAL	SQUARE FEET OF MATERIAL	% OF MATERIAL PROPOSED	% OF MATERIAL ALLOWED			
BRICK AT STOREFRONT	144 SF	иъ	100 %			
GLASS AT STOREFRONT	122 <b>0</b> SF	23 %	25 %			
(CERAMIC TILE)	653 SF	13 %	25 %			
SPANDRAL GLASS	633 SF	2%	50%			
CULTURE STONE	1,009 SF	19.%	50 %			
EJF.S.	913 SF	19.%	25 %			





SCOTT MONCHNIK & ASSOCIATES, INC. 1700 STUTZ DRIVE SUITE 104-B TROY, MICHIGAN 48084 TEL: 248-654-1010 FAX: 248-654-3002

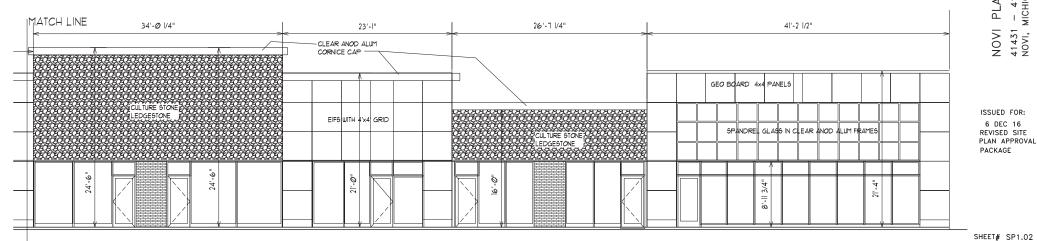
SCOTT@SMAARCH.COM



# FRONT ELEVATION (LEFT HALF)

1/4" = 1'-0"

MATCH LINE



DATE: 6 DEC 16 JOB# 13037

FRONT ELEVATION (RIGHT HALF)

1/4" = 1'-0"



# OVERALL FRONT ELEVATION NO SCALE

### 5,314 SF TOTAL AREA OF FRONT FACADE

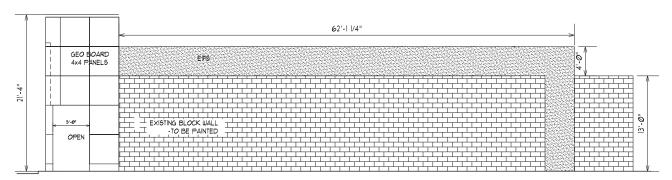
FRONT ELEVATION MATERIAL LEGEND						
MATERIAL	SQUARE FEET OF MATERIAL	% OF MATERIAL PROPOSED	% OF MATERIAL ALLOWED			
BRICK AT STOREFRONT	144 SF	14.%	100%			
GLASS AT STOREFRONT	122@ SF	23 %	25 %			
(CERAMIC TILE)	653 SF	15%	25 %			
SPANDRAL GLASS	633 SF	12 %	50%			
CULTURE STONE	L009 SF	19 %	50%			
EJF.S.	913 SF	19 %	25 %			

### 1,323 SF TOTAL AREA OF LEFT FACADE

LEFT E	LEVATION	MATERIAL	LEGEND
MATERIAL	SQUARE FEET OF MATERIAL	% OF MATERIAL PROPOSED	% OF MATERIAL ALLOWED
CMU	858 SF	65%	100%
GEO PANEL (CERAMIC TILE)	165 SF	3 %	25 %
EJF.5.	300 SF	27 %	25 %

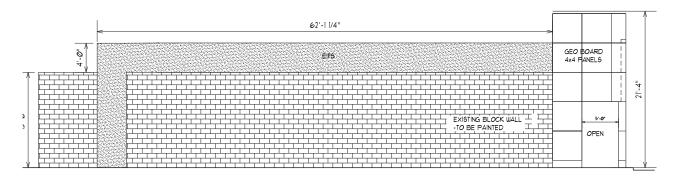
### 1,323 SF TOTAL AREA OF RIGHT FACADE

RIGHT ELEVATION MATERIAL LEGEND						
MATERIAL	SQUARE FEET OF MATERIAL	% OF MATERIAL PROPOSED	% OF MATERIAL ALLOWED			
CMU	858 SF	65 %	100 %			
GEO PANEL (CERAMIC TILE)	16-5 SF	13 %	25 %			
EJF.S.	300 SF	77 %	75 %			



# RIGHT SIDE ELEVATION

1/4" = 1'-0"



LEFT SIDE ELEVATION

1/4" = 1'-0"

MARCHITECTS

SCOTT MONCHNIK & ASSOCIATES, INC. & ASSOCIATES, INC. 1700 STUTZ DRIVE SUITE 104-B TROY, MICHIGAN 48084 TEL: 248-654-1010 FAX: 248-654-3002

SCOTT@SMAARCH.COM

ROAD 10 MILE NOVI PLAZA 41431 – 41563 1 NOVI, MICHIGAN

ISSUED FOR: 6 DEC 16 REVISED SITE PLAN APPROVAL PACKAGE

SHEET# SP1.03 DATE: 6 DEC 16

JOB# 13037






1700 STUTZ DRIVE SUITE 104-8 TROY, MICHIGAN 48084 TEL: 248-654-1010 FAX: 248-654-3002 SCOTT®SMAARCH.COM NOVI PLAZA NOVI MI , MICHIGAN 13037 10 JAN 17







1700 STUTZ DRIVE SUITE 104-8 TROY, MICHIGAN 48084 TEL: 248-654-1010 FAX: 248-654-3002 SCOTT@SMAARCH.COM NOVI PLAZA NOVI MI , MICHIGAN 13037 10 JAN 16



# NOVI PLAZA FAÇADE FINISH MATERIALS









# PLAN REVIEW CENTER REPORT

January 09. 2017

# <u>Planning Review: Preliminary Site Plan</u>

Novi Plaza Facade JSP 15-40

# Petitioner

Scott Monchnik & Associates

# **Review Type**

Revised Preliminary Site Plan

# **Property Characteristics**

Site Location:
 Section 26; South of Ten Mile Road and west of Meadowbrook

Road

Site School District: Novi Schools

• Site Zoning: B-1: Local Business District

Adjoining Zoning: West: R-4 One Family Residential District;

East: B-1: Local Business District and B-3: General Business district;

North: B-3: General Business district; South: B-1: Local Business District

• Site Use(s): West: Church

East: Gas Station and Bank

North: Novi ten Shopping Center South: Peach Tree Shopping Center

Novi Plaza Shopping Center

Adjoining Uses: Shopping CentersSite Size: Approximately 1.6 Acres

Building Size: 18,200 SFPlan Date: 12-06-2016

# **Project Summary**

The applicant is proposing to remodel the existing façade for Novi plaza shopping center along with minor modifications to the existing parking lot.

The existing Preliminary Site plan approval is still valid until June 24, 2017. However, the applicant is currently proposing changes that differ from the previously approved Section 9 façade waiver. Please refer to Façade review for more details. Staff recommends that the current changes would require Planning Commission's approval.

# **Recommendation**

Approval of the *Preliminary Site Plan is recommended*. The plan conforms to the requirements of the Zoning Ordinance, with additional details required at the time of Final Site Plan submittal.

# **Previous Planning Commission Actions**

Planning Commission approved the Preliminary Site Plan with a section 9 waiver and storm water management plan as part of the consent agenda item on June 24, 2015 based on the following motion:

Approval at the request of Scott Monchnik & Associates for Preliminary Site Plan and Section 9 Façade Waiver. The subject property is located in Section 26, south of Ten Mile Road and west of Meadowbrook Road, in the B-1, Local Business District. The subject property is approximately 1.6 acres and the applicant is proposing to remodel the existing façade for Novi plaza shopping center along with modifications to the existing parking lot.

In the matter of Novi Plaza Facade JSP 15-40, motion to approve the Preliminary Site Plan and a Section 9 Waiver, based on and subject to the following:

- a. To allow the overage of EIFS material on the north façade (25% allowed; 32% provided) because the proposed alteration will significantly improve the overall appearance of the building and is consistent with the intent and purpose of the Façade Ordinance, which is hereby granted.
- b. The findings of compliance with Ordinance standards in the staff review letter and the conditions and the items listed in that letter being addressed.

This motion is made because the plan is otherwise in compliance with Article 3, Article 4, Article 5 and Article 6 of the Zoning Ordinance and all other applicable provisions of the Ordinance.

In the matter of Novi Plaza Facade JSP 15-40, motion to approve the Stormwater Management Plan, based on and subject to the findings of compliance with Ordinance standards in the staff and consultant review letters, and the conditions and items listed in those letters being addressed on the Final Site Plan. This motion is made because it otherwise in compliance with Chapter 11 of the Code of Ordinances and all other applicable provisions of the Ordinance.

# **Ordinance Requirements**

This project was reviewed for conformance with the Zoning Ordinance with respect to Article 3 (Zoning Districts), Article 4 (Use Standards), Article 5 (Site Standards), and any other applicable provisions of the Zoning Ordinance. Please see the attached charts for information pertaining to ordinance requirements. Items in **bold** below must be addressed and incorporated as part of the Final Site Plan Submittal.

- 1. <u>Barrier Free Signs:</u> One sign for each accessible parking space is required. **Propose the required barrier free signage according to the code**
- 2. <u>Bicycle parking (Sec 5.16):</u> Please provide the required details and lot layout according to section 5.16
- 3. <u>B-1 District Required Conditions (Sec 3.10):</u> Please provide further information and add the notes listed below on the site plan.
  - a. All business establishments shall be retail or service establishments dealing directly with customers. All goods produced on the premises shall be sold at retail on premises.
  - b. All business, servicing or processing, except for off-street parking, loading/unloading shall be conducted within completely enclosed buildings.
- 4. <u>Lighting (Sec 5.7):</u> Photometric plan and exterior lighting details will be needed at time of Final Plan submittal.
- 5. <u>Economic Impact:</u> If known, the applicant is asked to provide economic impact information, such as the total cost of the proposed building and site improvements, and

the number of anticipated jobs created (during construction and after building is occupied). Provide the required information with the response letter.

6. OSushi Façade Improvements: Planning has recently approved façade changes for OSushi restaurant located in the same shopping center. The changes approved are not reflected in the current review. Please clarify what changes will be override by the changes proposed with this application and which will be carried forward.

# 7. Other Reviews:

- a. <u>Landscape Review:</u> Additional comments to be addressed with Final Site Plan submittal. Landscape recommends approval.
- b. <u>Engineering Review:</u> Additional comments to be addressed with Final Site Plan submittal. Engineering recommends approval.
- c. <u>Facade Review:</u> A section 9 waiver is required for this project. **Façade recommends** approval contingent upon Façade board submittal and review.
- d. Fire Review: Fire recommends approval.

# **Response Letter**

This Site Plan is scheduled to go before Planning Commission on January 25, 2017. Please provide the following **no later than January 16, 2017** if you wish to keep the schedule. Staff can consider taking the application as a consent agenda item provided all the requested information is submitted in an acceptable manner.

- 1. A response letter addressing ALL the comments from ALL the review letters and a request for waivers as you see fit.
- 2. A PDF version of the all Site Plan drawings that were submitted for the Preliminary review, dated December 6, 2016 **NO CHANGES MADE**.
- 3. A color rendering of the Site Plan, if any.
- 4. A sample board of building materials as requested by our Façade Consultant

# Site Addressing

The applicant should contact the Building Division for an address prior to applying for a building permit. Building permit applications cannot be processed without a correct address. The address application can be found on the Internet at <a href="https://www.cityofnovi.org">www.cityofnovi.org</a> under the forms page of the Community Development Department.

Please contact Jeannie Niland [248.347.0438] in the Community Development Department with any specific questions regarding addressing of sites.

# **Pre-Construction Meeting**

Prior to the start of any work on the site, Pre-Construction (Pre-Con) meetings must be held with the applicant's contractor and the City's consulting engineer. Pre-Con meetings are generally held after Stamping Sets have been issued and prior to the start of any work on the site. There are a variety of requirements, fees and permits that must be issued before a Pre-Con can be scheduled. If you have questions regarding the checklist or the Pre-Con itself, please contact Sarah Marchioni [248.347.0430 or smarchioni@cityofnovi.org] in the Community Development Department.

# Chapter 26.5

Chapter 26.5 of the City of Novi Code of Ordinances generally requires all projects be completed within two years of the issuance of any starting permit. Please contact Sarah Marchioni at 248-

347-0430 for additional information on starting permits. The applicant should review and be aware of the requirements of Chapter 26.5 before starting construction.

# <u>Signage</u>

Exterior Signage is not regulated by the Planning Division or Planning Commission. Please contact Jeannie Niland (248.347.0438) for information regarding sign permits.

If the applicant has any questions concerning the above review or the process in general, do not hesitate to contact me at 248.735.5607 or <a href="mailto:skomaragiri@cityofnovi.org">skomaragiri@cityofnovi.org</a>.





# PLANNING REVIEW CHART: B-1: Local Business District

**Review Date**: June 02, 2015

**Review Type:** Preliminary Site Plan

**Project Name:** JSP15-40: Novi Plaza Facade

Plan Date: December 06, 2016
Prepared by: Sri Komaragiri, Planner

Contact: E-mail: skomaragiri@cityofnovi.org; Phone: (248) 735-5607

Items in **Bold** need to be addressed by the applicant prior to the approval of the Preliminary/Final Site Plan. <u>Underlined</u> items need to be addressed prior to the approval of the Stamping Sets

Item	Required Code	Proposed	Meets Code	Comments				
Zoning and Use Re	Zoning and Use Requirements							
Master Plan (adopted August 25, 2010)	Local Commercial	Local Commercial	Yes					
Area Study	The site does not fall under any special category	NA	Yes					
Zoning (Effective December 25, 2013)	B-1: Local Business District	B-1	Yes					
Uses Permitted (Sec 3.1.10.B & C)	Sec 3.1.10.B Principal Uses Permitted. Sec 3.1.10.C Special Land Uses	Shopping Center	Yes					
Height, bulk, dens	ity and area limitations							
Frontage on a Public Street. (Sec. 5.12)	Frontage on a Public Street is required	Frontage on Ten Mile Road	Yes					
Minimum Zoning Lot Size for each Unit in Ac (Sec 3.6.2.D)	Except where otherwise provided in this Ordinance, the minimum lot area and width, and the maximum percent of	Approx. 1.6 Acres	Yes					
Minimum Zoning Lot Size for each Unit: Width in Feet	lot coverage shall be determined on the basis of off-street parking, loading, greenbelt screening, yard setback or usable open space		NA					
Open Space Area								
Maximum % of Lot Area Covered (By All Buildings)	(Sec 3.6.2.D)							

Item	Required Code	Proposed	Meets	Comments		
Duilding Hoight	-	25 ft.	Code			
Building Height (Sec. 3.1.10.D)	25 ft. or 1 story whichever is less	2511.	Yes			
(300. 3.1.10.D)	13 1033					
Building Setbacks	(Sec 3.1.10.D)					
Front	20 ft.	No change to existing	Yes			
Rear	20 ft.		Yes			
Side	15 ft.		Yes			
Parking Setback (	Sec 3.1.10.D)& Refer to app	licable notes in Sec 3.6.2				
Front	20ft.	No change to existing	Yes			
Side	10 ft.		Yes			
Side (abutting	20 ft.					
residential)						
Rear	10 ft.		Yes			
Note To District Sta	andards (Sec 3.6.2)					
Exterior Side		No changes proposed	NA			
Yard Abutting a						
Street						
(Sec 3.6.2.C)						
Off-Street		Existing parking in front	NA			
Parking in Front		yard				
<b>Yard</b>						
(Sec 3.6.2.E) Parking Setback	Wherever property	Abutting a residential	NA			
from Residential	directly abuts or is	district. No changes	INA			
District	adjacent to residentially	proposed to existing				
(Sec 3.6.2.L)	zoned property,	parking				
,	the minimum parking					
	setback shall be twenty					
	(20) feet.					
Wetland/Waterc	Refer to Sec 3.6.2 for	No Wetlands and	NA			
ourse Setback	more details	Woodlands on Site				
(Sec 3.6.2.M)						
Parking setback	Required parking	Landscape plan is not	NA	Refer to landscape review		
screening	setback area shall be	provided		letter and add the		
(Sec 3.6.2.P)	landscaped per sec 5.5.3.			required additional information to the plan		
Modification of	Refer to Sec 3.6.2 for	Parking setbacks are	NA	omaton to the plan		
parking setback	more details	existing				
requirements						
(Sec 3.6.2.Q)						
Parking, Loading and Dumpster Requirements						
Number of	- One (1) for each 250	Total Proposed = 97				
Parking Spaces	square feet gross	spaces				
Planned	leasable area (GLA) for		Yes			
Commercial or	developments under					
Shopping	400,000 square feet (4.0					
Centers	spaces per 1,000					
(Sec. 5.2.12.C)	square feet GLA)					
	For 18,163 SF, required = 73 spaces					
	1.9.3hace2	1	l	[		

Item	Required Code	Proposed	Meets Code	Comments
Parking Space Dimensions and Maneuvering Lanes (Sec. 5.3.2)	<ul> <li>9' x 19' parking space dimensions and 24' wide drives for 90° parking layout.</li> <li>9' x 18' parking space dimensions and 15' wide drives for 45° parking layout.</li> <li>9' x 17' if overhang on 7' wide interior sidewalk or landscaped area as long as detail indicates 4'' curb</li> </ul>	Minimum 9' x 19' parking space dimensions and 24' wide drives for 90° parking layout. All spaces are existing. Modifications include only proposed end islands.	Yes	
Parking stall located adjacent to a parking lot entrance(public or private) (Sec. 5.3.13)	- shall not be located closer than twenty-five (25) feet from the street right-of-way (ROW) line, street easement or sidewalk, whichever is closer		NA	
End Islands (Sec. 5.3.12)	<ul> <li>End Islands with landscaping and raised curbs are required at the end of all parking bays that abut traffic circulation aisles.</li> <li>The end islands shall generally be at least 8 feet wide, have an outside radius of 15 feet, and be constructed 3' shorter than the adjacent parking stall as illustrated in the Zoning Ordinance</li> </ul>	End Islands are modified according to the required code	Yes	Proposed end islands are improvement from existing condition. Refer to Fire and Engineering review letter for additional comments regarding radius requirements.
Barrier Free Spaces Barrier Free Code	4 barrier free parking spaces (for total 70 to 100) including 1 van barrier free parking space	4 Van accessible barrier free spaces	Yes	
Barrier Free Aisle Dimensions Barrier Free Code	<ul> <li>8' wide with an 8' wide access aisle for van accessible spaces</li> <li>5' wide with a 5' wide access aisle for regular accessible spaces</li> </ul>	8' wide access aisles are provided	Yes	

Item	Required Code	Proposed	Meets Code	Comments
Barrier Free Signs Barrier Free Code	One sign for each accessible parking space.	Signs not indicated	No	Propose the required barrier free signage
Minimum number of Bicycle Parking (Sec. 5.16.1)	Five (5) percent of required automobile parking, 2 spaces minimum For 73 spaces= 4 Bike spaces, 2 spaces minimum	4 Bike spaces indicated	Yes	
Bicycle Parking General requirements (Sec. 5.16)	<ul> <li>No farther than 120 ft. from the entrance being served</li> <li>When 4 or more spaces are required for a building with multiple entrances, the spaces shall be provided in multiple locations</li> <li>Spaces to be paved and the bike rack shall be inverted "U" design</li> <li>Shall be accessible via 6 ft. paved sidewalk</li> </ul>	No Information provided	No	Please provide the required details
Bicycle Parking Lot layout (Sec 5.16.6)	Parking space width: 6 ft. One tier width: 10 ft. Two tier width: 16 ft. Maneuvering lane width: 4 ft. Parking space depth: 2 ft. single, 2 ½ ft. double	No Information provided	No	Please provide the required details
Loading Spaces (Sec. 5.4.1) Location of such facilities in a permitted side yard shall be subject to review and approval by the City	- Loading, unloading space shall be provided in the rear yard at a ratio of ten (10) square feet for each front foot of building; - Except in the case of a double frontage lot, loading-unloading, as well as trash receptacles may be located in an interior side yard beyond the minimum side yard setback requirement of the district.	No changes made to existing	NA	


Item	Required Code	Proposed	Meets Code	Comments			
Accessory Structures							
Dumpster (Sec 4.19.2.F)	<ul> <li>Located in rear yard or interior side yard in case of double frontage</li> <li>Attached to the building or</li> <li>No closer than 10 ft. from building if not attached</li> <li>Not located in parking setback</li> <li>If no setback, then it cannot be any closer than 10 ft, from property line.</li> <li>Away from Barrier free Spaces</li> </ul>	No changes made to existing	NA				
Dumpster Enclosure (Sec. 21-145. (c))	<ul> <li>Screened from public view</li> <li>A wall or fence 1 ft. higher than height of refuse bin</li> <li>And no less than 5 ft. on three sides</li> <li>Posts or bumpers to protect the screening</li> <li>Hard surface pad.</li> <li>Screening Materials: Masonry, wood or evergreen shrubbery</li> </ul>	No changes made to existing	NA				
Roof top equipment and wall mounted utility equipment (Sec. 4.19.2.E.ii) Roof top appurtenances screening	All roof top equipment must be screened and all wall mounted utility equipment must be enclosed and integrated into the design and color of the building  Roof top appurtenances shall be screened in accordance with applicable facade	There appears to be existing roof top equipment  Rooftop equipment is screened	Yes	Refer to Façade review letter			
B-1 District Require Sale of goods (Sec. 3.10.1.A)	regulations, and shall not be visible from any street, road or adjacent property.  ed Conditions (Sec 3.10)  - All business establishments shall be retail or service establishments dealing			Please clarify and add notes to the plan			

Item	Required Code	Proposed	Meets Code	Comments
	directly with customers. All goods produced on the premises shall be sold at retail on premises.			
Business within	- All business, servicing or			Please clarify and add
enclosed	processing, except for			notes to the plan
building	off-street parking,			
(Sec. 3.10.1.B)	loading/ unloading			
	shall be conducted			
	within completely			
Sidewalks and Par	enclosed buildings.			
ARTICLE XI. OFF-	- A 6' -10' wide sidewalk			
ROAD NON-	shall be constructed			
MOTORIZED	along all arterial and			
FACILITIES	collector roads except			
Sec. 11-256.	in industrial districts			
Requirement.	- All pedestrian safety			
(c) & Sub. Ord.	paths shall be concrete			
Sec. 4.05,	and four (4) in. thick	The subject site is	NA	
	except residential	already developed		
	driveway crossings which shall be six (6) in.			
	thick, and			
	industrial/commercial			
	driveway crossings			
	which shall be eight (8)			
	in. thick.			
Pedestrian	- Whether the traffic		Yes	
Connectivity	circulation features			
	within the site and			
	parking areas are			
	designed to assure safety and			
	convenience of both			
	vehicular and			
	pedestrian traffic both			
	within the site and in			
	relation to access			
	streets			
	- Building exits must be			
	connected to sidewalk			
Othor Dominor	system or parking lot			
Other Requiremer Exterior Lighting			1	
(Sec.5.7)	Photometric plan and exterior lighting details	Photometric plan not		A lighting plan is required
(300.3.7)	needed at time of Final	provided.	No	prior to final site plan
	Site Plan submittal			<u>approval</u>

Item	Required Code	Proposed	Meets Code	Comments
Design and Construction Standards Manual	Land description, Sidwell number (metes and bounds for acreage parcel, lot number(s), Liber, and page for subdivisions).	Provided	Yes	
General layout and dimension of proposed physical improvements	Location of all existing and proposed buildings, proposed building heights, building layouts, (floor area in square feet), location of proposed parking and parking layout, streets and drives, and indicate square footage of pavement area (indicate public or private).	Some dimensions are missing	No	
Economic Impact Information	<ul> <li>Total cost of the proposed building &amp; site improvements</li> <li>Number of anticipated jobs created (during construction &amp; after building is occupied, if known)</li> </ul>	Information not provided	No	Provide the required information with revised submittal or prior to scheduled Planning Commission meeting
Development and Street Names	Development and street names must be approved by the Street Naming Committee before Preliminary Site Plan approval	Existing development	NA	Contact Richelle Leskun at 248-347-0475 to schedule a meeting with the Committee
Development/ Business Sign	<ul> <li>Signage if proposed requires a permit.</li> <li>Exterior Signage is not regulated by the Planning Division or Planning Commission.</li> </ul>	The site plan indicates a new sign	NA	For sign permit information contact Jeannie Niland 248-347-0438.

# NOTES:

- 1. This table is a working summary chart and not intended to substitute for any Ordinance or City of Novi requirements or standards.
- 2. The section of the applicable ordinance or standard is indicated in parenthesis. Please refer to those sections in Article 3, 4 and 5 of the zoning ordinance for further details.
- 3. Please include a written response to any points requiring clarification or for any corresponding site plan modifications to the City of Novi Planning Department with future submittals.





# PLAN REVIEW CENTER REPORT

12/29/2016

# **Engineering Review**

Novi Plaza Façade JSP15-0040

# **Applicant**

NOVI MEADOWBROOK CORNERS, LLC

### **Review Type**

Revised Preliminary Site Plan

# **Property Characteristics**

Site Location:

S. of 10 Mile Rd. and W. of Meadowbrook Rd.

Site Size:

1.6 acres

Plan Date:

12/06/16

Design Engineer:

Scott Monohnik & Associates

# **Project Summary**

Construction of 4 landscape islands in the existing parking lot.

# **Recommendation**

Approval of the Preliminary Site Plan and the Preliminary Storm Water Management Plan is recommended.

# **Comments:**

The Preliminary Site Plan does not meet the general requirements of Chapter 11 of the Code of Ordinances, the Storm Water Management Ordinance and/or the Engineering Design Manual. The following items must be addressed prior to resubmittal:

# Additional Comments (to be addressed prior to the Final Site Plan submittal):

#### General

- 1. Provide a note on the plans that all work shall conform to the current City of Novi standards and specifications.
- 2. Provide a minimum of two ties to established section or quarter section corners.
- 3. Revise the plan set to reference at least one city established benchmark. An interactive map of the City's established survey benchmarks can be found under the 'Map Gallery' tab on <a href="https://www.cityofnovi.org">www.cityofnovi.org</a>.
- 4. Provide a note stating the size of the disturbed area.

- 5. Provide radii of proposed landscape islands.
- 6. Provide details showing there is adequate turning area for fire trucks and large trucks with the addition of the landscape islands.

# Storm Water Management Plan

7. Provide calculations showing the net change in impervious area.

# Paving & Grading

- 8. Provide a cross-section for the proposed curb and gutter.
- 9. Provide a cross-section for any parking lot paving.
- 10. Provide proposed grades for the top of curb and gutter for the landscape islands.

### The following must be submitted at the time of Final Site Plan submittal:

11. An itemized construction cost estimate must be submitted to the Community Development Department at the time of Final Site Plan submittal for the determination of plan review and construction inspection fees. This estimate should only include the civil site work and not any costs associated with construction of the building or any demolition work. The cost estimate must be itemized for each utility (water, sanitary, storm sewer), on-site paving, right-of-way paving (including proposed right-of-way), grading, and the storm water basin (basin construction, control structure, pretreatment structure and restoration).

# The following must be addressed prior to construction:

- 12. An on-site pre-construction meeting shall be required at the start of any site work. Please contact Sarah Marchioni in the Community Development Department to setup a meeting (248-347-0430).
- 13. A City of Novi Grading Permit will be required prior to any grading on the site. This permit will be issued at the pre-construction meeting. Once determined, a grading permit fee must be paid to the City Treasurer's Office.
- 14. Construction Inspection Fees to be determined once the construction cost estimate is submitted must be paid prior to the pre-construction meeting.
- 15. An incomplete site work performance guarantee for this development will be calculated (equal to 1.5 times the amount required to complete the site improvements, excluding the storm water facilities) as specified in the Performance Guarantee Ordinance. This guarantee will be posted prior to TCO, at which time it may be reduced based on percentage of construction completed.
- 16. A street sign financial guarantee in an amount to be determined (\$400 per traffic control sign proposed) must be posted at the Treasurer's Office.

To the extent this review letter addresses items and requirements that require the approval of or a permit from an agency or entity other than the City, this review shall

not be considered an indication or statement that such approvals or permits will be issued.


Please contact Darcy Rechtien at (248) 735-5695 with any questions.

cc:

Theresa Bridges, Engineering George Melistas, Engineering

Sri Komaragiri, Community Development

Tina Glenn, Treasurers Kristen Pace, Treasurers Ben Croy, Water and Sewer





# PLAN REVIEW CENTER REPORT

December 19, 2016

# **Revised Preliminary Site Plan - Landscaping**

Novi Plaza Facade

### **Review Type**

Revised Preliminary Site Plan Landscape Review

# **Property Characteristics**

Site Location: 41431/41563 10 Mile Road

Site Acreage: 1.6 acres

Site Zoning: B1

Adjacent Zoning: North – B3, East – B3 and B1, South and West – R-4

• Plan Date: 12/6/2016

#### **Ordinance Considerations**

This project was reviewed for conformance with Chapter 37: Woodland Protection, Zoning Article 5.5 Landscape Standards, the Landscape Design Manual and any other applicable provisions of the Zoning Ordinance. Items in **bold** below must be addressed and incorporated as part of the Final Site Plan submittal. Please follow guidelines of the Zoning Ordinance and Landscape Design Guidelines. This review is a summary and not intended to substitute for any Ordinance.

As this is an existing site with only incremental changes being proposed, the applicant is not being asked to comply with all of the landscape ordinance requirements. The additions requested below are intended to improve the appearance of the site and provide some shading of the paved parking area.

#### **Recommendation**

This project is **recommended for approval** provided that the bold items below are addressed satisfactorily.

### **Requested Additions**

#### Parking Lot Landscaping (Zoning Sec. 5.5.3.C.)

- 1. Based on the vehicular use areas, approximately 10 canopy trees would be required within the parking area. Instead we asked that the applicant plant seven (7) canopy trees within the new landscape islands (2 per island except for the island with the relocated sign). Those trees are provided on the new plan. Please identify the species of the trees to be planted. They are to be deciduous canopy species with a mature canopy width of at least 20 feet.
- 2. The islands should have a lawn groundcover, not rock or mulch. Please indicate whether sod or seed are to be planted.

# Parking Lot Perimeter Canopy Trees (Zoning Sec. 5.5.3.C.(3) Chart footnote)

- 1. There are 3 large canopy trees along the western property line, on the adjacent property, and 1 tree along the eastern property line, also on adjacent property, where paving up to the property line on either side does not allow the addition of more trees.
- 2. No additional trees are requested unless the parking lot is reconfigured.

### Street trees

There is insufficient room between the existing sidewalk and paving of 10 Mile Road to allow long-term survival of street trees, so none is provided.

# Plant List, Planting Notations and Details (LDM 2.h. and t.)


Please provide a tree planting detail and a plant list showing the tree species to be planted.

Together with the requested trees, the project should create a much-improved look for the plaza.

If the applicant has any questions concerning the above review or the process in general, do not hesitate to contact me at 248.735.5621 or rmeader <a href="mailto:rmeader@cityofnovi.org">rmeader@cityofnovi.org</a>.

Rick Meader - Landscape Architect

Wh Meader







December 30, 2016

City of Novi Planning Department 45175 W. 10 Mile Rd. Novi, MI 48375-3024 Façade Review Status Summary:

**Approved – Section 9 Waiver Recommended** 

Attn: Ms. Barb McBeth – Director of Community Development

Re: FACADE ORDINANCE – Final Site Plan Review

Novi Plaza, PSP16-0192

Facade Region: 1, Zoning District: B-1

#### Dear Ms. McBeth:

The following is the Facade Review for Preliminary Site Plan Approval of the above referenced project. This review is based on the drawings prepared by Scott Monchnik & Associates Architects, dated 12/6/16. The percentages of materials proposed for each façade are as shown below. Materials that are not in compliance with the Ordinance Section 5.15, if any, are shown on bold. The façade material sample board required by Section 5.15.4.D of the Ordinance was not provided at the time of this review.

	North (Front)	East	West	South	Façade Ordinance Section 2520 Maximum (Minimum)
Brick	19%	0%	0%	N/A	100% (30% Min.)
"Geo Panels" (Treated as GFRC)	16%	13%	13%	N/A	25%
Spandral Glass	16%	0%	0%	N/A	50%
Cultured Stone	25%	0%	0%	N/A	50%
Painted CMU (existing, to be repainted)	0%	65%	65%	N/A	50%
EIFS	24%	22%	22%	N/A	25%

This application is considered a façade alteration as regulated by Section 5.15.6 of the Ordinance. As shown above the minimum percentage of **Brick** is not provided on all facades and the amount of **Painted CMU** exceeds the maximum amount allowed by the Ordinance on the east, west and south facades. A section 9 Waiver would be required for these deviations.

The proposed design includes the extension of the buildings parapets from 4' to 12' above the existing roof line on the front (north) façade and 4' above the existing roof line on the east and west facades. This will screen the extensive amount of unsightly roof-top equipment existing on the building and significantly improve the overall appearance of the building as viewed from 10-Mile Road. Drawings of the south elevation were not provided. The lower portion of south façade is substantially screen by an existing decorative fence and evergreen plantings. However, the roof-top equipment is visible on the south façade, albeit to a lesser degree that the other facades. The applicant should therefore consider adding screening of the roof top equipment on the south façade. The areas of CMU on the east and west facades represent existing materials that are incorporated into the overall design in an aesthetic manner.

The "Geo Board 4 x 4 Panels" material has been treated as Glass Fiber Reinforced Concrete (GFRC) for this review as this material has similar visual properties. A photograph of this material was provided by the applicant (Photo 1). The applicant has indicated that the "Cultured Stone" will be as manufactured by Stone Works 43" x 8" x 1 <sup>3</sup>/<sub>4</sub>" panels, or equal (Photo 2).



# StoneWorks Faux Stone Siding - Slate Stone

43"x8 1/4"x1 3/4" Panel / Smoky Ridge

Sold by: BuildDirect







**Recommendation** – For the reasons stated above it is our recommendation that the proposed design is consistent with the intent and purpose of the Façade Ordinance and that a Section 9 Waiver be granted for the underage of Brick and overage of Painted CMU. Our recommendation is contingent upon the applicant providing the sample board clarifying the exact type and color of all proposed façade materials not less than 5 days prior to the Planning Commission meeting. Also, revised drawings should be provided coordinating the façade changes recently proposed by the restaurant user located at the east end of the center under a separate application.


If you have any questions regarding this project please do not hesitate to call.

Sincerely,

DRN & Associates, Architects PC

Douglas R. Necci, AIA

Page 3 of 3





December 20, 2016

TO: Barbara McBeth- City Planner Sri Ravali Komaragiri- Plan Review Center Kirsten Mellem- Plan Review Center

**CITY COUNCIL** 

**Mayor** Bob Gatt

Mayor Pro Tem Dave Staudt

Gwen Markham

Andrew Mutch

Wayne Wrobel

Laura Marie Casey

Brian Burke

**City Manager** Pete Auger

**Director of Public Safety Chief of Police**David E. Molloy

**Director of EMS/Fire Operations**Jeffery R. Johnson

**Assistant Chief of Police** 

Erick W. Zinser

**Assistant Chief of Police** Jerrod S. Hart

RE: Novi Plaza

PSP# 16-0192

**Project Description:** 

Façade Remodel.

**Comments:** 

Meets Fire Department standards.


Recommendation:

**APPROVAL** 

Sincerely,

Kevin S. Pierce-Acting Fire Marshal City of Novi – Fire Dept.

cc: file



# SCOTT MONCHNIK & ASSOCIATES, INC.

1700 Stutz Drive, Suite 104-B Troy, Michigan 48084 ph # 248-654-1010 fax # 248-654-3002 e-mail: scott@smaarch.com

January 30, 2017

City of Novi 45175 Ten Mile Road Novi, Michigan 48375

RE:

Novi Plaza

Facade Remodeling Novi, Michigan

We have gone over the review letters from the different departments and we agree with their comments.

We will provide the additional information the Planning Department has requested.

We agree with the recommendation for approval from DRN Associates.

Sincerely.

Scott Monchnik A.I.A.

President