

### COMMUNITY DEVELOPMENT DEPARTMENT

45175 Ten Mile Road Novi, MI 48375 (248) 347-0415 Phone (248) 735-5600 Facsimile www.cityofnovi.org

# ZONING BOARD OF APPEALS STAFF REPORT

FOR: City of Novi Zoning Board of Appeals

ZONING BOARD APPEALS DATE: August 10, 2021

#### REGARDING: <u>21850 Garfield Road, Parcel # 50-22-32-100-017 (PZ21-0044)</u>

BY: Larry Butler, Deputy Director Community Development

#### GENERAL INFORMATION:

Applicant Scott & Lisa Hoag

Variance Type Dimensional Variance

#### Property Characteristics

Zoning District: Location: Parcel #: Residential Acreage East of Napier Road and South of Nine Mile Road 50-22-32-100-017

#### <u>Request</u>

The applicant is requesting variances from The City of Novi Zoning Ordinance Section 3.1.1.E for two lots with less than the required 150-foot minimum lot width (30-foot lot width proposed for each, variance of 120 feet) and 3.6.2.A.i for two flag shaped lots (by code flag shaped lots are not permitted). These variances are for the splitting of an existing 5.97-acre lot into three new lots. This property is zoned Residential Acreage (RA).

II. STAFF COMMENTS:

#### **III. RECOMMENDATION:**

The Zoning Board of Appeals may take one of the following actions:

1.	Ι	move	that	we	<u>grant</u>	the	variance	in	Case	No.	PZ21-00	<b>44</b> , so	ught	by for
								b	ecause	Petitior	ner has	shown	prac	
	di	fficulty re	quiring	I							·		•	


(a) Without the variance Petitioner will be unreasonably prevented or limited with respect to use of the property because\_\_\_\_\_

(b) The property is unique because\_\_\_\_\_

(c) Petitioner did not create the condition because\_\_\_\_\_

(d) The relief granted will not unreasonably interfere with adjacent or surrounding properties because\_\_\_\_\_

- (e) The relief if consistent with the spirit and intent of the ordinance because
- (f) The variance granted is subject to:



- 2. I move that we <u>deny</u> the variance in Case No. PZ21-0044, sought by \_\_\_\_\_\_\_, for\_\_\_\_\_\_, because Petitioner has not shown practical difficulty requiring \_\_\_\_\_\_.
  - (a) The circumstances and features of the property including\_\_\_\_\_\_ are not unique because they exist generally throughout the City.
  - (b) The circumstances and features of the property relating to the variance request are self-created because\_\_\_\_\_
  - (c) The failure to grant relief will result in mere inconvenience or inability to attain higher economic or financial return based on Petitioners statements that
  - (d) The variance would result in interference with the adjacent and surrounding properties by\_\_\_\_\_.
  - (e) Granting the variance would be inconsistent with the spirit and intent of the ordinance to\_\_\_\_\_

Should you have any further questions with regards to the matter please feel free to contact me at (248) 347-0417.

.

Larry Butler Deputy Director Community Development City of Novi



CITY OF NOVI Cityofnovi.org

45175 Ten Mile Road Novi, MI 48375 (248) 347-0415 Phone (248) 735-5600 Facsimile www.cityofnovi.org

### ZONING BOARD OF APPEALS APPLICATION

JUN 3 0 2021

CITY OF NOVI COMMUNITY DEVELOPMENT

APPLICATION MUST BE FILLED OUT COMPLETE	LY
---	----

I. PROPERTY INFORMATION	(Address of subject ZBA	Case)	Application Fee:	
PROJECT NAME / SUBDIVISION				
ADDRESS		LOT/SIUTE/SPACE #	Meeting Date:	)-10-01
21850 Garfield Road, Northville, Michigan 48167			ZBA Case #: PZ Z	L. DOULY
SIDWELL # 50-22- <u>32</u> -100		obtain from Assessing nent (248) 347-0485	ZBA COSE #. FZ	
CROSS ROADS OF PROPERTY				
IS THE PROPERTY WITHIN A HOMEOWNE	R'S ASSOCIATION JURISDICTION			
🗆 yes 🗹 no				ROPERTY SIGNAGE
DOES YOUR APPEAL RESULT FROM			yes 🕅 no	
II. APPLICANT INFORMATION	EMAIL ADDRESS			State State
A. APPLICANT	lhoag44@gmail.co	n	CELL PHONE NO. 734-812-1685	
NAME Scott Hoag/Lisa Hoag			TELEPHONE NO.	
ORGANIZATION/COMPANY			FAX NO.	
1000500				
ADDRESS 21850 Garfield Road		CITY Northville	STATE MI	ZIP CODE 48167
	ECK HERE IF APPLICANT IS ALS			
Identify the person or organization owns the subject property:			CELL PHONE NO.	
NAME			TELEPHÔNE NO.	
ORGANIZATION/COMPANY			FAX NO.	
ADDRESS		CITY	STATE	ZIP CODE
III. ZONING INFORMATION		The second second	All white	
A. ZONING DISTRICT				
		□ RM-1 □ RM-2	П МН	
		OTHER		
B. VARIANCE REQUESTED INDICATE ORDINANCE SECTION (S)		<b>)</b> •		
	Variance requested		idth	
2. Section 3.6.2.A	·	5 1 1 1 1 1 1 1 1 1		
	Variance requested	r foriblion against hag	1013	
3. Section	Variance requested			
4. Section	Variance requested			
IV. FEES AND DRAWNINGS				
A. FEES				
✓ Single Family Residential (E				
Multiple/Commercial/Indu	,	ation) \$400 🗌 Signs \$30	, , ,	400
House Moves \$300		Neetings (At discretion of E	30ard) \$600	
<ul> <li>B. DRAWINGS 1-COPY &amp; 1</li> <li>Dimensioned Drawings and</li> </ul>	DIGITAL COPY SUBMITTEI		distance to adia	t proporty lines
• Site/Plot Plan		<ul> <li>Location of existin</li> </ul>	ed distance to adjacen 1g & proposed signs, if c	
Existing or proposed building		erty • Floor plans & elev	ations	
<ul> <li>Number &amp; location of all on-</li> </ul>	site parking, if applicable	<ul> <li>Any other information</li> </ul>	ition relevant to the Va	riance application

101 ZBA Application Revised 10/14



.

# ZONING BOARD OF APPEALS APPLICATION

A WARLANGE ON REQUIREMENT							
A. VARIANCE (S) REQUESTED							
There is a five-(5) hold period before work/action can be taken on variance approvals.							
	ce approvals.						
B. SIGN CASES (ONLY) Your signature on this application indicates that you agree to install a Mode meeting. Failure to install a mock-up sign may result in your case not being schedule ZBA meeting, or cancelled. A mock-up sign is NOT to be actual s removed within five-(5) days of the meeting. If the case is denied, the app removal of the mock-up or actual sign (if erected under violation) within fire	) heard by the Board, postponed to the next sign. Upon approval, the mock-up sign must be						
C. ORDINANCE							
City of Novi Ordinance, Section 3107 – Miscellaneous							
No order of the Board permitting the erection of a building shall be valid for building permit for such erection or alteration is obtained within such perlo proceeds to completion in accordance with the terms of such permit.	or a period longer than one-(1) year, unless a and such erection or alteration is started and						
dependent upon the erection or alteration or a building such order shall c	No order of the Board permitting a use of a building or premises shall be valid for a period longer than one-hundred and eighty-(180) days unless such use is establish within such a period; provided, however, where such use permitted is dependent upon the erection or alteration or a building such order shall continue in force and effect if a building permit for such erection or alteration is obtained within one-(1) year and such erection or alteration is determined by the erection or alteration of the erection of a building such order shall continue in force and effect if a building permit for such erection or alteration is obtained within one-(1) year and such erection or alteration is determined.						
D. APPEAL THE DETERMINATION OF THE BUILDING OFFICIAL							
PLEASE TAKE NOTICE:							
The undersigned hereby appeals the determination of the Building Official CONSTRUCT NEW HOME/BUILDING ADDITION TO EXISTING HOME/BUILDING	/ Inspector or Ordinance made UILDING 🔲 SIGNAGE						
VI. APPLICANT & PROPERTY SIGNATURES							
A. APPUCANT							
04 1/							
Applicant signature	6-30-2021 Date						
	6-30-2021 Date						
B. PROPERTY OWNER If the applicant is not the owner, the property owner must read and The undersigned affirms and acknowledges that he, she or they are the ow application, and is/are aware of the contents of this application and relate	Date sign below:						
B. PROPERTY OWNER If the applicant is not the owner, the property owner must read and The undersigned affirms and acknowledges that he, she or they are the owner of the owner.	Date sign below:						
B. PROPERTY OWNER If the applicant is not the owner, the property owner must read and The undersigned affirms and acknowledges that he, she or they are the ow application, and is/are aware of the contents of this application and related	Date sign below: vner(s) of the property described in this ed enclosures.						
B. PROPERTY OWNER     If the applicant is not the owner, the property owner must read and     The undersigned affirms and acknowledges that he, she or they are the ow     application, and is/are aware of the contents of this application and relate     Property Owner Signature     VII. FOR OFFICIAL USE ONLY     DECISION ON APPEAL:	Date sign below: vner(s) of the property described in this ed enclosures.						
	Date sign below: vner(s) of the property described in this ed enclosures. Date Date						
B. PROPERTY OWNER     If the applicant is not the owner, the property owner must read and     The undersigned affirms and acknowledges that he, she or they are the ow     application, and is/are aware of the contents of this application and relate     Property Owner Signature     VIL FOR OFFICIAL USE ONLY     DECISION ON APPEAL:	Date sign below: vner(s) of the property described in this ed enclosures. Date Date						
	Date sign below: vner(s) of the property described in this ed enclosures. Date						
	Date sign below: vner(s) of the property described in this ed enclosures. Date Date						
	Date sign below: vner(s) of the property described in this ed enclosures. Date Date						



**Community Development Department** 45175 Ten Mile Road Novi, MI 48375 (248) 347-0415 Phone (248) 735-5600 Facsimile www.cityofnovi.org

### REVIEW STANDARDS DIMENSIONAL VARIANCE

The Zoning Board of Appeals (ZBA) will review the application package and determine if the proposed Dimensional Variance meets the required standards for approval. In the space below, and on additional paper if necessary, explain how the proposed project meets each of the following standards. (Increased costs associated with complying with the Zoning Ordinance will not be considered a basis for granting a Dimensional Variance.)

# Standard #1. Circumstances or Physical Conditions.

Explain the circumstances or physical conditions that apply to the property that do not apply generally to other properties in the same zoning district or in the general vicinity. Circumstances or physical conditions may include:

a. Shape of Lot. Exceptional narrowness, shallowness or shape of a specific property in existence on the effective date of the Zoning Ordinance or amendment.

 Not Applicable
 If applicable, describe below:

See attached Exhibit A for explanation of information.

### and/or

 Environmental Conditions. Exceptional topographic or environmental conditions or other extraordinary situations on the land, building or structure.

 $\blacksquare$  Not Applicable  $\square$  Applicable If applicable, describe below:

### and/or

c. Abutting Property. The use or development of the property immediately adjacent to the subject property would prohibit the literal enforcement of the requirements of the Zoning Ordinance or would involve significant practical difficulties.
 V Not Applicable Applicable If applicable, describe below:

### Standard #2. Not Self-Created.

Describe the immediate practical difficulty causing the need for the Dimensional Variance, that the need for the requested variance is not the result of actions of the property owner or previous property owners (i.e., is not self-created).

See attached Exhibit A for explanation of information.

### Standard #3. Strict Compliance.

Explain how the Dimensional Variance in strict compliance with regulations governing area, setback, frontage, height, bulk, density or other dimensional requirements will unreasonably prevent the property owner from using the property for a permitted purpose, or will render conformity with those regulations unnecessarily burdensome.

See attached Exhibit A for explanation of information.

### Standard #4. Minimum Variance Necessary.

Explain how the Dimensional Variance requested is the minimum variance necessary to do substantial justice to the applicant as well as to other property owners in the district.

See attached Exhibit A for explanation of information.

### Standard #5. Adverse Impact on Surrounding Area.

Explain how the Dimensional Variance will not cause an adverse impact on surrounding property, property values, or the use and enjoyment of property in the neighborhood or zoning district.

See attached Exhibit A for explanation of information.

# EXHIBIT A TO REVIEW STANDARDS DIMENSIONAL VARIANCE FORM

Applicants are the owners of the property located on Garfield Road as reflected on the first page of the survey drawing submitted with this application. As shown on the second page of the survey, Applicants desire to split their property into three resulting parcels labelled as Parcels A, B and C. To that end, Applicants submitted a lot-split application to the City, which was denied by the City assessor because the resulting parcels would not be in compliance with the following restrictions in the City's zoning ordinance: (1) the minimum lot width of 150 feet required for R-A zoned parcels, and (2) the prohibition against flag lots in section 3.6.2(A) of the City's zoning ordinance. Applicants are now seeking variances from those provisions.

It is important to note that the new proposed Parcel C exceeds 150 feet in width and, as reflected on the survey, is not a flag lot, but the split of Parcel C would create the non-conformities for either the resulting property as a single parcel or as split into the proposed Parcels A and B. So the non-conformities for which the variances are sought relate to the proposed resulting Parcels A and B, and if those variances are granted, Parcel C could then be created as a separate parcel in full compliance with the zoning ordinance.

### Standard #1. Circumstances or Physical Conditions.

a Shape of Lot:

The subject property consists of 5.97 acres. As reflected in the survey, the shape of the property is unique and essentially consists of two flag lots combined into one property. Although the combined width from the two flag "staffs" is 214.08 feet, the northern "staff" strip of land that provides the existing drive access to the property from Garfield Road is 60 feet wide. Instead of the current utilization of the 60-feet wide staff as a drive for one lot, Applicants are seeking a variance that would allow two lots to be accessed through the 60-feet wide strip of land. It is Applicants' understanding that the current configuration of the property as two flag lots combined into one parcel existed at the time the ordinance provisions from which Applicants seek variances were adopted.

#### Standard #2. Not Self-Created.

Applicants have owned the subject property since 1999 and purchased the property in its current configuration. It is Applicants' understanding that the current configuration of the property as two flag lots combined into one parcel existed at the time the ordinance provisions from which Applicants seek variances were adopted.

#### Standard #3. Strict Compliance.

If the variances are granted to enable the proposed lot splits, Parcel A will be over 2 acres in size and Parcel B will be almost 3 acres in size, consistent with the surrounding properties and well in excess of the one-acre minimum lot size requirement. With regard to the lot width issue, the obvious purpose of the 150 feet minimum width requirement (resulting in an approximate 1:2 width to length ratio for a one-acre lot) is to avoid the creation of skinny, rectangular large lots with limited separation between homes that would undermine the desired rural character of the R-A zoning district. If approved as proposed through the requested variances, Parcels A and B would not have that effect because the boundary lines surrounding the building area portion of Parcel A (excluding the driveway access area immediately adjacent to Garfield Road) are all at least 240 feet long and no greater than 302 feet long, and the boundary lines surrounding the building area portion of Parcel B (which contains an existing home and garage/barn) are all at least 235 feet long and no greater than 428 feet long. Thus, the building areas of both parcels would have boundaries that are less than a 1:2 width/length ratio and achieve the rural character proportionality and building separation that is the purpose for which the 150 feet minimum width requirement exists.

#### Standard #4. Minimum Variance Necessary.

The substantial justice sought by Applicants is the ability to split their property in a manner that creates resulting parcels that are consistent with the lot sizes and shape proportionality of all other parcels in the A-R zoning district and the surrounding area. The requested variances are the minimum necessary to effectuate that substantial justice.

### Standard #5. Adverse Impact on Surrounding Area.

The proposed land divisions will create one new conforming parcel (Parcel C) and two new parcels of approximately the same size and configuration as the existing "flags" portion of the Parent Parcel, albeit with a shared driveway serving as the single "staff" for access to the two flag parcels. The fact that those "flag" areas will now consist of separate parcels and have shared access to Garfield Road will not be a detriment to the public good and will not impair the intent and purpose of the City's subdivision regulations promoting a rural character consisting of oneacre or larger lots. The proposed land divisions are also compatible with the surrounding land uses, do not impact the roads, and will have no impact on public utilities or public services.

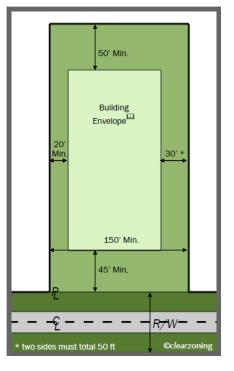
### **MEMORANDUM**

CITY OF		
	TO:	ZONING BOARD OF APPEALS
	THRU:	BARBARA MCBETH, AICP, CITY PLANNER
	FROM:	LINDSAY BELL, AICP, SENIOR PLANNER
NOVI	SUBJECT:	ZBA VARIANCE REQUESTS FOR 21580 Garfield Road
cityofnovi.org		(ZBA Case No. PZ21-0044)
	DATE:	AUGUST 2, 2021

The purpose of this memo is to provide some background information on the variance requests by Scott and Lisa Hoag for their property on Garfield Road. The request is being considered at the August 10, 2021, ZBA meeting.

The applicant owns a 5.97-acre lot on the east side of Garfield Road, south of Nine Mile Road. The property is zoned RA Residential Acreage. They wish to split their parcel into 3 separate parcels, which are labeled A, B and C on the survey provided. They filed an application for land division with the City of Novi Assessing Department, which was denied because the lot split proposed would create two parcels that are not in conformance with the Zoning Ordinance.

In order to appeal the denial, the applicant is requesting variances from the City of Novi Zoning Ordinance. In the Residential Acreage District (Section 3.1.1.E) each lot is required to have a minimum width of 150 feet. Parcels A and B would each be 30 feet in width, a variance of 120 feet.



Zoning Ordinance Section 3.6.2.A.i prohibits the creation of irregularly-shaped flag lots:

"Pursuant to the definition contained in Section 2.2, lot width shall be measured between the two points where the front setback line intersects the side lot lines. Within the residential districts, where a main building is placed behind the front setback line, the distance between the side lot lines shall not be reduced below ninety (90) percent of the required minimum lot width at any point between the front set back line and such main building. The purpose of this amendment is to protect against the creation within the city of irregularly-shaped flag lots."

Proposed parcels A and B are flag-shaped as they do not meet the minimum lot width, and continue to be reduced below the 90% minimum lot width

between the front setback line and main buildings. Therefore, variances would be required from this requirement of the Ordinance for Parcels A and B.

Parcel C meets all required lot size and dimension requirements of the RA district. However, it cannot be split from the larger parcel without creating a non-conforming condition for the remaining parcel.

Please feel free to contact me at 248-347-0484 or <u>lbell@cityofnovi.org</u> if you need further information.



May 3, 2021

NOVI CITY CLERK May 0 4 2021 Received

Cortney Hanson City Clerk City of Novi 45175 10 Mile Road Novi, MI 48375

# Re: Appeal of denial of land division application for Parcel No. 50-22-32-100-017 (the "Parent Parcel"); Property Owners Scott and Lisa Hoag

Dear Ms. Hanson:

This firm represents Scott and Lisa Hoag, the owners of the above-referenced Parent Parcel located at 21850 Garfield Road, in connection with their desire to split their existing property into three resulting parcels as reflected on the attached survey. In a letter dated April 14, 2021, the City Assessor's Office denied the land division application submitted by the Hoags on the ground that the requested change would create child parcels that do not conform to the current zoning ordinance for the R-A zoning. Pursuant to the City Code of Ordinances, Chapter 32 – Subdivision of Land, section 32-37, please accept this letter as a request for an appeal to the City Council of the denial of the land division application.

Although the denial letter from the Assessor's Office does not specify the manner in which the child parcels would be non-conforming with the R-A zoning regulations, it is our understanding from communications with the City's Planning Department that there are two issues: (1) the minimum lot width of 150 feet required for R-A zoned parcels, and (2) the prohibition against flag lots in section 3.6.2(A) of the City's zoning ordinance. As authorized by Section 32-38 of the City's Ordinances, the Hoags are requesting that the City Council grant variances from these provisions of the zoning ordinance for approval of the proposed land divisions.

Section 32-38(a) of the City Ordinances states: "Relief from the strict application of this chapter may be granted in cases where the result is not a substantial detriment to the public good and does not impair the intent and purpose of this chapter." As explained below, the land divisions proposed by the Hoags will not be a detriment to the public good and will not impair the intent and purpose of this chapter.

The new proposed Parcel C exceeds 150 feet in width and, as reflected on the Survey, is not a flag lot, so the non-conformities for which the variances are needed relate to the proposed resulting Parcels A and B. Parcel A will be over 2 acres in size and Parcel B will be almost 3 acres in size, consistent with the surrounding properties and well in excess of the one-acre minimum lot size requirement. With regard to the lot width issue, the obvious purpose of the 150 feet minimum width requirement (resulting in an approximate 1:2 width to length ratio for a one-acre lot) is to avoid the creation of skinny, rectangular large lots with limited separation between homes that would undermine the desired rural character of the R-A zoning district. If approved as proposed, Parcels A and B would not have that effect because the boundary lines surrounding the building Page 2 May 3, 2021

area portion of Parcel A (excluding the driveway access area immediately adjacent to Garfield Road) are all at least 240 feet long and no greater than 302 feet long, and the boundary lines surrounding the building area portion of Parcel B (which contains an existing home and garage/barn) are all at least 235 feet long and no greater than 428 feet long. Thus, the building areas of both parcels would have boundaries that are less than a 1:2 width/length ratio and achieve the rural character proportionality and building separation that is the purpose for which the 150 feet minimum width requirement exists.

With regard to the ordinance prohibition against flag lots, it is important to recognize that the Hoags' current Parent Parcel is essentially two flag lots combined into one property. The proposed land divisions will create one new conforming parcel (Parcel C) and two new parcels of approximately the same size and configuration as the existing "flags" portion of the Parent Parcel, albeit with a shared driveway serving as the single "staff" for access to the two flag parcels. The fact that those "flag" areas will now consist of separate parcels and have shared access to Garfield Road will not be a detriment to the public good and will not impair the intent and purpose of the City's subdivision regulations. The proposed land divisions are also compatible with the surrounding land uses, do not impact the roads, and will have no impact on public utilities or public services.

Should you have any questions or need additional information, please let me know. Thank you for the City Council's consideration of this appeal.

Respectfully submitted,

YERS & MYERS, PLLC Mym

RLM/cs



RECEIVED

APR 0 1 2021 ASSESSING DEPT CITY OF NOVI

### CITY OF NOVI 45175 Ten Mile Road Novi, MI 48375

# **APPLICATION FOR LAND DIVISION/COMBINATION**

TO THE CITY ASSESSOR OF THE CITY OF NOVI, OAKLAND COUNTY, MICHIGAN: I (We) the undersigned do hereby make application to the City Assessor to divide, combine, or otherwise reconfigure the parcel(s) herein described. In support of this application, the following facts are shown:

Is this division for the purpose of sale, lease of more than one year, or building development?

	Yes No
	FILL OUT ITEM #1 FOR PLATTED LOTS OR ITEM #2 FOR ACREAGE PARCELS
1,,	The property to be divided/combined is part of a recorded plat located in Section, having an address of, and is
	known as Lot(s) of Subdivision.
2.	The property to be divided/combined is acreage, is not part of a recorded plat, and is located in Section 32, having an address of 21850 Garfield Road, Northville, MI
	Parcel Identification Number 22-32-100-017 Original Acreage 5.97
	Parcel Identification Number Original Acreage
3.	It is requested that the above referenced parcel(s) be divided/combined into $3$ new parcels.
4.	THE PROPERTY TO BE DIVIDED/COMBINED IS OWNED BY: NAME: Scott T. Hoag and Lisa G. Hoag

	0000 1.110	ag and Lisa O.	поад					
ADDRESS:	S: 21850 Garfield Road							
CITY, ST, ZIP:	Northville, I	Michigan 4816	57					
PHONE: (734)	812-1685	0	DATE:	3/31/2021				
OWNER SIGN	ATURE:	tisa	1) Hone					

I (We), the above signed, am the legal owner(s) of the above referenced property, and hereby request  $V_{er. 3.1.2018}$ 

1. I.

the division of said property per the attached surveys.

1. 1

This a	pplication must be signed by all persons who have any legal or equitable interest in the parent
parce	l(s). Attach additional ownership information and signatures as necessary.
5.	Petitioner Information (if different from the owner) Roger L. Myers Petitioner Name Petitioner Signature and Date
	City, State, Zip code915 N. Michigan Avenue, Howell, Michigan 48843
6.	TAX BILLING INFORMATION
	Please indicate the name and address information for each new parcel. A. Scott T. Hoag and Lisa G. Hoag B. Scott T. Hoag and Lisa G. Hoag
	D. Stort T. Hoag and Lisa O. Hoag
	21850 Garfield Road 21850 Garfield Road
	Northville, Michigan 48167 Northville, Michigan 48167
	C. Scott T. Hoag and Lisa G. Hoag D 21850 Garfield Road Northville, Michigan 48167
7.	Will a transfer(s) of ownership occur as the result of this division? <u>No</u> If yes, complete and attach Michigan State Tax Commission form(s) L-4260.
8.	Will the parent parcel(s) have any unallocated divisions under the land division act? NO If yes, complete and attach Michigan State Tax Commission form L-4260a.
	E OF MICHIGAN ) ) SS: NTY OF OAKLAND )
The fo	regoing instrument was acknowledged before me this $31^{st}$ day of $M_{crel}$ , $3021$ .
	mmission expires: <u>15/2029</u> Notary Public <u>Wyne</u> County, Michigan
Ver. 3.1.20	ANDREW BECHTEL Notary Public - State of Michigan County of Wayne My Commission Expires Aug 15, 2024 Acting in the County of W-700 3

OAKLAND COUNTY TREASURERS CERTIFICATE This is to certify that there are no delinquent property taxes as of this date owed to our office on this property. No representation is made as to the status of any taxes, tax liens or titles cwed to any other entities.

ſ

١

FEB 2 7 2020

5.00 ANDREW E. MEISNER, County Treasurer Sec. 135, Act 206, 1893 as amended



#### WARRANTY DEED

KNOW ALL PERSONS BY THESE PRESENTS: That Scott T. Hoag and Lisa G. Hoag, husband and wife (each, a "Grantor" and collectively, the "Grantors"), whose address is 21850 Garfield Road, Northville, Michigan 48167, convey and warrant to themselves, Scott T. Hoag and Lisa G. Hoag, as tenants by the entireties, for both of their lifetimes, certain property located in the City of Novi, County of Oakland, State of Michigan, being more particularly described on Exhibit A attached hereto and made a part hereof (the "Property"), for the sum of One and 00/100 Dollar (\$1.00), subject to: (a) real estate taxes and assessments affecting the Property which are not yet due and payable, and (b) building and use restrictions, easements and zoning ordinances of record, coupled with an unrestricted power to convey the Property during both of their lifetimes, pursuant to Land Title Standard 9.3. This power to convey creates a general inter vivos power of appointment for the Grantors acting together during their joint lifetimes and for each Grantor upon the death of one of them, which includes the power to sell, gift, mortgage and lease (or otherwise dispose of) the Property and to retain the proceeds from the conveyance. If the Grantors have not previously conveyed the Property prior to their deaths, their entire interest in the Property will pass to the Hoag Revocable Joint Living Trust dated February 19, 2020, as the same may be modified or amended, the address of which is 21850 Garfield Road, Northville, Michigan 48167.

Grantors grant to the grantee the right to make all permitted divisions under Section 108 of the Land Division Act, Act No. 288 of the Public Acts of 1967, if any. This property may be located within the vicinity of farmland or a farm operation. Generally accepted agricultural and management practices that may generate noise, dust, odors and other associated conditions may be used and are protected by the Michigan Right to Farm Act.

This Warranty Deed is: (i) exempt from County Real Estate Transfer Tax pursuant to MCL 207.505(a); (ii) exempt from State Real Estate Transfer Tax pursuant to MCL 207.526(a); and (iii) an exempt transfer of ownership pursuant to MCL 211.27a(7)(c).

[Signatures and notary appear on following page]

OK - AB

Dated: February 19, 2020

1

Scott T. Hoan

Lisa G. Hoag

STATE OF MICHIGAN ) ) ss. COUNTY OF OAKLAND )

J. LEE MCKINLEY II NOTARY PUBLIC, OAKLAND CO., MI MY COMMISSION EXPIRES NOV. 14, 2022

Lee McKinley II, Notary Public Oakland County, Michigan Acting in Oakland County, Michigan My Commission Expires: November 14, 2022

DRAFTED BY AND WHEN RECORDED RETURN TO:

J. Lee McKinley II, Esq., Of Counsel Sellers, P.C. 32400 Telegraph Road, Suite 104 Bingham Farms, Michigan 48025 SEND TAX BILLS TO:

Grantee

#### EXHIBIT A

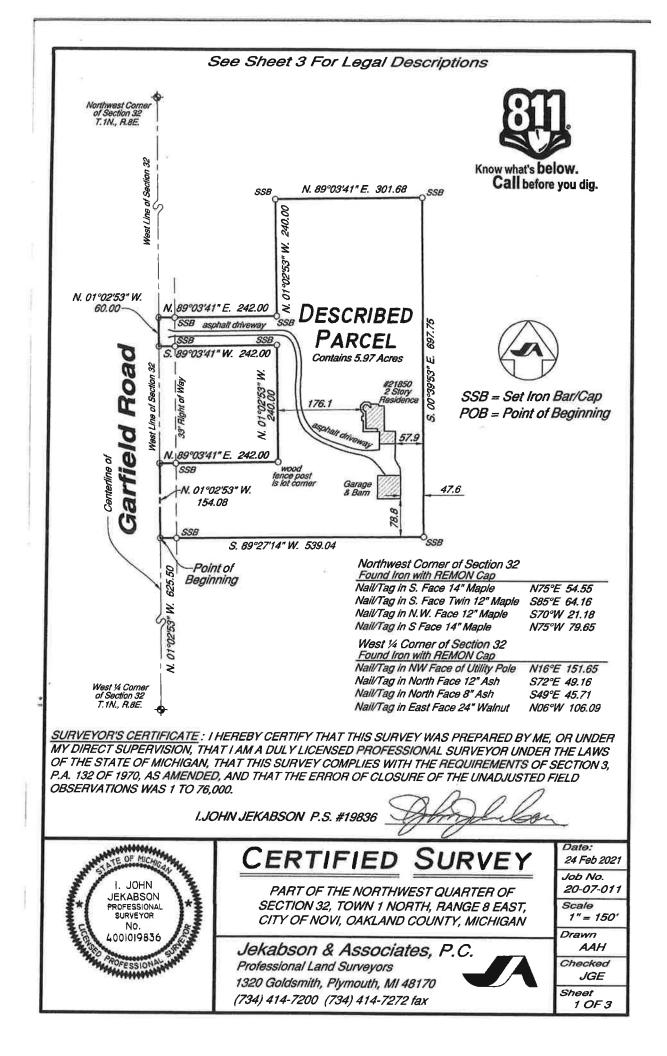
#### LEGAL DESCRIPTION

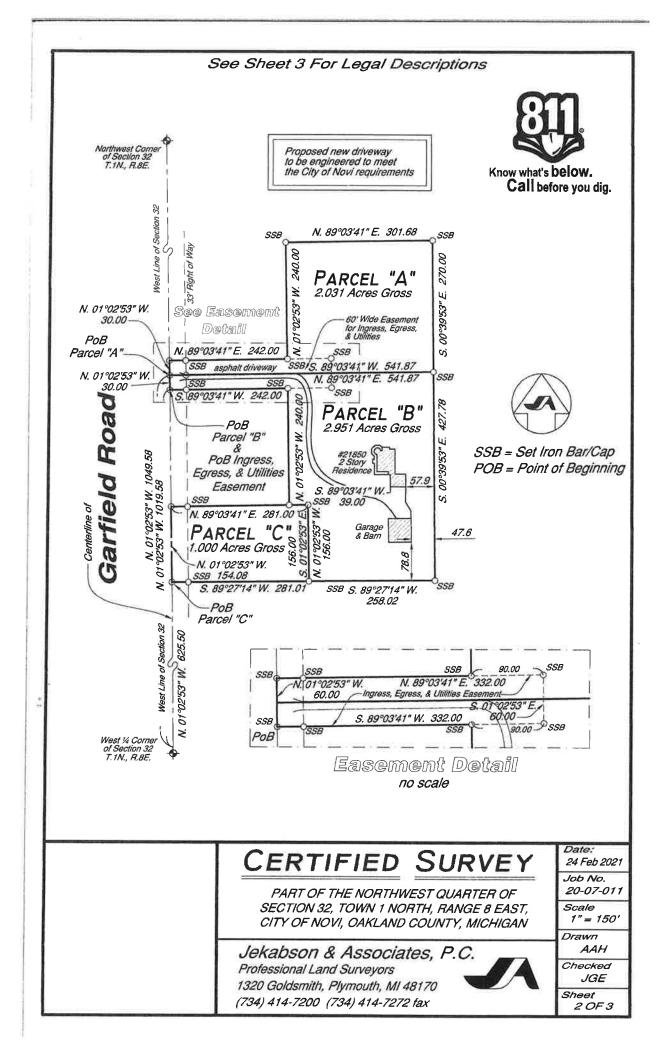
Real Property situated in the City of Novi, County of Oakland, State of Michigan, being more particularly described as:

Part of the Northwest 1/4 of Section 32, Town 1 North, Range 8 East, City of Novi, Oakland County, Michigan, described as: Commencing at the West 1/4 corner of said Section 32, thence North 01 degree 02 minutes 53 seconds West along the West line of said Section, a distance of 625.5 feet to the Point of Beginning; thence continuing Northerly along said line, a distance of 154.08 feet thence North 89 degrees 03 minutes 41 seconds East, a distance of 242.00 feet; thence North 01 degree 02 minutes 53 seconds West, a distance of 242.00 feet; thence North 01 degree 02 minutes 55 seconds West, a distance of 242.00 feet; thence North 01 degree 02 minutes 55 seconds West, a distance of 60.00 feet; thence North 01 degree 03 minutes 41 seconds East, a distance of 242.00 feet; thence North 01 degree 03 minutes 41 seconds East, a distance of 242.00 feet; thence North 01 degree 03 minutes 41 seconds East, a distance of 60.00 feet; thence North 01 degrees 03 minutes 41 seconds East, a distance of 60.00 feet; thence North 89 degrees 03 minutes 41 seconds East, a distance of 60.00 feet; thence North 89 degrees 03 minutes 41 seconds East, a distance of 242.00 feet; thence North 89 degrees 03 minutes 41 seconds East, a distance of 301.68 feet; thence South 89 degrees 39 minutes 53 seconds East, a distance of 697.75 feet; thence South 89 degrees 27 minutes 14 seconds East, a distance of 539.04 feet to the Point of Beginning.

Commonly Known As:	21850 Garfield Road, Northville, MI 48167		
Parcel Identification Number:	22-32-100-017		

3





#### ORIGINAL LEGAL DESCRIPTION:

TAX ID #: 22-32-100-017

LAND IN THE CITY OF NOVI, OAKLAND COUNTY, MICHIGAN, DESCRIBED AS:

PART OF THE NORTHWEST QUARTER OF SECTION 32, TOWN 1 NORTH, RANGE 8 EAST, CITY OF NOVI, OAKLAND COUNTY, MICHIGAN, DESCRIBED AS: BEGINNING AT A POINT DISTANT NORTH 01°02'53" WEST, 625.50 FEET FROM THE WEST QUARTER CORNER; THENCE NORTH 01°02'53" WEST 154.08 FEET; THENCE NORTH 89°03'41" EAST, 242.00 FEET; THENCE NORTH 01°02'53" WEST 240.00 FEET; THENCE SOUTH 89°03'41" WEST 242.00 FEET; THENCE NORTH 01°02'53" WEST 60.00 FEET; THENCE NORTH 89°03'41" EAST 242.00 FEET; THENCE NORTH 01°02'53" WEST 240.00 FEET; THENCE NORTH 89°03'41" EAST 242.00 FEET; THENCE NORTH 01°02'53" WEST 240.00 FEET; THENCE NORTH 89°03'41" EAST 301.68 FEET; THENCE SOUTH 00°39'53" EAST 697.75 FEET; THENCE SOUTH 89°27'14" WEST 539.04 FEET TO THE POINT OF BEGINNING. CONTAINS 5.97 ACRES.

#### DESCRIPTIONS AFTER SURVEY:

#### PARCEL A

PART OF THE NORTHWEST QUARTER OF SECTION 32, TOWN 1 NORTH, RANGE 8 EAST, CITY OF NOVI, OAKLAND COUNTY, MICHIGAN, DESCRIBED AS: COMMENCING AT THE WEST QUARTER CORNER OF SECTION 32; THENCE ALONG THE WEST LINE OF SECTION 32 AND THE CENTERLINE OF GARFIELD ROAD, NORTH 01°02'53" WEST, 1049.58 FEET TO THE POINT OF BEGINNING; THENCE CONTINUING ALONG THE WEST LINE OF SECTION 32 AND THE CENTERLINE OF GARFIELD ROAD, NORTH 01 º02'53" WEST, 30.00 FEET; THENCE NORTH 89°03'41" EAST, 242.00 FEET; THENCE NORTH 01°02'53" WEST 240.00 FEET; THENCE NORTH 89°03'41 EAST, 301.68 FEET; THENCE SOUTH 00°39'53" EAST 270.00 FEET; THENCE SOUTH 89°03'41" WEST 541.87 FEET TO THE POINT OF BEGINNING. CONTAINS 2.031 ACRES GROSS. SUBJECT TO AND TOGETHER WITH A 60.00 FOOT WIDE EASEMENT FOR INGRESS, EGRESS, AND UTILITIES DESCRIBED AS: COMMENCING AT THE WEST QUARTER CORNER OF SECTION 32; THENCE ALONG THE WEST LINE OF SECTION 32 AND THE CENTERLINE OF GARFIELD ROAD, NORTH 01°02'53" WEST, 1019.58 FEET TO THE POINT OF BEGINNING; THENCE CONTINUING ALONG THE WEST LINE OF SECTION 32 AND THE CENTERLINE OF GARFIELD ROAD, NORTH 01°02'53" WEST 60.00 FEET; THENCE NORTH 89°03'41" EAST, 332.00 FEET; THENCE SOUTH 01°02'53" EAST 60.00 FEET; THENCE SOUTH 89°03'41" WEST 332.00 FEET TO THE POINT OF BEGINNING. SUBJECT TO THE RIGHTS OF THE PUBLIC OVER THE EAST 33.00 FEET OF GARFIELD ROAD. SUBJECT TO EASEMENTS AND RESTRICTIONS OF RECORD.

#### PARCEL B

PART OF THE NORTHWEST QUARTER OF SECTION 32, TOWN 1 NORTH, RANGE 8 EAST, CITY OF NOVI, OAKLAND COUNTY, MICHIGAN, DESCRIBED AS: COMMENCING AT THE WEST QUARTER CORNER OF SECTION 32; THENCE ALONG THE WEST LINE OF SECTION 32 AND THE CENTERLINE OF GARFIELD ROAD, NORTH 01º02'53" WEST 1019.58 FEET TO THE POINT OF BEGINNING; THENCE CONTINUING ALONG THE WEST LINE OF SECTION 32 AND THE CENTERLINE OF GARFIELD ROAD, NORTH 01°02'53" WEST, 30.00 FEET, THENCE NORTH 89°03'41" EAST, 541.87 FEET; THENCE SOUTH 00°39'53" EAST, 427.78 FEET; THENCE SOUTH 89°27'14" WEST, 258.02 FEET; THENCE NORTH 01°02'53" WEST 156.00 FEET; THENCE SOUTH 89°03'41" WEST 39.00 FEET; THENCE NORTH 01 °02'53" WEST 240.00 FEET; THENCE SOUTH 89°03'41" WEST 242.00 FEET TO THE POINT OF BEGINNING. CONTAINS 2.951 ACRES GROSS. SUBJECT TO AND TOGETHER WITH A 60.00 FOOT WIDE EASEMENT FOR INGRESS, EGRESS AND UTILITIES DESCRIBED AS: COMMENCING AT THE WEST QUARTER CORNER OF SECTION 32; THENCE ALONG THE WEST LINE OF SECTION 32 AND THE CENTERLINE OF GARFIELD ROAD, NORTH 01 °02'53" WEST 1019.58 FEET TO THE POINT OF BEGINNING; THENCE CONTINUING ALONG THE WEST LINE OF SECTION 32 AND THE CENTERLINE OF GARFIELD ROAD, NORTH 01°02'53" WEST 60.00 FEET; THENCE NORTH 89°03'41" EAST 332.00 FEET; THENCE SOUTH 01°02'53" EAST 60.00 FEET; THENCE SOUTH 89°03'41" WEST 332.00 FEET THE POINT OF BEGINNING. SUBJECT TO THE RIGHTS OF THE PUBLIC OVER THE EAST 33.00 FEET OF GARFIELD ROAD. SUBJECT TO EASEMENTS AND RESTRICTIONS OF RECORD.

#### PARCEL C

PART OF THE NORTHWEST QUARTER OF SECTION 32, TOWN 1 NORTH, RANGE & EAST, CITY OF NOVI, OAKLAND COUNTY, MICHIGAN, DESCRIBED AS: COMMENCING AT THE WEST QUARTER CORNER OF SECTION 32; THENCE ALONG THE WEST LINE OF SECTION 32 AND THE CENTERLINE OF GARFIELD ROAD, NORTH 01°02'53" WEST 625.50 FEET TO THE **POINT OF BEGINNING**; THENCE CONTINUING ALONG THE WEST LINE OF SECTION 32 AND THE CENTERLINE OF GARFIELD ROAD, NORTH 01°02'53" WEST 154.08 FEET; THENCE NORTH 89°03'41" EAST 281.00 FEET; THENCE SOUTH 01°02'53" EAST 156.00 FEET; THENCE SOUTH 89°27'14" WEST 281.01 FEET TO THE **POINT OF BEGINNING**. CONTAINS 1.000 ACRES GROSS. SUBJECT TO THE RIGHTS OF THE PUBLIC OVER THE EAST 33.00 FEET OF GARFIELD ROAD. SUBJECT TO EASEMENTS AND RESTRICTIONS OF RECORD.

1213		
	CERTIFIED SURVEY	Date: 24 Feb 2021
	PART OF THE NORTHWEST QUARTER OF	Јоь No. 20-07-011
	SECTION 32, TOWN 1 NORTH, RANGE & EAST, CITY OF NOVI, OAKLAND COUNTY, MICHIGAN	Scale 1"= 150'
	Jekabson & Associates, P.C.	Drawn AAH
	Professional Land Surveyors 1320 Goldsmith, Plymouth, MI 48170	Checked JGE
	(734) 414-7200 (734) 414-7272 fax	Sheet 3 OF 3