

PLANNING COMMISSION AGENDA

CITY OF NOVI Regular Meeting

November 13, 2019 7:00 PM

Council Chambers | Novi Civic Center 45175 W. Ten Mile (248) 347-0475

COMMISSION MEMBERS: Anthony, Avdoulos, Ferrell, Gronachan, Lynch, Maday, Pehrson

The Planning Commission wishes to advise the general public that all remarks shall be limited to https://doi.org/10.2013/ divise the general public that all remarks shall be limited to https://doi.org/10.2013/ divise the general public that all remarks shall be limited to https://doi.org/10.2013/ divise the general public that all remarks shall be limited to https://doi.org/10.2013/ divise the general public that all remarks shall be limited to https://doi.org/10.2013/ divise the general public that all remarks shall be limited to https://doi.org/10.2013/ divise the general public that all remarks shall be limited to https://doi.org/10.2013/ divise the first shall be limited to ten minutes.

No person, other than a Commission member, shall address an issue for public hearing following the closing of that public hearing by the Chairperson (except during Audience Participation).

The above participation policy is outlined in Sections 3.4 and 3.8 of the Planning Commission By-Laws and Rules of Procedure.

CALL TO ORDER

ROLL CALL

PLEDGE OF ALLEGIANCE

APPROVAL OF AGENDA

AUDIENCE PARTICIPATION

CORRESPONDENCE

COMMITTEE REPORTS

CITY PLANNER REPORT

CONSENT AGENDA - REMOVALS AND APPROVALS

PUBLIC HEARINGS

1. KEFORD COLLISION AND TOWING JSP 18-31 DETAILS

Public hearing at the request of Keford Collision & Towing for Planning Commission's approval of the Preliminary site plan, Wetland permit, and Storm water management plan. The subject property is currently zoned I-2 (General Industrial) with an associated Planned Rezoning Overlay (PRO) Agreement. The subject property is approximately 7.61 acres and is located on the south side of Grand River Avenue between Taft Road and Novi Road in Section 15. The applicant proposes to use the existing building for an auto body collision repair shop along with an accessory use of car rental services and to install an enclosed storage yard in the rear yard for towed vehicles of up to 160 spaces.

MATTERS FOR CONSIDERATION

1. APPROVAL OF THE OCTOBER 30, 2019 PLANNING COMMISSION MINUTES. DETAILS

CONSENT AGENDA REMOVALS FOR COMMISSION ACTION

SUPPLEMENTAL ISSUES

AUDIENCE PARTICIPATION

ADJOURNMENT

SCHEDULED AND ANTICIPATED MEETINGS

TUES	11/19/19	ZONING BOARD OF APPEALS	7:00 PM
MON	11/25/19	CITY COUNCIL MEETING	7:00 PM
MON	12/09/19	CITY COUNCIL MEETING	7:00 PM
TUES	12/10/19	ZONING BOARD OF APPEALS	7:00 PM
WED	12/11/19	PLANNING COMMISSION	7:00 PM
MON	12/16/19	CITY COUNCIL MEETING	7:00 PM
MON	01/06/20	CITY COUNCIL MEETING	7:00 PM
TUES	01/14/20	ZONING BOARD OF APPEALS	7:00 PM
WED	01/15/20	PLANNING COMMISSION	7:00 PM

NOTICE: Full plan sets available to view at the Community Development Department.

People with disabilities needing accommodations for effective participation in this meeting should contact the City Clerk at 248.347.0456 at least seven business days in advance of the meeting. An attempt will be made to make reasonable accommodations.



KEFORD COLLISION AND TOWING JSP 18-31

KEFORD COLLISION AND TOWING JSP 18-31

Public hearing at the request of Keford Collision & Towing for Planning Commission's approval of the Preliminary site plan, Wetland permit, and Storm water management plan. The subject property is currently zoned I-2 (General Industrial) with an associated Planned Rezoning Overlay (PRO) Agreement. The subject property is approximately 7.61 acres and is located on the south side of Grand River Avenue between Taft Road and Novi Road in Section 15. The applicant proposes to use the existing building for an auto body collision repair shop along with an accessory use of car rental services and to install an enclosed storage yard in the rear yard for towed vehicles of up to 160 spaces.

REQUIRED ACTION

Approve/deny the Preliminary Site Plan, Phasing Plan, Wetland Permit, and Stormwater Management Plan.

REVIEW	RESULT	DATE	COMMENTS
Planning	Approval recommended	10-07-19	 A Planning Commission approval is required for any proposed use for the smaller building, when the use is determined. Items to be addressed on the Final Site Plan submittal.
Engineering	Approval recommended	10-10-19	 Items to be addressed on the Final Site Plan submittal.
Landscaping	Approval recommended	9-30-19	• Items to be addressed on the Final Site Plan submittal.
Wetlands	Approval recommended	10-07-19	Items to be addressed on the final site plan submittal.
Traffic	Approval recommended	10-09-19	 20 feet clear fire land should be maintained within outside storage yard. Items to be addressed on the Final Site Plan submittal.
Façade	Approval recommended	10-17-19	No additional comments
Fire	Approval recommended	09-24-19	Items to be addressed on the Final Site Plan submittal.

MOTION SHEET

Approval - Preliminary Site Plan

In the matter of Keford Collision and Towing JSP 18-31, motion to **approve** the <u>Preliminary Site Plan</u> based on and subject to the following:

- a. The applicant shall include the revised demarcation plan sent via email dated 10-31-19 as part of the final site plan submittal, to maintain a clear fire lane in the outside storage yard area;
- b. The site plan shall be subject to conditions of the Keford Collision and Towing Planned Rezoning Overlay agreement;
- c. The findings of compliance with Ordinance standards in the staff and consultant review letters, and the conditions and items listed in those letters, as well as all of the terms and conditions of the PRO Agreement as approved, with these items being addressed on the Final Site Plan; and
- d. (additional conditions here if any)

(This motion is made because the plan is otherwise in compliance with Article 3, Article 4 and Article 5 of the Zoning Ordinance and all other applicable provisions of the Ordinance.)

-AND-

Approval - Wetland Permit

In the matter of In the matter of Keford Collision and Towing JSP 18-31, motion to **approve** the <u>Wetland Permit</u> based on and subject to the following:

- a. The findings of compliance with Ordinance standards in the staff and consultant review letters, and the conditions and items listed in those letters being addressed on the Final Site Plan; and
- b. (additional conditions here if any)

(This motion is made because the plan is otherwise in compliance with Chapter 12, Article V of the Code of Ordinances and all other applicable provisions of the Ordinance.)

-AND-

Approval – Stormwater Management Plan

In the matter of In the matter of Keford Collision and Towing JSP 18-31, motion to **approve** the <u>Stormwater Management Plan</u>, based on and subject to:

- a. The findings of compliance with Ordinance standards in the staff and consultant review letters, and the conditions and items listed in those letters being addressed on the Final Site Plan; and
- b. (additional conditions here if any)

(This motion is made because it otherwise in compliance with Chapter 11 of the Code of Ordinances and all other applicable provisions of the Ordinance.)

-OR-

<u>Denial - Preliminary Site Plan</u>

In the matter of In the matter of Keford Collision and Towing JSP 18-31, motion to **deny** the Preliminary Site Plan... (because the plan is not in compliance with Article 3, Article 4

and Article 5 of the Zoning Ordinance and all other applicable provisions of the Ordinance.)

-AND-

Denial- Wetland Permit

In the matter of Keford Collision and Towing JSP 18-31, motion to **deny** the <u>Wetland Permit</u>... (because the plan is not in compliance with Chapter 12, Article V of the Code of Ordinances and all other applicable provisions of the Ordinance.)

-AND-

Denial - Stormwater Management Plan

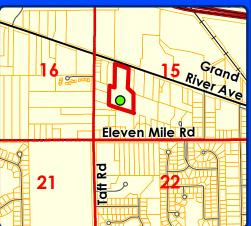
In the matter of Keford Collision and Towing JSP 18-31, motion to **deny** the <u>Stormwater Management Plan</u>... (because the plan is not in compliance with Chapter 11 of the Code of Ordinances and all other applicable provisions of the Ordinance.)

MAPS Location Zoning Future Land Use **Natural Features**

JSP 18-31 KEFORD COLLISION AND TOWING

Location





LEGEND





City of Novi

Dept. of Community Development City Hall / Civic Center 45175 W Ten Mile Rd Novi, MI 48375 cityofnovi.org

Map Author: Sri Komaragiri Date:10/25/19 Version #: 1

Fee 0 35 70 140 210



1 inch = 164 feet

MAP INTERPRETATION NOTICE

JSP 18-31 KEFORD COLLISION AND TOWING

Zoning





LEGEND

Zoning Overlay

Overlay Name

Exposition (EXO)

/// Planned Rezoning (PRO)

R-A: Residential Acreage

R-1: One-Family Residential District

R-2: One-Family Residential

R-4: One-Family Residential District

EXO: OST District with EXO Overlay

I-1: Light Industrial District

I-2: General Industrial District

OST: Office Service Technology



City of Novi

Dept. of Community Development City Hall / Civic Center 45175 W Ten Mile Rd Novi, MI 48375 cityofnovi.org

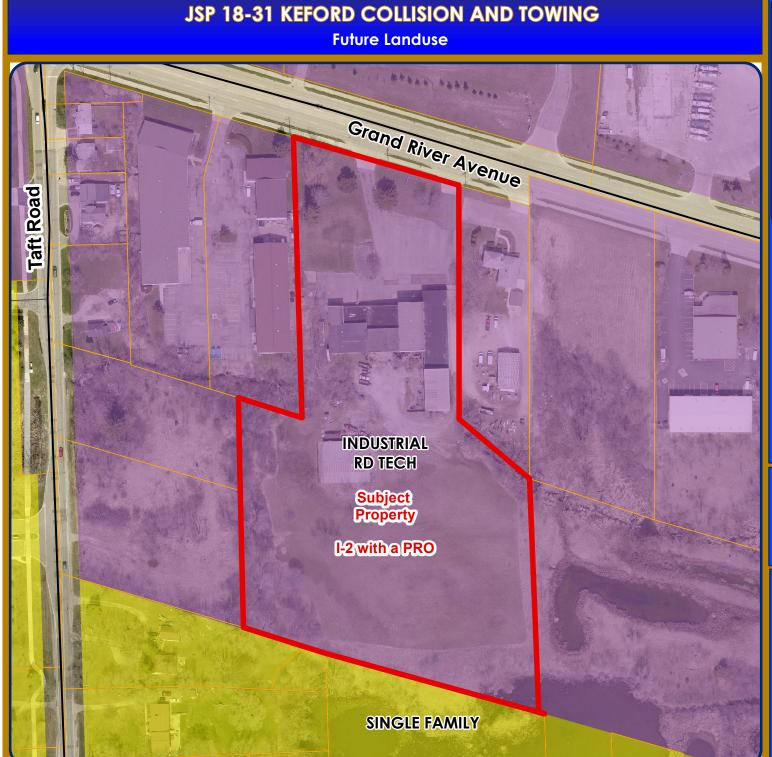
Map Author: Sri Komaragiri Date:10/25/19 Version #: 1

Fee 0 35 70 140 210



1 inch = 164 feet

MAP INTERPRETATION NOTICE





LEGEND

FUTURE LAND USE

Single Family

Office RD Tech

Industrial RD Tech

Regional Commercial

Educational Facility

Private Park



City of Novi

Dept. of Community Development City Hall / Civic Center 45175 W Ten Mile Rd Novi, MI 48375 cityofnovi.org

Map Author: Sri Komaragiri Date:10/25/19 Version #: 1

Fee 0 35 70 140 21



1 inch = 164 feet

MAP INTERPRETATION NOTICE

JSP 18-31 KEFORD COLLISION AND TOWING

Natural Features





LEGEND

WETLANDS

WOODLANDS



City of Novi

Dept. of Community Development City Hall / Civic Center 45175 W Ten Mile Rd Novi, MI 48375 cityofnovi.org

Map Author: Sri Komaragiri Date:10/25/19 Version #: 1

0 35 70 140 210

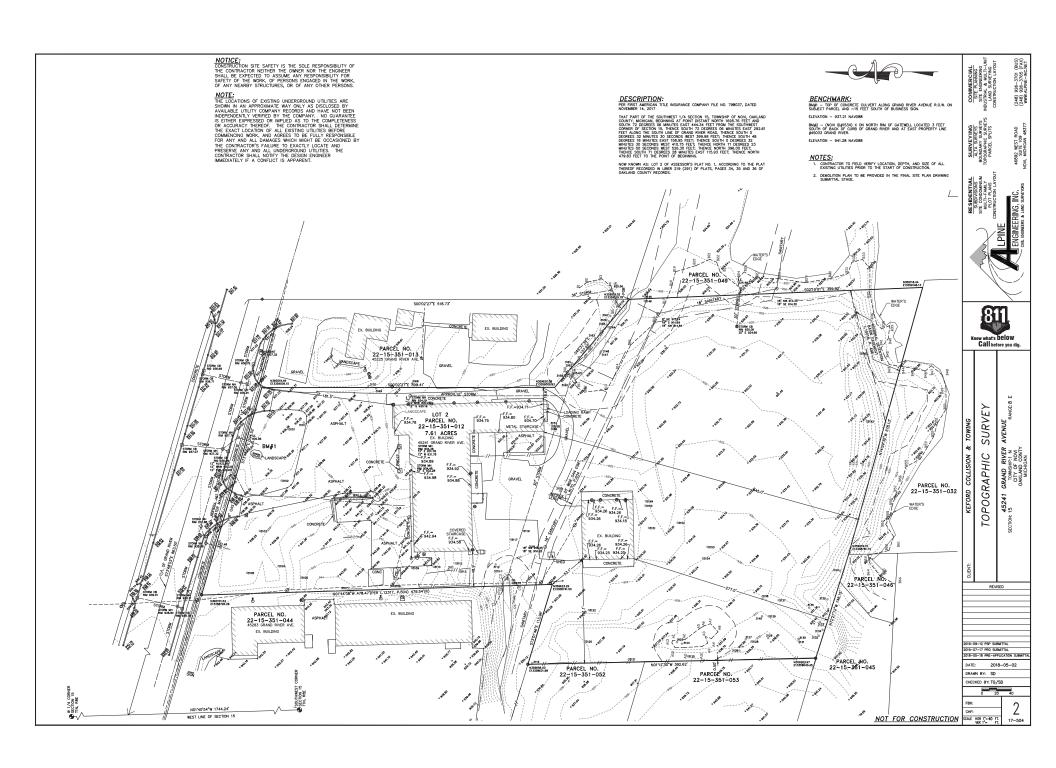


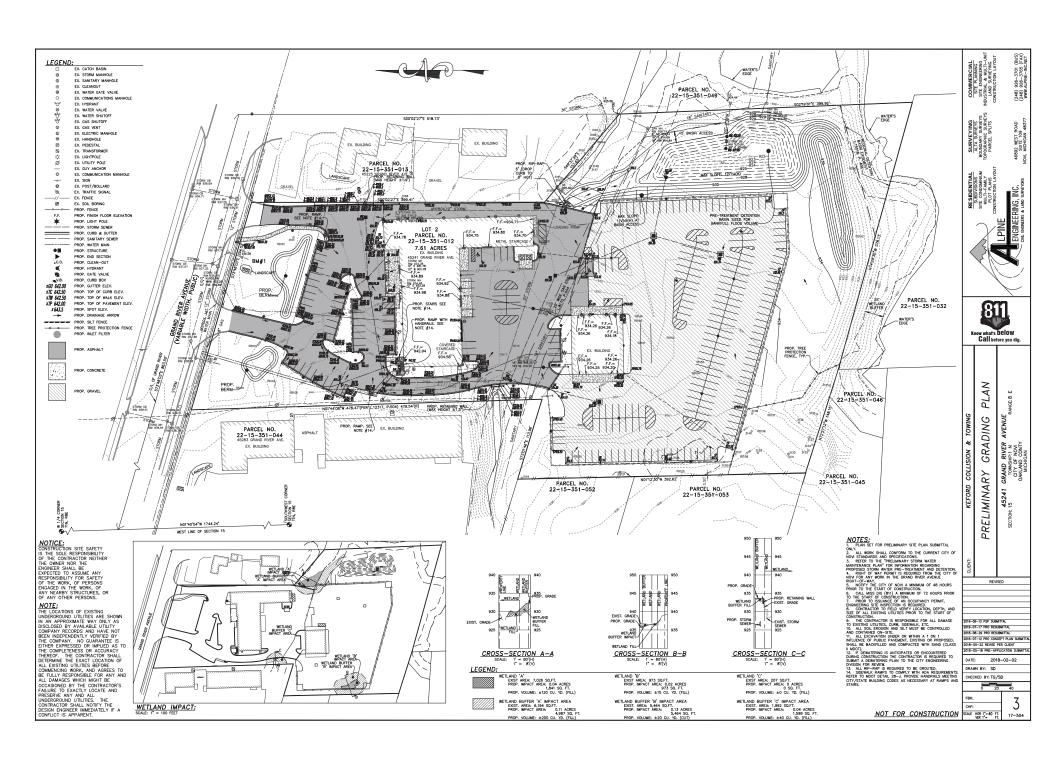
1 inch = 164 feet

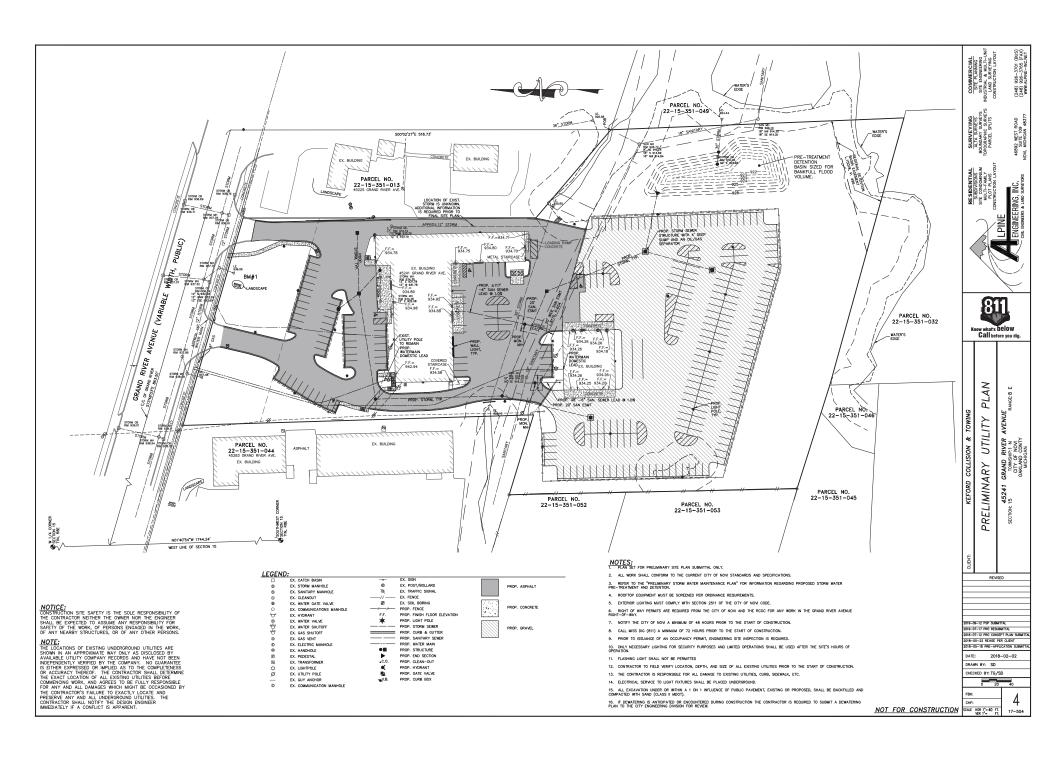
MAP INTERPRETATION NOTICE

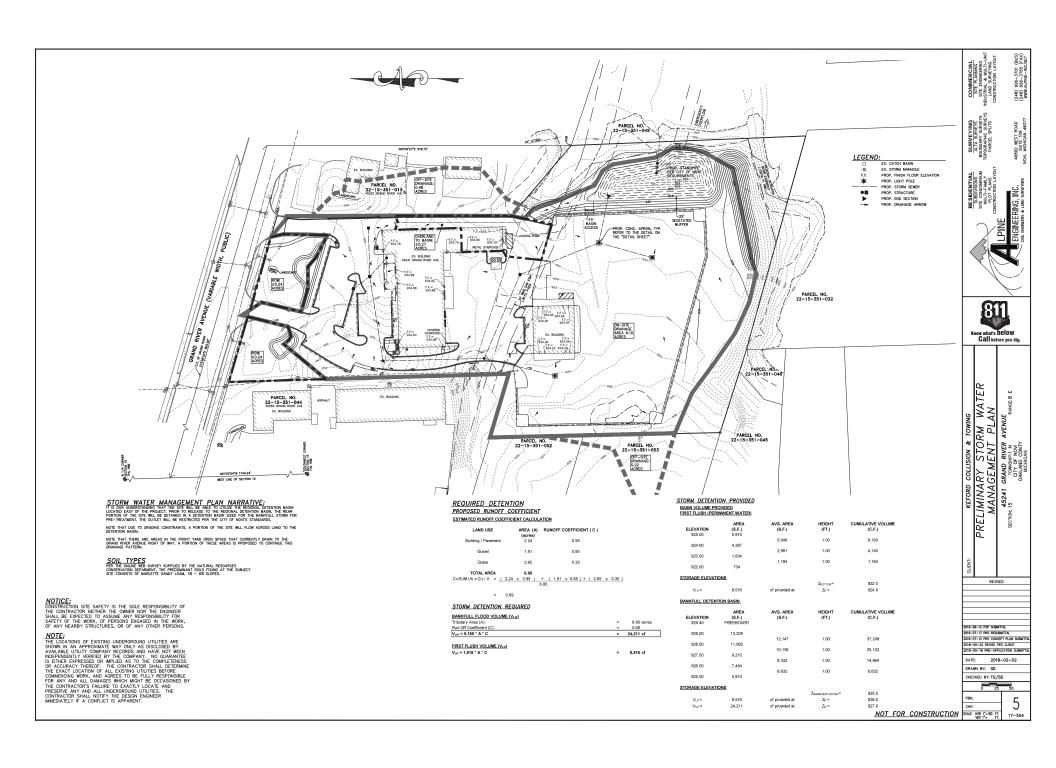
SITE PLAN (Full plan set available for viewing at the Community Development Department.)

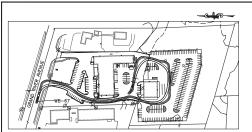
APPLICANT: ARCHITECT: 926-3701 (BUS) 926-3765 (FAX) ALPINE-INC.NET CITYSCAPE ARCHITECTS, INC. 40850 GRAND RIVER AVE., SUITE 200 NOVI, MI 48375 PHONE: 248-471-7877 FAX: 248-471-7868 AFFLICANT: KEFORD COLLISION & TOWNG 39586 GRAND RIVER AVE. NOVI, MI 48375 CONTACT: TOM HERRINGTON PHONE: 248-478-7815 FAX: 248-478-0520 PROPOSED KEFORD COLLISION & TOWING 248) 248) WWW.A SURVEYOR/ENGINEER: ALPINE ENGINEERING, INC. 46892 WEST ROAD, SUITE 109 NOVI, MI 48377 PHONE: 248-926-3701 FAX: 248-926-3765 PRELIMINARY SITE PLAN OWNER: L V PHEIL 26990 HAMPSTEAD BLVD FARMINGTON HILLS, MI 48331 CITY OF NOVI, OAKLAND COUNTY SITE DATA: LOCATION MAP 7.61 ACRES 22-15-351-012 LANDSCAPE ARCHITECT: ALLEN DESIGN 557 CARPENTER NORTHVILLE, MI 48167 PHONE: 248-467-466 OWNER: CITY OF NOVI ZONED I-1 LIGHT INDUSTRIAL USE: REGIONAL DETENTION BASIN I-1 LIGHT INDUSTRIAL I-2 PLANNED REZONING OVERLAY OWNER: CITY OF NOVI ZONED R-4 ONE-FAMILY RESIDENTIAL USE: REGIONAL DETENTION BASIN MAIN BUILDING HEIGHT: VARIES FROM ±11' TO ±33' ACCESSORY BUILDING HEIGHT: ±25' PRE-TREATMENT SEE BELOW LEFT FOR SETBACKS CHART DETENTION BASIN SIZED FOR BANKFULL FLOOD VOLUME ECUSED A MANNE CLUSON AND TOWNO)(ANN BUILDING): AUTOMOBIC SERVIC STRAUMENTS BUT (2) SPACE FOR EACH SERVIC BAY, PLUS (1) SPACE FOR EVERY BUT (2) SPACE FOR EACH SERVIC BAY, PLUS (1) SPACE FOR EVERY BUT (2) SPACE BAYS 1 STRAUMENTS 2 STRAUMENTS 2 STRAUMENTS 3 STRAUMENTS 5 STRAUMENTS 5 STRAUMENTS 5 STRAUMENTS 5 STRAUMENTS 5 STRAUMENTS 5 STRAUMENTS LIGHT -WETLAND PARCEL NO. 22-15-351-049 TENANT &2 (SPECULATIVE CAR RENTAL)(MAIN BUILDING); RETAIL STORES EXCEPT AS OTHERWISE SPECIFIED HEREIN: ONE (1) SPACE FOR EACH TWO HUNDRED (200) SQUARE FEET GROSS LEASEABLE FLOOR AREA = 2,318/2000 = 12 SPACES ZONED I-1 (6) | | | | | | | TOTAL REQUIRED: 78 SPACES PUBLIC)_ 81 PROVINCE PARKING: C/E PARKING: C/E PARKING (CUSTOMER/EMPLOYEE): 78 FILET PARKING (TOW TRUCKS, TRAILERS): 17 CAR REBTAL PARKING: 10 PRICEL STORAGE: 138 = 263 SPACES (NCLUDING 4 ADA BARRIER FREE SPACES) 7.61 ACRES Know what's below Call before you dig PROPOSED PARKING OCCUPANCY PERCENTAGES: FRONT YARD FRONT YARD TOTAL AREA: 86,937 SQ.FT. PARKING: 7,674 SQ.FT. PARKING COCUPANCY: 11.5% SIDE AND REAR YARDS TOTAL AREA: 243,161 SQ.FT. PARKING: 7,457 SQ.FT. PARKING OCCUPANCY: 3,1% PROP. 8' HIGH SCREENED CHAIN LINK FENCE, TYP, REFER TO "SCREENING FOR CHAIN LINK FENCING" DETAIL ON THE "DETAIL SHEET". REFER TO NOTE #22. PARCEL NO. 22-15-351-032 E. OWNER: CITY OF NOVI ZONED R-4 ONE-FAMILY (VEHICLE STORAGE, TLEET, OR CAR REMATA) **NOTES** **IN MET FOR PREMAMMENT SITE FLAM SURBITATIO, ONLY. **IN MET FOR PREMAMMENT SITE FLAM SURBITATION FOR STANDARDS AND STEEDER-BOOK. **IN MET FOR SHALL CONFORM TO THE CURRENT CITY OF HOW STANDARDS AND STEEDER-BOOK. **IN MET FOR SHALL CONFORM TO THE CURRENT FLAM FOR RECORDANCE. **ADDITION OF THE CURRENT HAS THE SCREEDED FROM THE CITY OF NOW ADDITION FOR THE CORPORATION FROM THE CORPORATION FROM THE CORPORATION FOR THE CORPORATION PLAN SITE PARCEL NO. 22-15-351-046 RIVER HIP:1 N F NOVI D CONTY HIGAN OWNER: CITY OF NOVI ZONED RA RESIDENTIAL ACREAGE USE: REGIONAL DETENTION BASIN GRAND F TOWNSHIF CITY OF OAKLAND (PRELIMINARY PARCEL NO. 22-15-351-044 45283 GRAND RIVER AVE. **1** ZONED I-1 LIGHT INDUSTRIAL CONSTRUCTION. 10. CALL MISS DIG (811) A MINIMUM OF 72 HOURS PROR TO THE START OF CONSTRUCTION. 11. PROR TO ISSUANCE OF AN OCCUPANCY PERMIT, ENGINEERING SITE INSPECTION IS REQUIRED. COMPREN. DE PARSING STALLS (LIVETIM AS SELL AS WORTH ABUTTING A CARD MANISON COMPANION AS CARD AS A CONTROL OF A CONTROL O PARCEL NO. 22-15-351-045 ZONED RA RESIDENTIAL ACREAGE ZONED I-1 LIGHT INDUSTRIAL ZONED I-1 LIGHT INDUSTRIAL 16. CONTRACTOR TO FLACE BOLLANDS 195 MOTIFICATION OF TO PLATE SO, ORB. SERVICE, CTIL. 18. ELECTRICAL SERVICE TO USE! TROTHERS SHALL BE FLACED UNDERWOUND. 18. ELECTRICAL SERVICE TO USE! TROTHERS SHALL BE FLACED UNDERWOUND. 19. THE STATE OF THE SHALL TRAFFIC SIGNING AND STRIPING REQUIREMENTS NOTICE: CONSTRUCTION SITE SAFETY IS THE SOLE CONSTRUCTION SITE SAFETY IS THE SOLE CONSTRUCTION THE CONTRACTOR METHER THE OWNER HOR THE CONNERS SHALL BE EXPECTED TO ASSUME ANY RESPONSIBILITY FOR SAFETY OF THE WORK, OF PERSONS ENGAGED IN THE WORK, OF ANY NEARBY STRUCTURES, OR OF ANY OTHER PERSONS. BUILDING SETBACKS LEGEND EX. TRANSFORMER EX. LIGHTPOLE EX. UTILITY POLE 2019-09-12 PSP SUBMITAL EX. GUY ANCHOR SHEET INDEX: 1 PRELIMINARY SITE PLAN 2 TOPOCRAPHIC SURVEY 3 PRELIMINARY GRADING PLAN 4 PRELIMINARY UTILITY PLAN 5 PRELIMINARY SITOM WATER MANAGEMENT PLAN 6 DETAL SHEET EX. SIGN EX POST/BOLLARO EX. POST/BOLLARD EX. FENCE PROP. FENCE PROP. FINISH FLOOR ELEVATION PROP. LIGHT POLE 018-07-02 REVISE LAYOUT 12 PROP. C/E PARKING 2018-05-22 REVISE PER CLIENT 12 PROP. FLEET PARKING 2018-05-18 PRE-APPLICATION SUBMITT 2018-03-14 SUBMITTAL TO CITY PROP. CAR RENTAL PARKING *NOTE: WHERE A USE ABUTS ANY RESIDENTIAL DISTRICT AND IS NOT SEPARATED THERE BY A THOROUGHFARE AS DESIGNEATED PROP. CURB & GUTTER PROP. VEHICLE STORAGE ANDSCAPE PLANS (PREPARED BY ALLEN DESIGN) DISTRICT AND IS NOT SEPARATED THEREFOR BY A THOROUGHFARE AS DESIGNATED IN 1 CITY'S MASTER PLAN FOR LAND USE, OR A RAUROAD RIGHT-OF-WAY, THE MINMUM DISTANCE A BUILDING SHALL SET BACK FOR A RESIDENTIAL DISTRICT SHALL BE AS FOLLOWS: I-2 DISTRICT, FIVE CIS, FEET OF HORIZONTAL SETBACK FOR EACH FOOT OF DATE: 2018-02-02 -2 LANDSCAPE DETAILS -3 WOODLAND PLAN TRAFFIC SIGNING SCHEDULE DRAWN BY: SD HECKED BY: TG/SD HOTOMETRIC PLAN (PREPARED BY GASSER BUSH) REQUESTED DEVIATIONS 12"x18" RESERVED PARKING ONLY (B) ARCHITECTURAL PLANS (PREPARED BY CITYSCAPE ARCHITECTS, INC.) 7-001 TITLE SHEET 12"x6" VAN ACCESSIBLE (a) 30"X30" DO NOT ENTER OVERALL FLOOR PLANS ENLARGED FIRST FLOOR PLAN EXTERIOR ELEVATIONS R6-1 36"X12" ONE WAY NOT FOR CONSTRUCTION



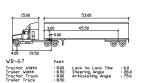


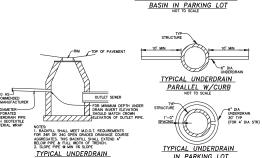






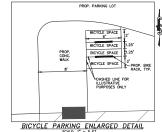
WB-67 TRUCK CIRCULATION PLAN SCALE: 1" = 150"







18" COMPACTED MDOT 21AA AGGREGATE BASE NOTE. CONTRACTOR TO VERIFY CROSS-SECTION WITH GEOTECHNICAL ENGINER, CITY, AND OWNER. CONTRACTOR TO VERIFY LIMITS OF HEAVY DUTY GRAVEL CROSS-SECTION WITH THE OWNER. HEAVY-DUTY GRAVEL CROSS-SECTION



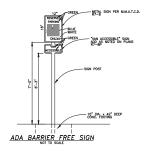
BICYCLE PARKING NOTES:

1. ALL BOYCLE PARKING PARES SHALL BE PAND AND ADJACENT TO A BOYCLE RACK OF THE INVESTOR OF TESTOR, THAT SOULD AND ADJACENT TO A BOYCLE RACK OF THE INVESTOR OF THE INV

ALL BICYCLE PARKING FACILITIES SHALL BE ACCESSIBLE FROM ADJACENT STREET(S) AND PATHWAY(S) VIA A PAVED ROUTE THAT HAS A MINIMUM WIDTH OF SIX (6) FEET. ALL BICYCLE PARKING FACILITIES SHALL BE SEPARATED FROM AUTOMOBILE PARKING SPACES AND ACCESS AISLES BY A RAISED CURB, LANDSCAPE AREA, SIDEWALK, OR OTHER METHOD THAT COMPULES WITH ALL CITY ORDINANCES.

NOTE: REFER TO THE CITY OF NOW PAVING STANDARD DETAILS (SHEET 2 OF 2) FOR CROSS-SECTION.





NOTE: REFER TO THE CITY OF NOW PAVING STANDARD DETAILS (SHEET 2 OF 2) FOR CROSS-SECTION. CONTRACTOR TO VERBY PAVEMENT SECTION WITH GEOTECHNICAL ENGINEER RECOMMENDATIONS

INTEGRAL SIDEWALK AND CURB

DRAWN BY: SD CHECKED BY: TG/SD

6

NOT FOR CONSTRUCTION SCALE HOR !-

100 **FENCEBLOCK** SERIES PROPERTIES 2000000 Parcons Attachment Enlargement ATTACHMENT POINTS EVERY NO 98% BLOCKAGE - FENCESCREEN RANELS WITH 2" POLYPROPPLENE WEBBING FOR EDGE REINFORCEMENT.

- TAR" RRAIS GROMMETS AT TA" ON CENTER ATTACH TO FENCE WITH FENCESCREEN FASTENERS
OR GALHANIZED HOS DIVING. Perspective View Available Colors Basselt Green, Black **ACTUAL HEIGHTS**

PHONE: 1.888.313.6313 SCREENING FOR CHAINLINK FENCING

FENCESCREEN SPECIFICATIONS RESULTS Warp. 20 Web. 10 Warp. - 60 Web. - 30 STRETCHER BAS Material Composition FENCEBLOCK is made from ICON virgin polypropylen Detail Name: 60 Series FENCEBLOCK

ACCESSIBLE PAVEMENT MARKING SYMBOL

NOTICE:
CONSTRUCTION SITE SAFETY IS THE SOLE
RESPONSIBILITY OF THE CONTRACTOR NEITHER THE
OWNER NOR THE ENGINEER SHALL BE EXPECTED TO
ASSUME ANY RESPONSIBILITY FOR SAFETY OF THE
WORK, OF PERSONS ENGAGES IN THE WORK, OF ANY
NARBY STRUCTURES, OR OF ANY OTHER PERSONS.

NEARRY STRUCTURES, OR OF ANY OTHER PERSONS.

NOTE:
THE LOCATIONS OF EXISTING UNDERGROUND UITLIES ARE SHOWN IN AN APPROVIMENT WAY ONLY AS ARE SHOWN IN AN APPROVIMENT WAY ONLY AS COUNTY OF THE SHORT OF

811 Know what's below Call before you dig. SHEET KEFORD COLLISION & RIVER HIP:1 N F NOVI D CONTY HIGAN GRAND R. TOWNSHIP CITY OF I DETAIL 45241 REVISED 2019-09-12 PSP SUBMITTAL 2019-07-17 PRO RESUBMITTAL 2019-03-01 PRO RESUBMITTAL 2018-08-29 PRO RESUMMITTAL 2018-07-12 PRO CONCEPT PLAN SUBMITT 2018-05-12 PRO CORCE FEB CLIENT DATE: 2018-02-02

926-3701 (BUS) 926-3765 (FAX) ALPINE-INC.NET

(248) 9 (248) 9 WWW.A

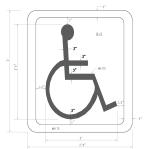
ILLUSTRATIVE BIKE RACK DETAIL

IN PARKING LOT

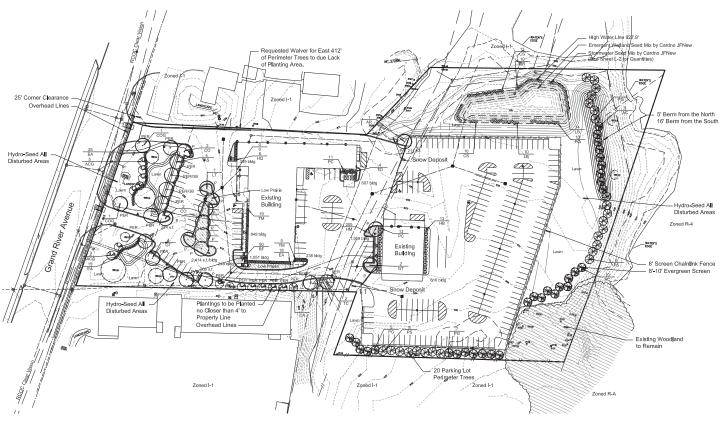
NOTE:
REPER TO THE CITY OF NOW PAVING STANDARD DETAILS (SHEET 2 OF 2) FOR CROSS—SCITION.
CONTRACTOR TO VERBY PAVEMENT SECTION WITH GETECHNICAL ENGINEER RECOMMENDATIONS. BITUMINOUS PAVEMENT CROSS-SECTION

> -SEE PLAN (TYP.) 2% MAX 4" CONCRETE CROSS SLOPE (3500 PSI)-Hereal Court Court 4" COMPACTED SAND MDOT 2NS CONCRETE SIDEWALK DETAIL









1	Prairie	0004	NA:
I OW	Prairie	Seea	IVIIX

		PLS
Botanical Name	Common Name	Ounces/Acre
Permanent Grasses:	Prairie Carex Mix	4.00
Carex spp.		4.00 32.00
Elymus canadensis	Canada Wild Rye	32.00 10.00
Elymus virginicus	Virginia Wild Rye	
Koeleria cristata	June Grass	1.00
Panicum virgatum	Switch Grass	1.00
Schizachyrium scoparium	Little Bluestem	32.00
	Total	80.00
Temporary Cover:		
Avena sativa	Common Oat	360.00
I olium multiflorum	Annual Rve	100.00
	Total	460.00
Forbs:		
Anemone cylindrica	ThimbleWeed	0.50
Asclepias tuberosa	Butterfly MilkWeed	2.00
Aster ericoides	Heath Aster	0.25
Aster laevis	Smooth Blue Aster	0.75
Aster novae-angliae	New England Aster	0.25
Chamaecrista fasciculata	Partridge Pea	14.00
Coreopsis lanceolata	Sand Coreopsis	5.00
Coreopsis tripteris	Tall Coreopsis	3.00
Dalea candida	White Prairie Clover	1.50
Desmodium canadense	Showy Tick Trefoil	1.50
Drymocallis arguta	Prairie Cinquefoil	8.00
Euthamia graminifolia	Grass-leaved Goldenrod	2.50
Lespedeza capitata	Round-Head Bush Clover	2.00
Liatris aspera	Rough Blazing Star	0.50
Lupinus perennis	Wild Lupine	2.00
Monarda fistulosa	Wild Bergamot	0.75
Parthenium integrifolium	Wild Quinine	1.00
Penstemon digitalis	Foxglove Beard Tongue	0.50
Pensternon aigitalis Pvcnanthemum virainianum	Common Mountain Mint	1.00
Pycnantnemum virginianum Ratibida pinnata	Yellow Coneflower	4.00
		5.00
Rudbeckia hirta	Black-Eyed Susan	3.00
Silphium laciniatum	Compass Plant Prairie Dock	
Silphium terebinthinaceum		0.50
Solidago nemoralis	Old-Field Goldenrod	0.50
Solidago rigida	Stiff Goldenrod	1.00
Tradescantia ohiensis	Common Spiderwort	0.75
Vernonia spp.	Ironweed (Various Mix)	1.75
Veronicastrum virginianum	Culvers Root	0.25
	Total	63.75

3,465 s.f.

37.3 lbs. per Acre Application Rate 3.0 lbs. of Low Profile Prairie Seed Mix 3"-6" of Topsoll Shall be Placed in this Area.

Seal:



Title:

Landscape Plan

Project:

Keford Collision & Towing Novi, Michigan

Prepared for:

Alpine Engineering 46892 West Road Novi, Michigan 48377 248.926.3701

Revision:	Issued:
Review	March 9, 2018
Revised	March 14, 2018
Revised	May 16, 2018
Revised	May 18, 2018
Revised	May 23, 2018
Revised	July 11, 2018
Revised	July 12, 2018
Revised	August 30, 2018
Revised	March 4, 2019
Revised	July 17, 2019
Pavired	September 11, 201

Landscape Summary Existing Zoning

Parking Lot Landscaping Vehicular Use Area Landscape Area Required 50.000 s f x 5% = 2.500 s f

103,824 s.f. x 0.5% = 519 s.f. Landscape Area Shown

Canopy Trees Required Canopy Trees Shown Parking Lot Perimeter

Perimeter Trees Required Trees Shown Building Foundation Landscaping

Perimeter of Building Perimeter of Out Building Landscape Area Required Landscape Area Shown

Greenbelt Plantings Street Frontage Trees Required Trees Shown Sub-Canopy Trees Required Sub-Canopy Trees Shown

153.824 s.f.

3,049 s.f. 15 Trees (3,019 / 200) 15 Trees

2,203 l.f. 63 Trees (2,203 l.f. / 35')

758 l.f. (830' less 72' of Doors) 252 l.f. (302' less 50' of Doors)

241 l.f. (294' - 53' drive openings) 2 Trees (241 l.f. / 40')

8,080 s.f. (1,010 J.f. x 8")

6 Trees (4 Existing) 7 Trees (241 l.f. / 35')

7 Trees

Street Frontage 87 l.f. (294' - 107' drive openings) Trees Regulred 2 Trees (87 l.f. / 45') 0 Trees Trees Shown

474 l.f.

Detention Pond High Water Length Landscape Required Landscape Provided

332 l.f. (474° x 70%) 337 l.f. (71%) Walvers Granted by Planning Commission on September 26, 2018:

1. Sec. 4.5.5 - Storage Requires Screening to Adjacent Parcels.

A Walver is Requested for the East Side of the Storage Area as the Adjacent Parcel is a Regional Detention Pond.

 Sec. 5.5.3.II. - Land Use Berm. A berm and proposed Sec. 33.31. - Lant Use Demi. A Dearn an proposed plantings are located only in the areas to screen affected adjacent properties.
 Sec. 55.3iv.g. - Reduction of Perimeter Trees Due to 8' Screened Chain Link Fence and 412' of Insufficient Planting

Area.

Ase. 5.5.3.B.I - Street Lawn Trees. Trees cannot be Planted Due to Existing Utilities and 4' of Lawn Area Between the Curb and Walk.

Sec 5.5.3.C.i - End Cap Islands.

Sec 5.5.0 - Shortage of Building Frontage Landscaping Due to Existing Conditions.

Notes:
1. Soils Information is Found on the Preliminary Storm Water

Soils Information is Found on the Preliminary Storm Water Management Plan.
 Trees Shall be Planted no Closer than 10' Utility Structure Including Hydrants.
 Trees Shall not be Planted within 4' of Property Lines.

Trees Shall not be Planted within 4' or Property Lines.

Utility Boxes Shall be Screen per Detail on Sheet L-2.

Plant List

sym.	qty.	botanical name	common name	caliper	spacing	root	height	price		total	Species	Genus	Native	Tota
arkin	g Lot, I	Perimeter and Buffer Trees												
AC	19	Abies concolor	Concolor Fir		as shown	B&B	8'-10'	\$ 400.00	\$	7,600.00	20%	20%		- 1
AR	1	Acer rubrum	Red Maple	3.0"	as shown	B&B		\$ 400.00		400.00	1%	5%	1	- 1
AS	4	Acer saccharum	Sugar Maple	3.0"	as shown	B&B		\$ 400.00	\$	1,600.00	4%	D16	- 1	- 1
CA	7	Cornus alternifolia	Alternative Leaf Dogwood	2.5"	as shown	B&B		\$ 250.00	\$	1,750.00	7%	9%	- 1	- 1
CO	4	Celtis occidentalis	Northern Hackberry	3.0"	as shown	B&B		\$ 400.00	\$	1,600.00	4%	4%	1	- 1
GT	6	Gletitsia triacanthos var. Inermis	Thornless Honeylocust	3.0"	as shown	B&B		\$ 400.00	\$	2,400.00	6%	6%	1	- 1
LT	7	Liriodendron tulipifera	Tulip Tree	3.0"	as shown	B&B		\$ 400.00	\$	2.800.00	7%	7%	1	- 1
PG	19	Picea glauca	White Spruce		as shown	B&B	8'-10'	\$ 400.00	\$	7,600.00	20%	20%		
PS	17	Pinus strobus	White Pine		as shown	B&B	8'-10"	\$ 400.00	\$	6,800.00	18%	18%	1	- 1
TC	2	Titia cordata 'Greenspire'	Greenspire Linden	3.0"	as shown	B&B		\$ 400.00	\$	800.00	2%	2%		- 1
Street	Lawn a	and Greenbelt												
ACG	7	Amelanchier laevis	Shadblow	2.5"	as shown	B&B		\$ 250.00	\$	1,750.00	7%	7%	- 1	- 1
COG	2	Celtis occidentalis	Northern Hackberry	3.0"	as shown	B&B		\$ 400.00	s	800.00	2%	9%		
	95	Total Parking Lot, Perimeter, Street Lawn,												
Deteni	tion Shr	rubs												
CR	10	Comus racemosa	Gray Dogwood		as shown		36*	\$ 50.00	s	500.00			- 1	- 1
CS	23	Comus stolonifera	Red-osier Dogwood		as shown		36*	\$ 50.00	\$	1,150.00			1	- 1
LB	24	Lindera benzoin	Spicebush		as shown		36*	\$ 50.00	Ś	1,200.00			- 1	- 1
PO	10	Physocarpus opulifolius-Straight Species	Eastern Ninebark		as shown		36*	\$ 50.00	\$	500.00			- 1	- 1
Gener	al Plant	tings												
EA	58	Euonymus alata 'Compacta'	Compact Burning Bush		as shown	B&B	36*	\$ 50.00		2,900.00				- 1
HB	13	Hydrangea paniculate 'Ilvobo'	Bobo Hydrangea		as shown	B&B	36*	\$ 50.00	\$	650.00				- 1
HM	205	Hemerocallis 'Happy Returns'	Happy Returns Daylily	1 gal.	18" o.c.	cont.	36*	\$ 15.00	\$	3,075.00				- 1
HQ	8	Hydrangea quercifolia	Oakleaf Hydrangea		as shown	B&B	36*	\$ 50.00	\$	400.00			1	- 1
PC	24	Physocarpus opulifolius 'Coppertina'	Coppertina Ninebark		as shown		36*	\$ 50.00	\$	1,200.00				- 1
RF	50	Rudbeckia fulgida s. 'Goldsturm'	Black Eyed Susan		as shown		#2 cont	\$ 15.00	\$	750.00			1	- 1
TM	24	Taxus x. Media 'Densiformis'	Dense Yew		as shown		36*	\$ 50.00		1,200.00				- 1
TO	4	Thuja occidentalis 'Techny'	Techny Arborvitae		as shown	B&B	5'	\$ 70.00	\$	280.00			- 1	- 1
												Total	15	22
												% Native	68%	
		Irrigation							\$	15,000.00				
	26	4" Deep Shredded Hardwood Bark Mulch/	s.y.					\$35	\$	910.00				
	4,548							\$3.00	\$	13,644.00				
	350	Seed / s.y. (Low Prairie)						\$6.00	\$	2,100.00				
	753	Seed / s.y. (Detention Pond)						\$6.00	\$	4,518.00				
							Total		•	95 977 00				

Job Number:

Drawn By: Checked By:



25' 50'

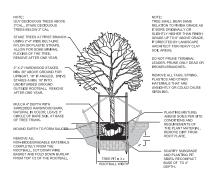
NORTH

Sheet No.

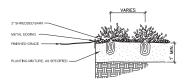
L-1



© 2019 Allen Design L.L.C.

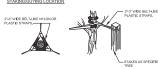


DECIDUOUS TREE PLANTING DETAIL



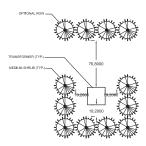
PERENNIAL PLANTING DETAIL



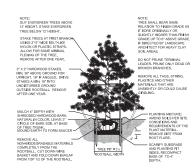


GUYING DETAIL STAKING DETAIL

TREE STAKING DETAIL



TRANSFORMER SCREENING DETAIL



EVERGREEN TREE PLANTING DETAIL

CITY OF NOVI NOTES

- All pindisciple Marids shall be backfilled with a sand mitutive to facilitate drahage.
 All proposed landscape latinise shall be curbed.
 All proposed landscape latinise shall be curbed.
 Overhead digit lives and pole to be relocated as directed by ufility company of record.
 Evergene and careony trees shall be planted an infinium of 10 from a the hydrart, and
 Evergene and careony trees shall be planted an infinium of 10 from a the hydrart, and
 All plant miterial shall be guaranteed for the (2) years where (2/F) approval and that be installed
 and maintained according to City of Novi standscark. Replace Failing Material within 3 Months
 of Discovering the Need for Replacement. One cultivision or morn shall all coars.
- July-August.

 7. All proposed street trees shall be planted a minimum of 4" from both the back of curb and
- proposed values. See the proposed values of t

NOTES: THE APPROXIMATE DATE OF INSTALLATION FOR THE PROPOSED LANDSCAPE WILL BE FALL OR SPRING OF 2019 or 2020.

THE SITE WILL BE MAINTAINED BY THE DEVELOPER IN ACCORDANCE WITH THE STANDARDS SET FORTH IN THE CITY OF NOVI ZONING ORDINANCE. THIS INCLUDES WEEDING AND WATERING AS REQUIRED BY NORMAL MAINTENANCE PRACTICES.

DEVELOPER SHALL BE RESPONSIBLE F REPLACING ANY TREES WITHIN UTILITY EASEMENTS THAT ARE DAMAGED THRI NORMAL MAINTENANCE OR REPAIRS.

PLANT MATERIALS SHALL BE GUARANTEED FOR 2 YEARS AND SHALL BE MAINTAINED IN ACCORDANCE WITH CITY ORDINANCES, WARRANTY PERIOD BEGINS AT THE TIME OF CITY APPROVAL. WATERING AS NECESSARY SHALL OCCUR DURING THIS WARRANTY PERIOD.

REMOVE COLLAR OF ALL FIBE POTS POTS SHALL BE CUT TO PROVIDE FOR BOOM

SHRUB PLANTING DETAIL

LANDSCAPE NOTES

- All plants shall be north Midwest American region grown, No. 1 grade plant materials, and shall be true to name, free from physical damage and wind burn. Plants shall be full, well-branched, and in healthy vilgorous growing

- conomien.

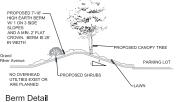
 Plants shall be watered before and after planting is complete.

 All trees must be staked, fertilized and mulched and shall be guarante to exhibit a normal growth cycle for at least two (2) full years following All trees must be staked, fertificate and mulched and shall be guaranteed to exhibit a normal growth cycle for a last two (2) full years following to exhibit a normal growth cycle for a last two (2) full years following to contribute the contribute of the following the contribute of the cont

- Sod shall be two year old "Baron/Cherladelphl" Kentucky Blue Grass grown in a sod nursery on loam sol.

PLANT MIXTURE AS SPECIFIED SCARIFY SIDES TO 4" DEPTH AND RECOMPACT

MULTI-STEM TREE PLANTING DETAIL



HORIZONTAL SCALE: 1"=10"

DETENTION POND SEED MIXES AND SITE PREPARATION AND SEEDING

Emergent Seed Mix

Botanical Name	Common Name	PLS Oz/Acre
Bolboschoenus luviatilis	River Bulrush	1.0
Caren comosa	Bristly Sedge	2.9
Cares lacuatris	Common Lake Sector	0.2
Claren funda	bottlebrush bedge	4.0
Cares stricts	Common Tussock Sedge	1.0
Carex vulpinoidea	Brown Fox Sedge	6.0
Beocharis palustris	Great Spike Rush	1.0
Juncus effusius	Common Rush	1.0
Leersia oryzoides	Rice Cut Grass	3.0
Schoenoplectus acutus	Hardstern Bulrush	2.9
Schoenoplectus americanus	Chairmeter's Rush	3.0
Schoenoplectus tabernaemontari	Softstern Bulgush	6.0
	Total	312
Temporary Cover		
Avera nativa	Correron Cast	300.0
Lolum multilonum	Annual Ree	100.0
	Total	490.00
Forbs/Shrubs		
Aconus americanus	Sweet Flag	1 0.9
Alisma son	Water Bantain My	2.0
Asclepies incernete	Swamp Miller eed	1.9
Dephalanthus occidentalis	Buttonbush	5.0
Decodor verticilatus	Swamp Loosestrife	0.9
Eutrochium megulatum	Spotted Joe Pive Weed	0.9
Hibiacus see	Posemalov Mx	4.0
his viteinica	Elize Flag	6.0
rhela continals	Cantinal Flower	0.2
Lobela sighilitica	Creat Blue Lehelia	0.2
Lycopus americanus	Common Water Horehound	0.2
Mmulus ringens	Monkey Flower	10
Petendra virginica	Attney Atten	16.0
Durethors on markethan	Dirch Stroweron	0.9
Polygonum see	Brisweed My	0.9
Proterieria contata	Branel Weet	10.0
Saniferia Intifelia	Commo Arrow head	2.0
Sparganium eury carpum	Common Bur Basel	50
Verbesa hastata	Blue Vervain	10
10.00181183888	Total	58.75

Emergent Wetland Seed Mix by Cardno JFNew

39.8 lbs. per Acre Application Rate 1.4 lbs. of Emergent Seed Mix 3"-6" of Topsoil or Wetland Mulch Shall be Placed in this Area. Use Seed Mat.

Stormwater Seed Mix

Botanical Name	Common Name	PLS	Ox/Acre
Permanent Grasses/Bedges			
Bolboschoenus luviatilis	River Bulrush	1	0.2
Carex cristatella	Crested Oval Sedge		2.0
Cares lurida	Sottlebrush Sedge		3.0
Caren vulpinoidea	Brown Fox Sedge		6.0
Elymus virginicus	Virginia Wild Rye		13.5
Glyceria striata	Fow I Manna Grass		1.2
Juncus effusus	Common Rush		2.0
Leeraia pryzoides	Nos Cut Grass		1.0
Parricum virgatum	Switch Grass		2.0
Schoenoplectus tabernaemontani	Softstern Bulrush		3.0
Scircus atroviters	Dark Green Bush		2.0
Scircus cyperinus	Wool Grass		1.0
		Total	37.0
Temporary Cover			
Avena sativa	Common Cat	1	390.0
Lolum multionum	Annual Ree		100.0
Loanniaoan	Alliana rye	Total	400.0
Forbs			
Alisma sop.	Water Plantain Mx	1	4.2
Asclepias incarnota	Swamp Milliw eed		1.5
Bidens spp.	Bidens Mix		2.0
Helenium autumnole	Spenzey end		2.0
his virginios	Dive Flag		4.0
Lycopus americanus	Common Water Horehound		0.2
Mmulus ringers	Monkey Flower		1.0
Oligoneuron riddelli	Riddell's Goldenrod		0.5
Perithorum secloides	Ditch Storwords		0.5
Polygonum app.	Pinker earl Mix		4.0
Rudbeckie subtomentosa	Sweet Black-Eved Susan		1.0
Rudbeckia triloba	Brown-Eyed Susan		1.5
Sagitaria latifola	Common Arrow head		1.0
Senna hebecarpa	Wild Senna		1.0
Symphyotrichum novae-anolise	New England Aster		1.5
Thelictrum desycarpum	Purple Meadow Rue		2.0
		Total	28.0

5,220 s.f.

32.6 lbs. per Acre Application Rate 3.9 lbs. of Storm Water Seed Mix 3"-6" of Topsoil Shall be Placed In this Area.



ALLEN DESIGN 557 CARPENTER + NORTHVILLE, MI 48167 248 467 4668 * Fax 248 349 055

Seal:



Landscape Details

Project:

Keford Collision & Towing Novi, Michigan

Prepared for: Alpine Engineering 46892 West Road Novi, Michigan 48377 248.926.3701

Revision: Issued: March 9, 2018 Revised Revised Revised Revised Revised Revised Revised Revised Revised May 16, 2018 May 18, 2018 May 23, 2018 July 11, 2018 July 12, 2018 August 30, 2018 March 4, 2019 July 17, 2019 September 11, 2019

Job Number:

Drawn By: Checked By:

Sheet No.

© 2019 Allen Design L.L.C.

L-2

Grand River Avenue Tree Protection Fencing Critical Root Zone - Woodland Limits Woodland Summary

Γree	List														
ıg No.	DBH	Common Name	Botanical Name	Condition	Remarks	Replacement	Credits	Tag No.	DBH	Common Name	Botanical Name	Condition	Remarks	Replacement	Credit
3101	19,20	Silver Maple	Acer saccharinum	Good	Credit		3	3137	11	Black Cherry	Prunus serotina	Good	Save		
3102	35	Norway Spruce	Picea ables	Good	Credit		6	3138	17	Sugar Maple	Acer saccharum	Good	Save		
3103	14	Norway Spruce	Pices ables	Good	Credit		3	3139	11	Sugar Maple	Acer seccharum	Good	Save		
3104	20	Nonway Spruce	Picea ables	80% dead	Exempt			3140	8	American Elm	Ulmus americana	Good	Save		
3105	32,41	White Willow	Salix alba	Good	Credit		6	3141	7	Eastern Cottonwood	Populus deltoides	Good	Save		
3106	24	Norway Spruce	Picea ables	Good	Credit		5	3142	8	Siberian Elm	Ulmus pumita	Good	Save		
3107	7.8	Norway Maple	Acer platanoides	Good	Credit		1	3143	7.8	Box Elder	Acer negundo	Good	Save		
3108	12	Box Elder	Acer negundo	Utility Cut	Credit		2	3144	9	Eastern Cottonwood	Populus deltoides	Good	Save		
3109	14,15	Siberian Elm	Ulmus pumila	Good	Exempt			3145	29"	White Willow	Salix alba	Good	Save		
3110	7,8	Ben Elder	Aser negundo	Good	Exempt			3146	36	White Willow	Salix alba	Good	Save		
3111	9	Box Elder	Acer negundo	Good	Exempt			3147	34"	White Willow	Salix alba	Good	Save		
3112	9,11	Box Elder	Acer negundo	Good	Exempt			3148	36*	White Willow	Salix alba	Good	Save		
3113	8	Box Elder	Acer negundo	Good	Exempt			3149	8.9.10	Eastern Cottonwood	Populus deltoides	Good	Exempt		
3114	13,24	Eastern Cottonwood	Populus deltoides	Good	Exempt			2150	8,0,0	Eastern Cetterwood	Populus deltoides	Good	Exempt		
3115	26	Eastern Cottonwood	Populus deltoides	90% dead	Exempt			3151	11,11	Eastern Cottonwood	Populus deltoides	Good	Exempt		
3117	8	Box Elder	Acer negundo	Good	Exempt			3152	18	Black Cherry	Prunus serotina	Good	Exempt		
3118	8	Box Elder	Acer negundo	Good	Exempt			3153	5,6,6,7,9,9	Box Elder	Acer negundo	Good	Exempt		
3119	Dead				Exempt			3154	7.7.8	Box Elder	Acer negundo	Good	Exempt		
3120	Dead				Exempt			3155	8,8,11	Eastern Cottonwood	Populus deltoides	Good	Exempt		
3121	10,12	Nonway Maple	Acer platanoides	Good	Credit		2	3156	9	Eastern Cottonwood	Populus deltoides	Good	Exempt		
3122	10	Eastern Cottonwood	Populus deltoides	Good	Exempt			3157	8	Eastern Cottonwood	Populus deltoides	Good	Exempt		
3123	14	Eastern Cottonwood	Populus deltoides	Good	Exempt			3158	9	Eastern Cottonwood	Populus deltoides	Good	Exempt		
3124	17	Eastern Cottonwood	Populus deltoides	Good	Exempt			3159	26	White Willow	Salix alba	Good	Save		
3125	Dead				Exempt			3160	10	Siberian Elm	Ulmus pumita	Good	Save		
3126	17	Siberian Elm	Ulmus pumita	70% dead	Remove	0		3161	9	Box Elder	Acer negundo	Good	Save		
3127	10	Eastern Cottonwood	Populus deltoides	Good	Save			3162	17, 19, 191	White Willow	Salix alba	Good	Save		
3128	14	Eastern Cottonwood	Populus deltoides	Good	Save			3163	9.	White Willow	Salix alba	Good	Save		
3129	14	Eastern Cottonwood	Populus deltoides	Good	Save			3164	8*	Box Elder	Acer negundo	Good	Save		
3130	13	Black Cherry	Prunus serotina	Good	Save			3166	32"	White Willow	Salix alba	Good	Saw		
3131	10	Mulberry	Morus alba	Good	Save			3106	34"	White Willow	Salix alba	Good	Save		
3132	15	Eastern Cottonwood	Populus deltoides	Good	Save			3167	33*	White Willow	Salix alba	Good	Save		
3133	11	Box Elder	Acer negundo	Good	Save			3168	8.9.13	Box Elder	Aper negundo	Good	Save		
3134	13	Common Apple	Malus spo.	Good	Save			3169	6.7.8	Norway Maple	Acer platanoides	Good	Exempt		
3135	6.8.9	Box Elder	Acer negundo	Good	Save			3170	10	Box Elder	Acer negundo	Good	Save		
3136	18	Sugar Maple	Acer saccharum	Good	Save			3171	7.8.9	Norway Magie	Aper platenoides	Good	Exempt		
								3172	6.78.6	Jaconese Macie	Acer palmatum	Good	Exempt		

Total Trees				
		71 Trees		
Less Non - Reg	ulated Trees:			
Non-Regulated	Trees _	37 Trees		
Net Regulated	Trees	34 Regulated Trees		
Regulated Trees Removed		0 Trees		
Replacement Red	quired			
Trees 8" - 11"	0 trees x 1=	0 Trees		
Trees 11" - 20"	0 trees x 2=	0 Trees		
Trees 20" - 30"	0 trees x 3=	0 Trees		
Trees 30"+	0 trees x 4=	0 Trees		
Multi-Stemmed T	rees	0 Trees		
Net Replacement	Regulred	0 Trees		
Available Credits		28 Trees		
Replacement Red	quired	0 Trees		
Kev				
× Removed	Free			

Remarks Key	:
Save	Regulated tree be saved
Credit	Tree is located outside of a woodland area and will be saved.
Remove	Tree is located in a regulated woodland and will be removed.
Exempt	Tree is dead or located outside of a woodland area and will be remov

T" POLES @ 5' O.C. PROTECTIVE FENCING
PLACED 1' BEYOND DRIP LINE LIMITS

ORGANIC LAYER
TOP SOIL
UNDERSTORY PLANTS
MINERAL LAYER

The offering of the property o

TREE PROTECTION DETAIL



Seal:



Title:

Woodland Plan

Project:

Keford Collision & Towing Novi, Michigan

Prepared for:

Alpine Engineering 46892 West Road Novi, Michigan 48377 248.926.3701

Revision:	Issued:
Review	March 9, 2018
Revised	March 14, 2018
Revised	May 16, 2018
Revised	May 18, 2018
Revised	May 23, 2018
Revised	July 11, 2018
Revised	July 12, 2018
Revised	August 30, 2018
Revised	March 4, 2019
Revised	July 17, 2019

Job Number:

Drawn By: Checked By:



NORTH

Sheet No.

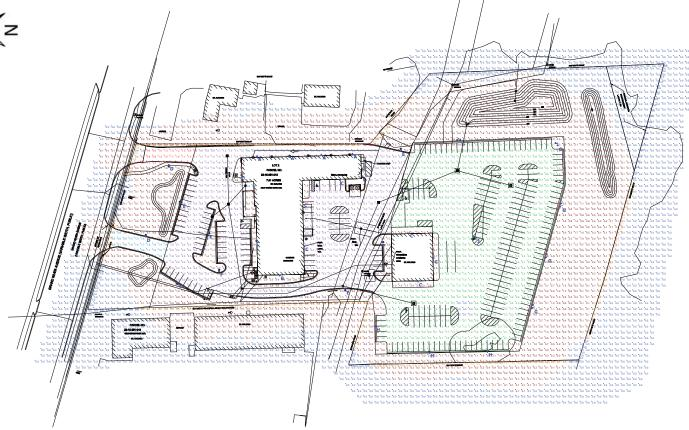
L-3

Drawing Note
THIS DRAWING WAS GENERATED FROM AN ELECTRONIC IMAGE FOR ESTIMATION PURPOSE ONLY. LAYOUT TO BE VERIFIED IN FIELD BY OTHERS.

Mounting Height Note MOUNTING HEIGHT IS MEASURED FROM GRADE TO FACE OF FIXTURE. POLE HEIGHT SHOULD BE CALCULATED AS THE MOUNTING HEIGHT LESS BASE HEIGHT.

Ordering Note FOR INQUIRIES CONTACT GASSER BUSH AT QUOTES@GASSERBUSH.COM OR 734-266-





Plan View

General Note


- 1. SEE SCHEDULE FOR LUMINAIRE MOUNTING HEIGHT.
 2. SEE LUMINAIRE SCHEDULE FOR LIGHT LOSS FACTOR.
 3. ALL CALCULATIONS ARE SHOWN IN FOOTCANDLES AT: 0' 0"

THE ENGINEER AND/OR ARCHITECT MUST DETERMINE APPLICABILITY OF THE LAYOUT TO EXISTING / FUTURE FIELD CONDITIONS. THIS LIGHTING LAYOUT REPRESENTS ILLUMINATION LEVELS CALCULATED FROM LABORATORY DATA TAKEN UNDER CONTROLLED CONDITIONS IN ACCORDANCE WITH ILLUMINATING ENGINEERING SOCIETY APPROVED METHIODS. ACTUAL PERFORMANCE OF ANY AMOUFACTURED STATEMENT OF THE ACCOUNT O


THESE LIGHTING CALCULATIONS ARE NOT A SUBSTITUTE FOR INDEPENDENT ENGINEERING ANALYSIS OF LIGHTING SYSTEM SUITABILITY AND SAFETY. THE ENGINEER AND/OR ARCHITECT IS RESPONSIBLE TO REVIEW FOR MICHIGAN ENERGY CODE AND LIGHTING QUALITY COMPLIANCE.

UNLESS EXEMPT, PROJECT MUST COMPLY WITH LIGHTING CONTROLS REQUIRMENTS DEFINED IN ASHRAE 90.1 2013. FOR SPECIFIC INFORMATION CONTACT GBA CONTROLS GROUP AT ASG@GASSERBUSH.COM OR 734-266-7025.

Symbol	Avg	Max	Min	Max/Min	Avg/Min	Avg/Max
+	1.1 fc	1.7 fc	0.5 fc	3.4:1	2.2:1	0.6:1
+	2.0 fc	3.8 fc	0.6 fc	6.3:1	3.3:1	0.5:1
+	0.3 fc	1.0 fc	0.0 fc	N/A	N/A	0.3:1
+	2.0 fc	6.5 fc	0.5 fc	13.0:1	4.0:1	0.3:1
+	1.3 fc	1.9 fc	0.5 fc	3.8:1	2.6:1	0.7:1
	Symbol + + + + + + + + + + + + + + + + + + +	+ 1.1 fc + 2.0 fc + 0.3 fc + 2.0 fc	+ 1.1 fc 1.7 fc + 2.0 fc 3.8 fc + 0.3 fc 1.0 fc + 2.0 fc 6.5 fc	+ 1.1 fc 1.7 fc 0.5 fc + 2.0 fc 3.8 fc 0.6 fc + 0.3 fc 1.0 fc 0.0 fc + 2.0 fc 6.5 fc 0.5 fc	+ 1.1 fc 1.7 fc 0.5 fc 3.4:1 + 2.0 fc 3.8 fc 0.6 fc 6.3:1 + 0.3 fc 1.0 fc 0.0 fc N/A + 2.0 fc 6.5 fc 0.5 fc 13.0:1	+ 1.1 fc 1.7 fc 0.5 fc 3.4:1 2.2:1 + 2.0 fc 3.8 fc 0.6 fc 6.3:1 3.3:1 + 0.3 fc 1.0 fc 0.0 fc N/A N/A + 2.0 fc 6.5 fc 0.5 fc 13.0:1 4.0:1



Symbol	Label	QTY	Manufacturer	Catalog Number	Description	Lamp	Number Lamps	Filename	Lumens per Lamp	LLF	Wattage	Mounting Height
$\hat{\Box}$	Α	4	Lithonia Lighting	40K T3M MVOLT	DSXW1 LED WITH (2) 10 LED LIGHT ENGINES, TYPE T3M OPTIC, 4000K, @ 350mA.	LED	1	DSXW1_LED_20 C_350_40K_T3 M_MVOLT.ies	2965	0.9	23.3	22'-0"
ô	В	1	Lithonia Lighting	MVOLT WBA	DSX1 LED AREA LIGHT, P4 PERFORMANCE PACKAGE, 4000K, TYPE 3 MEDIUM DISTRIBUTION, MVOLT, WALL BRACKET	LED	1	DSX1_LED_P4_ 40K_T3M_MVOL T.ies	14073	0.9	125	22'-0"
â	С	9	Lithonia Lighting	MVOLT WBA	DSX1 LED AREA LIGHT, P4 PERFORMANCE PACKAGE, 4000K, FORWARD THROW MEDIUM DISTRIBUTION, MVOLT, WALL BRACKET	LED	1	DSX1_LED_P4_ 40K_TFTM_MVO LT.ies	14487	0.9	125	22'-0"
-	D	2	Lithonia Lighting	MVOLT	DSX1 LED AREA LIGHT, P2 PERFORMANCE PACKAGE, 4000K, TYPE 2 MEDIUM DISTRIBUTION, MVOLT	LED	1	DSX1_LED_P2_ 40K_T2M_MVOL T.ies	8877	0.9	70	25'-0"
ō	Е	4	Lithonia Lighting	MVOLT	DSX1 LED AREA LIGHT, P4 PERFORMANCE PACKAGE, 4000K, TYPE 3 MEDIUM DISTRIBUTION, MVOLT	LED	1	DSX1_LED_P4_ 40K_T3M_MVOL T.les	14073	0.9	125	25'-0"
	F	3	Lithonia Lighting	MVOLT	DSX1 LED AREA LIGHT, P4 PERFORMANCE PACKAGE, 4000K, TYPE 4 MEDIUM DISTRIBUTION, MVOLT	LED	1	DSX1_LED_P4_ 40K_T4M_MVOL T.les	14181	0.9	125	25'-0"
	G	5	Lithonia Lighting	MVOLT	DSX1 LED AREA LIGHT, P6 PERFORMANCE PACKAGE, 4000K, TYPE 4 MEDIUM DISTRIBUTION, MVOLT	LED	1	DSX1_LED_P6_ 40K_T4M_MVOL T.ies	18634	0.9	326	25'-0"
<u>.</u>	Н	3		MVOLT HS	DSX1 LED AREA LIGHT, PS PERFORMANCE PACKAGE, 4000K, FORWARD THROW MEDIUM DISTRIBUTION, MVOLT, HOUSE SIDE SHIELD	LED	1	DSX1_LED_PS_ 40K_TFTM_MVO LT_HS.ies	12359	0.9	138	25'-0"
8	J	1	Lithonia Lighting	MVOLT	DSX1 LED AREA LIGHT, P4 PERFORMANCE PACKAGE, 4000K, TYPE 5 WIDE DISTRIBUTION, MVOLT	LED	1	DSX1_LED_P4_ 40K_TSW_MVO LT.ies	14943	0.9	250	25'-0"





tron sits	forward update P1. Fis. F7 F7 F1. F8 F7 F1. F8 F	NX SEE I NX SEE I NX SEE I AMEN Assert propies control I	55 to 50 to	or sheet or 2 sheet or 5 stelland or 5 stelland or 5 stelland or 6 stelland sheet she sheet she sheet sheet she she she she she she she she she she	TS Specials TS Special TS Speci	90007** 100* 200* 201* 34** 480**	ets ton sets suit system law ergoes ton Disport reportery same settletter ton	er pain-manering d pain manering businer in pain promosil masering adapter it pain promosil masering adapter it paints;
Dissertin					Bad retrainmeters 1	_	pel intiglied	-

Designer TV/KB Date 7/11/2018 rev. 11/5/2019 Scale Not to Scale Drawing No. #18-20002-V3 1 of 1

5

INDEX OF DRAWINGS ● ISSUED O 166UED FOR REFERENCE ONLY T-ØØI TITLE SHEET ARCHITECTURAL DRAWINGS A-ØII DEMOLITION PLAN A-ØI DEMOLITION PLAN A-Ø2I DEMOLITION ELEVATIONS A-1IØ OVERALL FLOOR PLAN A-1II FLOOR PLAN A-131 REFLECTED CEILING PLAN A-131 FLOOR FINISH PLAN A-151 F4E PLAN A-211 EXTERIOR ELEVATIONS A-311 BUILDING SECTIONS STRUCTURAL DRAWINGS 9-301 ROOF FRAMING AND FOUNDATION PLAN MECHANICAL DRAWINGS MECHANICAL DRAWINGS H-600 LEGEND STIPGOLS, I ABBREVATIONS H-601 MECHANICAL DEPOLITION ILCOR PLAN H-18 MECHANICAL DEPOLITION ILCOR PLAN H-200 DETAILS AND DIAGRAPS H-300 TEPHERATURE CONTROLS H-400 TEPHERATURE CONTROLS PLUMBING DRAWINGS P-000 LEGEND, SYMBOLS, 4 ABBREVIATIONS P-001 PLIMBING DEMOLITION FLOOR PLAN P-011 PLIMBING UNDERGROUND PLAN P-111 PLIMBING NEW WORK FLOOR PLAN ELECTRICAL DRAWINGS E-600 ELECTRICAL LEGAD AND SYMPOLS E-601 ELECTRICAL DEMOLTION FOUR PLAN E-602 ELECTRICAL DEMOLTION HOURE PLAN E-601 ELECTRICAL DEMOLTION LIGHTING PLAN E-601 ELECTRICAL POWER FLOOR PLAN E-301 ELECTRICAL LIGHTING FLOOR PLAN E-302 ELECTRICAL LIGHTING FLOOR PLAN E-303 ELECTRICAL LIGHTING FLOOR PLAN E-304 ELECTRICAL RESER DIAGRAM AND PANELS

Architect CITYSCAPE ARCHITECTS, N.C. 40860 GRAND RIVER AVENUE 9UTE 200 NOVI, MICHIGAN 49315 CONTACT. JOSH UMAGENSOMER PHONE: 248-115-4895 FAX: 248-411-1868

Civil Engineer

ALPINE ENGINEERING, Inc. 46892 WEST ROAD, SUITE IØS NOVI, MI 483TT CONTACT: Ton Gizoni PHONE: 248-926-3164

Structural Engineer STONEY CREEK STRUCTURAL ENGINEERING, FILLC 2919 WOODBURY COMPACT, EDILAMIN FENHALE PHONE: 248-421-4613

Mechanical Engineer BELLINGER ASSOCIATES 1982 FARMINGTON RD, LIVONIA, MI 4852 CONTACT: NAUM POPOVSKI PAX: 248-482-6945 FAX: 248-482-6952

Electrical Engineer ETS ENGINEERING, INC. 418-1/2 S. WASHINGTON BLYD. ROYAL OAK, MI 48061 CONTACT: SCOTT LEO PHONE: 248-144-0360










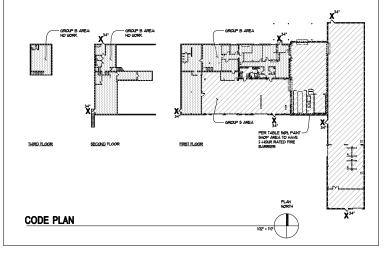
CARSTAR

(Keford Collision)

Renovation



499 5F + 11518 5F = 32 460 THEREFORE, BUILDING 15





40850 Grand River Ave Suite 200 Novi . MI . 48375 248 471 7868 fax

CARSTAR

notice THIS ARCHITECTURAL DRAWING IS GIVEN IN STRICT CONFIDENCE. NO USE, IN WHOLE OR PART, MAY BE MADE WITHOUT PRICE WITHEN CONSISTEN OF CITYSCAPE ARCHITECTS ALL RIGHTS ARE HERBBY RESERVED.

project title Carstar

(Keford) Collision 45241 GRAND RIVER AVE

NOVI, MI 48375

TITLE SHEET

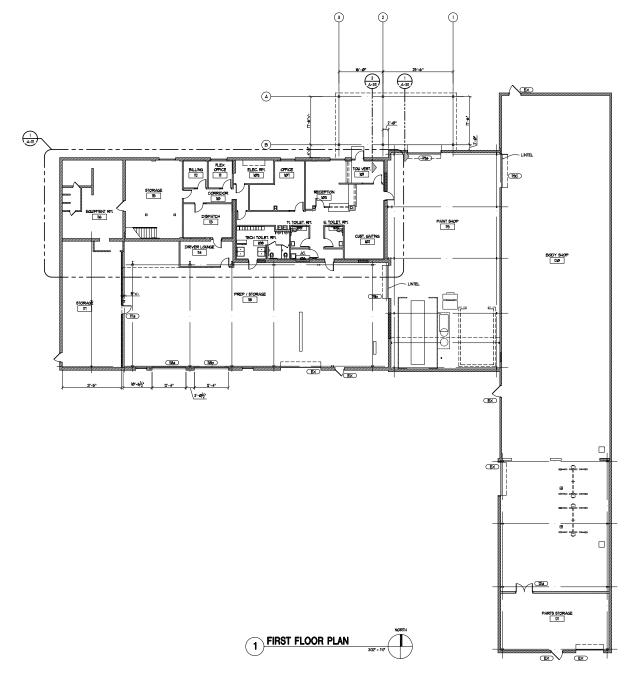


17062

drawn approve d

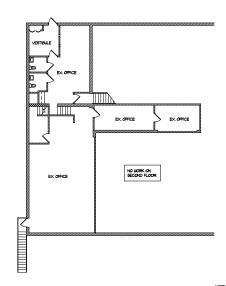
DESIGN DEVELOPMENT 03-08-2019 OWNER UPDATES 07-17-2019 PRELIM. SITE PLAN 09-13-2019

T-001



ATTIC NO WORK

3 ATTIC FLOOR PLAN - NO WORK



2 SECOND FLOOR PLAN - NO WORK

40850 Grand River Ave Suite 200 Novi . Ml . 48375 248 471 7877 ph 248 471 7868 fax

client

CARSTAR

notice

IN O 1 I C E

BIS ARCHECURAL DRAWING IS GIVEN INSTRICT
COMPENDE: NO USE, IN WHOLE OR PART, MAY BE
MADE WITHOUT PRICE WITTEN CONSENT OF CITYSCAPE
ARCHITICS
ALL RICHTS ARE HERBY RESERVED.

project title Carstar (Keford) Collision

> 45241 GRAND RIVER AVE NOVI, MI 48375

OVERALL FLOOR PLANS

DO NOT SCALE DRAWINGS USE FIGURED DIVIENSIONS ONL



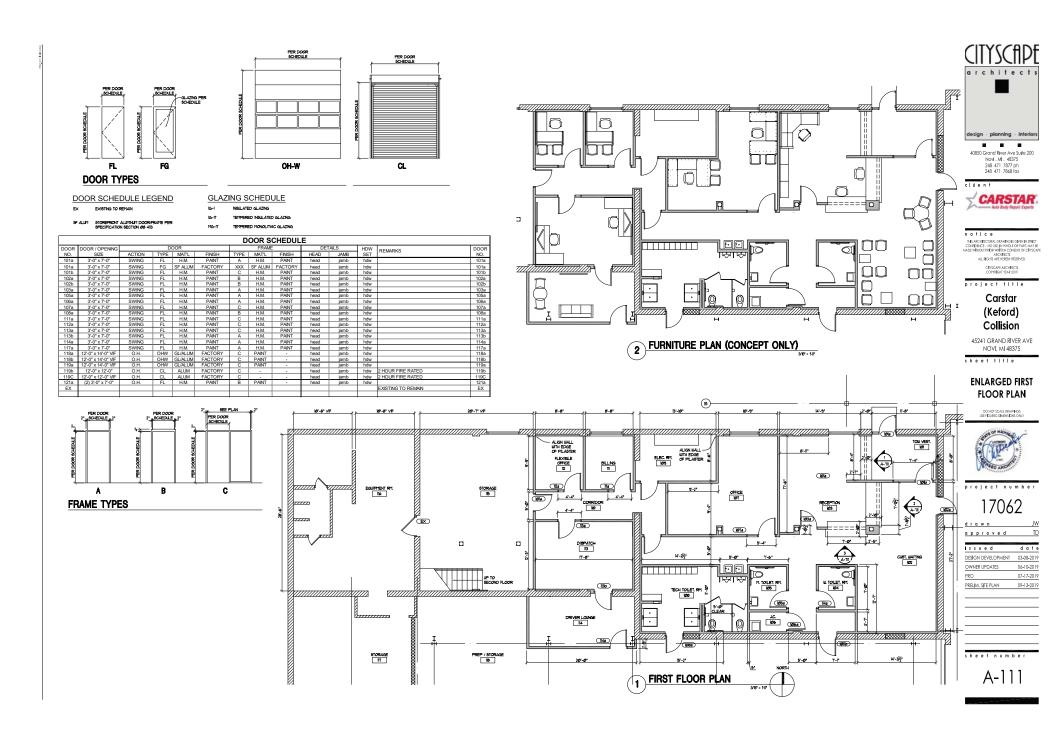
17062

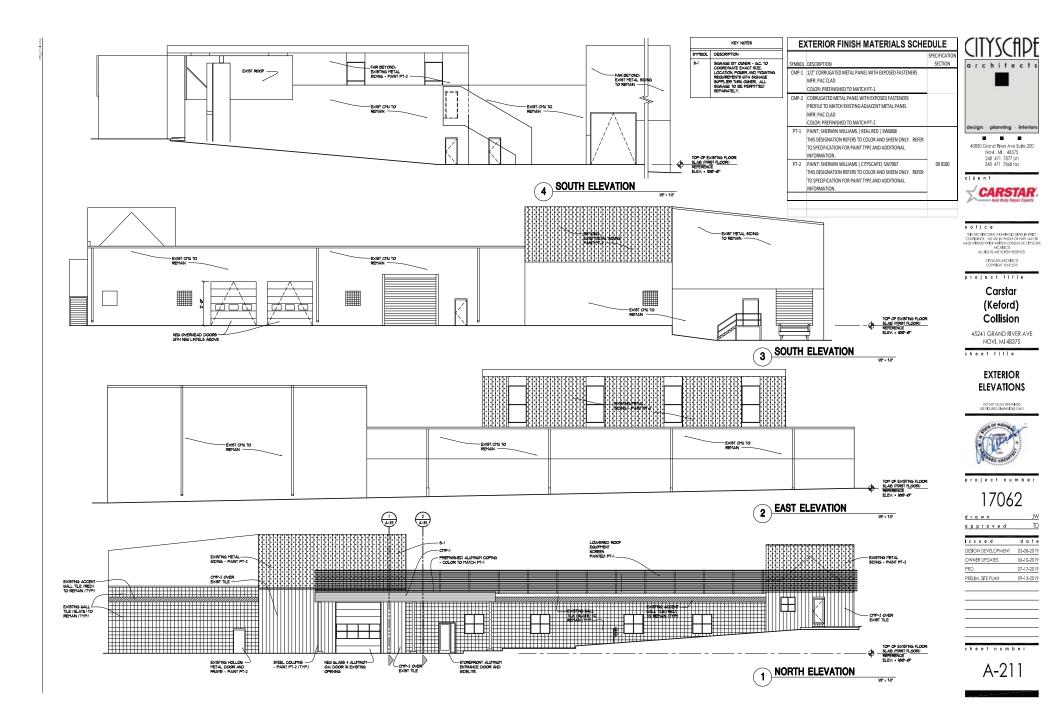
drawn approved.

l s s u e d dale DESIGN DEVELOPMENT 03-08-2019 OWNER UPDATES 07-17-2019 PRELIM. SITE PLAN 09-13-2019

sheet number

A-110





INDEX OF DRAWINGS ISSUED O ISSUED FOR REFERENCE ONLY T-001 TITLE SHEET ARCHITECTURAL DRAWINGS A-011 DEMOLITION PLAN A-021 DEMOLITION PLAN A-021 DEMOLITION ELEVATIONS A-110 OVERALL FLOOR PLAN A-121 REFLECTED COLUNG PLAN A-121 REFLECTED COLUNG PLAN A-131 FLOOR FINISH PLAN A-151 FF&E PLAN A-211 EXTERIOR ELEVATIONS A-311 BUDDLY SECTIONS 0 0 0 0 A-311 BUILDING SECTIONS STRUCTURAL DRAWINGS S-301 ROOF FRAMING AND FOUNDATION PLAN MECHANICAL DRAWINGS M-000 LEGEND, SYMBOLS, & ABBREVIATIONS M-00U LECEND, SYMPOLS, & ABBENDATION M-011 MECHANICAL DEMOLITION FLOOR PLAN M-111 MECHANICAL NEW WORK FLOOR PLAN M-200 DETAILS AND DIAGRAMS M-300 TEMPERATURE CONTROLS M-400 TEMPERATURE CONTROLS PLUMBING DRAWINGS P-000 LEGEND, SYMBOLS, & ABBREVIATIONS P-001 PLUMBING DEMOLITION FLOOR PLAN P-011 PLUMBING UNDERGROUND PLAN P-111 PLUMBING NEW WORK FLOOR PLAN ELECTRICAL DRAWINGS E-000 ELECTRICAL LEGEND AND SYMBOLS E-001 ELECTRICAL DEMOUTION POWER PLAN E-002 ELECTRICAL DEMOUTION HOWER PLAN E-101 ELECTRICAL POWER FLOOR PLAN E-201 ELECTRICAL DOWNER FLOOR PLAN E-300 ELECTRICAL LIGHTING FLOOR PLAN E-300 ELECTRICAL LIGHTING FLOOR PLAN

Architect

Civil Engineer

ALPINE ENGINEERING, Inc. 46892 WEST ROAD, SUITE 109 NOV, MI 48377 CONTACT: Tom Gizoni PHONE: 248-926-3701

Structural Engineer

STONEY CREEK STRUCTURAL ENGINEERING, PLLC 2979 WOODBURY COMMERCE TIMP, M 48390 CONTACT: BENJAMAN PENHALE PHONE: 248-421-4673

Mechanical Engineer SELLINGER ASSOCIATES 19821 FARMINGTON RD, LIVONIA, MI 48152 CONTACT: NAUM POPOVSKI PHONE: 248-482-0045 FAX: 248-482-0052

Electrical Engineer ETS ENGINEERING, INC. 418-1/2 S. WASHINGTON BLVD. ROYAL OAK, MI 48067 CONTACT: SCOTT LEO PHONE: 248-744-0360



LOCATION MAP





CARSTAR

(Keford Collision)

Renovation

CODE DATA APPLICABLE CODES: CONSTRUCTION TYPE (NO CHANGE) BUILDING 2015 Michigan Building Code & 2015 Michigan Rehabilitation Code For Existing Buildings Chapter 11 of the Michigan Building Code ICC/ANSI A117.1 -2009 Standard as referenced in Chapter 11 CHAPTER 9: FIRE PROTECTION SYSTEMS AUTOMATIC SPRINKLER SYSTEM NOT REQUIRED OR PROVIDED 2015 Michigan Plumbing Code ELECTRICAL 2014 National Electrical Code (2014 NEC) with Michigan Amendments ASHRAE 90.1 2013 Part10A Michigan Uniform Energy PROJECT DESCRIPTION: PROJECT CONSISTS OF AN INTERIOR AND EXTERIOR RENOVATION OF AN EXISTING BUILDING. THERE WILL BE NO CHANGE TO RUILDING AREA OR USE

CAL AF			TO SUPPOR	

USE AND OCCUPANCY - NO CHANGE

MIXED USE / NON-SEPARATED BUILDING (NO SEPARATION REQUIRED)

1. STORAGE USE GROUP (S-1, MODERATE HAZARD STORAGE):
MOTOR VEHICLE REPAIR GARAGE

BUSINESS USE GROUP (B, BUSINESS TRANSACTIONS) : OFFICES

GENERAL BUILDING HEIGHT AND AREA (NO CHANGE) TOTAL RULLDING AREA: 22 877 SF (NO CHANGE)

CODE PLAN

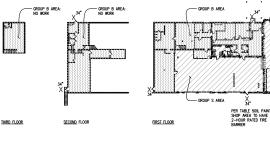
use group	ALLOWABLE AREA PER TABLE 503 - TYPE IIB CONSTR.	STREET FRONTAGE INCREASE: 40% OF ALLOW PER 508.3.3	TOTAL ALLOWABLE
USE "B"	19,000 SF	7,600 SF	26,600 SF
USE "S-1"	17,500 SF	7,000 SF	24,500 SF

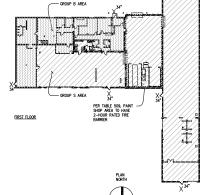
PLUMBING CALCULATION (BUSINESS / CUSTOMER AREAS):

FIXTURE	REQUIRED	PROVIDED	
WC @ 1/25 FOR FIRST 50, THEN 1/50	1 PER SEX	1 PER SEX	
LAV. @ 1/40 FOR FIRST 80, THEN 1/80	1 PER SEX	2 PER SEX	
DRINKING FOUNTAIN @ 1/100	2 TOTAL	2 TOTAL	
SERVICE SINK	1 TOTAL	1 TOTAL	

PLUMBING CALCULATION (SERVICE & PARTS DEPARTMENT):

FIXTURE	REQUIRED	PROVIDED
WC @ 1/100	1 PER SEX	3 TOLETS, 3 URINALS
LAV. 9 1/100	1 PER SEX	2 TOTAL
DRINKING FOUNTAIN @ 1/1,000	1 TOTAL	2 TOTAL (@ CUST. LOUNGE)







40850 Grand River Ave Suite 200 Novi . MI . 48375 248 471 7877 ph 248 471 7868 fax

client

CARSTAR

nofice

THIS ARCHITECTURAL DRAWING IS GIVEN IN STRICT CONFIDENCE. IN OUSE IN WHOLE OR PART, MAY BE MADE WITHOUT PRICE WITHEN CONSIST OF CITYSCAPE ARCHITECTS ALL RIGHTS ARE HERBBY RESERVED.

Carstar (Keford) Collision

45241 GRAND RIVER AVE NOVI, MI 48375

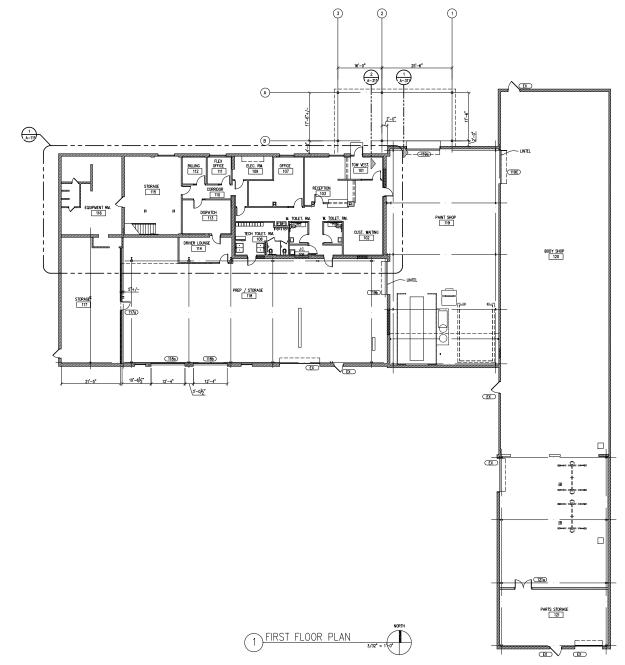
TITLE SHEET



17062 drawn

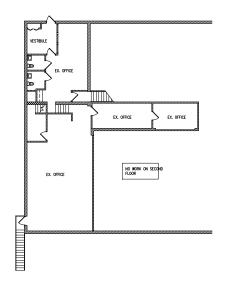
approved. DESIGN DEVELOPMENT 03-08-2019 OWNER UPDATES 07-17-2019 PREUM. SITE PLAN 09-13-2019 REV. SPA SUB. 10-17-2019

T-001



ATTIC NO WORK

(3) ATTIC FLOOR PLAN - NO WORK



2 SECOND FLOOR PLAN - NO WORK

40850 Grand River Ave Suite 200 Novi . Ml . 48375 248 471 7877 ph 248 471 7868 fax

client



nofice

IN O ! I C &
THIS ARCHITECTURAL DRAWING IS GIVEN INSTRICT
COMPOSING. IN OUSE, IN WHOLE OR PART, MAY BE
MADE WITHOUT PRIDE WITHEN CONSENT OF CITYSCAPE
ACCHRISTS
ALL RICHTS ARE HERBEY RESERVED.

CITYSCAPE ARCHITECTS COPYNIGHT YEAR 2019

project títle Carstar (Keford) Collision

> 45241 GRAND RIVER AVE NOVI, MI 48375

OVERALL FLOOR PLANS

DO NOT SCALE DRAWINGS USE RIGURED DIMENSIONS ON



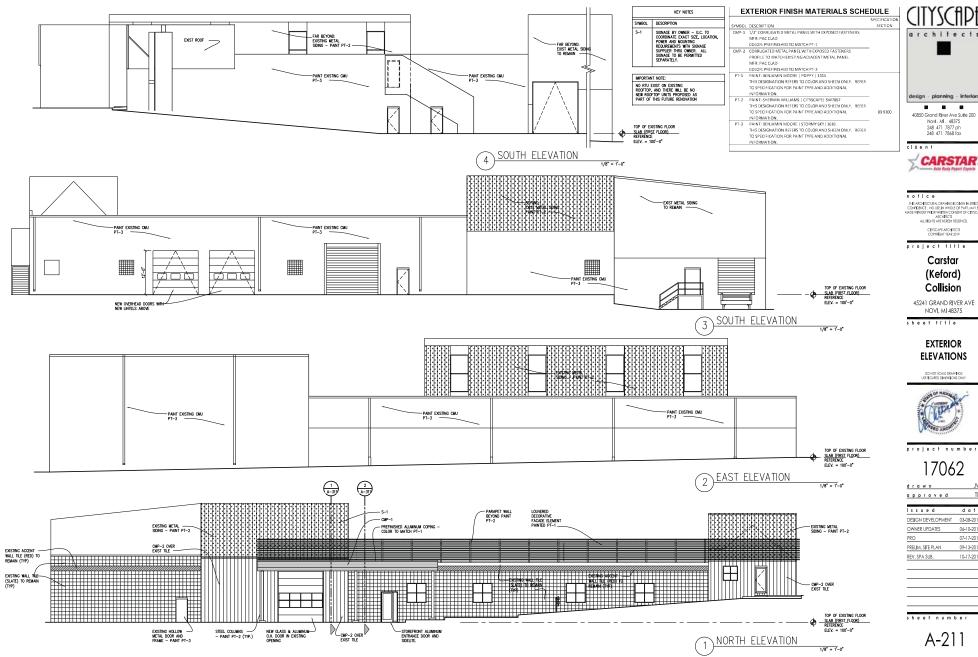
project number 17062

drawn approved.

Issued date DESIGN DEVELOPMENT 03-08-2019 OWNER UPDATES 06-10-2019 07-17-2019 PREUM. SITE PLAN 09-13-2019 REV. SPA SUB. 10-17-2019

A-110





design - planning - interiors

248 471 7877 ph 248 471 7868 fax

CARSTAR

THIS ARCHITECTURAL DRAWING IS GIVEN INSTITCT CONFIDENCE. NO USE IN WHOLE OR PART, MAY BE MADE WITHOUT PRIDE WITHEN CONSIST OF CITISCAPE ASCHITECTS.

ALL RIGHTS ARE HERBBY RESERVED.

Carstar (Keford)

45241 GRAND RIVER AVE

EXTERIOR **ELEVATIONS**

DO NOT SCALE DRAWINGS USE RIGURED DIMENSIONS ON

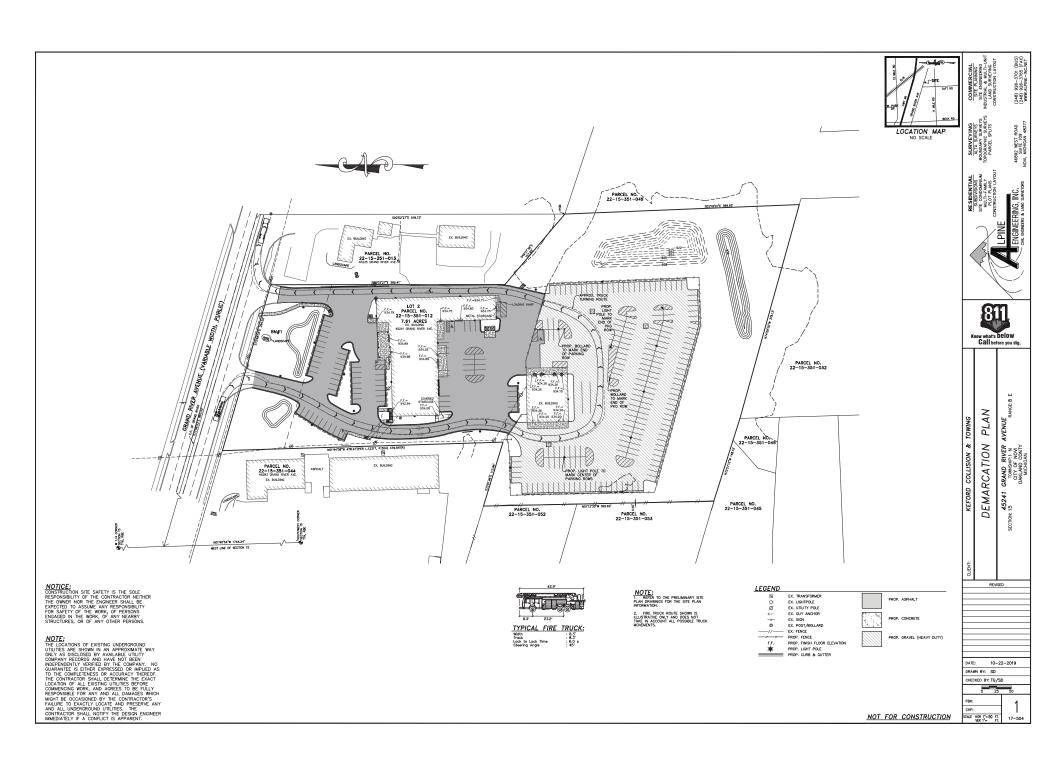



ssued	date
DESIGN DEVELOPMENT	03-08-2019
OWNER UPDATES	06-10-2019
'RO	07-17-2019
RELIM. SITE PLAN	09-13-2019
REV. SPA SUB.	10-17-2019

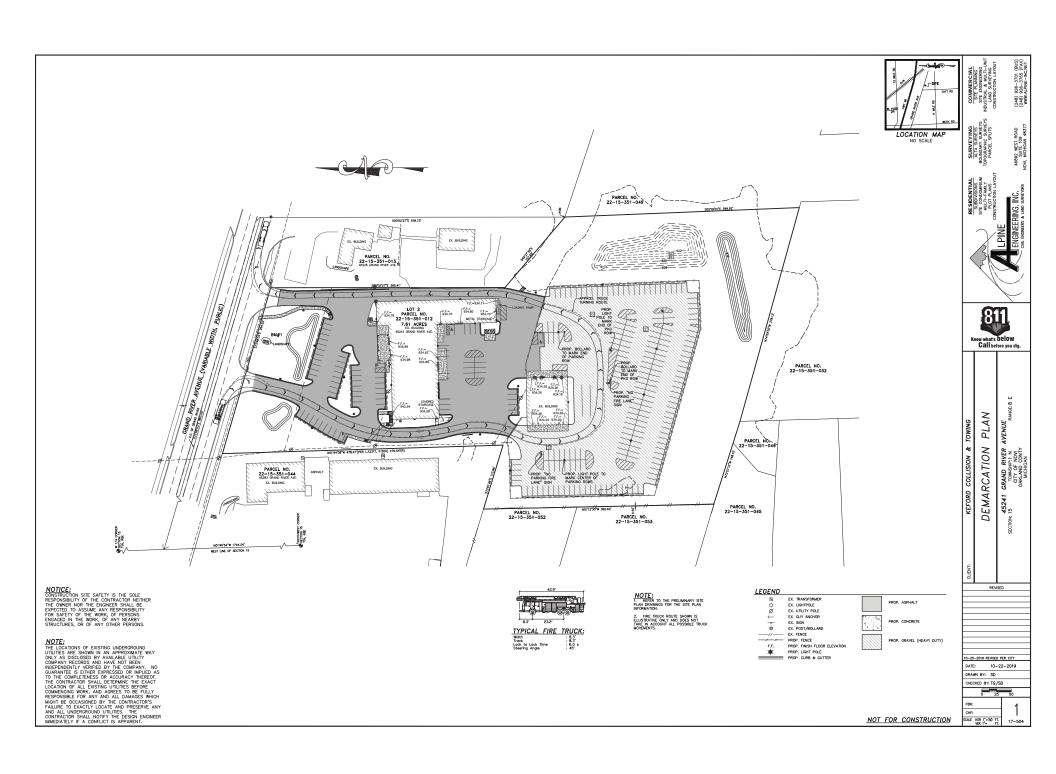
A-211
















PLAN REVIEW CENTER REPORT

October 07, 2019

<u>Planning Review</u>

Keford Collision & Towing
JSP 18-31

PETITIONER

Keford Collision & Towing

REVIEW TYPE

Preliminary Site Plan

PROPERTY CHARACTERISTICS

	T	7					
Section	15						
Site Location	South c	South of Grand River Avenue and east of Taft Road					
Site School District	Novi Sc	Novi School District					
Current Site Zoning	I-1 Light	I-1 Light Industrial					
Proposed Site Zoning	I-2 General Industrial						
Adjoining Zoning	North I-1 Light Industrial						
	East I-1 Light Industrial						
	West I-1 Light Industrial						
	South R-4 and RA: One Family Residential						
Current Site Use	Vacant manufacturing facility						
	North	Corrigan Worldwide, Inc					
Adjoining Hoos	East	East Construction Company					
Adjoining Uses	West	Warehouse Supply Office and Vacant Lots					
	South	3					
Site Size	7.61 Ac	res					
Plan Date	Septem	nber 12, 2019					

PROJECT SUMMARY

The petitioner is requesting a Zoning Map amendment for 7.61acre property on the south side of Grand River Ave. between Taft Road and Novi Road (Section 15) from I-1 (Light Industrial) to I-2 (General Industrial). The subject property contains two existing buildings which are currently unoccupied. The applicant proposes to use the larger building (23,493 square feet) for an auto body collision repair shop and related offices, along with an accessory use of car rental services. The car rental service proposes to use up to a maximum of 10 parking spaces in the rear. The applicant states that the potential use for the out building (5,703 square feet) would be a small tool and die shop. No particular subtenants have been identified yet. In addition to the indoor uses, the applicant proposes to use up to 160 spaces in an enclosed yard in the rear yard for storage of towed vehicles.

RECOMMENDATION

Approval of the *Preliminary Site Plan is recommended*. The plan mostly conforms to the requirements of the Zoning Ordinance, with a few deviations that were approved by City Council as part of PRO Concept plan approval. <u>Planning Commission's approval of Preliminary Site Plan, Wetland Permit and Storm Water Management Plan approval is required.</u>

PRO OPTION

The PRO option creates a "floating district" with a conceptual plan attached to the rezoning of a parcel. As part of the PRO, the underlying zoning is proposed to be changed (in this case from I-1 to I-2) and the applicant enters into a PRO agreement with the City, whereby the applicant submits a conceptual plan for development of the site. The City Council reviews the Concept Plan, and if the plan may be acceptable, it directs for preparation of an agreement between the City and the applicant, which also requires City Council approval. Following final approval of the PRO concept plan and PRO agreement, the applicant will submit for Preliminary and Final Site Plan approval under standard site plan review procedures. The PRO runs with the land, so future owners, successors, or assignees are bound by the terms of the agreement, absent modification by the City of Novi. If the development has not begun within two (2) years, the rezoning and PRO concept plan expires and the agreement becomes void.

PROJECT REVIEW HISTORY FOR THE REZONING REQUEST

Action summaries from all the public meetings listed below are provided in the attachment.

- On June 11, 2018, a Pre-application meeting was held.
- On August 22, 2018, the plan was presented to Master Planning and Zoning Committee.
- On September 26, 2018, the Planning Commission considered the proposed development and made a favorable recommendation to Council.
- On November 13, 2018, the City Council tentatively approved the proposed zoning amendment.
- On June 03, 2019, the City Council approved the proposed PRO Concept plan and the agreement.

REVIEW COMMENTS

This project was reviewed for conformance with the Zoning Ordinance with respect to Article 3 (Zoning Districts), Article 4 (Use Standards), Article 5 (Site Standards), and any other applicable provisions of the Zoning Ordinance. Please see the attached charts for information pertaining to ordinance requirements. Items in bold below must be addressed and incorporated as part of the stamping set submittal.

- 1. <u>PRO Conditions and Deviations:</u> Please add the PRO Conditions and deviations listed in this letter on the site plan sheet for reference. Please refer to additional comments that need to be addressed to comply with the PRO Conditions listed in next section.
- 2. <u>Uses Permitted per approved PRO Agreement.</u> The Land as reclassified shall be used only as follows:
 - a. The larger existing building (23,493 square feet) shall be used for an auto body collision repair shop and related offices, along with an accessory use of car rental services, which shall have use of no more than 10 parking spaces in the rear yard of the building.
 - b. The smaller existing out-building (5,703 square feet) shall be used only for a use specifically approved by the Planning Commission, in its reasonable discretion. It appears that there is no proposed use or a prospective tenant for the out building. The applicant should provide an update. A Planning Commission approval is required for any proposed use. The applicant should contact Community Development department once a prospective tenant is determined
 - c. An enclosed yard in the rear yard for storage of towed vehicles of no more than 160 spaces. Current plan shows a total of 158 spaces.
- 3. <u>Designated Parking:</u> The plan should clearly label the 10 dedicated spaces for car rental, dedicated spaces for staging.
- 4. Lighting and Photometric Plan:

- a. Building Lighting (Sec. 5.7.2.A.iii): Relevant building elevation drawings showing all fixtures, the portions of the walls to be illuminated, luminance levels of walls and the aiming points of any remote fixtures. Please provide the photometric information on building facades, in addition to the site photometric plan.
- b. Lighting Plan (Sec.5.7.A.2): Specification sheets for all proposed lighting are not provided. Please provide as required
- c. Security Lighting (Sec. 5.7.3.H): Indicate what lights will be turned on past hours of operation for security reasons. A separate photometric plan is required for security lights only

MAJOR CONDITIONS OF PLANNED REZONING OVERLAY AGREEMENT

Some selected conditions that are part of draft PRO are included below. Please refer to the draft PRO agreement for other details. Staff comments are provided in **bold**.

- 1. The applicant shall provide \$10,000 for use by the City of Novi Grand River Corridor Improvement Authority in a manner consistent with the Grand River Corridor Improvement Plan, as determined by the Authority in its discretion (by way of example only, funding the installation of sidewalks in certain "gap" areas along Grand River to improve mobility). Such amount shall be paid to the City immediately upon recording of this Agreement. The applicant has paid the amount. This condition has been met.
- 2. Outside storage of vehicles in the enclosed rear yard shall be limited to 160 parking spaces only. Current plan shows a total of 158 spaces.
- 3. The smaller existing out-building shall be used only for a use permitted in the I-2 District and specifically approved by the Planning Commission, in its sole discretion. Developer acknowledges that the PRO process is a voluntary undertaking on its part, and a discretionary determination by the City. Because Developer cannot identify any particular use of the building, the City cannot determine is the use of that building will be an appropriate use or an overall benefit to the public or will instead detract from the PRO Plan and primary use of the Land as described in this Agreement. Given the lack of a specified use, the Planning Commission shall have the authority to (a) approve or deny any proposed future use, and (b) review and approve or deny any improvements to the Land in connection with such use, in accordance with the terms and conditions of this Agreement. It appears that there is no proposed use or a prospective tenant for the out building. The applicant should provide an update.
- 4. If the Developer, or a successor or company that acquires the Developer, ceases operation of the proposed outdoor vehicle storage operation at the site, then the City shall have the ability, without objection or challenge in any way by Developer, to rezone the land to its prior classification of I -1, Light Industrial. It appears that there is name change to the business. It is unclear if the ownership changed as well. The applicant should clarify.
- 5. In consideration of the City's waiver of the ordinance requirement that the rear storage area be paved, Developer shall
 - i. Keep the access aisle as shown on the PRO plan free from parked vehicles or other obstructions so that there is fire truck access at all times (with the details of the Developer's plan to designate or demarcate the access aisle shown on the final approved site plan); The plans do not show clear demarcation as required. Refer to Traffic review for more details.
 - ii. Undertake regular maintenance of the gravel storage area so as to prevent the migration of the gravel storage area to other areas of the Land or Development or adjacent properties or roadways or nearby waterbodies. To ensure compliance with these requirements, the City shall have a reasonable right to enter onto the Land or Development for purposes of inspection; provided, however, the City shall give 48

hours' notice of any expected inspection. If the City determines that corrective action is required to be taken, it shall issue a notice of corrective action, which shall include a time period for correction. Failure to comply shall be treated as a breach of this Agreement.

ORDINANCE DEVIATIONS

The following deviations from the standards of the zoning ordinance are hereby authorized pursuant to §7.13.D.i.c (2) of the City's Zoning Ordinance.

- 1. Planning deviation from Section 3.1.19.D for not meeting the minimum requirements for side yard setback for Parking (20 feet minimum required, 10.7 proposed in the northwest parking lot);
- 2. Landscape deviation from Section 5.5.3.A for not meeting the minimum requirements for a 10-15 foot tall landscaped berm or not providing the minimum required screening trees between residentially zoned property and industrial. A berm approximately 7 feet in height is proposed south of the southeast corner of the storage lot, but not along the entire southern frontage, nor at the southwestern corner of the property (not including the preserved woodland);
- 3. Landscape deviation from Section 5.5.3.C.ii and iii. for lack of interior canopy trees, in the southern portion of the vehicular storage area due to conflict with truck turning patterns.
- 4. Landscape deviation from Section 5.5.3.C.iv for lack of parking lot perimeter trees along 400 feet of eastern edge of property due to lack of room between drive and adjacent property;
- 5. Landscape deviation from Section 5.5.3.C.iv to allow planting of parking lot perimeter trees, more than 15 feet away from the edge of the vehicular storage area;
- 6. Landscape deviation from Section 5.5.3.D for the shortage of a total of 2980 square feet (37%) of required building foundation landscaping for the two buildings;
- 7. Landscape deviation from Section 5.5.3.D for allowing less than 75 percent of each building perimeter to be landscaped;
- 8. Landscape deviation from Section 5.5.3.D for the shortage of green scape along the building frontage facing Grand River (60% required, 54% proposed);
- 9. Landscape deviation from Section 5.5.3.C.ii.i. for the lack of landscape islands every 15 spaces within the enclosed outside storage yard due to the nature of the proposed use;
- 10. Traffic deviation from Section for proposing painted end islands in lieu of the required raised end islands.
- 11. Design and Construction waiver of Section 11-239 to allow gravel parking for storage yard in the rear.
- 12. Design and Construction waiver of Section 11-239 for lack of curb and gutter within the rear yard storage area.
- 13. Design and Construction waiver of Section 11-239 for lack of parking lot striping.

SUMMARY OF REVIEWS

- a. <u>Engineering Review:</u> Additional comments to be addressed with Final Site Plan. Engineering recommends conditional approval.
- b. <u>Landscape Review:</u> Additional comments to be addressed with Final Site Plan. Landscape recommends conditional approval.
- c. <u>Wetlands Review:</u> A City of Novi Non-minor Wetland Permit and Buffer Authorization are required for the proposed impacts to wetlands and regulated wetland setbacks. Additional comments to be addressed with Final Site Plan. Wetlands recommend approval.
- d. Woodlands Review: Not applicable
- e. <u>Traffic Review:</u> Additional comments to be addressed with Final Site Plan. Traffic recommends conditional approval.
- f. <u>Facade Review:</u> Façade is currently note recommending approval.

g. <u>Fire Review:</u> Additional comments to be addressed with Final Site Plan. Fire recommends conditional approval.

NEXT STEP: REVISED SITE PLAN SUBMITTAL

Façade review is currently not recommending approval. The proposed elevations are different from what was reviewed/approved as part of the PRO approval. However, the façade review notes the colors that are currently proposed are neutral and can be recommended with the exception of these comments:

- a. The color proposed for the louver feature and the accent band (SW6868 Real Red) is not consistent with Section 5.15.2 of the Façade Ordinance which prohibits intense colors. **Please work with our façade consultant to find a compatible red**.
- b. The façade materials on the side and rear elevations are not proposed to be changed. The PRO approval for the front façade was contingent on the side and rear elevations be painted or otherwise treated in a manner that is consistent with the front façade and that the existing natural fired clay tile will not be panted. Please provide revised side and rear elevations as noted.

<u>Please submit revised elevations addressing comments in Façade review letter.</u>

PLANNING COMMISSION MEETING

The site plan requires <u>Planning Commission's approval of Preliminary Site Plan, Wetland Permit and Storm Water Management Plan approval.</u> The site plan also requires a public hearing. <u>All façade issues should be resolved prior to scheduling the Planning Commission Meeting.</u>

Please work with the Planner to discuss timelines and deadlines.

FINAL SITE PLAN SUBMITTAL

After receiving the Preliminary Site Plan approval, please submit the following for Final site plan review and approval

- 1. Seven copies of Final Site Plan addressing all comments from Preliminary review
- 2. Response letter addressing all comments and refer to sheet numbers where the change is reflected
- 3. Final Site Plan Application
- 4. Final Site Plan Checklist
- 5. Engineering Cost Estimate
- 6. Landscape Cost Estimate
- 7. Other Agency Checklist
- 8. Hazardous Materials Packet (Non-residential developments)
- 9. Non-Domestic User Survey (Non-residential developments)
- 10. No Revision Façade Affidavit (if no changes are proposed for Façade)
- 11. Legal Documents as required
- 12. Drafts of any legal documents (note that off-site easements need to be executed and any on-site easements need to be submitted in draft form before stamping sets will be stamped)

ELECTRONIC STAMPING SET SUBMITTAL AND RESPONSE LETTER

After receiving Final Site Plan approval, please submit the following for Electronic stamping set approval:

- 1. Plans addressing the comments in all of the staff and consultant review letters in PDF format.
- 2. Response letter addressing all comments in ALL letters and ALL charts and refer to sheet numbers where the change is reflected.

STAMPING SET APPROVAL

Stamping sets are still required for this project. After having received all of the review letters from City staff the applicant should make the appropriate changes on the plans and submit 10 size 24" x 36" copies with original signature and original seals, to the Community Development Department for final Stamping Set approval.

SITE ADDRESSING

A new address is not required for this project. The applicant should contact the Building Division for an address prior to applying for a building permit. Building permit applications cannot be processed without a correct address. The address application can be found by clicking on this <u>link.</u>

Please contact the Ordinance Division 248.735.5678 in the Community Development Department with any specific questions regarding addressing of sites.

STREET AND PROJECT NAME

This project does not require approval from the Street and Project Naming Committee. Please contact Madeleine Kopko (248-347-0579) in the Community Development Department for additional information. The address application can be found by clicking on this link.

PRE-CONSTRUCTION MEETING

A Pre-Construction meeting is required for this project. Prior to the start of any work on the site, Pre-Construction (Pre-Con) meetings must be held with the applicant's contractor and the City's consulting engineer. Pre-Con meetings are generally held after Stamping Sets have been issued and prior to the start of any work on the site. There are a variety of requirements, fees and permits that must be issued before a Pre-Con can be scheduled. If you have questions regarding the checklist or the Pre-Con itself, please contact Sarah Marchioni [248.347.0430 or smarchioni@cityofnovi.org] in the Community Development Department.

CHAPTER 26.5

Chapter 26.5 of the City of Novi Code of Ordinances generally requires all projects be completed within two years of the issuance of any starting permit. Please contact Sarah Marchioni at 248-347-0430 for additional information on starting permits. The applicant should review and be aware of the requirements of Chapter 26.5 before starting construction.

If the applicant has any questions concerning the above review or the process in general, do not hesitate to contact me at 248.735.5607 or skomaragiri@cityofnovi.org

0 30

Sri Ravali Komaragiri - Planner



PLANNING REVIEW CHART: I-2: General Industrial District with a PRO

Review Date: October 07, 2019
Review Type: Preliminary Site Plan
Project Name: JSP 18-31 Keford Towing
Plan Date: September 12, 2019
Prepared by: Sri Komaragiri, Planner

E-mail: skomaragiri@cityofnovi.org; Phone: (248) 735-5607

Items in **Bold** need to be addressed by the applicant with the next submittal.

Item	Required Code	Proposed	Meets Code	Comments				
Zoning and Use Re	Zoning and Use Requirements							
Master Plan (adopted August 25, 2016)	Industrial Research Development Technology	Heavy Industrial	No	On June 03, 2019, the City Council approved the proposed PRO				
Area Study	Grand River Corridor Study		No	Concept plan and the agreement.				
Zoning (Effective December 25, 2013)	I-1: Light Industrial District	I-2 General Industrial	Yes					
Uses Permitted (Sec 3.1.18.8 & C)	Permitted use are subject to the PRO Agreement. Refer to Planning review letter for more details	Outdoor storage yard for towed vehicles (160 cars)	Yes	Uses permitted are consistent with the PRO agreement. The applicant should				
		Auto body repair shop with 19 service bays and a Car rental services with 10 spaces (23,493 SF)		contact Community Development department once a prospective tenant is determined				
		Tool and dye shop (5,703 SF)						
Phasing	Provide phases lines and detail description of activities in each phase	Phasing not proposed	NA					
Automobile Service	Automobile Service Establishment(Sec. 4.50)							
Site area	2 acres minimum	7.61 acres						
Site frontage	200 feet minimum	294.52 ft.						

Item	Required Code	Proposed	Meets Code	Comments
Vehicle parking within front yard setbacks	Not allowed	Not proposed	NA	
Vehicle parking within side yard setbacks	Not allowed	Not proposed	NA	
Service bay doors	No service bay doors shall face a major thoroughfare.	No doors	NA	
Curb cuts	Only 1 curb cut PC may require a marginal access roads; setbacks are measured from marginal access road	Two curb cuts existing	NA	
Height, bulk, dens	ity and area limitations (Sec 3.1.1	9)		
Frontage on a Public Street. (Sec. 5.12)	Frontage on a Public Street is required	Frontage on Grand River Avenue	Yes	
Access to Major Thoroughfare (Sec. 5.13)	Vehicular access shall be provided only to an existing or planned major thoroughfare or freeway service drive	Access to Grand River Avenue	Yes	
Minimum Zoning Lot Size for each Unit in Ac (Sec 3.6.2.D)	Except where otherwise provided in this Ordinance, the minimum lot area and width, and the maximum percent of lot coverage shall be		NA	
Minimum Zoning Lot Size for each Unit: Width in Feet	determined on the basis of off- street parking, loading, greenbelt screening, yard setback or usable open space		NA	
Open Space Area			NA	
Maximum % of Lot Area Covered (By All Buildings)	(Sec 3.6.2.D)	Existing Building	Yes	
Building Height (Sec. 3.1.19.D)	I-2: 60 ft.	Existing Building: varies from 11 feet to 33 feet	Yes	
Building Setbacks				
Front	100 ft.	181.5 ft.	Yes?	Setbacks do not conform
Rear	50 ft.	Appears to be in conformance 18 feet east		to the code, but they are considered legal non-conforming. No changes
Side	50 ft.	48.9 feet west (Existing setbacks)		to existing setbacks

Item	Required Code	Proposed	Meets Code	Comments
Front	No parking in front building setback of 100 ft. Minimum site area: 2 acres Parking area > 50 % of front yard	No parking proposed within 100 feet	Yes/N o?	This deviation is included the approved PRO agreement.
Rear	100 ft. min (Sec. 3.6.2.F)	103.4 ft.	Yes	
Side	20 ft. min	10.7 ft. west 20 ft. min on east	No	
	andards (Sec 3.6.2)For I-1 and I-2	T	ı	
Exterior Side Yard Abutting a Street (Sec 3.6.2.C)	All exterior side yards abutting a street shall be provided with a setback equal to front yard.	No side yard abutting street	NA	
Off-Street	Development is 2 acres in size	7.61 acres	Yes	
Parking in Front Yard (Sec 3.6.2.E)	Parking does not extend into required building setback (100 ft.)	102 ft.	Yes	
	Parking does not occupy more than 50% of area b/w front setback and bldg. façade	Appears to comply	Yes	
	Parking is screened with 2.5 ft. brick wall or landscape berm	A berm is proposed;	Yes	
	Planning Commission finds parking is compatible with surrounding area	To be determined	TBD	
Off-Street Parking in Side and Rear Yards abutting residential (Sec 3.6.2.F)	Parking does not occupy more than 50% of area b/w side and rear abutting residential and bldg. façade	Applicant is proposing outside storage for a major part of the rear yard.	Yes	
0.0.2.17	100 ft. setback	Appears to be in conformance		
Setback from Residential District (Sec 3.6.2.H)	Building shall be setback 3 feet for each foot of building height	33 feet. Maximum height99 feet building setback provided	Yes	
Wetland/Waterc ourse Setback (Sec 3.6.2.M)	A setback of 25ft from wetlands and from high watermark course shall be maintained	Buffers are indicated on the plan	Yes	
Additional Height (Sec 3.6.2.0)	Additional heights for selected building is allowed based on conditions listed in Sec 3.6.2.O	Existing building	NA	
Parking setback screening (Sec 3.6.2.P)	Required parking setback area shall be landscaped per sec 5.5.3.	Provided	Yes	

Item	Required Code	Proposed	Meets Code	Comments
Modification of parking setback requirements (Sec 3.6.2.Q)	The Planning Commission may modify parking setback requirements based on conditions listed in Sec 3.6.2.Q	10.7 ft. setback proposed for western side yard in front of the building	No	This deviation is included the approved PRO agreement.
Parking, Loading a	and Dumpster Requirements			
Parking Spaces Sec. 5.2 Sec. 4.50 Automobile Service Establishment Outside Storage As determined Car rental services Parking Space Dimensions and maneuvering Lanes (Sec. 5.3.2)	Automobile Service Establishment 2 spaces per each service plus 1 space for each employee -19 service bays and 20 employees Required: 58 spaces Outside Storage 158 vehicles Out Building Industrial warehouse establishment 1 space for 700 sf or five plus 1 per each employee 5703/700 = 8 spaces Car rental (2,318 sf) 1 per 222 GLA plus number of spaces designated or rental car parking 2318/222 = 10 spaces Refer to Section 5.2. To be determined based on the proposed use type 90°: 9 ft. x 19 ft. parking spaces with 24 ft. drives 9 ft. x 17 ft. parking spaces along 7 ft. interior sidewalks, provided a 4 in. curb at these	Total proposed parking: 263 158 vehicle storage 10 spaces for rental cars 94 spaces for office uses 9 ft. x 17ft. with 24' to 34' wide aisles to accommodate tow trucks	Yes?	Per approved PRO agreement, the car rental use shall have use of no more than 10 parking spaces in the rear yard of the building. Clearly label rental car parking on the plan The applicant also referred to parking for vehicles prior to moving them inside for repair. Please clearly label dedicated spaces used for staging.
	locations & along landscaping 0°: 8 ft. x 23 ft. parking spaces with 13 ft. drives	9 ft. 19 ft. parking		
Parking stall adjacent to entrance (Sec. 5.3.13)	 shall not be located closer than twenty-five (25) feet from the street right-of-way (ROW) line, street easement 	Not applicable	NA	

Item	Required Code	Proposed	Meets Code	Comments
	or sidewalk, whichever is closer			
End Islands (Sec. 5.3.12)	 End Islands with landscaping and raised curbs are required at the end of all parking bays that abut traffic circulation aisles. The end islands shall generally be at least 8 feet wide, have an outside radius of 15 feet, and be constructed 3' shorter than the adjacent parking stall as illustrated in the Zoning Ordinance 	The plan does not propose end islands in the rear yard and the outside storage	No	This deviation is included the approved PRO agreement.
Barrier Free Spaces Barrier Free Code	To be determined based on required parking	Proposed	Yes	
Barrier Free Space Dimensions Barrier Free Code	 8' wide with an 8' wide access aisle for van accessible spaces 5' wide with a 5' wide access aisle for regular accessible spaces 			
Barrier Free Signs Barrier Free Code	One sign for each accessible parking space.	Proposed	Yes	
Minimum number of Bicycle Parking (Sec. 5.16.1)	Four (4) spaces	Minimum 4 spaces	Yes	
Bicycle Parking General	No farther than 120 ft. from the entrance being served	Less than 120 ft.	Yes	
requirements (Sec. 5.16)	When 4 or more spaces are required for a building with multiple entrances, the spaces shall be provided in multiple locations	All four spaces proposed in a single location	Yes	
	Spaces to be paved and the bike rack shall be inverted "U" design	inverted "U" design	Yes	
	Shall be accessible via 6 ft. paved sidewalk	6 ft. paved sidewalk	Yes	
Bicycle Parking Lot layout (Sec 5.16.6)	Parking space width: 6 ft. One tier width: 10 ft. Two tier width: 16 ft. Maneuvering lane width: 4 ft. Parking space depth: 2 ft. single, 2 ½ ft. double	Six bike spaces proposed	Yes	

Item	Required Code	Proposed	Meets Code	Comments			
Loading Spaces (Sec. 5.4.1)	Loading area in the rear yard Loading area in interior side yard if it is adjacent to I, EXPO or EXO district	Proposed in the rear	Yes	Refer to Traffic review for more comments			
Accessory Structu	Accessory Structures						
Dumpster (Sec 4.19.2.F)	 Located in rear yard Attached to the building or No closer than 10 ft. from building if not attached Not located in parking setback If no setback, then it cannot be any closer than 10 ft, from property line. Away from Barrier free Spaces 	11 ft. from the building	Yes				
Dumpster Enclosure (Sec. 21-145. (c))	 Screened from public view A wall or fence 1 ft. higher than height of refuse bin And no less than 5 ft. on three sides Posts or bumpers to protect the screening Hard surface pad. Screening Materials: Masonry, wood or evergreen shrubbery 	Unable to determine	Yes?	Provide dumpster elevations to verify conformance			
Roof top equipment and wall mounted utility equipment (Sec. 4.19.2.E.ii)	All roof top equipment must be screened and all wall mounted utility equipment must be enclosed and integrated into the design and color of the building	Existing building	NA				
Roof top appurtenances screening	Roof top appurtenances shall be screened in accordance with applicable facade regulations, and shall not be visible from any street, road or adjacent property.	Existing building	NA				
	ed Conditions (Sec. 3.15)		1 1/				
Outdoor Storage	Storage cannot extend to a greater height than the obscure on-site screen	8 foot chain-link fence along edge of parking	Yes				
Sidewalks and Par	Sidewalks and Pathways						
Article XI. Off- Road Non- Motorized Facilities	A 6 foot sidewalk is required along Grand River Avenue	Existing sidewalk	Yes				
Pedestrian Connectivity	Assure safety and convenience of both vehicular	Provided	Yes				


Item	Required Code	Proposed	Meets Code	Comments
	and pedestrian traffic both within the site and in relation to access streets			
Other Requiremen	nts			
Exterior lighting (Sec. 5.7)	Photometric plan and exterior lighting details needed at time of Final Site Plan submittal	A plan is provided	Yes?	Refer to comments provided later in the chart
Design and Construction Standards Manual	Land description, Sidwell number (metes and bounds for acreage parcel, lot number(s), Liber, and page for subdivisions).	Provided	Yes	
General layout and dimension of proposed physical improvements	Location of all existing and proposed buildings, proposed building heights, building layouts, (floor area in square feet), location of proposed parking and parking layout, streets and drives, and indicate square footage of pavement area (indicate public or private).	Mostly provided	Yes?	Refer to Traffic review for more comments
Economic Impact Information	 Total cost of the proposed building & site improvements Number of anticipated jobs created (during construction & after building is occupied, if known) 	Provided on page 8 of the narrative	Yes	
Development and Street Names	Development and street names must be approved by the Street Naming Committee before Preliminary Site Plan approval	Not Applicable. Project name is an established business name		
Development/ Business Sign	Signage if proposed requires a permit.	Building signage is indicated on the elevations.		A sign permit is required. For sign permit information contact Ordinance at 248-347-0438.
Lighting and Photo	ometric Plan (Sec.5.7)			
Intent (Sec. 5.7.1)	Establish appropriate minimum levels, prevent unnecessary glare, reduce spillover onto adjacent properties & reduce unnecessary transmission of light into the night sky	A plan is provided	Yes	
Lighting Plan (Sec. 5.7.A.1)	Site plan showing location of all existing & proposed buildings, landscaping, streets, drives, parking areas & exterior lighting fixtures			

Item	Required Code	Proposed	Meets Code	Comments
Building Lighting (Sec. 5.7.2.A.iii)	Relevant building elevation drawings showing all fixtures, the portions of the walls to be illuminated, luminance levels of walls and the aiming points of any remote fixtures.	Not provided	No	Please provide the photometric information on building facades, in addition to the site photometric plan.
	Specifications for all proposed & existing lighting fixtures Photometric data	Provided Provided		Hours of operation not provided
Lighting Plan (Sec.5.7.A.2)	Fixture height Mounting & design Glare control devices Type & color rendition of lamps Hours of operation Photometric plan illustrating all light sources that impact the subject site, including spill-over information from neighboring properties	Provided (22 ft. to 25 ft.) Pole and wall mount LED		Specification sheets for all proposed lighting are not provided. Please provide as required
Required Conditions (Sec. 5.7.3.A)	Height not to exceed maximum height of zoning district (or 25 ft. where adjacent to residential districts or uses	25 ft. maximum	Yes	
Required Conditions (Sec. 5.7.3.B)	 Electrical service to light fixtures shall be placed underground Flashing light shall not be permitted Only necessary lighting for security purposes & limited operations shall be permitted after a site's hours of operation 	Notes are provided on sheet : Preliminary site plan	No	Please add these notes to photometric sheet P-1
Security Lighting (Sec. 5.7.3.H) Lighting for security purposes shall be directed only onto the area to be secured.	 All fixtures shall be located, shielded, and aimed at the areas to be secured. Fixtures mounted on the building and designed to illuminate the facade are preferred. 	Not provided	No	Indicate what lights will be turned on past hours of operation for security reasons. A separate photometric plan is required for security lights only
Required Conditions (Sec.5.7.3.E)	Average light level of the surface being lit to the lowest light of the surface being lit shall not exceed 4:1	Does not exceed 4:1	Yes	
Required Conditions (Sec. 5.7.3.F)	Use of true color rendering lamps such as metal halide is preferred over high & low	LED	Yes	

Item	Required Code	Proposed	Meets Code	Comments
	pressure sodium lamps			
	Parking areas: 0.2 min	All minimums are	Yes	
Min III. main ation	Loading & unloading areas: 0.4 min	met		
Min. Illumination (Sec. 5.7.3.k)	Walkways: 0.2 min			
(360. 3.7.3.8)	Building entrances, frequent use: 1.0 min			
	Building entrances, infrequent use: 0.2 min			
Max. Illumination adjacent to Non-Residential (Sec. 5.7.3.K)	When site abuts a non- residential district, maximum illumination at the property line shall not exceed 1 foot candle	Maximum of 0.8 provided along sides that abut non-residential	Yes	
Cut off Angles (Sec. 5.7.3.L)	when adjacent to residential districts - All cut off angles of fixtures must be 90° - maximum illumination at the property line shall not exceed 0.5 foot candle	0 foot candles provided along property lines abutting residential	Yes	

NOTES:

- 1. This table is a working summary chart and not intended to substitute for any Ordinance or City of Novi requirements or standards.
- 2. The section of the applicable ordinance or standard is indicated in parenthesis. Please refer to those sections in Article 3, 4 and 5 of the zoning ordinance for further details.
- 3. Please include a written response to any points requiring clarification or for any corresponding site plan modifications to the City of Novi Planning Department with future submittals.





PLAN REVIEW CENTER REPORT

October 10, 2019

Engineering Review

Keford Collision and Towing JSP18-0031

Applicant

Keford Properties, LLC

Review Type

Preliminary Site Plan

Property Characteristics

Site Location: South side of Grand River Avenue, between Taft Road and

Novi Road

Site Size: 7.61 acresPlan Date: 09/12/2019

Design Engineer: Alpine Engineering, Inc.

Project Summary

- Modifications to existing parking lot at existing building and addition of a tow-yard vehicle storage/parking area south of the existing building.
- Water service would be provided to the two existing buildings by two proposed domestic leads of unspecified diameter.
- Sanitary sewer service would be provided to the two existing buildings by two proposed 6-inch leads to an existing 18-inch main.
- Storm water would be collected on site, with bank full detention/pretreatment storage provided with restricted discharge to an off-site regional detention basin.

<u>Recommendation</u>

Approval of the Preliminary Site Plan is recommended, with items to be addressed at Final Site Plan submittal.

Comments:

The Preliminary Site Plan meets the general requirements of Chapter 11 of the Code of Ordinances, the Storm Water Management Ordinance and the Engineering Design Manual with the following exceptions, which shall be addressed at **Final Site Plan submittal**:

General

- 1. A right-of-way permit will be required from the City of Novi for work in the Grand River Avenue right-of-way.
- 2. A right-of-way permit will also be required from the Road Commission for Oakland County (RCOC) for work in the Grand River Avenue right-of-way.
- 3. The Non-domestic User Survey form shall be submitted to the City so it can be forwarded to Oakland County.
- 4. Show and label the existing 50-foot half right-of-way width for Grand River Avenue.
- 5. A license agreement will be required for fencing proposed within existing sanitary sewer easement.

Water Main

6. The applicant should be aware that additional hydrants may be required per Fire Department review, given the lack of existing hydrants on-site and the distance of the nearest existing hydrant northeast of the site in the Grand River Avenue right-of-way.

Storm Water Management Plan

- 7. The Storm Water Management Plan for this development shall be designed in accordance with the Storm Water Ordinance and Chapter 5 of the new Engineering Design Manual.
- 8. The storm water management plan proposes to maintain an existing condition of site drainage going into the Grand River right-of-way. Review and approval by the Road Commission for Oakland County will be required, and a variance from the Design and Construction Standards is required in any case where all drainage is not captured on-site.
- 9. Restricted discharge to an off-site regional detention basin is proposed. Bankfull storage will be provided on-site. Any applicable storm water detention tap fees will be pro-rated for bankfull detention storage provided on the site.
- 10. Provide a soil boring in the vicinity of the basin to determine soil conditions and to establish the high water elevation of the groundwater table.
- 11. One foot of freeboard shall be provided above the uppermost storage elevation, rather than the 0.4 foot shown on the plan.
- 12. A 25-foot vegetated buffer shall be provided around the storm water basin where any pavement runoff is directed toward the basin.
- 13. The maintenance access route to the basin outlet structure shall be a minimum of 15 feet wide for its entirety, including the proposed rip-rap and curb drop.
- 14. Provide a 5-foot wide stone bridge/access route allowing direct access to the standpipe from the bank of the basin during high-water conditions (i.e. stone 6-inches above high water elevation).

- 15. Provide an access easement for maintenance over the storm water detention system and the pretreatment structure. Also, include an access easement to the detention area from the public road right-of-way.
- 16. Provide manufacturer's details and sizing calculations for the pretreatment structure within the plans. Provide drainage area and runoff coefficient calculations specific to the area tributary to the treatment structure. The treated flow rate should be based on the 1-year storm event intensity (~1.6 In/Hr). Higher flows shall be bypassed.
- 17. Provide release rate calculations for the two design storm events addressed on this site (first flush and bankfull).
- 18. Due to maintenance concerns, each restricting orifice in the control structure shall be a minimum of 1 square-inch in size, even though this may result in a flow rate above that calculated.

Paving & Grading

- 19. In consideration of the City's waiver of the ordinance requirement that the rear storage area be paved, Developer shall:
 - a. Keep the access aisle as shown on the PRO plan free from parked vehicles or other obstructions so that there is fire truck access at all times (with the details of the Developer's plan to designate or demarcate the access aisle shown on the final approved site plan);
 - b. Undertake regular maintenance of the gravel storage area so as to prevent the migration of the gravel storage area to other areas of the Land or Development or adjacent properties or roadways or nearby waterbodies. To ensure compliance with these requirements, the City shall have a reasonable right to enter onto the Land or Development for purposes of inspection; provided, however, the City shall give 48 hours' notice of any expected inspection. If the City determines that corrective action is required to be taken, it shall issue a notice of corrective action, which shall include a time period for correction. Failure to comply shall be treated as a breach of this Agreement.
- 20. Design and Construction waivers of Section 11-239 of the City's Zoning Ordinance were authorized:
 - a. To allow gravel parking for storage yard in the rear;
 - b. For lack of curb and gutter within the rear yard storage area;
 - c. For lack of parking lot striping.
- 21. Two of the proposed barrier free ramps appear to exceed the absolute maximum longitudinal slope of 8.33%. These ramps are (1) the longest ramp at the northwest corner of the main existing building, and (2) the short ramp at the northeast corner of the paved parking lot.
- 22. Verify and label the slopes along the ingress/egress routing to the building from the barrier-free stalls. All barrier-free stalls shall comply with Michigan Barrier-Free regulations.
- 23. Detectable warning plates are required at all barrier free ramps, hazardous vehicular crossings and other areas where the sidewalk is flush with the adjacent drive or parking pavement. The barrier-free ramps shall comply

- with current MDOT specifications for ADA Sidewalk Ramps. Provide the latest version of the MDOT standard detail for detectable surfaces.
- 24. Label specific ramp locations on the plans where the detectable warning surface is to be installed.
- 25. Specify the product proposed and provide a detail for the detectable warning surface for barrier free ramps. The product shall be the concrete-embedded detectable warning plates, or equal, and shall be approved by the Engineering Division. Stamped concrete will not be acceptable.
- 26. Provide proposed contours for areas surrounding the rear yard gravel lot.
- 27. Clarify all proposed contours by labeling contour elevations.
- 28. Add pavement and curb grades to proposed parking along existing south building.
- 29. Curbing and walks adjacent to the end of 17-foot stalls shall be reduced to 4-inches high (rather than the standard 6-inch height to be provided adjacent to 19-foot stalls). Some top-of-curb grades adjacent to 17-foot stalls continue to be 6 inches above top-of-pavement.
- 30. Provide a plan view and cross-section of the retaining walls. Sheet with these details shall be signed and sealed by the design engineer responsible for the proposed retaining wall design and all associated calculations.

Soil Erosion and Sediment Control

31. An SESC permit is required. A full review has not been completed at this time. The review checklist detailing all SESC requirements is attached to this letter. Please submit an SESC permit application under separate cover. The application can be found on the City's website at http://cityofnovi.org/Reference/Forms-and-Permits.aspx.

Off-Site Easements

32. Any required off-site easements must be executed prior to final approval of the plans. Drafts shall be submitted at the time of the Final Site Plan submittal.

The following must be submitted at the time of Final Site Plan submittal:

- 33. A letter from either the applicant or the applicant's engineer must be submitted with the Final Site Plan highlighting the changes made to the plans addressing each of the comments listed above <u>and indicating the revised sheets involved</u>. Additionally, a statement must be provided stating that all changes to the plan have been discussed in the applicant's response letter.
- 34. An itemized construction cost estimate must be submitted to the Community Development Department for the determination of plan review and construction inspection fees. This estimate should only include the civil site work and not any costs associated with construction of the building or any demolition work. *The estimate must be itemized* for each utility (water, sanitary, storm sewer), on-site paving (square yardage), right-of-way paving (including proposed right-of-way), grading, and the storm water basin (basin construction, control structure, pre-treatment structure and restoration).

The following must be submitted with the Stamping Set:

(Please note that all documents must be submitted together as a package with the Stamping Set submittal with a legal review transmittal form that can be found on the City's website. Partial submittals will <u>not</u> be accepted.)

- 35. A draft copy of the Storm Drainage Facility Maintenance Easement Agreement (SDFMEA), as outlined in the Storm Water Management Ordinance, must be submitted to the Community Development Department. Once the agreement is approved by the City's Legal Counsel, this agreement will then be sent to City Council for approval/acceptance. The SDFMEA will then be recorded at the office of the Oakland County Register of Deeds. This document is available on our website.
- 36. A draft copy of the access easement to sanitary sewer monitoring manholes must be submitted to the Community Development Department. This document is available on our website.

The following must be addressed prior to construction:

- 37. A pre-construction meeting shall be required prior to any site work being started. Please contact Sarah Marchioni in the Community Development Department to setup a meeting (248-347-0430).
- 38. A City of Novi Grading Permit will be required prior to any grading on the site. This permit will be issued at the pre-construction meeting (no application required). No fee is required for this permit.
- 39. Material certifications must be submitted to Spalding DeDecker for review prior to the construction of any onsite utilities. Contact Ted Meadows at 248-844-5400 for more information.
- 40. Construction inspection fees must be paid to the Community Development Department.
- 41. Legal escrow fees must be deposited with the Community Development Department. All unused escrow will be returned to the payee at the end of the project. This amount includes engineering legal fees only. There may be additional legal fees for planning legal documents.
- 42. A storm water performance guarantee (equal to 120% of the cost required to complete the storm water management facilities) as specified in the Storm Water Management Ordinance must be posted at the Community Development Department.
- 43. Water and Sanitary Sewer Fees must be paid prior to the pre-construction meeting. Contact the Water & Sewer Division at 248-347-0498 to determine the amount of these fees.
- 44. A street sign financial guarantee (\$400 per traffic control sign proposed) must be posted at the Community Development Department. Signs must be installed in accordance with MMUTCD standards.

- 45. As described previously, a Soil Erosion Control Permit must be obtained from the City of Novi. Contact Sarah Marchioni in the Community Development Department, Building Division (248-347-0430) for forms and information. The financial guarantee and inspection fees will be determined during the SESC review.
- 46. A permit for all proposed work activities within the road right-of-way of Grand River Avenue must be obtained from the City of Novi. This application is available from the City Engineering Division or on the City website and can be filed once the Final Site Plan has been submitted. Please contact the Engineering Division at 248-347-0454 for further information. Please submit the cover sheet, standard details and plan sheets applicable to the permit only.
- 47. A permit for work within the road right-of-way of Grand River Avenue must be obtained from the Road Commission for Oakland County (RCOC). Please contact the RCOC (248-858-4835) directly with any questions. The applicant must forward a copy of this permit to the City. Provide a note on the plans indicating all work within the road right-of-way will be constructed in accordance with the RCOC standards.
- 48. An NPDES permit must be obtained from the MDEQ since the site is over 5 acres in size. The MDEQ may require an approved SESC plan to be submitted with the Notice of Coverage.
- 49. An inspection permit for the sanitary sewer taps must be obtained from the Oakland County Water Resource Commissioner (OCWRC).

The following must be addressed prior to issuance of a Temporary Certificate of Occupancy (TCO) approval for the development:

- 50. The amount of the incomplete site work performance guarantee for any outstanding site improvement items (limited to top course of pavement and other minor items), is calculated at 1.2 times the amount required to complete the site improvements (as specified in the Performance Guarantee Ordinance).
- 51. All easements and agreements referenced above must be executed, notarized and approved by the City Attorney and Engineering Division.
- 52. The City's consultant Engineer Spalding DeDecker will prepare the record drawings for this development. The record drawings will be prepared in accordance with Article XII, Design and Construction Standards, Chapter 11 of the Novi Code of Ordinances.
- 53. Submit an up-to-date Title Policy (dated within 90 days of City Council consideration of acceptance) for the purpose of verifying that the parties signing the Easement documents have the legal authority to do so. Please be sure that all parties of interest shown on the title policy (including mortgage holders) either sign the easement documents themselves or

provide a Subordination Agreement. Please be aware that the title policy may indicate that additional documentation is necessary to complete the acceptance process.

To the extent this review letter addresses items and requirements that require the approval of or a permit from an agency or entity other than the City, this review shall not be considered an indication or statement that such approvals or permits will be issued.

Please contact Victor Boron at (248) 735-5695 with any questions.


Victor Boron Civil Engineer

CC:

Sri Komaragiri, Community Development Angela Sosnowski, Community Development

Tina Glenn, Treasurers Kristin Pace, Treasurers Ben Croy, Engineering

T. Meadows, T. Reynolds; Spalding DeDecker





PLAN REVIEW CENTER REPORT

September 30, 2019

Preliminary Landscape Plan - Landscaping

Keford Towing

Review TypeJob #Preliminary Landscape Plan ReviewJSP18-0031

Property Characteristics

• Site Location: 45241 Grand River Ave.

Site Acreage: 7.6 acres

• Site Zoning: I-1 Proposed rezone to I-2.

Adjacent Zoning: North, East, West: I-1, South: RA, R-4

Plan Date: 9/12/2019

Ordinance Considerations

This project was reviewed for conformance with Chapter 37: Woodland Protection, Zoning Article 5.5 Landscape Standards, the Landscape Design Manual and any other applicable provisions of the Zoning Ordinance. Items in **bold** below must be addressed and incorporated as part of the Final Site Plans. Please follow guidelines of the Zoning Ordinance and Landscape Design Guidelines. This review and the accompanying Landscape Chart is a summary and not intended to substitute for any Ordinance.

Recommendation

This plan is recommended for Preliminary Site Plan approval. Please make the indicated changes on Final Site Plans.

Landscape Deviations Granted by the Planning Commission on 9/26/2018:

- Not meeting the minimum requirements for a 10 15 foot tall landscaped berm or not providing the minimum required screening trees between residentially zoned property and industrial. A berm approximately 7 feet in height is proposed south of the southeast corner of the storage lot, but not along the entire southern frontage, nor at the southwestern corner of the property (not including the preserved woodland);
- 2. Lack of interior canopy trees in the southern portion of the vehicular storage area due to conflict with truck turning patterns.
- 3. Lack of parking lot perimeter trees along 400 feet of the eastern edge of the property due to lack of room between drive and adjacent property
- 4. Parking lot perimeter trees planted more than 15 feet away from the vehicular storage area
- 5. Shortage of a total of 2980 square feet (37%) of required building foundation landscaping for the two buildings
- 6. Less than 75 percent of each building perimeter to be landscaped
- 7. Shortage of green scape along the building frontage facing Grand River (60% required, 54% proposed);
- 8. Lack of landscape islands every 25 spaces within the enclosed outside storage yard due to the nature of the proposed use

Please copy the above, including the meeting date, to Sheet L-1 in place of the other text regarding waivers.

Ordinance Considerations

Existing Soils (Preliminary Site Plan checklist #10, #17)

September 30, 2019 Page 2 of 3

Preliminary Landscape PlanJSP18-0031: KEFORD TOWING

Provided

Existing and proposed overhead and underground utilities, including hydrants.(LDM 2.e.(4)) Provided

Existing Trees (Sec 37 Woodland Protection, Preliminary Site Plan checklist #17 and LDM 2.3 (2) Provided

Adjacent to Residential - Buffer (Zoning Sec. 5.5.3.B.ii and iii)

- 1. The required 10-15' berm is not provided as required between the residential properties and the site.
- 2. A 7 foot tall berm is provided along the eastern 230' of the southern parking lot frontage, well south of the lot.
- 3. Most of the existing woodland at the southwest corner of the lot is being preserved.
- 4. A landscape deviation was granted for the lack of berm and landscaping for the parts of the southern frontage abutting residential property and for the lack of height of the proposed berm.
- 5. Additional evergreens have been added along the south border to provide additional screening for the residences to the south.

Required I-2 Screening/Outdoor Storage yards (4.55)

A landscape deviation was granted to allow the applicant to screen with evergreens and opaque fencing.

Adjacent to Public Rights-of-Way – Berm (Wall) & Buffer (Zoning Sec. 5.5.3.B.ii and iii) The required berm and landscaping are provided.

Street Tree Requirements (Zoning Sec. 5.5.3.E.i.c and LDM 1.d.)

The RCOC sight vision requirements leave no room for any street trees along Grand River and none are provided.

Parking Lot Landscaping (Zoning Sec. 5.5.3.C.)

- 1. Based on the vehicular use areas, 3,019 sf of islands and 15 interior trees are required. 3,049 sf of islands and 15 trees are provided, all but 3 of which are located in the north part of the site.
- 2. Landscape deviations were granted for the lack of interior islands and interior landscaping in the south section (vehicular storage area) of the site.

Parking Lot Perimeter Canopy Trees (Zoning Sec. 5.5.3.C.(3) Chart footnote)

- 1. The site has a total of 2203 If of parking lot perimeter, including access drives from Grand River, 412 If of which are along the east edge where there is no room for trees. The applicant has not proposed deciduous canopy trees along the eastern property line and most of the southern vehicular storage lot perimeter.
- 2. Landscape deviations were granted for the lack of perimeter trees along the east accessway due to a lack of room, and to plant parking lot perimeter trees further than 15 feet from the edge of the parking lot.

Loading Zone screening (Zoning Sec. 3.14, 3.15, 4.55, 4.56, 5.5)

- 1. An eight-foot screening fence with opacity greater than 90% is proposed around the entire storage area of the site. This, along with the evergreen trees planted along the west side of the site, is acceptable.
- 2. Additional screening beyond the opaque fencing is not required along the east side of the site as it fronts on a regional detention pond zoned I-1, which has a large berm on the eastern end that screens the historic home from the site.

Building Foundation Landscape (Zoning Sec 5.5.3.D.)

- 1. A total of 6064 sf of foundation landscaping is required for the main building. Only 5339sf are provided. A landscape deviation was granted for a shortage in the landscaping.
- 2. A total of 2016 sf of foundation landscaping is required for the outbuilding and 2385 sf is provided.
- 3. Neither building meets the 75% minimum requirement of building perimeter with at least 4' strip of landscaping, which is a variation. A landscape deviation was granted for this deficiency.
- 4. 54% of the main building's frontage facing Grand River is landscaped, which is less than the 60% requirement. A landscape deviation was granted for this deficiency.

Plant List (LDM 2.h. and t.)

- 1. Provided
- 2. The tree diversity requirements of the Landscape Design Manual were exceeded by the evergreens.
- 3. Please add Norway spruce (Picea abies) as an additional species of spruce to reduce the percentages of Abies concolor and Picea glauca.
- 4. 15 of 22 species used (68%) are native to Michigan.

Planting Notations and Details (LDM)

Provided

Storm Basin Landscape (Zoning Sec 5.5.3.E.iv and LDM 1.d.(3)

Provided

Irrigation (LDM 1.a.(1)(e) and 2.s)

- The proposed landscaping must be provided with sufficient water to become established and survive over the long term. Please note how this will be accomplished if an irrigation plan is not provided.
- 2. Please provide the plan with Final Site Plans or Electronic Stamping Sets at the latest.

Proposed topography. 2' contour minimum (LDM 2.e.(1))

Provided

Snow Deposit (LDM.2.q.)

Provided

Proposed trees to be saved (Sec 37 Woodland Protection 37-9, LDM 2.e.(1))

Provided

Corner Clearance (Zoning Sec 5.9)

Provided

Whi Meady

If the applicant has any questions concerning the above review or the process in general, do not hesitate to contact me at 248.735.5621 or rmeader@cityofnovi.org.

Rick Meader - Landscape Architect

LANDSCAPE REVIEW SUMMARY CHART - Preliminary Site Plan

Review Date: September 30, 2018

Project Name: JSP18 – 0031: Keford Collision & Towing

Plan Date: September 12, 2019

Prepared by: Rick Meader, Landscape Architect E-mail: rmeader@cityofnovi.org;

Phone: (248) 735-5621

Items in **Bold** need to be addressed by the applicant on the Final Site Plan.

Landscape Deviations Granted by the Planning Commission on 9/26/2018:

- 1. Not meeting the minimum requirements for a 10 15 foot tall landscaped berm or not providing the minimum required screening trees between residentially zoned property and industrial. A berm approximately 7 feet in height is proposed south of the southeast corner of the storage lot, but not along the entire southern frontage, nor at the southwestern corner of the property (not including the preserved woodland);
- 2. Lack of interior canopy trees in the southern portion of the vehicular storage area due to conflict with truck turning patterns.
- 3. Lack of parking lot perimeter trees along 400 feet of the eastern edge of the property due to lack of room between drive and adjacent property
- 4. Parking lot perimeter trees planted more than 15 feet away from the vehicular storage area
- 5. Shortage of a total of 2980 square feet (37%) of required building foundation landscaping for the two buildings
- 6. Less than 75 percent of each building perimeter to be landscaped
- 7. Shortage of green scape along the building frontage facing Grand River (60% required, 54% proposed);
- 8. Lack of landscape islands every 25 spaces within the enclosed outside storage yard due to the nature of the proposed use

Please copy the above, including the meeting date, to Sheet L-1 in place of the other text regarding waivers.

Item	Required	Proposed	Meets Code	Comments
Landscape Plan Requir	ements (LDM (2)			
Landscape Plan (Zoning Sec 5.5.2, LDM 2.e.)	 New commercial or residential developments Addition to existing building greater than 25% increase in overall footage or 400 SF whichever is less. 1"=20' minimum with proper North. Variations from this scale can be approved by LA Consistent with plans throughout set 	Scale 1"=50'	Yes	
Project Information	Name and Address	Yes	Yes	

Item	Required	Proposed	Meets Code	Comments
(LDM 2.d.)				
Owner/Developer Contact Information (LDM 2.a.)	Name, address and telephone number of the owner and developer or association	Yes – the address is on the cover sheet but not the Landscape plan.	Yes	
Landscape Architect contact information (LDM 2.b.)	Name, Address and telephone number of RLA/LLA	Yes	Yes	
Sealed by LA. (LDM 2.g.)	Requires original signature	Yes	Yes	Original signature is needed on printed stamping sets.
Miss Dig Note (800) 482-7171 (LDM.3.a.(8))	Show on all plan sheets	Yes	Yes	
Zoning (LDM 2.f.)	Include all adjacent zoning	Parcel: I-1 proposed rezone to I-2. North, East, West: I-1 South: RA, R-4	Yes	
Survey information (LDM 2.c.)	Legal description or boundary line surveyExisting topography	Topographic survey and legal description on Sheet 2	Yes	
Existing plant material Existing woodlands or wetlands (LDM 2.e.(2))	 Show location type and size. Label to be saved or removed. Plan shall state if none exists. 	 Existing trees and trees proposed to be removed shown on Sheet L-3. Tree chart and removal calculations also shown on Sheet L-3. 	Yes	See ECT review for more detailed discussion of woodlands and wetlands.
Soil types (LDM.2.r.)	 As determined by Soils survey of Oakland county Show types, boundaries 	 Sheet 5 Boundaries not shown, only Marlette mentioned. 	Yes	
Existing and proposed improvements (LDM 2.e.(4))	Existing and proposed buildings, easements, parking spaces, vehicular use areas, and R.O.W	Yes	Yes	
Existing and proposed utilities (LDM 2.e.(4))	Overhead and underground utilities, including hydrants	Yes	Yes	
Proposed grading. 2' contour minimum (LDM 2.e.(1))	Provide proposed contours at 2' interval	 7 foot tall berm is provided at southeast corner of property. It has 	Yes	

Item	Required	Proposed	Meets Code	Comments
		been extended to the east as requested to better screen the home southeast of the site. Section views of the property are provided.		
Snow deposit (LDM.2.q.)	Show snow deposit areas on plan	Yes	Yes	
LANDSCAPING REQUIRE				
Parking Area Landscap	e Requirements LDM 1.c. &	Calculations (LDM 2.0	.)	
General requirements (LDM 1.c)	Clear sight distance within parking islandsNo evergreen trees	Yes	Yes	
Name, type and number of ground cover (LDM 1.c.(5))	As proposed on planting islands	Low prairie mix is indicated on islands, lawn in greenbelt and perimeter.	Yes	
General (Zoning Sec 5	5.3.C.ii)			
Parking lot Islands (a, b. i)	 A minimum of 200 SF to qualify A minimum of 200sf unpaved area per tree planted in an island 6" curbs Islands minimum width 10' BOC to BOC 	All new islands in south section are just painted (on gravel).	No	A landscape deviation was granted for the painted islands in the vehicular storage area.
Curbs and Parking stall reduction (c)	Parking stall can be reduced to 17' and the curb to 4" adjacent to a sidewalk of minimum 7 ft.	Landscape island areas are provided.	Yes	
Contiguous space limit (i)	Maximum of 25 contiguous spaces	 31 is maximum bay length The applicant is not proposing the required islands in the south section in order to make it easier for their tow vehicles to maneuver around the site. 	No	A landscape deviation was granted for the lack of islands in the vehicular storage area.
Plantings around Fire Hydrant (d)	 No plantings with matured height greater than 12' within 	None	Yes	

Item	Required	Proposed	Meets Code	Comments
	10 ft. of fire hydrants Trees should also be at least 5 feet from underground lines.			
Landscaped area (g)	Areas not dedicated to parking use or driveways exceeding 100 sq. ft. shall be landscaped	Yes	Yes	
Clear Zones (LDM 2.3.(5))	25 ft corner clearance required. Refer to Zoning Section 5.5.9	 RCOC clear vision zones are provided. They occupy all of the frontage. 	Yes	 No street trees are required due to the RCOC requirements. This does not require a deviation as there is no room for the trees that would be required.
	OS-2, OSC, OST, B-1, B-2, B-3 district (Zoning Sec 5.5.3.C.		C-1, RC, Sp	
A = Total square footage of vehicular use areas up to 50,000sf x 7.5%	• A = x sf * 7.5 % = A sf • 50,000 * 7.5% = 3750 sf	NA		
B = Total square footage of additional paved vehicular use areas (not including A or B) over 50,000 SF) x 1 %	• B = x sf * 1% = B sf • (xxx - 50000) * 1% = xx sf	NA		
	d I-2 (Zoning Sec 5.5.3.C.iii)	l		
A. = Total square footage of vehicular use area up to 50,000 sf x 5%	• A = x sf * 5% = A sf • 50000 * 5% = 2500 sf			
B = Total square footage of additional paved vehicular use areas over 50,000 SF x 0.5%	■ B = 0.5% x 0 sf = B SF ■ (153824-50000)*0.5% = 519 sf			
All Categories				
C = A+B Total square footage of landscaped islands	2500 + 519 = 3019 SF	3049 sf	Yes/No	A landscape deviation was granted for the lack of landscape islands in the vehicular storage area.
D = C/200 Number of canopy trees required	 3019/200 = 15 Trees NOTE: The applicant cites the unique nature of their business as a justification for not providing the required 	15 trees	Yes/No	A landscape deviation was granted for the lack of landscape islands in the vehicular storage area.

Item	Required	Proposed	Meets Code	Comments
	interior or perimeter trees.			
Perimeter Green space	 1 Canopy tree per 35 If (2203)/35 = 63 trees - 12 trees deviation = 51 canopy trees required Maximum of 25% evergreens can be used for parking lot perimeter trees. 	 8 canopy trees 7 subcanopy trees (4.7 canopy equivalent) 20 evergreen trees 	No	 A landscape deviation was granted to not provide perimeter trees along the east drive. Another landscape deviation was granted to not require perimeter trees along the south and east sides of the vehicular storage area.
Accessway perimeter	 1 canopy tree per 35 If on each side of road, less widths of access drives. (xx lf)/35 = xx trees 	The accessway calculation was included in the overall parking lot perimeter calculation.	Yes	
Parking land banked	■ NA	No		

Berms, Walls and ROW Planting Requirements

Berms

- All berms shall have a maximum slope of 33%. Gradual slopes are encouraged. Show 1ft. contours
- Berm should be located on lot line except in conflict with utilities.
- Berms should be constructed with 6" of top soil.

Residential Adjacent to Non-residential (Sec 5.5.3.A) & (LDM 1.a)

Berm requirements (Zoning Sec 5.5.A) Landscaped berm 10-15 feet high required along south property line facing residential property.	provided for the 150 If west of the berm and east of the woods. A wetland, at	A landscape deviation was granted for the lack of the 10-15' tall berm as distance and the provided opaque fence, evergreens and existing trees will provide sufficient screening.
---	--	--

Item	Required	Proposed	Meets Code	Comments
		the entire south frontage to screen the residences to the south from view of the site.		
Planting requirements (LDM 1.a.)	LDM Novi Street Tree List	NA		
Adjacent to Public Righ	its-of-Way (Sec 5.5.B) and (LDM 1.b)		
Berm requirements (Zoning Sec 5.5.3.A.(5))	An undulating berm a minimum of 3 feet high with a 3 foot wide crest is required along Grand River.	Proposed berms are provided.	Yes	
Cross-Section of Berms	(LDM 2.j)			
Slope, height and width	 Label contour lines Maximum 33% Min. 3 feet flat horizontal area Minimum 3 feet high Constructed of loam with 6' top layer of topsoil. 	Yes	Yes	
Type of Ground Cover		Lawn		
Setbacks from Utilities	Overhead utility lines and 15 ft. setback from edge of utility or 20 ft. setback from closest pole	NA		
Walls (LDM 2.k & Zoning	sec 5.5.3.vi)			
Material, height and type of construction footing	Freestanding walls should have brick or stone exterior with masonry or concrete interior	No walls are proposed.		
Walls greater than 3 ½ ft. should be designed and sealed by an Engineer		NA		
ROW Landscape Screening Requirements (Sec 5.5.3.B. ii)				
Greenbelt width (2)(3) (5)	Parking: 25 ft. No Pkg: 25 ft	102 ft	Yes	
Min. berm crest width	None	No	No	
Minimum berm height (9)	None	No	No	
3' wall	(4)(7)	No		
Canopy deciduous or	■ Adjacent to Parking: 1	6 trees - 4 existing	Yes	

Item	Required	Proposed	Meets Code	Comments
large evergreen trees Notes (1) (10)	tree per 40 lf • (294–54)/40 = 6 trees	and 2 perimeter trees.		
Sub-canopy deciduous trees Notes (2)(10)	Adjacent to Parking: 1 tree per 35 lf(294-54)/35=7 trees	7 trees	Yes	
Canopy deciduous trees in area between sidewalk and curb (Novi Street Tree List)	Parking & No Parking:1 tree per 45 lfxx/45 = x trees	0 trees	Yes	The widths of the RCOC clear vision zones leave no room for any street trees along Grand River. No deviation is required.
	Sec 5.5.3.E.iii & LDM 1.d (2) W, building foundation land		dscaning a	nd I DM
Interior Street to Industrial subdivision (LDM 1.d.(2))	 1 canopy deciduous or 1 large evergreen per 35 l.f. along ROW No evergreen trees closer than 20 ft. 3 sub canopy trees per 40 l.f. of total linear frontage Plant massing for 25% of ROW 	NA		
Screening of outdoor storage, loading/unloading (Zoning Sec. 3.14, 3.15, 4.55, 4.56, 5.5)	Storage area shall be completely screened from view of adjacent residential or commercial districts.	 8 foot tall screening fence is provided around entire southern portion of vehicular use area. Evergreen trees or existing woods are provided along all of the south boundary. Evergreen trees are provided along west property line to screen lot from adjacent I-1 properties. A 7 foot tall berm is provided along eastern 210' of southern frontage 	Yes	
Transformers/Utility boxes (LDM 1.e from 1 through 5)	 A minimum of 2ft. separation between box and the plants Ground cover below 4" is allowed up to pad. 	While no transformers are shown, a note stating that transformers must be screened per	Yes	

Item	Required	Proposed	Meets Code	Comments
	 No plant materials within 8 ft. from the doors 	the detail provided on L-1 has been added.		
Building Foundation Lar	ndscape Requirements (Sec	c 5.5.3.D)		
Interior site landscaping SF	 Equals to entire perimeter of the building, less paved access points, x 8 with a minimum width of 4 ft. Main bldg.: 758 * 8 ft = 6064 sf Outbldg: 252 * 8 ft = 2016 sf 	5091 sf front building2385 sf outbuilding	No/Yes	A deviation was granted for the deficiency in foundation landscaping as the applicant is improving an existing site.
Zoning Sec 5.5.3.D.ii. All items from (b) to (e)	If visible from public street a minimum of 60% of the exterior building perimeter should be covered in green space	It appears that 54% of the building facing Grand River is landscaped.	No	A deviation was granted for the deficiency in foundation landscaping as the applicant is improving an existing site.
Detention/Retention Ba	sin Requirements (Sec. 5.5.	3.E.iv)		
Planting requirements (Sec. 5.5.3.E.iv)	 Clusters of large native shrubs shall cover 70- 75% of the basin rim area 10" to 14" tall grass along sides of basin Refer to wetland for basin mix 	 73% of the detention pond rim is landscaped with 3 species of native shrubs The pond is shown as being seeded. 	Yes	
Phragmites Control (Sec 5.5.6.C)	 Any and all populations of Phragmites australis on site shall be included on tree survey. Treat populations per MDEQ guidelines and requirements to eradicate the weed from the site. 	A note has been added stating that there is no Phragmites on the site.	Yes	
LANDSCAPING NOTES, DETAILS AND GENERAL REQUIREMENTS				
-	ze City of Novi Standard No	otes		
Installation date (LDM 2.1. & Zoning Sec 5.5.5.B)	Provide intended date	Fall or Spring 2019 or 2020	Yes	
Maintenance & Statement of intent (LDM 2.m & Zoning Sec 5.5.6)	 Include statement of intent to install and guarantee all materials for 2 years. 	Yes	Yes	


Item	Required	Proposed	Meets Code	Comments	
	 Include a minimum one cultivation in June, July and August for the 2-year warranty period. 				
Plant source (LDM 2.n & LDM 3.a.(2))	Shall be northern nursery grown, No.1 grade.	Yes	Yes		
Irrigation plan (LDM 2.s.)	A fully automatic irrigation system or a method of providing sufficient water for plant establishment and survival is required on Final Site Plans.	No		 Please add irrigation plan or information as to how plants will be watered sufficiently for establishment and long- term survival. If xeriscaping is used, please provide information about plantings included. 	
Other information (LDM 2.u)	Required by Planning Commission	NA			
Establishment period (Zoning Sec 5.5.6.B)	2 yr. Guarantee	Yes	Yes		
Approval of substitutions. (Zoning Sec 5.5.5.E)	City must approve any substitutions in writing prior to installation.	Yes	Yes		
	clude all cost estimates				
Quantities and sizes		Yes	Yes	Please provide plant list on Preliminary Site Plans	
Root type		No	No		
Botanical and common names	Refer to LDM suggested plant list	 Evergreen species exceed the diversity percentages of the Landscape Design Manual 15/22 species used (68%) are native to Michigan 	No/Yes	Please add Norway Spruce (<i>Picea abies</i>) to reduce the numbers of <i>Abies concolor</i> and <i>Picea glauca</i> .	
Type and amount of lawn		Yes	Yes		
Cost estimate (LDM 2.t)	For all new plantings, mulch and sod as listed on the plan	Yes	Yes		
Planting Details/Info (LDM 2.i) - Utilize City of Novi Standard Details					
Canopy Deciduous Tree	Refer to LDM for detail	Yes	Yes		
Evergreen Tree	drawings	Yes	Yes		

Item	Required	Proposed	Meets Code	Comments
Multi-stem Tree		Yes	Yes	
Shrub		Yes	Yes	
Perennial/ Ground Cover		Yes	Yes	
Tree stakes and guys. (Wood stakes, fabric guys)		Yes	Yes	
Tree protection fencing	Located at Critical Root Zone (1' outside of dripline)	Yes	Yes	
Other Plant Material Re	, i i i i i i i i i i i i i i i i i i i	1	T.	
General Conditions (LDM 3.a)	Plant materials shall not be planted within 4 ft. of property line	Yes	Yes	
Plant Materials & Existing Plant Material (LDM 3.b)	Clearly show trees to be removed and trees to be saved.	Sheet L-3	Yes	
Landscape tree credit (LDM3.b.(d))	Substitutions to landscape standards for preserved canopy trees outside woodlands/ wetlands should be approved by LA. Refer to Landscape tree Credit Chart in LDM	No		
Plant Sizes for ROW, Woodland replacement and others (LDM 3.c)	2.5" canopy trees 6' evergreen trees	Yes	Yes	
Plant size credit (LDM3.c.(2))	NA	No		
Prohibited Plants (LDM 3.d)	No plants on City Invasive Species List	None used		
Recommended trees for planting under overhead utilities (LDM 3.e)	Label the distance from the overhead utilities	 Overhead lines are clearly indicated. Subcanopy trees are proposed beneath the lines. 	Yes	
Collected or Transplanted trees (LDM 3.f)		None		
Nonliving Durable Material: Mulch (LDM 4)	 Trees shall be mulched to 3"depth and shrubs, groundcovers to 2" depth Specify natural color, finely shredded hardwood bark mulch. 	Yes	Yes	

Item	Required	Proposed	Meets Code	Comments
	Include in cost estimate. • Refer to section for additional information			

NOTES:

- 1. This table is a working summary chart and not intended to substitute for any Ordinance or City of Novi requirements or standards.
- 2. The section of the applicable ordinance or standard is indicated in parenthesis. For the landscape requirements, please see the Zoning Ordinance landscape section 5.5 and the Landscape Design Manual for the appropriate items under the applicable zoning classification.
- 3. Please include a written response to any points requiring clarification or for any corresponding site plan modifications to the City of Novi Planning Department with future submittals.





To:

Barbara McBeth, AICP City of Novi 45175 10 Mile Road Novi, Michigan 48375

CC:

Sri Komaragiri, Lindsay Bell, Kate Richardson, Madeleine Kopko, Victor Boron

AECOM 27777 Franklin Road Southfield MI, 48034 USA aecom.com

Project name:

JSP18-0031 Keford Towing and Collision Preliminary Site Plan Traffic Review

From: AECOM

Date:

October 9, 2019

Memo

Subject: JSP18-0031 Keford Towing and Collision Preliminary Site Plan Traffic Review

The preliminary site plan was reviewed to the level of detail provided and AECOM recommends **approval** for the applicant to move forward with the condition that the comments provided below are adequately addressed to the satisfaction of the City.

GENERAL COMMENTS

- 1. The applicant, Keford Collision and Towing is proposing to utilize the existing 23,493 SF building and the existing 5,703 SF building on the 7.61 acres parcel on the south side of Grand River Avenue, east of Taft Road for the operation of a towing and automobile collision service.
- 2. Grand River Avenue is under the jurisdiction of the Road Commission for Oakland County (RCOC).
- 3. The site is currently zoned I-1, Light Industrial, and the applicant is requesting an I-2 planned rezoning overlay.
- 4. Summary of traffic-related waivers/variances:
 - a. The applicant was granted a waiver to install painted end islands in lieu of raised end islands.
 - b. The applicant was granted a waiver for the lack of landscape islands every 15 consecutive spaces.

TRAFFIC IMPACTS

AECOM performed an initial trip generation estimate based on the ITE Trip Generation Manual, 10th Edition, as
follows. The ITE Code (Automobile Care Center) is the most closely-related land use available in the ITE Trip
Generation Manual, even though it does not match the use of Keford Towing specifically. Note that the 5,703 SF
building is not included in the trip generation since the land use for that building has not yet been confirmed.

ITE Code: 942 – Automobile Care Center Development-specific Quantity: 23,493 GSF

Zoning Change: N/A

Trip Generation Summary							
Estimated Peak- Direction Trips City of Novi Threshold Threshold							
AM Peak-Hour Trips	53	35	100	No			

PM Peak-Hour Trips	73	38	100	No
Daily (One- Directional) Trips	Not Available	N/A	750	No

2. The number of trips does not exceed the City's threshold of 100 trips per either the AM or PM peak hour. AECOM recommends performing the following traffic impact study in accordance with the City's requirements.

Trip Impact Study Recommendation						
Type of Study: Justification						
Rezoning Traffic Impact Statement	As part of the PRO process, the applicant is required to submit a rezoning traffic impact study. The applicant submitted a rezoning traffic impact study on July 16, 2018. AECOM review of the traffic impact study is discussed in a separate letter.					

EXTERNAL SITE ACCESS AND OPERATIONS

The following comments relate to the external interface between the proposed development and the surrounding roadway(s).

1. The applicant is not proposing any modifications to the external site access points at this time.

INTERNAL SITE OPERATIONS

The following comments relate to the on-site design and traffic flow operations.

- 1. General Traffic Flow
 - a. The applicant has generally indicated 24 foot aisles throughout the site.
 - b. The applicant is proposing an 18 foot wide, one-way emergency access drive along the east side of the building. The applicant should provide further detail regarding the gate and signing requirements and should work with the Fire Marshal regarding the need for gates at either end of the drive.
 - c. The applicant should indicate the manner in which the drive aisles in the unstriped rear gravel lot will be maintained for clear fire access.
 - d. The applicant was granted a deviation to install painted end islands in lieu of raised end islands.
 - The applicant has included dimensions for the widths of the proposed painted end islands throughout the site that are generally in compliance with City requirements as stated in Section 5.3.12 of the Zoning Ordinance.
 - i. Note that all end islands shall be constructed three (3) feet shorter than the adjacent parking space.
 - ii. The radii of the painted end islands are generally in compliance with City standards, with the exception of the following.
 - 1. The applicant should provide justification for the irregular raised end island near the building canopy on the south side of the site or update to meet City standards.
 - Additionally, there is a painted end island proposed near the south side of the auxiliary building within the gated area that has an outside radius of 10 feet. This should be updated to a minimum of 15 feet.

- f. The applicant has proposed a trash receptacle in the rear yard. The trash receptacle is located in a position that, while during pick-up periods, may diminish the ability for vehicles to exit the nearest parking space; however, it is not expected to diminish accessibility beyond acceptable levels.
- g. The applicant has indicated a loading ramp location and a 10' by 25' loading zone on the site plan.
 - i. The applicant provided truck travel patterns throughout the site and confirmed accessibility to/from the loading zone.
- h. There are proposed parking bays that have more than 15 consecutive parking spaces. The applicant has been granted a deviation for the lack of landscape islands every 15 spaces in accordance with the City's Zoning Ordinance, section 5.5.3.C.ii.i.

2. Parking Facilities

- a. Refer to the Planning Letter for information about parking requirements and calculations.
- b. The applicant has indicated 17 foot long parking spaces abutting four inch curbs, and 19 foot long parking spaces in all other areas.
- c. The applicant has provided the width of the barrier-free parking spaces and aisles, which are in compliance with City standards.
 - i. One of the barrier-free parking spaces in proposed to be behind the gated portion of the parking lot. The applicant could consider moving this space to be within the main parking lot area.
- d. The applicant has proposed a barrier-free parking space along the western side of the property and should strongly consider relocating this parking space to be closer to the building entrance which it is serving. The applicant indicated that the grading of the site limits the ability to move this space.
 - i. The applicant should provide a ramp to the sidewalk next to this accessible parking space.
- e. The applicant should review the curb heights throughout the site to generally provide 6" curbs for all landscape areas, except when placed directly in front of a 17' parking space where the curb should be 4".
 - The grading plan and details are generally in compliance with this; however, there are locations
 throughout the site where further clarification is needed, such as along the existing building to the
 south.
 - ii. Note that when a 17' space is provided, there must be a clear 2' area to accommodate the vehicle overhang. The applicant has provided a detail showing the 2' overhang.
- f. The applicant has provided four (4) bicycle parking spaces.
 - The bicycle parking layout details are in conformance with Section 5.16.5 of the Zoning Ordinance.
 - ii. The sidewalk in front of the bicycle parking is 8 feet, which is in compliance with City standards.
 - iii. The applicant should ensure that there is a barrier between the bicycle parking spaces and the drive aisle, such as a curb.

3. Sidewalk Requirements

- a. The applicant should dimension the width of all proposed sidewalks.
 - i. Sidewalks throughout the site are required to be a minimum of 5' wide.
 - ii. Note that when a 17' parking space abuts a sidewalk, the sidewalk shall be 4" in height and a minimum of 7' wide to accommodate a 2' vehicle overhand and provide 5' of unobstructed travel way for non-motorized users.
- b. The applicant has labeled sidewalk ramps on the plans and should include the latest Michigan Department of Transportation (MDOT) detail.

SIGNING AND STRIPING

- 1. All on-site signing and pavement markings shall be in compliance with the Michigan Manual on Uniform Traffic Control Devices (MMUTCD). The following is a discussion of the proposed signing and striping.
- 2. The applicant has included a sign quantity table.
- 3. The applicant should provide the following notes related to proposed signing.

- a. Traffic control signs shall use the FHWA Standard Alphabet series.
- 4. The applicant should provide notes and details related to proposed pavement markings.
 - Detail the pavement markings for the end islands and other hatched areas, including color, striping width, etc.
 - b. Detail the pavement markings for crosswalks, including color and striping width.
 - i. The applicant should consider adding crosswalk markings at the northeast sidewalk ramp to the sidewalk that leads to Grand River Avenue.
 - c. A detail has been provided for the international symbol for accessibility.

Should the City or applicant have questions regarding this review, they should contact AECOM for further clarification.

Sincerely,

AECOM

Patricia Thompson, EIT


Patricia a Thompson

Traffic Engineer

Josh A. Bocks, AICP, MBA

John Book

Senior Transportation Planner/Project Manager





ECT Project No. 190657-0100 October 7, 2019

Ms. Barbara McBeth, AICP City Planner Community Development Department City of Novi 45175 W. Ten Mile Road Novi, Michigan 48375

Re: Keford Collision & Towing (JSP18-0031)

Wetland Review of the Preliminary Site Plan (PSP19-0142)

Dear Ms. McBeth:

Environmental Consulting & Technology, Inc. (ECT) has reviewed the Preliminary Site Plan for the proposed Keford Collision & Towing project prepared by Alpine Engineering, Inc. dated September 12, 2019 and stamped "Received" by the City of Novi Community Development Department on September 13, 2019 (Plan). The Plan was reviewed for conformance with the City of Novi Wetland and Watercourse Protection Ordinance and the natural features setback provisions in the Zoning Ordinance.

ECT currently recommends approval of the Preliminary Site Plan for Wetlands. The Applicant shall address the items noted in the *Wetland Comments* Section of this letter prior to receiving Wetland approval of the Final Site Plan.

Item	Required/Not Applicable
Wetland Permit (specify Non-Minor or Minor)	Required (Non-Minor)
Wetland Mitigation	Not Required
Wetland Buffer Authorization	Required
EGLE Permit	To Be Determined. It is the applicant's responsibility to contact EGLE in order to determine the need for a wetland use permit.
Wetland Conservation Easement	Not Required

The proposed project is located south of Grand River Avenue and east of Taft Road in Section 15. The Plan proposes the construction of proposed pavement and asphalt improvements around two (2) existing buildings to remain, associated storm sewer, and a stormwater detention basin.

Based on our review of the application, Novi aerial photos, Novi GIS, the City of Novi Official Wetlands and Woodlands Maps (see Figure 1, attached), and our wetland verification site inspection conducted on July 25, 2018 it appears as if this proposed project site contains three (3) areas of on-site wetlands.

Wetland Evaluation

Environmental Consulting & Technology, Inc. (ECT) conducted a wetland evaluation for the proposed project site on July 25, 2018. ECT's in-office review of available materials included the City of Novi Regulated Wetland and Watercourse map (see Figure 1), USGS topographic quadrangle map, NRCS soils

2200 Commonwealth Blvd., Suite 300 Ann Arbor, MI 48105

> (734) 769-3004

FAX (734) 769-3164 Keford Collision & Towing (JSP18-0031) Wetland Review of the Preliminary Site Plan (PSP19-0142) October 7, 2019 Page 2 of 12

map, USFWS National Wetland Inventory map, and historical aerial photographs (from Oakland County). The applicant has also provided a Wetland Delineation map (Figure 2) prepared by King & MacGregor Environmental, Inc. dated July 16, 2018. As noted, three (3) wetlands have been delineated, but not all of these wetland areas are indicated on the City's Regulated Wetlands Map. Based on our review of this information the overall proposed project parcel contains areas mapped as City-Regulated Wetlands/Watercourses. The site appears to contain wetland/watercourse areas that are regulated by the City of Novi as well as the Michigan Department of Environment, Great Lakes, and Energy (EGLE; formerly MDEQ).

The focus of the site inspection was to review site conditions in order to determine whether City-regulated wetlands are found on-site. King & MacGregor Environmental, Inc. (KME) completed a wetland delineation for this site. The Wetland Delineation map (Figure 2) is dated July 16, 2018. Pink wetland boundary flagging was in place at the time of this site inspection. ECT reviewed the flagging and agrees that the wetland boundaries were accurately flagged in the field. Based on the existing vegetation and topography, it is ECT's assessment that the on-site wetlands have been accurately delineated on-site.

The following is a brief description of the on-site wetland features as provided on the original Wetland Delineation map (see Figure 2 provided by KME):

Wetland A – Scrub shrub wetland located in the southwest portion of the site. Wetland A is listed as less than 0.01-acre. The dominant wetland vegetation includes common buckthorn (*Rhamnus cathartica*), green ash (*Fraxinus pennsylvanica*), and Virginia creeper (*Parthenocissus quinquefolia*). This wetland is a small, isolated wetland.

Wetland B – Scrub-shrub and emergent wetland located on the eastern and southern portions of the site. This wetland extends off-site to the east and south, however the on-site portion is listed as 0.32-acres. The dominant wetland vegetation includes sedges (*Carex spp.*), reed canary grass (*Phalaris arundinacea*), cattails (*Typha spp.*), eastern cottonwood (*Populus deltoides*), and box elder (*Acer negundo*).

Wetland C – Scrub shrub wetland located in the western portion of the site but extends off-site to the west. Wetland C is listed as less than 0.01-acre. The dominant wetland vegetation is similar to that of Wetland A.

Wetland Impact Review

As noted above, several areas of wetland have been confirmed on the subject property by the applicant's wetland consultant (KME) and ECT. Currently, the Plan indicates two (2) direct impacts to on-site wetlands. The Plan quantifies the areas of the proposed wetland impacts on Sheet 3 (*Preliminary Grading Plan*). The total amount of direct (i.e., fill or excavation) impact to on-site wetlands currently indicated is 0.065-acre. The current impact to Wetland A in the southwest portion of the site (Impact 'B' on the *Preliminary Grading Plan*) is for the purpose of parking lot construction. The impact to Wetland B on the east side of the site (Impact 'A' on the *Preliminary Grading Plan*) is for the purpose of constructing parking area/loading ramp and the stormwater detention basin. The Plan also proposes the discharge of pre-treated stormwater runoff to Wetland B on the east side of the site from the proposed pre-treatment detention basin.

The following table summarizes the proposed wetland impacts as listed on the *Preliminary Grading Plan* (Sheet 3):



Keford Collision & Towing (JSP18-0031) Wetland Review of the Preliminary Site Plan (PSP19-0142) October 7, 2019 Page 3 of 12

Table 1. Proposed Wetland Impacts

Impact Area	Wetland Impacted	City Regulated?	MDEQ Regulated?	Impact Area (square feet)	Impact Area (acres)	Impact Volume (cubic yards)
A	В	Yes City Regulated /Essential	Likely	1,841	0.04	120
В	A	Yes City Regulated /Essential	Likely	973	0.02	15
С	С	Yes City Regulated /Essential	Likely	None	None	None
TOTAL				2,814	0.06	135

In addition to the proposed wetland impacts, the Plan proposes disturbance to on-site 25-foot wetland buffer areas. The applicant is urged to minimize impacts to all wetlands and 25-foot wetland setback areas to the greatest extent practicable. The City regulates wetland and watercourse buffers/setbacks. Article 24, Schedule of Regulations, of the Zoning Ordinance states that:

"There shall be maintained in all districts a wetland and watercourse setback, as provided herein, unless and to the extent, it is determined to be in the public interest not to maintain such a setback. The intent of this provision is to require a minimum setback from wetlands and watercourses".

The proposed wetland buffer impacts appear to be to the entire setback of Wetland A in the southwestern portion of the site, a large portion of the Wetland C buffer on the western side of the site, and portion of the Wetland B buffer on the eastern side of the site. The Applicant shall indicate whether all proposed impacts to the 25-foot wetland buffer are permanent or temporary on subsequent plan submittals. All impacts on the *Preliminary Grading Plan* (Sheet 3) appear to be permanent, however a Low Prairie Seed Mix is proposed on the *Landscape Plan* (Sheet L-1). It is not clear where this particular seed mix is proposed to be installed.



Keford Collision & Towing (JSP18-0031) Wetland Review of the Preliminary Site Plan (PSP19-0142) October 7, 2019 Page 4 of 12

The following table summarizes the proposed wetland setback impacts as listed on the Plan:

Table 2. Proposed 25-Foot Wetland Buffer Impacts

Impact Wetland Buffer		Wetland Buffer Area		Buffer In	Dura oco of	
Impact Area	Impacted	Square Feet	Acre	Square Feet	Acre	Purpose of Impact
A	В	6,194	0.14	4,987	0.11	Parking lot, loading ramp detention basin
В	A	5,464	0.13	5,464	0.13	Parking lot
С	С	1,992	0.05	1,598	0.04	Grading for storm sewer inlet
TOTAL		13,650	0.32	12,049	0.28	

Regulatory Status - EGLE

ECT has evaluated the on-site wetlands and believes that they are all considered to be essential/regulated by the City of Novi as they meet one or more of the essentiality criteria (i.e., functions and values) outlined in the City of Novi Wetland and Watercourse Protection Ordinance and regulated by EGLE. As noted, the wetlands appear to accurately flagged in the field and appear to be generally indicated accurately on the *Wetland Delineation Map* provided by KME (Figure 2, attached).

EGLE generally regulates wetlands that are within 500 feet of an inland lake, pond, or stream, or within 1,000 feet of a Great Lake, Lake St. Clair, the St. Clair River, or the Detroit River. Isolated wetlands five (5) acres in size or greater are also regulated. EGLE may also exert regulatory control over isolated wetlands less than five acres in size "...if the department determines that protection of the area is essential to the preservation of the natural resources of the state from pollution, impairment, or destruction and the department has notified the owner". It appears as if a tributary to the Walled Lake Branch of the Middle Rouge River may be enclosed and flow through this site within an existing 30-inch stormsewer (appears to connect Wetlands B and C). It is the applicant's responsibility to contact EGLE in order to confirm the regulatory authority with respect to the on-site wetland areas. In a *Pre-Application Meeting Response to Review* letter dated September 12, 2019, the applicant's engineer notes that the wetland permitting is currently in process with EGLE.

Regulatory Status - City of Novi

The City of Novi Wetland and Watercourse Protection Ordinance (City of Novi Code of Ordinances, Part II, Chapter 12, Article V.; Division 2.) describes the regulatory criteria for wetlands and review standards for wetland permit applications. The City of Novi regulates wetlands that are: (1) contiguous to a lake, pond, river or stream, as defined in Administrative Rule 281.921; (2) two (2) acres in size or greater; or (3) less than two (2) acres in size but deemed essential to the preservation of the natural resources of the city under the criteria set forth in subsection 12-174(b). Wetlands deemed regulated by the City of Novi require the approval of a use permit for any proposed impacts to the wetland.

ECT has evaluated the areas of on-site wetland and believes that each wetland is regulated by the City's Wetland and Watercourse Protection Ordinance because all on-site wetlands appear to be either located within 500-feet of a regulating stream/drain or extend offsite and are 2 acres in size or greater.



Keford Collision & Towing (JSP18-0031) Wetland Review of the Preliminary Site Plan (PSP19-0142) October 7, 2019 Page 5 of 12

It should be noted that in those cases where an activity results in the impact to wetland areas of 0.25-acre or greater that are deemed essential under City of Novi Ordinance subsection 12-174(b) mitigation shall be required. The applicant shall submit a mitigation plan which provides for the establishment of replacement wetlands at a ratio of 1:1 through 2:1 times the area of the natural wetland impaired or destroyed, if impacts meet or exceed the 0.25-acre threshold. In general, the MDEQ's threshold for the requirement of wetland mitigation is 0.3-acre of wetland impacts. Wetland mitigation does not appear to be a requirement of the current Plan.

As noted above, any proposed use of the wetlands will require a City of Novi Wetland Use Permit as well as an Authorization to Encroach the 25-Foot Natural Features Setback for any proposed impacts to the 25-foot wetland buffers. The applicant is urged to minimize impacts to on-site wetlands and wetland setbacks to the greatest extent practicable. The City regulates wetland buffers/setbacks. Article 24, Schedule of Regulations, of the Zoning Ordinance states that:

"There shall be maintained in all districts a wetland and watercourse setback, as provided herein, unless and to the extent, it is determined to be in the public interest not to maintain such a setback. The intent of this provision is to require a minimum setback from wetlands and watercourses".

Finally, as proposed, the project will require a City of Novi Non-Minor Use wetland permit. The granting or denying of nonresidential minor use permits shall be the responsibility of the Community Development Department. A nonresidential minor use permit is a permit for activities consisting of no more than one (1) of the following activities which have a minimal environmental effect:

- a. Minor fills of three hundred (300) cubic yards or less and not exceeding ten thousand (10,000) square feet in a wetland area, providing the fill consists of clean, nonpolluting materials which will not cause siltation and do not contain soluble chemicals or organic matter which is biodegradable, and providing that any upland on the property is utilized to the greatest degree possible. All fills shall be stabilized with sod, or seeded, fertilized and mulched, or planted with other native vegetation, or riprapped as necessary to prevent soil erosion.
- b. Installation of a single water outfall provided that the outlet is riprapped or otherwise stabilized to prevent soil erosion.
- c. Watercourse crossings by utilities, pipelines, cables and sewer lines which meet all of the following design criteria:
 - i. The method of construction proposed is the least disturbing to the environment employable at the given site;
 - ii. The diameter of pipe, cable or encasement does not exceed twenty (20) inches;
 - iii. A minimum of thirty (30) inches of cover will be maintained between the top of the cable or pipe and the bed of the stream or other watercourse on buried crossings; and
 - iv. Any necessary backfilling will be of washed gravel.
- d. Extension of a wetland/watercourse permit previously approved by the Planning Commission.
- e. Replacement of a culvert of an identical length and size, and at the same elevation. If the proposed culvert is of a greater length or size than the existing culvert, or is a new culvert



Keford Collision & Towing (JSP18-0031) Wetland Review of the Preliminary Site Plan (PSP19-0142) October 7, 2019 Page 6 of 12

altogether, it must meet the conditions of subpart c., above, to qualify for a nonresidential minor use permit.

f. Temporary impacts where the encroachment into protected areas is less than five hundred (500) feet.

Because the project contains a proposed stormwater outfall as well as two (2) direct impacts to wetlands, a Non-Minor Wetland Permit (and approval of Planning Commission) shall be required.

Wetland and Watercourse Comments

The following are repeat comment from our Wetland Review of the PRO Concept Plan (PSP18-0107) letter dated August 7, 2018. The current status of each comment follows in *bold italies*. ECT recommends that the Applicant address the items noted below in subsequent site plan submittals:

1. The wetland and wetland buffer boundaries indicated on the Plan appear to be approximate. Subsequent site plan submittals shall include the actual, surveyed wetland boundary information that appears to be included on the Wetland Delineation map provided by KME (Figure 2). The wetland flag numbers shall also be provided on the Plan.

This comment has been satisfactorily addressed. This information has been included on the Topographic Survey (Sheet 2).

2. It is unclear if the proposed site work will impact Wetland C, however it does not appear likely. The boundaries of Wetland C are not currently shown on Sheet 1. This information should be provided/clarified on subsequent site plan submittals.

This comment has been satisfactorily addressed. This information has been included on the Preliminary Grading Plan (Sheet 3).

3. The applicant shall indicate, quantify and label all existing areas of wetland and 25-foot wetland buffers (square feet or acres) on the Plan.

This comment has been satisfactorily addressed. This information has been included on the Preliminary Grading Plan (Sheet 3).

4. The applicant shall indicate, quantify and label all proposed impacts to the wetlands (square feet or acres) including proposed volume of cut/fill (cubic feet or cubic yards).

This comment has been satisfactorily addressed. This information has been included on the Preliminary Grading Plan (Sheet 3).

5. The applicant shall indicate, quantify and label all proposed impacts to the 25-foot wetland setbacks (square feet or acres).



Keford Collision & Towing (JSP18-0031) Wetland Review of the Preliminary Site Plan (PSP19-0142) October 7, 2019 Page 7 of 12

This comment has been satisfactorily addressed. This information has been included on the Preliminary Grading Plan (Sheet 3).

6. It appears as though a MDEQ Wetland Permit and a City of Novi Non-Minor *Wetland Use Permit* would be required for any proposed impacts to on-site wetlands, if applicable. A City of Novi *Authorization to Encroach the 25-Foot Natural Features Setback* would be required for any proposed impacts to on-site 25-foot wetland or watercourse buffers.

This comment has been partially addressed. In a Pre-Application Meeting Response to Review letter dated September 12, 2019, the applicant's engineer notes that the wetland permitting is currently in process with EGLE. The Applicant should provide a copy of the EGLE Wetland Use Permit application to the City (and our office) for review and a copy of the approved permit upon issuance. A City of Novi Wetland Permit cannot be issued prior to receiving this information.

7. It should be noted that it is the Applicant's responsibility to confirm the need for a Permit from the MDEQ for any proposed wetland or floodplain impacts. Final determination as to the regulatory status of any on-site wetlands (if applicable) shall be made by MDEQ. The Applicant should provide a copy of the MDEQ Wetland Use Permit application to the City (and our office) for review and a copy of the approved permit upon issuance. A City of Novi Wetland Permit cannot be issued prior to receiving this information.

This comment has been partially addressed. See Comment No. 6, above.

8. The Plan should address how any temporary impacts to wetland or 25-foot wetland buffers shall be restored, if applicable. Subsequent Plan submittals shall include specifications for any proposed seed mixes proposed for use within these areas. Sod or common grass seed will not be acceptable to restore temporary impacts to wetlands or 25-foot wetland buffers.

This comment has not been addressed. All impacts on the Preliminary Grading Plan (Sheet 3) appear to be permanent, however a Low Prairie Seed Mix is proposed on the Landscape Plan (Sheet L-1). It is not clear where this particular seed mix is proposed to be installed. Please review and revise the Plan as necessary.

9. The applicant should ensure that any proposed snow storage areas are located such that any runoff will not directly affect any on-site wetlands, or the Walled Lake Branch of the Middle Rouge River (if applicable).

This comment has been satisfactorily addressed. The proposed snow storage areas have been indicated on the Landscape Plan (Sheet 1). It appears as though the runoff from the snow melt will be routed through the proposed detention basin prior to discharge to existing Wetland B on the eastern side of the site.

10. ECT suggests that any proposed stormwater management plan be reviewed by the City of Novi Engineering Department to ensure that they meet the City of Novi design requirements.

This comments still applies.



Keford Collision & Towing (JSP18-0031) Wetland Review of the Preliminary Site Plan (PSP19-0142) October 7, 2019 Page 8 of 12

Wetland Conclusion

The project site appears to contain wetlands/watercourse that are regulated by both the City of Novi and EGLE. Any proposed impacts to on-site wetlands will require a permit from EGLE, a City of Novi Wetland and Watercourse Non-Minor Use Permit, and an Authorization to Encroach the 25-Foot Natural Features Setback for any proposed impacts to the 25-foot wetland buffers.

Recommendation

ECT currently recommends approval of the Preliminary Site Plan for Wetlands. The Applicant shall address the items noted in the *Wetland Comments* Section of this letter prior to receiving Wetland approval of the Final Site Plan.

If you have any questions regarding the contents of this letter, please contact us.

Respectfully submitted,

ENVIRONMENTAL CONSULTING & TECHNOLOGY, INC.

Pete Hill, P.E.

Senior Associate Engineer

cc: Lindsay Bell, City of Novi Planner

Sri Komaragiri, City of Novi Planner

Madeleine Kopko, City of Novi Planning Assistant Rick Meader, City of Novi Landscape Architect

Attachments: Figure 1 – City of Novi Regulated Wetland and Woodland Map

Figure 2 – Wetland Delineation Map

Site Photos



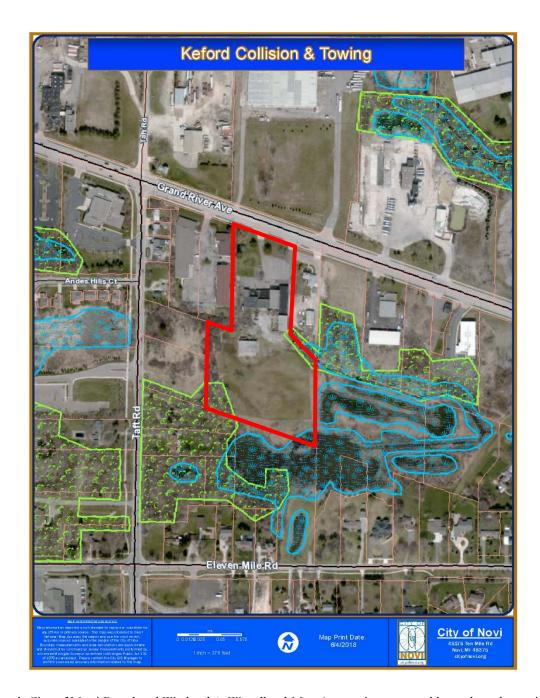


Figure 1. City of Novi Regulated Wetland & Woodland Map (approximate parcel boundary shown in red). Regulated Woodland areas are shown in green and Regulated Wetland areas are shown in blue.



Keford Collision & Towing (JSP18-0031) Wetland Review of the Preliminary Site Plan (PSP19-0142) October 7, 2019 Page 10 of 12




Figure 2. Wetland Delineation Map (provided by King & MacGregor Environmental, Inc., dated July 16, 2018).



Site Photos



Photo 1. Looking south at Wetland B (near flag B-12) along the eastern portion of the site (ECT, July 25, 2018).



Photo 2. Looking southeast at open water area of Wetland B located off-site to the south (ECT, July 25, 2018).



Keford Collision & Towing (JSP18-0031) Wetland Review of the Preliminary Site Plan (PSP19-0142) October 7, 2019 Page 12 of 12




Photo 3. Looking west at scrub-shrub Wetland B located in the southwest portion of the site (ECT, July 25, 2018).



Photo 4. Looking north towards Wetland C located in the western portion of the site (ECT, July 25, 2018).









October 17, 2019

City of Novi Planning Department 45175 W. 10 Mile Rd. Novi, MI 48375- 3024 Façade Review Status Summary: Approved - Full compliance. Section 9 Waiver not required.

Re: FACADE ORDINANCE REVIEW – **Preliminary Site Plan**

Keford Collision & Towing, JSP18-31, PSP18-0107

Façade Region: 1, Zoning District: I-1,

Dear Ms. McBeth;

The following is the Facade Review for the Preliminary Site Plan of the above referenced project. This review is based on the drawings dated 10/17/19, prepared Cityscape Architects of Novi, Michigan. A sample board with renderings and proposed colors was also provided. The percentages of materials proposed for each façade are as shown on the table below. The maximum percentages of materials allowed by Façade Ordinance are shown in the right hand column. Note that the façade materials on the side and rear elevations are not proposed to be changed.

	North (Front)	East	West	South	Ordinance Maximum (Minimum)
Brick (existing 8" x 8" natural fired clay tile)	47%	UN	UN	UN	30% Minimum
Tile (Proposed 8" x 8", blue color)	25%	UN	UN	UN	25%
Flat Metal (Canopy fascia)	3%	UN	UN	UN	50%
Flat Metal (horizontal louver feature, "real red")	25%	UN	UN	UN	50%
UN - Unaltered					

Recommendation – This project is considered a façade alteration as regulated by Section 5.15.6 of the Ordinance. The applicant has revised the color of the proposed louver feature to a more subdued tone (BM-1315). The color is now consistent with Section 5.15.2 of the Façade Ordinance which prohibits intense colors. The existing 8" x 8" tile is a natural fired clay product. This material may be considered brick with respect to the Ordinance, providing that it is not painted. Although the façade materials on the side and rear facades are not proposed to be altered these facades are proposed to be painted to generally match the color of front façade (BM1616). Therefore, it is our recommendation that the design is consistent with the Façade Ordinance and the PRO Agreement. A Section 9 Waiver is not required for this project.

Notes to the Applicant:

- 1. It should be noted that all roof top equipment must be screened from view from all vantage points both on-site and off-site using materials in compliance with the Façade Ordinance.
- 2. Inspections The Façade Ordinance requires inspection(s) for all projects. Materials displayed on the approved sample board (in this case the adjacent existing material) will be compared to materials to be installed. It is the applicant's responsibility to request the inspection of each façade material at the appropriate time. Inspections may be requested using the Novi Building Department's Online Inspection Portal with the following link. Please click on "Click here to Request an Inspection" under "Contractors", then click "Façade".


http://www.cityofnovi.org/Services/CommDev/OnlineInspectionPortal.asp.

If you have any questions regarding this review, please do not hesitate to call.

Sincerely,

DRN & Architects PC

Douglas R. Necci, AIA





CITY COUNCIL

Mayor Bob Gatt

Mayor Pro Tem

Dave Staudt

Andrew Mutch

Laura Marie Casey

Kelly Breen

Ramesh Verma

Doreen Poupard

City Manager Peter E. Auger

Director of Public Safety Chief of PoliceDavid E. Molloy

David E. Molloy

Director of EMS/Fire Operations

Jeffery R. Johnson

Assistant Chief of Police

Erick W. Zinser

Assistant Chief of Police

Scott R. Baetens

September 24, 2019

TO: Barbara McBeth- City Planner Sri Ravali Komaragiri- Plan Review Center Lindsay Bell-Plan Review Center Madeleine Kopko-Planning Assistant

RE: Keford Towing

Project Description:

Build a 23493 S.Q.F.T. structure off of Grand River.

Comments:

- All fire hydrants MUST be installed and operational prior to any combustible material is brought on site. IFC 2015 3312.1
- Water-main sizes and fire hydrant locations MUST be put on the plans for review.
- MUST provide a Knox Lock for the gates X2.
- Existing fire lane Corrected. Fire access lane on the east side of the structure MUST be 20' wide. NOT 18.6'. IFC 2015 503.2.1
- Turning radius doesn't meet city standards, 50' outside and 30' inside turning radius. Locations are northwest corner and southeast corner of the structure.

Recommendation:


APPROVED WITH CONDITIONS

Sincerely,

Kevin S. Pierce-Fire Marshal City of Novi – Fire Dept.

cc: file

Novi Public Safety Administration 45125 Ten Mile Road Novi, Michigan 48375 248.348.7100 248.347.0590 fax





46892 West Road, Suite 109 Novi, Michigan 48377 Phone: (248) 926-3701 Fax: (248) 926-3765 Web: www.alpine-inc.net

October 22, 2019 via email

Sri Ravali Komaragiri City of Novi Community Development Department 45175 West 10 Mile Road Novi, MI 48375

Re: Keford Towing

Response to PSP Review Comments Alpine Engineering Inc. Project #17-504 JSP18-31

Dear Sri

On behalf of our client, Keford Towing, please find the following information for your distribution and review:

- PDF copy of the Preliminary Site Plan (dated 09-12-2019)
- PDF copy of the Demarcation Plan (dated 10-22-2019)

Please find the following responses to the reviews received on October 11, 2019 via email for the above referenced project.

PLANNING REVIEW LETTER (DATED OCTOBER 7, 2019)

 Comment: Please add the PRO conditions and deviations listed in this letter on the site plan sheet for reference. Please refer to additional comments that need to be addressed to comply with the PRO Conditions listed in next section.

Response: The PRO conditions and deviations will be listed on the plans for the Final Site Plan submittal.

2. **Comment:** It appears that there is no proposed use or a prospective tenant for the out building. The applicant should provide an update. A Planning Commission approval is required for any proposed use. The applicant should contact Community Development department once a prospective tenant is determined.

Response: The Applicant will provide this information when it is determined.

- 3. **Comment:** The plan should clearly label the 10 dedicated spaces for car rental, dedicated spaces for staging. **Response:** Additional notation will be provided to provide clarity for the dedicated parking spaces.
- 4. **Comment:** Please provide the photometric information on building facades. In addition to the site photometric plan.

Response: Additional photometric information will be provided on the Final Site Plan.

5. **Comment:** Indicate what lights will be turned on past hours of operation for security reasons. A separate photometric plan is required for security lights only.

Response: Additional photometric information will be provided on the Final Site Plan.

6. **Comment:** It appears that there is no proposed use or a prospective tenant for the out building. The applicant should provide an update.

Response: The Applicant will provide this information when it is determined.

7. **Comment:** It appears that there is name change to the business. It is unclear if the ownership changed as well. The applicant should clarify.

Response: The Applicant will provide this information.

8. Comment: The plans do not show clear demarcation as required. Refer to Traffic review for more details.

Response: A Demarcation Plan has been included with this submittal for review.

PLANNING REVIEW CHART (DATED OCTOBER 7, 2019)

9. Comment: The applicant should contact Community Development department once a prospective tenant is determined.

Response: Understood.

10. Comment: Clearly label rental car parking on the plan. The applicant also referred to moving them inside for repair. Please clearly label dedicated spaces used for staging.

Response: The rental car parking including spaces proposed for staging will be labeled on the Final Site Plan.

11. Comment: Review to the traffic review for more comments.

Response: Refer to the traffic review responses below.

12. Comment: Provide dumpster elevations to verify conformance.

Response: A dumpster elevation will be provided on the Final Site Plan.

13. Comment: Exterior Lighting. Refer to comments provided later in the chart.

Response: Refer to the photometrics review responses below.

14. Comment: Refer to traffic review for more comments.

Response: Refer to the traffic review responses below.

15. Comment: A sign permit is required. For sign permit information contact Ordinance at 248-347-0438.

Response: Understood.

16. Comment: Please provide the photometric information on building facades. In addition the site photometric plan.

Response: Additional photometrics information will be provided on the Final Site Plan.

17. Comment: Hours of operation not provided.

Response: The hours of operation will be provided on the Final Site Plan.

18. Comment: Specification sheets for all proposed lighting are not provided. Please provide as required.

Response: The cut sheets for the proposed lights will be provided on the Final Site Plan.

19. Comment: Please add these notes to photometric sheet P-1.

Response: The notes indicated will be added on the Final Site Plan.

20. Comment: Indicate what lights will be turned on past hours of operation for security reasons. A separate photometric plan is required for security lights only.

Response: Additional information regarding security lighting will be provided on the Final Site Plan.

ENGINEERING REVIEW (DATED OCTOBER 10, 2019)

1. **Comment:** A right-of-way permit will be required from the City of Novi for work in the Grand River Avenue right-of-way.

Response: A City of Novi right-of-way permit will be applied for at the time of the Final Site Plan and a note indicating this is located on the plans. Refer to Note #6 on the "Preliminary Site Plan".

2. **Comment:** A right-of-way permit will also be required from the Road Commission for Oakland County (RCOC) for work in the Grand River Avenue right-of-way.

Response: An Oakland County right-of-way permit will be applied for at the time of the Final Site Plan and a note indicating this is located on the plans. Refer to Note #6 on the "Preliminary Site Plan".

3. Comment: The Non-domestic User Survey form shall be submitted to the City so it can be forwarded to Oakland County.

Response: Per discussion with the Planning Department on September 9th, 2019, the Non-domestic User Survey will be provided with the Final Site Plan submittal.

4. Comment: Show and label the existing 50-foot half right-of-way for Grand River Avenue.

Response: The existing 50-foot half right-of-way line will be shown and labeled on the Final Site Plan.

- Comment: A license agreement will be required for fencing proposed within existing sanitary sewer easement.
 Response: Understood. We have contacted the City Engineering Department to obtain the process for acquiring this agreement.
- 6. **Comment:** The applicant should be aware that additional hydrants may be required per Fire Department review, given the lack of existing hydrants on-site and the distance of the nearest existing hydrant northeast of the site in the Grand River Avenue right-of-way.

Response: Understood.

7. **Comment:** The Storm Water Management Plan for this development shall be designed in accordance with the Storm Water Ordinance and Chapter 5 of the new Engineering Design Manual.

Response: Understood.

8. Comment: The storm water management plan proposes to maintain an existing condition of site drainage going into the Grand River right-of-way. Review and approval by the Road Commission for Oakland County will be required, and a variance from the Design and Construction Standards is required in any case where all drainage is not captured on-site.

Response: Understood, the plans will be submitted to the RCOC. We respectfully request a variance from the Design and Construction Standards for maintaining existing site drainage draining to the Grand River Avenue Right-of-Way.

9. **Comment:** Restricted discharge to an off-site regional detention basin is proposed. Bankfull storage will be provided on-site. Any applicable storm water detention tap fees will be pro-rated for bankfull detention storage provided on the site.

Response: No comment.

10. Comment: Provide a soil boring in the vicinity of the basin to determine soil conditions and to establish the high water elevation of the groundwater table.

Response: A soil boring in the proposed basin area will be submitted at the time of the Final Site Plan submittal.

11. Comment: One foot of freeboard shall be provided above the uppermost storage elevation, rather than the 0.4 foot shown on the plans.

Response: The plans currently show one (1) foot of freeboard. Additional information will be provided on the Final Site Plan to provide clarity.

12. Comment: A 25-foot vegetated buffer shall be provided around the storm water basin where any pavement runoff is directed toward the basin.

Response: A twenty-five (25)-ft vegetated buffer has been provided along the west side of the basin. Refer to the "Preliminary Storm Water Management Plan".

13. **Comment:** The maintenance access route to the basin outlet structure shall be a minimum of 15 feet wide for its entirety, including the proposed rip-rap and curb drop.

Response: This information will be provided on the Final Site Plan.

14. Comment: Provide a 5-foot wide stone bridge/access route allowing direct access to the standpipe from the bank of the basin during high-water conditions (i.e. stone 6-inches above high water elevation).

Response: This information will be provided on the Final Site Plan.

15. Comment: Provide an access easement for maintenance over the storm water detention system and the pretreatment structure. Also, include an access easement to the detention area from the public road right-of-way.

Response: An access easement for storm water detention system maintenance will be provided at the time of the Final Site Plan submittal.

16. Comment: Provide manufacturer's details and sizing calculations for the pretreatment structure within the plans. Provide drainage area and runoff coefficient calculations specific to the area tributary to the treatment structure. The treated flow rate should be based on the 1-year storm event intensity (~1.6 in/hr). Higher flows shall be bypassed.

Response: Currently, the design is utilizing a wet detention basin to accommodate water quality treatment. Additional information regarding the basin will be provided on the Final Site Plan.

17. **Comment:** Provide release rate calculations for the two design storm events addressed on this site (first flush and bankfull).

Response: Additional calculations will be provided on the Final Site Plan.

18. Comment: Due to maintenance concerns, each restricting orifice in the control structure shall be a minimum of 1 square-inch in size, even though this may result in a flow rate above that calculated.

Response: Additional detail for the outlet control structures will be provided on the Final Site Plan.

- **19. Comment:** In consideration of the City's waiver of the ordinance requirements that the rear storage are be paved. Developer shall:
 - a. **Comment:** Keep the access aisle as shown on the PRO plan free from parked vehicles or other obstructions so that there is fire truck access at all times (with the details of the Developer's plan to

designate or demarcate the access aisle shown on the final approved site plan);

Response: A Demarcation Plan has been provided for the PC meeting as requested by the Planning Department.

b. **Comment:** Undertake regular maintenance of the gravel storage areas so as to prevent the migration of the gravel storage area to other areas of the waterbodies. To ensure compliance with these requirements, the City shall have a reasonable right to enter onto the Land or Development for purposes of inspection; provided, however, the City shall give 48 hours' notice of any expected inspection. If the City determines that corrective action is required to be taken, it shall issue a notice of corrective action, which shall include a time period for correction. Failure to comply shall be treated as a breach of this Agreement.

Response: Understood.

- 20. Comment: Design and Construction waivers of Section 11-239 of the City's Zoning Ordinance were authorized:
 - a. Comment: To allow gravel parking for storage yard in the rear

Response: No comment.

b. **Comment:** For lack of curb and gutter within the rear yard storage area

Response: No comment.

c. Comment: For lack of parking lot striping.

Response: No comment.

21. Comment: Two of the proposed barrier free ramps appear to exceed the absolute maximum longitudinal slope of 8.33%. These ramps are (1) the longest ramp at the northwest corner of the main existing building, and (2) the short ramp at the northwest corner of the paved parking lot.

Response: Additional detail will be provided on the Final Site Plan.

22. Comment: Verify and label the slopes along the ingress/egress routing to the building from the barrier-free stalls. All barrier-free stalls shall comply with Michigan Barrier-Free regulations.

Response: Additional detail will be provided on the Final Site Plan.

23. Comment: Detectable warning plates are required at all barrier free ramps, hazardous vehicular crossings and other areas where the sidewalk is flush with the adjacent drive or parking pavement. The barrier-free ramps shall comply with current MDOT specifications for ADA Sidewalk Ramps. Provide the latest version of the MDOT standard detail for detectable surfaces.

Response: Additional detail will be provided on the Final Site Plan.

24. **Comment:** Label specific ramp locations on the plans where the detectable warning surface is to be installed. **Response:** Additional detail will be provided on the Final Site Plan.

25. Comment: Specify the product proposed and provide a detail for the detectable warning surfaces for barrier free ramps. The product shall be the concrete warning surface for barrier free ramps. The product shall be the concrete embedded detectable warning plates, or equal, and shall be approved by the Engineering Division. Stamped concrete will not be acceptable.

Response: Additional detail will be provided on the Final Site Plan.

26. Comment: Provide proposed contours for areas surrounding the rear yard gravel lot.

Response: Additional detail will be provided on the Final Site Plan.

27. Comment: Clarify all proposed contours by labeling contour elevations.

Response: Additional detail will be provided on the Final Site Plan.

28. Comment: Add pavement and curb grades to proposed parking along existing south building.

Response: Additional detail will be provided on the Final Site Plan.

29. Comment: Curbing and walks adjacent to the end of 17-foot stalls shall be reduced to 4-inches high (rather than the standard 6-inch heights to be provided adjacent to 19-foot stalls). Some top-of-curb grades adjacent to 17-foot stalls continue to be 6 inches above top-of-pavement.

Response: Grading corrections will be provided on the Final Site Plan.

30. Comment: Provide a plan view and cross-sections of the retaining walls. Sheet with these details shall be signed and sealed by the design engineer responsible for the proposed retaining wall design and all associated calculations.

Response: Additional detail will be provided on the Final Site Plan.

31. Comment: An SESC permit is required. A full review has not been completed at this time. The review checklist

detailing all SESC requirements is attached to this letter. Please submit an SESC permit application under separate cover.

Response: A SESC permit will be applied for at the time of the Final Site Plan.

32. Comment: Any required off-site easements must be executed prior to final approval of the plans. Drafts shall be submitted the time of the Final Site Plan submittal.

Response: Understood.

33. Comment: A letter from either the applicant or the applicant's engineer must be submitted with the Final Site Plan highlighting the changes made to the plans addressing each of the comments listed above and indicating the revised sheets involved. Additionally, a statement must be provided stating that all changes to the plan have been discussed in the applicant's response letter.

Response: Understood.

34. Comment: An itemized construction cost estimate must be submitted to the Community Development Department for the determination of plan review and construction inspection fees. This estimate should only include the civil site work and not any costs associated with construction of the building or any demolition work. The estimate must be itemized for each utility (water, sanitary, storm sewer), on-site paving (square yardage), right-of-way paving (including proposed right-of-way), grading, and the storm water basin (basin construction, control structure, pre-treatment structure and restoration).

Response: Understood.

35. Comment: A draft copy of the Storm Drainage Facility Maintenance Easement Agreement (SDRMEA), as outline in the Storm Water Management Ordinance, must be submitted to the Community Development Department. Once the agreement is approved by the City's Legal Counsel, this agreement will then be sent to City Council for approval/acceptance. The SDFMEA will then be recorded at the office of the Oakland County Register of Deeds.

Response: Understood.

36. Comment: A draft copy of the access easement to sanitary sewer monitoring manholes must be submitted to the Community Development Department. This document is available on our website.

Response: Understood.

37. Comment: A pre-construction meeting shall be required prior to any site work being started. Please contact Sarah Marchioni in the Community Development Department to setup a meeting (248-347-0430)

Response: Understood.

38. Comment: A City of Novi Grading Permit will be required prior to any grading on the site. This permit will be issued at the pre-construction meeting (no application required). No fee is required for this permit.

Response: Understood.

39. Comment: Material certifications must be submitted to Spalding DeDecker for review prior to the construction of any onsite utilities. Contact Ted Meadows at 248-844-5400 for more information.

Response: Understood.

40. Comment: Construction inspection fees must be paid to the Community Development Department.

Response: Understood.

41. Comment: Legal escrow fees must be deposited with the Community Development Department. All unused escrow will be returned to the payee at the end of the project. This amount includes engineering legal fees only. There may be additional legal fees for planning legal documents.

Response: Understood.

42. Comment: A storm water performance guarantee (equal to 120% of the cost required to complete the storm water management facilities) as specified in the Storm Water Management Ordinance must be posted at the Community Development Department.

Response: Understood.

43. Comment: Water and Sanitary Sewer Fees must be paid prior to the pre-construction meeting. Contact the Water & Sewer Division at 248-347-0498 to determine the amount of these fees.

Response: Understood.

44. Comment: A street sign financial guarantee (\$400 per traffic control sign proposed) must be posted at the Community Development Department. Signs must be installed in accordance with MMUTCD standards.

Response: Understood.

45. As described previously, a Soil Erosion Control Permit must be obtained from the City of Novi.

Response: Understood.

46. Comment: A permit for all proposed work activities within the road right-of-way of Grand River Avenue must be obtained from the City of Novi.

Response: Understood.

47. Comment: A permit for work within the road right-of-way of Grand River Avenue must be obtained form the Road Commission for Oakland County (RCOC).

Response: Understood.

48. Comment: An NPDES permit must be obtained from the MDEQ since the site is over 5 acres in size. The MDEQ may require an approved SESC plan to be submitted with the Notice of Coverage.

Response: Understood.

49. Comment: An inspection permit for the sanitary sewer taps must be obtained form the Oakland County Water Resource Commissioner (OCWRC).

Response: Understood.

50. Comment: The amount of the incomplete site work performance guarantee for any outstanding site improvement items, is calculated at 1.2 times the amount required to complete the site improvements.

Response: Understood.

51. Comment: All easement and agreements referenced above must be executed, notarized and approved by the City Attorney and Engineering Division.

Response: Understood.

52. Comment: The City's consultant Engineer Spaulding DeDecker will prepare the record drawings for this development. The record drawings will be prepared in accordance with Article XII, Design and Construction Standards, Chapter 11 of the Novi Code of Ordinances.

Response: Understood.

53. Comment: Submit an up-to-date Title Policy (dated within 90 days of City Council consideration of acceptance) for the purpose of verifying that the parties signing the Easement documents have the legal authority to do so. Please be sure that all parties of interest shown on the title policy (including mortgage holders) Either sign the easement documents themselves or provide a Subordination Agreement. Please be aware the at the title policy may indicate that additional documentation is necessary to complete the acceptance process.

Response: Understood.

ECT – WETLANDS & WOODLAND REVIEW (DATED OCTOBER 9, 2019)

Wetland Review Comments

1. Comment: The wetland and wetland buffer boundaries indicated on the Plan appear to be approximate. Subsequent site plan submittals shall include the actual, surveyed wetland boundary information that appears to be included on the Wetland Delineation map provided by KME (figure 2). The wetland flag numbers shall also be provided on the plans. This comment has been satisfactorily addressed. This information has been included on the Topographic Survey (Sheet 2)

Response: No comment.

2. **Comment:** It is unclear if the proposed site work will impact Wetland C, however it does not appear likely. The boundaries of Wetland C are not currently shown on sheet 1. This information should be provided/clarified on subsequent site plan submittals. **This comment has been satisfactorily addressed. This information has been included on the Preliminary Grading Plan (Sheet 3).**

Response: No comment.

3. Comment: The applicant shall indicate, quantity and label all existing areas of wetland and 25-foot wetland buffers (square feet or acres) on the Plan. This comment has been satisfactorily addressed. This information has been included on the Preliminary Grading Plan. (Sheet 3).

Response: No comment.

4. **Comment:** The applicant shall indicate, quantify and label all proposed impacts to the wetlands (square feet or acres) including proposed volume of cut/fill (cubic feet or cubic yards). **This comment has been satisfactorily addressed. This information has been included on the Preliminary Grading Plan (sheet 3).**

Response: No comment.

5. Comment: The applicant shall indicate, quantify and label all proposed impacts to the 25-foot wetland setbacks (square feet or acres). This comment has been satisfactorily addressed. This information has been included on the Preliminary Grading Plan (Sheet 3).

Response: No comment.

6. Comment: It appears as though a MDEQ Wetland Permit and a City of Novi Non-Minor Wetland Use Permit would be required for any proposed impacts to on-site wetlands, if applicable. A City of Novi Authorization to encroach the 25-foot Natural Features Setback would be required for any proposed impacts to on-site 25-foot wetland or watercourse buffers. This comment has been partially addressed. In a Pre-Application Meeting Response to Review letter dated September 12, 2019, the applicant's engineer notes that the wetland permitting is currently in process with EGLE. The Applicant should provide a copy of the EGLE Wetland Use Permit application to the City (and our office) for review and a copy of the approved permit upon issuance. A City of Novi Wetland Permit cannot be issued prior to receiving this information.

Response: Wetland permitting is currently in process. The application will be forwarded once ready.

7. **Comment:** It should be noted that it is the Applicant's responsibility to confirm the need for a Permit from the MDEQ for any proposed wetland impact. Final determination as to the regulatory status of each of the on-site wetlands shall be made by MDEQ. The Applicant should provide a copy of the MDEQ Wetland Use Permit application to the City (and our office) for review and a copy of the approved permit upon issuance. A City of Novi Wetland Permit cannot be issued prior to receiving this information. **This comment has been partially addressed. See Comment No. 6, above.**

Response: This information is currently being investigated and will be submitted under separate cover.

8. Comment: The Plan should address how any temporary impacts to wetland or 25-foot wetland buffers shall be restored, if applicable. Subsequent Plan submittals shall include specifications for any proposed seed mixes proposed for use within these areas. Sod or common grass seed will be acceptable to restore temporary impacts to wetlands or 25-foot wetland buffers. This comment has not been addressed. All impacts on the Preliminary Grading Plan (Sheet 3) appear to be permanent, however Low Prairie Seed Mix is proposed on the Landscape Plan (Sheet L-1). It is not clear where this particular seed mix is proposed to be installed. Please review and revise the Plan as necessary.

Response: Additional information will be provided on the Final Site Plan.

9. Comment: The applicant should ensure that any proposed snow storage areas are located such that any runoff will not directly affect any on-site wetlands or the Walled Lake Branch of the Middle Rouge River (if applicable) Response: Additional information has been provided. Refer to the "Landscape Plan". This comment has been satisfactorily addressed. The proposed snow storage areas have been indicated on the Landscape Plan (Sheet 1). It appears as though the runoff from the snow melt will be routed through the proposed detention basin prior to discharge to existing Wetland B on the eastern side of the site.

Response: No comment.

10. Comment: ECT suggests that any proposed stormwater management plan be reviewed by the City of Novi Engineering Department to ensure that they meet the City of Novi design requirements. This comment still applies.

Response: No comment.

Woodland Review Comments

1. **Comment:** ECT currently recommends approval of the PRO Concept Plan for Woodlands. No further woodland review of the proposed project is necessary.

A review letter for the woodlands was not provided within the October 11th, 2019 review package.

Response: No comment.

AECOM - TRAFFIC REVIEW (DATED OCTOBER 9, 2019)

Internal Site Operations

- 1. General Traffic Flow
 - a. Comment: The applicant has generally indicated 24 foot aisles throughout the site.

Response: Additional dimensions will be included on the Final Site Plan.

b. Comment: The applicant is proposing an 18 foot wide, one-way emergency access drive along the east side of the building. The applicant should provide further detail regarding the gate and signing

requirements, and should work with the Fire Marshal regarding the need for gates at either end of the drive.

Response: Additional information will be provided on the Final Site Plan.

c. Comment: The applicant should indicate the manner in which the drive aisles in the unstriped rear gravel lot will be maintained for clear fire access.

Response: A Demarcation Plan has been prepared to address this item. Refer to the "Demarcation Plan".

d. Comment: The applicant was granted a deviation to install painted end islands in lieu of raised end islands.

Response: No comment.

- e. Comment: The applicant has included dimensions for the widths of the proposed painted end islands throughout the site that are generally in compliance with City requirements as stated in Section 5.3.12 of the Zoning Ordinance.
 - **Comment:** Note that all end islands shall be constructed three (3) feet shorter than the adjacent parking space.
 - Response: Additional dimensions will be added to provide clarity on the Final Site Plan.
 - **ii. Comment:** The radii of the painted end islands are generally in compliance with City standards, with the exception of the following.
 - Comment: The applicant should provide justification for the irregular raised end island near the building canopy on the south side of the site or update to meet City standards. Response: Additional information to provide clarity will be provided on the Final Site Plan.
 - 2. Comment: Additionally, there is a painted end island proposed near the south side of the auxiliary building within the gated area that has an outside radius of 10 feet. This should be updated to a minimum of 15 feet.

Response: Additional information to provide clarity will be provided on the Final Site Plan.

f. Comment: The applicant has proposed a trash receptacle in the rear yard. The trash receptacle is located in a position that, while during pick-up periods, may diminish the ability for vehicles to exist the nearest parking space; however, it is not expected to diminish accessibility beyond acceptable levels.

Response: No comment.

- g. **Comment:** The applicant has indicated a loading ramp location and a 10' by 25' loading zone on the site plan.
 - i. Comment: The applicant provided truck travel patterns throughout the site and confirmed accessibility to/from the loading zone.

Response: No comment.

h. Comment: There are proposing parking bays that have more than 15 consecutive parking spaces. The applicant has been granted a deviation for the lack of landscape islands every 15 spaces in accordance with the City's Zoning Ordinance, section 5.5.3.C.ii.i.

Response: No comment.

2. Parking Facilities

a. Comment: Refer to the Planning Letter for information about parking requirements and calculations.

Response: No comment.

b. **Comment:** The applicant has indicated 17 foot long parking spaces abutting four inch curbs, and 19 foot long parking spaces in all other areas.

Response: No comment.

- **c. Comment:** The applicant has provided the width of the barrier free parking spaces and aisles, which are in compliance with City standards.
 - **Comment:** One of the barrier-free parking spaces in proposed to be behind the gated portion of the parking lot. The applicant could consider moving this space to be within the main parking lot area.

Response: No comment.

- d. Comment: The applicant has proposed a barrier-free parking space along the western side of the property and should strongly consider relocating this parking space to be closer to the building entrance which it is serving. The applicant indicated that the grading of the site limits the ability to move this space.
 - i. Comment: The applicant should provide a ramp to the sidewalk next to this accessible parking space.

Response: Additional grading detail will be provided on the Final Site Plan.

- e. Comment: The applicant should review the curb heights throughout the site to generally provide 6" curbs for all landscape areas, except when placed directly in front of a 17' parking space where the curb should be 4".
 - i. Comment: The grading plan and details are generally in compliance with this; however, there are locations throughout the site where further clarification is needed, such as along the existing building to the south.

Response: Grading will be reviewed and corrected where necessary for the Final Site Plan.

- 3. Sidewalk Requirements
 - a. Comment: The applicant should dimension the width of all proposed sidewalks.
 - i. Comment: Sidewalk throughout the site are required to be a minimum of 5' wide.

Response: Additional dimensions will be included on the Final Site Plan.

ii. Comment: Note that when a 17' parking space abuts a sidewalk, the sidewalk shall be 4" in height and a minimum of 7' wide to accommodate a 2' vehicle overhang and provide 5' of unobstructed travel way for non-motorized users.

Response: Grading will be reviewed and corrected where necessary for the Final Site Plan.

b. **Comment:** The applicant should label sidewalk ramps on the plans and include the latest Michigan Department of Transportation (MDOT) detail.

Response: MDOT details for ADA barrier free ramps will be included on the Final Site Plan.

c. Comment: The applicant should provide a sidewalk ramp at the north bay of parking that connects the sidewalk from Grand River Avenue to the site.

Response: Grading will be reviewed and corrected where necessary for the Final Site Plan.

Signing and Striping

1. **Comment:** All on-site signing and pavement markings shall be in compliance with the Michigan Manual on Uniform Traffic Control Devices (MMUTCD). The following is a discussion of the proposed signing and striping.

Response: No comment.

2. **Comment:** The applicant has included a sign quantity table

Response: No comment.

- 3. Comment: The applicant should provide notes and details related to proposed signing.
 - a. Comment: Traffic control signs shall use the FHWA Standard Alphabet series

Response: Additional information will be provided on the Final Site Plan.

- 4. Comment: The applicant should provide notes and details related to proposed pavement markings.
 - a. **Comment:** Detail the pavement markings for the end islands and other hatched areas, including color, striping width, etc.

Response: Additional information will be provided on the Final Site Plan.

- b. Comment: Detail the pavement markings for crosswalks, including color and striping width.
 - *i.* **Comment:** The applicant should consider adding crosswalk markings at the northeast sidewalk ramp to the sidewalk that leads to Grand River Avenue.

Response: The Applicant will consider additional crosswalk markings.

c. Comment: A detail has been provided for the international symbol for accessibility.

Response: No comment.

CITY OF NOVI FIRE DEPARTMENT REVIEW (DATED SEPTEMBER 24, 2019)

1. **Comment:** All fire hydrants must be installed and operational prior to any combustible material is brought on site.

Response: A note indicating this will be provided on the Final Site Plan.

2. Comment: Water main sizes and fire hydrant locations must be put on the plans for review.

Response: No comment.

3. Comment: Must provide a knox lock for the gates

Response: A note indicating this will be provided on the Final Site Plan.

4. **Comment:** Existing fire lane Corrected. Fire access lane on the east side of the structure must be 20' wide. Not 18.6'

Response: East access lane is an existing condition.

5. Comment: Turning radius doesn't meet city standards, 50' outside and 30' inside turning radius. Locations are northwest corner and southeast corner of the structure.

Response: Additional information will be provided on the Final Site Plan.

DRN & ASSOCIATES, ARCHITECT, PC REVIEW (DATED AUGUST 7, 2019)

Refer to the response to review letter prepared by Cityscape and dated October 16, 2019.

LANDSCAPE REVIEW LETTER (DATED SEPTEMBER 30, 2019)

Refer to the response to review letter prepared by Allen Design and dated October 21, 2019.

If you have any questions/comments, please feel free to contact me at (248) 926-3701 or shiloh@alpine-inc.net.

Thank you.

Sincerely,

Alpine Engineering, Inc.

Shiloh Dahlin

Senior Project Engineer



October 21, 2019

Mr. Rick Meader, Landscape Architect **City of Novi Community Development** 45175 West 10 Mile Novi, MI 48375

RE: Keford Collison and Towing

Dear Mr. Meader:

Below are our responses to your review of plans dated September 12, 2019.

Landscape Comments:

- The landscape waivers, including the meeting date, will be shown on Sheet L-1.
- An additional evergreen tree species will be used.
- An irrigation plan will be submitted with Stamping Sets.

If you have any questions or comments regarding this response, please contact me at your convenience.

Sincerely

James C. Allen Allen Design L.L.C.

1



October 16, 2019

Mr. Sri Ravali Komaragiri City of Novi Planning Department 45175 West Ten Mile Road Novi, MI 48375

RE: Façade Ordinance Review – Preliminary Site Plan

Keford Collision & Towing, JSP18-31, PSP18-0107

Façade Region1, Zoning District I-1

Dear Sri,

On behalf of our client, Keford Towing, please find the following architectural updated elements in response to Doug Necci's Façade Review letter dated August 7, 2018.

- PDF files of revised architectural documents dated 10/17/19, including Shts #T-001, A-110, A-111, A-211, and one colored rendering.
- Color elevation rendering on Sht T-001 has been revised.
- Sht A-110 and A-111 revision date has been added to title block.
- Sht A-211 color PT-3 has been added to material schedule and color PT-1 has been revised to a more subdued tone of red.
- Note has been added in reference to the fact that no rooftop mechanical units exist on the roof; therefore, we are not planning to add any new rooftop units (RTU) as part of this proposed design.

Please let us know if you have any questions or require any further information from our firm

Regards

Tony Dellicolli, RA, AIA

Principal

Derrick J. Mroz (RA, LEED AP

Principal

Cc: Tom Herrington, Keford Towing

Shiloh Dahlin, Alpine Engineering

David Landry, Landry, Mazzeo & Dembinski, PC

Enclosure

INDEX OF DRAWINGS ISSUED O ISSUED FOR REFERENCE ONLY T-001 TITLE SHEET ARCHITECTURAL DRAWINGS A-011 DEMOLITION PLAN A-021 DEMOLITION PLAN A-021 DEMOLITION ELEVATIONS A-110 OVERALL FLOOR PLAN A-121 REFLECTED COLUNG PLAN A-121 REFLECTED COLUNG PLAN A-131 FLOOR FINISH PLAN A-151 FF&E PLAN A-211 EXTERIOR ELEVATIONS A-311 BUDDLY SECTIONS 0 0 0 0 A-311 BUILDING SECTIONS STRUCTURAL DRAWINGS S-301 ROOF FRAMING AND FOUNDATION PLAN MECHANICAL DRAWINGS M-000 LEGEND, SYMBOLS, & ABBREVIATIONS M-00U LECEND, SYMPOLS, & ABBENDATION M-011 MECHANICAL DEMOLITION FLOOR PLAN M-111 MECHANICAL NEW WORK FLOOR PLAN M-200 DETAILS AND DIAGRAMS M-300 TEMPERATURE CONTROLS M-400 TEMPERATURE CONTROLS PLUMBING DRAWINGS P-000 LEGEND, SYMBOLS, & ABBREVIATIONS P-001 PLUMBING DEMOLITION FLOOR PLAN P-011 PLUMBING UNDERGROUND PLAN P-111 PLUMBING NEW WORK FLOOR PLAN ELECTRICAL DRAWINGS E-000 ELECTRICAL LEGEND AND SYMBOLS E-001 ELECTRICAL DEMOUTION POWER PLAN E-002 ELECTRICAL DEMOUTION HOWER PLAN E-101 ELECTRICAL POWER FLOOR PLAN E-201 ELECTRICAL POWER FLOOR PLAN E-300 ELECTRICAL LIGHTING FLOOR PLAN E-300 ELECTRICAL LIGHTING FLOOR PLAN

Architect

Civil Engineer

ALPINE ENGINEERING, Inc. 46892 WEST ROAD, SUITE 109 NOV, MI 48377 CONTACT: Tom Gizoni PHONE: 248-926-3701

Structural Engineer

STONEY CREEK STRUCTURAL ENGINEERING, PLLC 2979 WOODBURY COMMERCE TIMP, M 48390 CONTACT: BENJAMAN PENHALE PHONE: 248-421-4673

Mechanical Engineer SELLINGER ASSOCIATES 19821 FARMINGTON RD, LIVONIA, MI 48152 CONTACT: NAJJM POPOVSKI PHONE: 248-482-0045 FAX: 248-482-0052

Electrical Engineer ETS ENGINEERING, INC. 418-1/2 S. WASHINGTON BLVD. ROYAL OAK, MI 48067 CONTACT: SCOTT LEO PHONE: 248-744-0360



LOCATION MAP





CARSTAR

(Keford Collision)

Renovation

CODE DATA APPLICABLE CODES: BUILDING

2015 Michigan Building Code & 2015 Michigan Rehabilitation Code For Existing Buildings

Chapter 11 of the Michigan Building Code ICC/ANSI A117.1 -2009 Standard as referenced in Chapter 11

2015 Michigan Plumbing Code

ELECTRICAL 2014 National Electrical Code (2014 NEC) with Michigan Amendments

ASHRAE 90.1 2013 Part10A Michigan Uniform Energy

PROJECT DESCRIPTION:

USE AND OCCUPANCY - NO CHANGE

MIXED USE / NON-SEPARATED BUILDING (NO SEPARATION REQUIRED)

1. STORAGE USE GROUP (S-1, MODERATE HAZARD STORAGE):
MOTOR VEHICLE REPAIR GARAGE

BUSINESS USE GROUP (B, BUSINESS TRANSACTIONS) : OFFICES

GENERAL BUILDING HEIGHT AND AREA (NO CHANGE) TOTAL RUILDING AREA: 22 877 SF (NO CHANGE)

ALLOWARIE AREA

use group	ALLOWABLE AREA PER TABLE 503 - TYPE IIB CONSTR.	STREET FRONTAGE INCREASE: 40% OF ALLOW PER 508.3.3	TOTAL ALLOWABLE
USE "B"	19,000 SF	7,600 SF	26,600 SF
USE "S-1"	17,500 SF	7,000 SF	24,500 SF

CONSTRUCTION TYPE (NO CHANGE)

CHAPTER 9: FIRE PROTECTION SYSTEMS

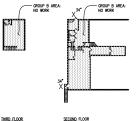
AUTOMATIC SPRINKLER SYSTEM NOT REQUIRED OR PROVIDED

PLUMBING CALCULATION (BUSINESS / CUSTOMER AREAS):

FIXTURE REQUIRED PROVIDED WC @ 1/25 FOR FIRST 50, THEN 1/50 1 PER SEX 1 PER SEX LAV. 9 1/40 FOR FIRST 80, THEN 1/80 1 PER SEX 2 PER SEX DRINKING FOUNTAIN @ 1/100

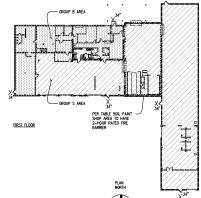
PLUMBING CALCULATION (SERVICE & PARTS DEPARTMENT):

FIXTURE	REQUIRED	PROMDED
WC @ 1/100	1 PER SEX	3 TOLETS, 3 URINALS
LAV. 9 1/100	1 PER SEX	2 TOTAL
DRINKING FOUNTAIN @ 1/1,000	1 TOTAL	2 TOTAL (@ CUST. LOUNGE)





CODE PLAN



CITYSCFIPE

40850 Grand River Ave Suite 200 Novi . MI . 48375 248 471 7877 ph 248 471 7868 fax

client



nofice

THIS ARCHITECTURAL DRAWING IS GIVEN IN STRICT CONFIDENCE. IN OUSE IN WHOLE OR PART, MAY BE MADE WITHOUT PRICE WITHEN CONSIST OF CITYSCAPE ARCHITECTS ALL RIGHTS ARE HERBBY RESERVED.

Carstar (Keford) Collision

45241 GRAND RIVER AVE NOVI, MI 48375

TITLE SHEET

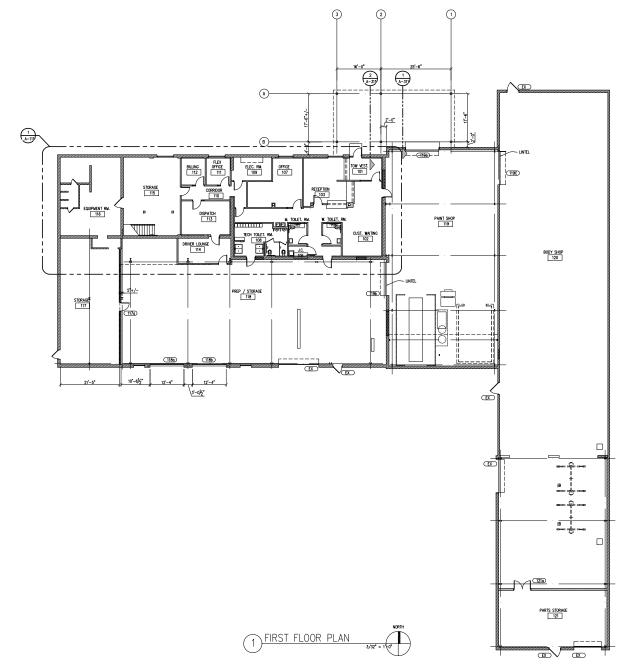


17062

drawn

approved. DESIGN DEVELOPMENT 03-08-2019 OWNER UPDATES 07-17-2019 PREUM. SITE PLAN 09-13-2019 REV. SPA SUB. 10-17-2019

T-001



40850 Grand River Ave Suite 200 Novi . Ml . 48375 248 471 7877 ph 248 471 7868 fax

client



nofice

IN O ! I C &
THIS ARCHITECTURAL DRAWING IS GIVEN INSTRICT
CONFIDENCE. NO USE, IN WHOLE OR PART, MAY BE
MADE WITHOUT PRIDE WITHEN CONSIST OF CITYSCAPE
ACCHRISTS
ALL RICHITS ARE HERBEY RESERVED.

CITYSCAPE ARCHITECTS COPYNIGHT YEAR 2019

project títle Carstar (Keford) Collision

> 45241 GRAND RIVER AVE NOVI, MI 48375

OVERALL FLOOR PLANS

DO NOT SCALE DRAWINGS USE RIGURED DIMENSIONS ON



project number 17062

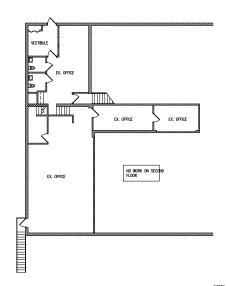
drawn approved.

ssued date DESIGN DEVELOPMENT 03-08-2019 OWNER UPDATES 06-10-2019 07-17-2019 PREUM. SITE PLAN 09-13-2019 REV. SPA SUB. 10-17-2019

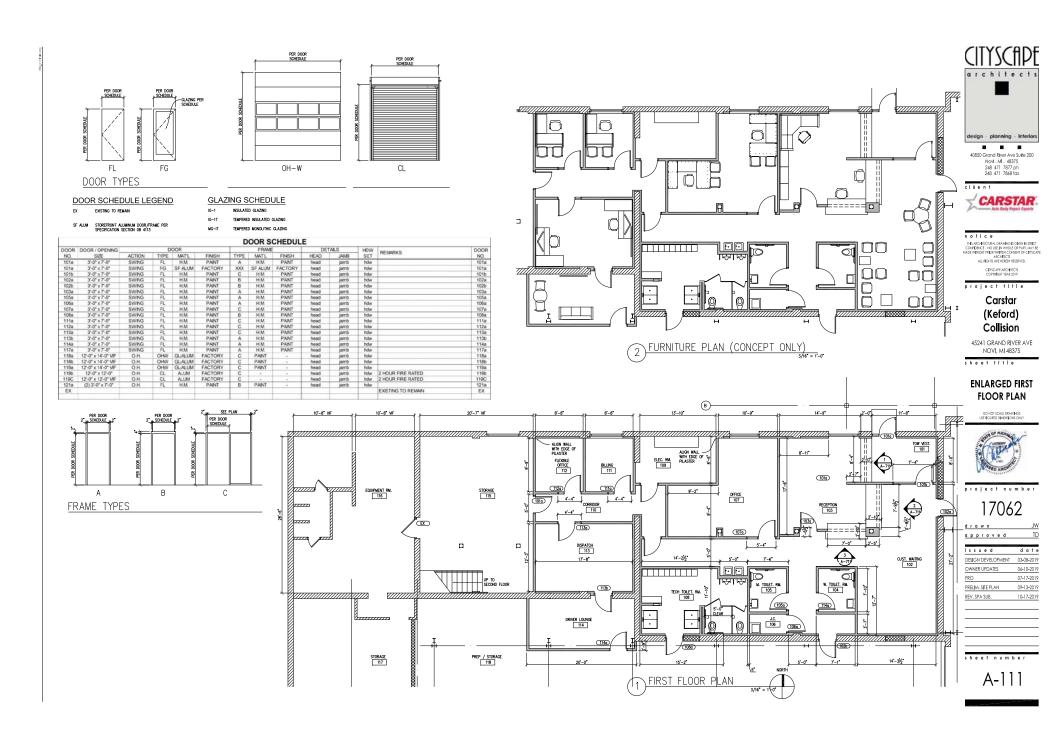
A-110

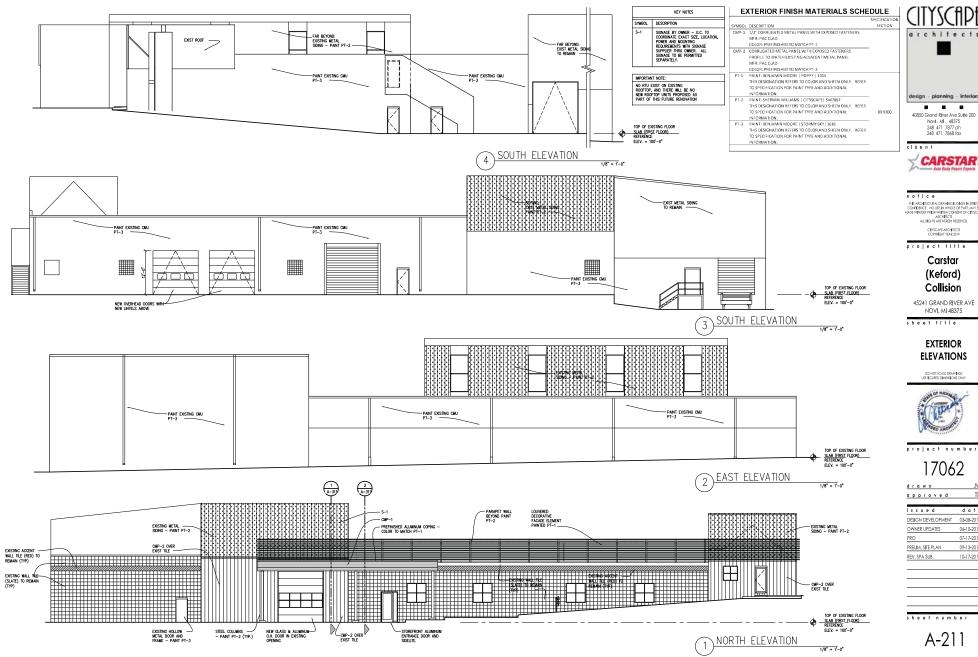
ATTIC NO WORK

(3) ATTIC FLOOR PLAN - NO WORK



2 SECOND FLOOR PLAN - NO WORK





design - planning - interiors

40850 Grand River Ave Suite 200 Novi . Ml . 48375 248 471 7877 ph 248 471 7868 fax

CARSTAR

THIS ARCHITECTURAL DRAWING IS GIVEN INSTITCT CONFIDENCE. NO USE IN WHOLE OR PART, MAY BE MADE WITHOUT PRIDE WITHEN CONSIST OF CITISCAPE ARCHITECTS.

ALL RIGHTS ARE HERBEY BESERVED.

Carstar (Keford)

45241 GRAND RIVER AVE NOVI, MI 48375

EXTERIOR **ELEVATIONS**

DO NOT SCALE DRAWINGS USE RIGURED DIMENSIONS ON



ssued	date
DESIGN DEVELOPMENT	03-08-2019
OWNER UPDATES	06-10-2019
PRO	07-17-2019
PREUM. SITE PLAN	09-13-2019
REV. SPA SUB.	10-17-2019

A-211







PLANNING COMMISSION MINUTES

CITY OF NOVI Regular Meeting

October 30, 2019 7:00 PM

Council Chambers | Novi Civic Center 45175 W. Ten Mile (248) 347-0475

CALL TO ORDER

The meeting was called to order at 7:00 PM.

ROLL CALL

Present: Member Avdoulos, Member Ferrell, Member Gronachan, Member Lynch,

Member Maday, Chair Pehrson

Absent: Member Anthony

Also Present: Barbara McBeth, City Planner; Lindsay Bell, Planner, Sri Komaragiri, Planner;

Thomas Schultz, City Attorney; Madeleine Kopko, Planning Assistant

PLEDGE OF ALLEGIANCE

Member Ferrell led the meeting attendees in the recitation of the Pledge of Allegiance.

APPROVAL OF AGENDA

Moved by Member Gronachan and seconded by Member Ferrell.

VOICE VOTE TO APPROVE THE OCTOBER 30, 2019 PLANNING COMMISSION AGENDA MADE BY MEMBER GRONACHAN AND SECONDED BY MEMBER FERRELL.

Motion to approve the October 30, 2019 Planning Commission Agenda. *Motion carried* 6-0.

AUDIENCE PARTICIPATION

Nobody in the audience wished to speak.

CORRESPONDENCE

Member Lynch said yes. There is one letter from John Kuenzel, 23819 Heartwood. Everyone on the Commission has copies available to read.

COMMITTEE REPORTS

There were no Committee Reports.

CITY PLANNER REPORT

Planner McBeth said the first item on the agenda is Keford Collision and Towing. Staff is asking that this matter be postponed until the next meeting, which is November 13, in order for the City to notify the property owners surrounding the development. There is a motion in your packet that follows that recommendation. The second matter is the Golling Maserati and Alfa Romeo Zoning Request that we anticipated would be back in front of the Planning Commission for this meeting. We learned from the applicant last Friday that they wished that the matter be removed from the agenda and we expect that the rezoning signs are going to come down on the property. The applicant may or may not come back at a later point. If they do, we will have another Public Hearing.

CONSENT AGENDA - REMOVALS AND APPROVALS

1. SLI MEDICAL

Approval at the request SLI Medical for Planning Commission's approval of minor changes to the revised site plan and the landscape plan to accommodate truck maneuvering. The applicant previously received Planning Commission approval for site plan and storm water management plan.

Motion made by Member Lynch and seconded by Member Gronachan.

ROLL CALL VOTE TO APPROVE THE REVISED PRELIMINARY SITE PLAN AND LANDSCAPE PLAN MOTION MADE BY MEMBER LYNCH AND SECONDED BY MEMBER GRONACHAN.

In the matter of request of SLI Medical for JSP18-74 SLI Medical Office Building, motion to approve the Revised Preliminary Site Plan based on and subject to the findings of compliance with the Ordinance standards in the staff and consultant review letters and the remaining items listed in those letters being addressed on the electronic stamping set submittal. Motion carried 6-0.

PUBLIC HEARINGS

1. KEFORD COLLISION AND TOWING JSP 18-31

Public hearing at the request of Keford Collision & Towing for Planning Commission's approval of the Preliminary site plan, Wetland permit, and Storm water management plan. The subject property is currently zoned I-2 (general industrial) with an associated planned rezoning overlay (PRO) agreement. The subject property is approximately 7.61 acres and is located on the south side of Grand River Avenue between Taft Road and Novi Road (Section 15). The applicant proposes to use the existing larger building for an auto body collision repair shop and related offices, along with an accessory use of car rental services. No particular subtenants for the second existing building have been identified yet. The plan proposes an enclosed yard of up to 160 spaces in the rear yard for storage of towed vehicles.

Motion made by Member Lynch and seconded by Member Gronachan.

ROLL CALL VOTE TO POSTPONE THE PUBLIC HEARING FOR THE PRELIMINARY SITE PLAN, WETLAND PERMIT, AND STORM WATER MANAGEMENT PLAN MOTION MADE BY MEMBER LYNCH AND SECONDED BY MEMBER GRONACHAN.

In the matter of Keford Collision and Towing JSP18-31, motion to postpone the Preliminary Site Plan, Wetland Permit and Storm water Management Plan to give staff additional time to properly advertise for the public hearing. *Motion carried* 6-0.

2. TEXT AMENDMENT 18.290- UPDATES TO STANDARDS FOR HOTEL DEVELOPMENTS

Public Hearing for Planning Commission's recommendation to the City Council for an ordinance to amend the City of Novi Zoning Ordinance at various sections, in order to bring ordinance language up to date, and update standards for minimum parking, open space and loading requirements for Hotel developments.

Planner Komaragiri said we introduced an Amendment to reduce minimum parking requirements for hotel use at our August 28, 2019 Planning Commission Meeting. At the time, we were proposing a reduction subject to additional conditions such as a parking study and the development to be a part of a mixed use. However, we have gathered from that discussion that night that the Commission was in favor of having the reduction result in more

open space as opposed to a bigger building footprint. In response, we have revised the proposed Draft Amendment to address two items; the reduction in parking and additional open space. As part of our parking demand research, we looked at three things. First, we reviewed the parking requirements for the surrounding communities. Wixom, Farmington, Rochester Hills, and Southfield did not specify any minimum requirement for number of employees. It is most likely due to access to public transportation. Parking based on room count in other communities is similar to Novi. Second, we reviewed the parking requirements in the Institute of Transportation Engineers parking manual. The ITE Manual provided parking demand values for various types of hotels with an estimated 72% occupancy. Parking demand as per the manual ranges from 0.43 to 0.86 spaces for each room depending on the type of the hotel. Then we reviewed available data on the effect of ride sharing on hotel parking demand: a couple of articles and a published journal. In particular, we focused on a study completed by the University of Colorado published in the journal of Transportation and Land Use. This study provides a better insight to the directional relationship between parking and ride sharing services. The study also noted that if the ride sharing services did not exist, 26.4% of the Uber or Lyft riders would have driven and needed a parking space. Based on this research we believe that a 15% reduction in our minimum parking requirements is justified. If there are any accessory uses such as banquet halls or restaurants, parking will be calculated for individual uses as we have it right now. However, in such cases, we anticipate that the applicant will choose the option for shared parking.

To address the open space discussion, which was brought up at the last meeting, we've considered the option of land bank parking along with the parking reduction. However, after looking at a couple of scenarios, we've realized that it comes with the possibility of losing the green space if the applicant ever decides to install the parking in the future. We looked into open space requirements for hotels in other communities. Our surrounding communities currently do not have any standards, but a quick search revealed a few comparable requirements in other cities, especially with extended stay hotels where a majority of users are families with kids. Having that extra space for active or passive recreation would be useful. We realized that a requirement for minimum open space in terms of a fixed percentage like 15% of total site might be excessive if the hotel is part of a mixed use as part of a larger site.

We have come up with a formula which uses a minimum square footage per each room. We used a hotel, for example, that contains 200 rooms. Per our current Ordinance, they would be required to have 200 parking spaces. Based on the proposed Ordinance, we would require 170 spaces by which we saved about 30 spaces. If we apply that same rule using 250 spaces for each parking lot, that's a reduction of 7,500 square feet in impervious area which would have been parking. The number we came up with is 30 square feet for each room. For 200 rooms the number would give us around 6,000 square feet. It's not the exact same number but it's comparable. We said that the useable open space doesn't have to be an open green space, but something the hotel users can use, maybe an extended patio or a landscaped plaza. We looked at a couple of hotels that were approved in the last couple of years.

Planner Komaragiri showed a map of a hotel development in the area that displayed what the final development could have looked like with the new proposed Ordinance Amendment in place with a green space added in place of some parking spaces.

Planner Komaragiri continued to say that's about 30 square feet per each parking space reduced at 15%. In summary, what we're proposing with this Amendment is that there is no change for the employee parking, for the guest parking we are proposing a 15% reduction, and we added 1 space for pick-up for Uber and Lyft. There is no change to what we require for accessory uses, they still have to go through the section requirements for each use or do a shared parking agreement. For useable open space we are proposing a requirement of 30

square feet for each room for all districts where hotels are currently allowed except for Town Center and Town Center- 1 because they have their own 15% open space requirements. Just so we don't end up with undefined pieces spread around sporadically throughout the site, we set a requirement saying the open space should be a minimum of 10 feet in any direction, it cannot be counted towards any existing landscaping or buffer requirements and it has to be designed for active or passive recreation. We suggested it should be located at an accessible location and well designed.

In the past, we have noticed that consistently hotel developments have said they do not need a loading zone as the Ordinance requires. We have been sending those applicants to the Zoning Board of Appeals so we thought we would allow the Planning Commission to allow a reduction in loading space. That would avoid a step in having to go the ZBA Meetings for the applicants because the loading space requirement is based on the largest truck load that would access the site and it also depends on the type of hotel. Some hotels do not have restaurants or banquet rooms and would not need a larger loading space. Right now we are asking for 10 square feet for each front foot and if the hotel is longer they will have an excessive loading zone they will not need.

We just put in some findings that the Planning Commission needs to make before they can approve the reduction. These are the primary points in the Draft Amendment, but in addition to those we are also proposing some minor clean ups. Right now we have four categories that define what a hotel is: a hotel, a business hotel, a motel, and a transient residential use. It kind of gets cluttered and confusing sometimes so we are narrowing the definitions down to 2: either a hotel or a motel. We redefined it so that the business hotel and the transient residential uses are covered in those two categories and we cleaned up wherever those references are made.

Planner Komaragiri showed a map where the hotels and motels are currently allowed in Novi because the proposed text amendment would affect those sites if anyone is planning to develop a hotel or motel in those areas. Most hotels in Novi were between 12 Mile Road and the Grand River Avenue Corridor.

Planner Komaragiri said the Planning Commission is asked tonight to hold the Public Hearing, consider the proposed Draft Amendment, and make a recommendation to City Council.

Chair Pehrson said this is a Public Hearing. If anyone would like to address the Planning Commission at this time please step forward. Seeing no one, Chair Pehrson asked Member Lynch if there is any correspondence, and with none provided, Chair Pehrson closed the public hearing. Chair Pehrson turned it over to the Planning Commission for their consideration.

Member Lynch said I know we have been talking about this for a long time. You took this concept where the City wanted to see more green space while trying to be reasonable with developers over parking spaces. I think a 15% reduction is very conservative based on the data that I read. This is a good first step. I really appreciate the detail that you went through putting the formula together. I think this accomplishes the objective that we had, which was how do we get rid of these unnecessary asphalt jungles and replace it with green space without putting too much of a burden on a developer. This gives us some opportunity in the future as we try out this prototype. We can make further modifications as we go. Staff did a great job on this and I appreciate it.

Member Avdoulos said I agree and I think the visuals really help, especially if there are residences or businesses that want to see what that looks like and get a frame of reference. I think I'd like to see the open space contiguous to the hotel so people don't have to cross a

large area of parking to get to that open space.

Planner Komaragiri said we looked into that and then we realized that most of the hotels that were designed always have a loop around it and people want to have parking closer to the roads, but yes I agree.

Member Avdoulos said a lot of the hotels that offer breakfast have an outdoor seating area adjacent to the structure. I do think that this is going in the right direction to manage the amount of paved surfaces we have. There may be hotels that come in and based on their business model might want to go back to the other Ordinance and I think that is a case by case basis. I am going through that right now with a project where the City says that we only need 200 spaces but the medical facility were working with says they need 400 spaces and that's just based on what they know. So I think we may get that in the future, but I think that this is going where we want it to go.

Planner Komaragiri said we can definitely look into adding the contiguous part of it and see how we can make it flexible.

Member Avdoulos said I was just on a business trip and we called an Uber and they dropped us off. We see this more and more. Again, this is a living document so if it is not working we can always come back and change it. So I would like to make a motion.

Motion made by Member Avdoulos and seconded by Member Lynch.

ROLL CALL VOTE TO RECOMMEND TO CITY COUNCIL TO AMEND THIS ORDINANCE, BRING THE ORDINANCE LANGUAGE UP TO DATE, AND UPDATE THE STANDARDS FOR THE MINIMUM PARKING, OPEN SPACE, AND LOADING REQUIREMENTS FOR HOTEL DEVELOPMENTS MOTION MADE BY MEMBER AVDUOLOS AND SECONDED BY MEMBER LYNCH.

Motion to amend the Ordinance, bring the language up to date, and update the standards for the minimum parking, open space, and loading requirements for hotel developments. *Motion carried 6-0*.

3. TEXT AMENDMENT 18.288 – UPDATES TO THE B-2 AND B-3 ZONING DISTRICTS

Public Hearing for Planning Commission's recommendation to the City Council for an ordinance to amend the City of Novi Zoning Ordinance at various sections, in order to update the uses permitted as of right and the uses permitted as special land uses in the B-2, Community Business District and B-3, General Business District, and various other modifications.

Planner Bell said on August 28, 2019 we presented a Draft Text Amendment to the Zoning Ordinance as proposed by staff. City Council's Ordinance Review Committee requested that staff review land uses which may be more suited to be considered for Special Land Use Permits. In that review, we have come up with the Amendment suggested before you. Primarily they are in the B-2 Community Business District and B-3 General Business District. We have also incorporated some additional clean up items in our continued attempt to clarify things as we find them.

In summary, the changes include amending the definitions of the retail business service uses and retail business uses and adding a definition for smoke shops in the definition section. The list of uses provided in the retail business service uses has been updated to include some modern establishments including technology repair such as cell phone and electronic device repair. Minor modifications are proposed into the wording in the definitions to improve clarity as well. Another change is reclassifying theaters and other places of assembly as Special

Land Uses in the B-2 and B-3 districts. This addition is attended to allow the Planning Commission an opportunity to review future theaters and places of assembly under the criteria provided in the Ordinance for Special Land Use consideration offering additional discretion for approval and allowing for Public Hearing on such requests.

Another change would be clarifying the types of retail business uses allowed in the B-3 District. The language proposes reclassifying tattoo parlors as a Special Land Use - they were previously principal permitted - and adding smoke shops to the list of Special Land Uses in the B-3 District. Again, this would allow the Planning Commission to review those uses under Special Land Use criteria. We would also add massage establishments as a Special Land Use only in the B-3 District. The Zoning Ordinance does not currently provide clear guidance for the permitted location for these uses, but we have generally interpreted them to fall under the personal service establishment uses. This Amendment will allow the Planning Commission to hold a Public Hearing and consider the request for new massage establishments under the Special Land Use criteria prior to City Council's consideration of granting a license for such uses. The Planning Commission may want to discuss if there are other districts where they would also be permitted as a Special Land Use.

Planner Bell showed a chart with a list of existing businesses that have been issued City licenses for massage establishments and what zoning districts they are located in. Planner Bell said as you can see there are several districts represented including RC, TC, TC-1, B-1, B-2, B-3, OS-1, and even I-1 Districts where we currently have licensed massage establishments.

Another change proposed in this Text Amendment would amend the use standards for places of worship, Section 4.10, to clarify where the districts where such uses consider principal permitted and where it is Special Land Use, that's just kind of clarifying that part of the Ordinance. We would also change the section to allow the Planning Commission to modify the outdoor recreation requirements for daycares in the commercial districts. Previously, we have incorporated that ability for the residential districts but it didn't make it into commercial districts so we are proposing that at this time.

The Planning Commission is asked to hold the Public Hearing and make a recommendation to City Council for reading and adoption.

Chair Pehrson said this is a Public Hearing. If anyone wishes to address the Planning Commission on this matter please step forward. No one from the audience wished to speak. Chair Pehrson asked Member Lynch if there is any correspondence, and with none provided, Chair Pehrson closed the public hearing. Chair Pehrson turned it over to the Planning Commission for their consideration.

Member Maday said any time you can give the community and the Planning Commission a little bit more say in what's going on, I really like that, and I think the community would appreciate that, especially given some of that past issues that have arose. I have nothing to argue about with this.

Member Avdoulos said I have a question related to massages. There are a lot of businesses that are hair salons and massages are probably one of the amenities that are offered, so will they have to indicate that that's being provided in order to meet the Zoning Ordinance? Can they open up a hair salon and then add massage later as part of their business without going through the City?

Thomas Schultz, City Attorney, said this proposed ordinance amendment comes from an Ordinance Review Committee conversation which in turn resulted from an enforcement issue that the City had with a particular massage establishment. There was a denial of a license

which was under the City Code, not the Zoning Ordinance. We amended the massage licensing Ordinance to make it a little more clear when the City could say "no," but the Ordinance Review Committee also raised the question that it might be a little too easy to just open up a massage establishment. Planning staff was asked to look at making this a Special Land Use and decide where it might be appropriate. So as you point out, there are hair salons and other places that often include some massage service as a personal service that aren't in the B-3 District.

Mr. Schultz said, what this Ordinance that's in front of you does is, it says we're creating a new category, massage establishment, in the Zoning Ordinance for the first time. Before it was considered a personal service and allowed in the districts where that use is allowed. One of the things I think you have to do tonight, as a Commission, is decide where all those other districts you might find those broader uses. Applicants do have to get massage licenses from the City Clerk separate from the Zoning Ordinance. Those that have already been granted would not necessarily be permitted anymore, probably just become nonconforming uses that couldn't expand. So I think you have a couple things you might want to think about. Number one, do you think that only allowing them in the B-3 District is too narrow, or should this use be permitted in TC or B-2 or wherever else?

One of the other questions would be to think back to when the City required any bar or restaurant that serves alcohol to be considered a Special Land Use. The bar or restaurant will come to a Committee of department heads, and go through a Special Land Use process. Essentially what we did is, in that Ordinance, we said all the existing bars and restaurants serving alcohol can stay and they're permitted to remain unless they need some sort of Site Plan, then they have to come in and get a Special Land Use approval. So that's an option for this instance, if the Commission wants to require that for massage establishments. I just want to make sure that you have an opportunity to discuss and recognize that at least the Ordinance Review Committee wanted to pull back a little bit. But is just B-3 too far? Then how do you want to treat these businesses?

Member Avdoulos said I think that's where my questioning was coming from. Some of these businesses provide massages as a smaller portion of their business and I don't want to discount that and not allow them to have that opportunity to continue that service. So I don't know if it needs to be that zeroed in or if it can be an ancillary service to another business.

Chair Pehrson said going down the path and looking at the list, I think of Twelve Oaks Mall and Town Center. Visions Spa Salon and places of that nature where massage is a service provided to the customer. I think there's the connotation that we're fighting, that we now call an establishment as opposed to a parlor, which might have some other connotation to it that we don't want in the City. I kind of like the idea of allowing for those that already have a license to be grandfathered in. I wouldn't want to penalize them for having that service, which is legitimate for their clientele after they're getting their hair done, or manicure or pedicure. In such that they then had to come back for any kind of site improvement, they have to come back through the process of then obtaining that massage license or certificate. I think that makes a little more sense because right now you would have half of that list running in to the City for approvals. I don't think that's the intent or the spirit of what we're trying to propose here.

Member Gronachan said out of this list of existing businesses, how many of them only do massages? Looking at most of these, they look like they do massage as an option of many services. I concur with the two previous speakers about the grandfathering in, but is there something that could be added that if it is going to be strictly a massage establishment, then it would go into B-3, but if massage is an additional service, then that could fit into those other areas. Would that clarify it a little bit more? Then that way, in light of what happened in the

past, that would narrow it down by having it in the B-3 District, which there is certainly nothing wrong with that. We can always come back and change it if something else happens, but maybe that would be the way to go. If it is strictly just a massage establishment, it would go into the B-3 District, and if it is going to be an additional service to a business that is allowed in another district, then it could be allowed. Will that make it too complicated?

Chair Pehrson said is that an enforcement issue that would be any kind of burden on the City?

Attorney Schultz said I don't think so. I think if we write the language carefully enough, it should work. I get the idea that if it's part of a hair salon, it would be allowed in those districts where hair salons are allowed. But it might still pick up some of those others and make them non-conforming so if there is a broader list of districts, like the B-1 District or the TC District, that you want to also consider; that's open for discussion.

Member Ferrell said can you explain more about the Special Land Use Permit, does that allow this use anywhere?

Attorney Schultz said right now we don't have a massage establishment section of the Zoning Ordinance. We license them under the City Code and they pay a fee and we inspect them. In the Zoning Ordinance, they have been treated as part of a personal service type activity which is allowed in those other districts for the most part. There would be no need to come to Planning Commission if you have a proper building and you just want to occupy with that use and you meet all other requirements, they don't come to you. If they want to build a building to do that, then they're just coming in front of the Planning Commission to build a building, and you would not be approving their use.

With the Special Land Use, if you create a category and say we're going to treat them as massage establishments, they need a license from the city clerk. Then we will call the massage establishment a Special Land Use, and we will have to add a bunch of requirements that they have to meet before they are allowed to occupy. So now they do have to come to you as the Planning Commission and have to meet a list of 7 or 8 standards that are in the Ordinance; such as, they have to be harmonious with the neighbors, and they have to not affect traffic. You will get to approve whether or not they go in. This is adding that section and making it that kind of use - a much more highly regulated use than it is now. Again, the Ordinance Review Committee looked at some past enforcement actions and say maybe this is a category of uses for just a massage establishment that we want to be more careful about. So the proposed ordinance amendment does that and it also picks your most commercial district, the B-3 District, as the one place we would allow it. All those other ones that are existing would become non-conforming. Unless we do as we discussed for places that serve alcohol, and we include some sort of special language saying those that if they are currently operating can stay.

Member Ferrell said I have a question for the board. Do we want to limit it to just the B-3 District?

Chair Pehrson said I think that's what we're looking at right now. On one hand we're saying what is existing stands, right? Again, not penalizing anything in the TC or OS District, or wherever else and going forward making it such that B-3 is the only district where a massage establishment will be allowed. Or is it anyone's will and desire to just bypass B-3 and go through TC or OS and just add those in as part of the language?

Member Maday said why are we just limiting it to B-3? I feel like there are so many places in the community that it would be viable and I'd hate to lose business over it. I understand the sensitivity over it, but I feel like we're really limiting it with just B-3.

Attorney Schultz said I did sit through most of the Ordinance Review Committee discussion and it wasn't so much focused when we were talking about that. It wasn't a long discussion, but there were a couple of meetings where this came up. It focused less on the district than on the fact that making it a Special Land Use. It came up in the context of we were doing the B-2 and B-3 Ordinance that is in front of you, so there was no discussion that I am aware of at that level saying only the B-3 District. I think that is the idea, that the massage establishment use is not supposed to go everywhere. Basically it was put to you as a Planning Commission to think about where massage establishments might go. B-3 is our most obvious district.

Chair Pehrson said I'm okay with B-3 if it's just for massage establishments, nothing else. Then you're regulating direction for that particular establishment. But I think the language of the ancillary personal service definition for the rest of these, if that, can be applied to any of the districts. Given that it's a Special Land Use, it has to come in front of us anyway so we have some discretion. That way we're not penalizing these folks that already exist. Is that a viable solution to the verbiage?

There was general agreement with that concept.

Chair Pehrson said so can we ask staff to go through and kind of recreate that language and maybe send it back to us.

Attorney Schultz said yes, we will bring this one back.

Member Avdoulos said I have another question. So the businesses that already have that as part of their service, let's say they decide to sell it to somebody, just the business, and the business stays the same and they have massage as part of it, does the approval run with the business?

Attorney Schultz said I think so. I believe that's how we would enforce that. They would have to come and get their own City Clerk license, but we don't typically require a new owner to come in and update their land use approval.

Motion made by Member Avdoulos and seconded by Gronachan.

ROLL CALL VOTE TO BRING THE RECOMMENDATION OF TEXT AMENDMENT 18.288 BACK TO PLANNING COMMISSION FOR REVIEW AND FOR STAFF TO LOOK AT THE DISCUSSION BY THE PLANNING COMMISSION AND INCORPORATE THOSE COMMENTS INTO THE DOCUMENT.

Motion to bring Text Amendment 18.288 back to the Planning Commission for review and for staff to look at the discussion and incorporate those comments into the discussion. *Motion carried 6-0*.

MATTERS FOR CONSIDERATION

1. APPROVAL OF THE SEPTEMBER 25, 2019 PLANNING COMMISSION MINUTES

Motion made by Member Lynch and seconded by Member Gronachan.

ROLL CALL VOTE TO APPROVE THE SEPTEMBER 25, 2019 PLANNING COMMISSION MINUTES MOTION MADE BY MEMBER LYNCH AND SECONDED BY MEMBER GRONACHAN.

Motion to approve the September 25, 2019 Planning Commission Minutes. Motion carried 6-0.

2. APPROVAL OF THE OCTOBER 16, 2019 PLANNING COMMISSION MINUTES

Motion made by Member Gronachan and seconded by Member Lynch.

ROLL CALL VOTE TO APPROVE THE OCTOBER 16, 2019 PLANNING COMMISSION MINUTES MOTION MADE BY MEMBER GRONACHAN AND SECONDED BY MEMBER LYNCH.

Motion to approve the October 16, 2019 Planning Commission Minutes. *Motion carried* 6-0.

AUDIENCE PARTICIPATION

Chair Pehrson asked if anyone wanted to address the Planning Commission.

Seeing no one, Chair Pehrson closed the last audience participation.

ADJOURNMENT

Moved by Member Lynch and seconded by Member Gronachan.

VOICE VOTE ON THE MOTION TO ADJOURN MADE BY MEMBER LYNCH AND SECONDED BY MEMBER GRONACHAN.

Motion to adjourn the October 16, 2019 Planning Commission Meeting. *Motion carried* 6-0.

The meeting was adjourned at 7:42 PM.