

COMMUNITY DEVELOPMENT DEPARTMENT

45175 Ten Mile Road Novi, MI 48375 (248) 347-0415 Phone (248) 735-5600 Facsimile www.cityofnovi.org

ZONING BOARD OF APPEALS STAFF REPORT

FOR: City of Novi Zoning Board of Appeals

ZONING BOARD APPEALS DATE: September 14, 2021

REGARDING: <u>1291 E Lake Drive, Parcel # 50-22-02-176-016 (PZ21-0040)</u>

BY: Larry Butler, Deputy Director Community Development

GENERAL INFORMATION:

<u>Applicant</u> Eric & Susan Colthurst

Variance Type Dimensional Variance

Property Characteristics

Zoning District: Location: Parcel #: Single Family Residential West of Novi Road and South of Fourteen Mile Road 50-22-02-176-016

Request

The applicant is requesting variances from The City of Novi Zoning Ordinance Section 3.1.5 for a side yard setback of 3.85 feet (10 feet minimum required, variance of 6.15 feet) and an aggregate total side yard setback of 16.55 feet (25 feet required, variance of 8.45 feet). This variance would accommodate the building of a home addition. This property is zoned Single Family Residential (R-4).

II. STAFF COMMENTS:

III. RECOMMENDATION:

The Zoning Board of Appeals may take one of the following actions:


1.	Ι	move	that	we	<u>grant</u>	the	variance	in	Case	No.	PZ21-00	40 , sc	ought	- 5
										· · · · · · · · · · · · · · · · · · ·	/			for
								_ b	ecause	Petitior	her has	shown	prac	tical
	dif	ficulty re	equiring								·		•	

- (a) Without the variance Petitioner will be unreasonably prevented or limited with respect to use of the property because_____
- (b) The property is unique because_____

(c) Petitioner did not create the condition because_____

(d) The relief granted will not unreasonably interfere with adjacent or surrounding properties because_____

- (e) The relief if consistent with the spirit and intent of the ordinance because
- (f) The variance granted is subject to:



- 2. I move that we <u>deny</u> the variance in Case No. PZ21-0040, sought by _______, for______, because Petitioner has not shown practical difficulty requiring ______.
 - (a) The circumstances and features of the property including______ are not unique because they exist generally throughout the City.
 - (b) The circumstances and features of the property relating to the variance request are self-created because_____
 - (c) The failure to grant relief will result in mere inconvenience or inability to attain higher economic or financial return based on Petitioners statements that
 - (d) The variance would result in interference with the adjacent and surrounding properties by_____.
 - (e) Granting the variance would be inconsistent with the spirit and intent of the ordinance to_____

Should you have any further questions with regards to the matter please feel free to contact me at (248) 347-0417.

.

Larry Butler Deputy Director Community Development City of Novi



cityofnovi.org

45175 Ten Mile Road Novi, MI 48375 (248) 347-0415 Phone (248) 735-5600 Facsimile www.cityofnovi.org

ZONING BOARD OF APPEALS

APPLICATION

JUN 23 2021

CITY OF NOVI COMMUNITY DEVELOPMENT

APPLICATION MUST BE FILLED OUT COMPLETELY

I. PROPERTY INFORMATION (Add	ress of subject ZBA C	ase)	Application Fee:	\$200.00			
PROJECT NAME / SUBDIVISION Addition E. Lake Dr.			1.0				
ADDRESS		LOT/SIUTE/SPACE #	Meeting Date: 🔥 🐴	ugust 10, 2021			
1291 E. Lake Dr.		37	ZBA Case #: PZ 2	1-0040			
SIDWELL # 50-22- <u>02 -176 -016</u>		btain from Assessing ent (248) 347-0485	ZBA Case #: PZ_2	1 0040			
CROSS ROADS OF PROPERTY North of New Court							
	OCIATION JURISDICTION?	REQUEST IS FOR:					
🗆 YES 🖻 NO		RESIDENTIAL COM		OPERTY SIGNAGE			
DOES YOUR APPEAL RESULT FROM A NOT	ICE OF VIOLATION OR (CITATION ISSUED?					
II. APPLICANT INFORMATION							
A. APPLICANT	EMAIL ADDRESS ericcolthurst@gma	il com	CELL PHONE NO. 734 459 7000				
NAME	energenna		TELEPHONE NO.	·			
Eric and Susan Colthurst ORGANIZATION/COMPANY							
			FAX NO.				
appress 16345 White Haven Dr.		city Northville	STATE MI	ZIP CODE 48168			
	ERE IF APPLICANT IS ALSO			40100			
Identify the person or organization that		THE PROPERTY OWNER	CELL PHONE NO.				
owns the subject property:							
			TELEPHONE NO.				
ORGANIZATION/COMPANY			FAX NO.				
ADDRESS		CITY	STATE	ZIP CODE			
III. ZONING INFORMATION							
A. ZONING DISTRICT							
□ R-A □ R-1 □ R-2	🗆 R-3 🛛 🗹 R-4	🗆 RM-1 🛛 RM-2	□ MH				
□ I-1 □ I-2 □ RC		□ OTHER	-				
B. VARIANCE REQUESTED							
INDICATE ORDINANCE SECTION (S) AND		C 45 Laideurud					
	and lee requested	6.15 ' sideyard					
2. Section 3.1.5 Variance requested 8.45' sideyard aggregate							
3. Section	/ariance requested						
4. Section	/ariance requested						
IV. FEES AND DRAWNINGS	the starter and						
A. FEES							
🗹 Single Family Residential (Existing	g) \$200 🗌 (With Viola	ition) \$250 🗌 Single Fam	ily Residential (New) \$	250			
□ Multiple/Commercial/Industrial \$300 □ (With Violation) \$400 □ Signs \$300 □ (With Violation) \$400							
□ House Moves \$300 □ Special Meetings (At discretion of Board) \$600							
B. DRAWINGS 1-COPY & 1 DIGITAL COPY SUBMITTED AS A PDF							
 Dimensioned Drawings and Plans Site/Plot Plan Existing & proposed distance to adjacent property lines Location of existing & proposed signs, if applicable 							
 Existing or proposed buildings or addition on the property Floor plans & elevations 							
Number & location of all on-site parking, if applicable Any other information relevant to the Variance application							

101 ZBA Application Revised 10/14



ZONING BOARD OF APPEALS APPLICATION

V. VARIANCE

A. VARIANCE (S) REQUESTED

🗹 DIMENSIONAL 🗌 USE 🗌 SIGN

There is a five-(5) hold period before work/action can be taken on variance approvals.

B. SIGN CASES (ONLY)

Your signature on this application indicates that you agree to install a **Mock-Up Sign** <u>ten-(10)</u> <u>days</u> before the schedule ZBA meeting. Failure to install a mock-up sign may result in your case not being heard by the Board, postponed to the next schedule ZBA meeting, or cancelled. A mock-up sign is **NOT** to be actual sign. Upon approval, the mock-up sign must be removed within five-(5) days of the meeting. If the case is denied, the applicant is responsible for all costs involved in the removal of the mock-up or actual sign (if erected under violation) within five-(5) days of the meeting.

C. ORDINANCE

City of Novi Ordinance, Section 3107 – Miscellaneous

No order of the Board permitting the erection of a building shall be valid for a period longer than one-(1) year, unless a building permit for such erection or alteration is obtained within such period and such erection or alteration is started and proceeds to completion in accordance with the terms of such permit.

No order of the Board permitting a use of a building or premises shall be valid for a period longer than one-hundred and eighty-(180) days unless such use is establish within such a period; provided, however, where such use permitted is dependent upon the erection or alteration or a building such order shall continue in force and effect if a building permit for such erection or alteration is obtained within one-(1) year and such erection or alteration is started and proceeds to completion in accordance with the terms of such permit.

D. APPEAL THE DETERMINATION OF THE BUILDING OFFICIAL

PLEASE TAKE NOTICE:

Chairperson, Zoning Board of Appeals

The undersigned hereby appeals the determination of the Building Official / Inspector or Ordinance made

		on to existin	IG HOME/BUIL	DING ∐ SIG	NAGE			
ACCESSORY BUILDING	🗆 USE							
VI. APPLICANT & PROPERTY SIGNAT	URES							
A. APPLICANT								
Applicant Signature					Date 6/2	3)21		
				3	Dule			
B. PROPERTY OWNER								
	e propertv	owner mus	tread and sid	an helow [.]				
If the applicant is not the owner, the property owner must read and sign below: The undersigned affirms and acknowledges that he, she or they are the owner(s) of the property described in this								
application, and is/are aware of the contents of this application and related enclosures.								
Susan M.C	olt	hur	st		6123	121		
Property Owner Signature					Date /			
VII. FOR OFFICIAL USE ONLY								
DECISION ON APPEAL:								
	2							
The Building Inspector is hereby directed to issue a permit to the Applicant upon the following and conditions:								
					-			

Date



Community Development Department 45175 Ten Mile Road Novi, MI 48375 (248) 347-0415 Phone (248) 735-5600 Facsimile www.cityofnovi.org

REVIEW STANDARDS DIMENSIONAL VARIANCE

The Zoning Board of Appeals (ZBA) will review the application package and determine if the proposed Dimensional Variance meets the required standards for approval. In the space below, and on additional paper if necessary, explain how the proposed project meets each of the following standards. (Increased costs associated with complying with the Zoning Ordinance will not be considered a basis for granting a Dimensional Variance.)

Standard #1. Circumstances or Physical Conditions.

Explain the circumstances or physical conditions that apply to the property that do not apply generally to other properties in the same zoning district or in the general vicinity. Circumstances or physical conditions may include:

a. Shape of Lot. Exceptional narrowness, shallowness or shape of a specific property in existence on the effective date of the Zoning Ordinance or amendment.
 Not Applicable Applicable If applicable, describe below:
 This lake lot was platted in the 1920's and is 40' wide and 249' deep. A review of the plat and similiar subdivisions of that time indicate that these long, narrow lots were normal for lake subdivisions. Typically, one side of the lot had a legal sideyard setback of as little as 4' or less, with the adjoining lot the same. CONTINUE BELOW

and/or

b. Environmental Conditions. Exceptional topographic or environmental conditions or other extraordinary situations on the land, building or structure.

✓ Not Applicable ☐ Applicable If applicable, describe below: CONTINUED FROM 'a" ABOVE; The other side would have the 15' setback to allow for a driveway, making the house a maximum of 20 to 22'. The current setbacks would only allow for a 15' wide house. The applicant is proposing to extend the existing setback for the length of the addition in the front and the back. As described herein with the attached pictures and drawings there is no other way to add to this house.

and/or

c. Abutting Property. The use or development of the property immediately adjacent to the subject property would prohibit the literal enforcement of the requirements of the Zoning Ordinance or would involve significant practical difficulties.
 involve Not Applicable
 involve Applicable
 involve Significant Practical difficulties.

Standard #2. Not Self-Created.

Describe the immediate practical difficulty causing the need for the Dimensional Variance, that the need for the requested variance is not the result of actions of the property owner or previous property owners (i.e., is not self-created).

The house is a legal non-conforming structure which dictates how any addition will have to be made. The northern house line and the location of the house, garage and driveway make it very hard to do any improvements in a way other than what the applicant has proposed.

Standard #3. Strict Compliance.

Explain how the Dimensional Variance in strict compliance with regulations governing area, setback, frontage, height, bulk, density or other dimensional requirements will unreasonably prevent the property owner from using the property for a permitted purpose, or will render conformity with those regulations unnecessarily burdensome.

The front room addition is incorporating the existing 8' by 22' front room into a 16' by 22' front room by adding 8' over the existing deck. This results in a rectangular front room. If you adhered to the current setbacks the roadside and northside would have a 6' by 8' rectangle removed leaving a 6' by 8' virtually unusable space in the front room. The current setback in the back would result in an unusable 6' by 20' room (see pictures and drawings).

Standard #4. Minimum Variance Necessary.

Explain how the Dimensional Variance requested is the minimum variance necessary to do substantial justice to the applicant as well as to other property owners in the district.

The dimensional variance is all on the north side of the house. The building line of the current house makes it unfeasible not to follow the house line. Less of a variance doesn't benefit the neighbor and makes the additions odd and unusuitable for the intended purpose. In the front you would still have the irregular, indented space. In the back the addition is long and narrow. Reducing the set back just makes it less narrow but results in no benefit to anyone. Unfortunately, you can't expand on the south side because of the driveway (see pictures and drawings).

Standard #5. Adverse Impact on Surrounding Area.

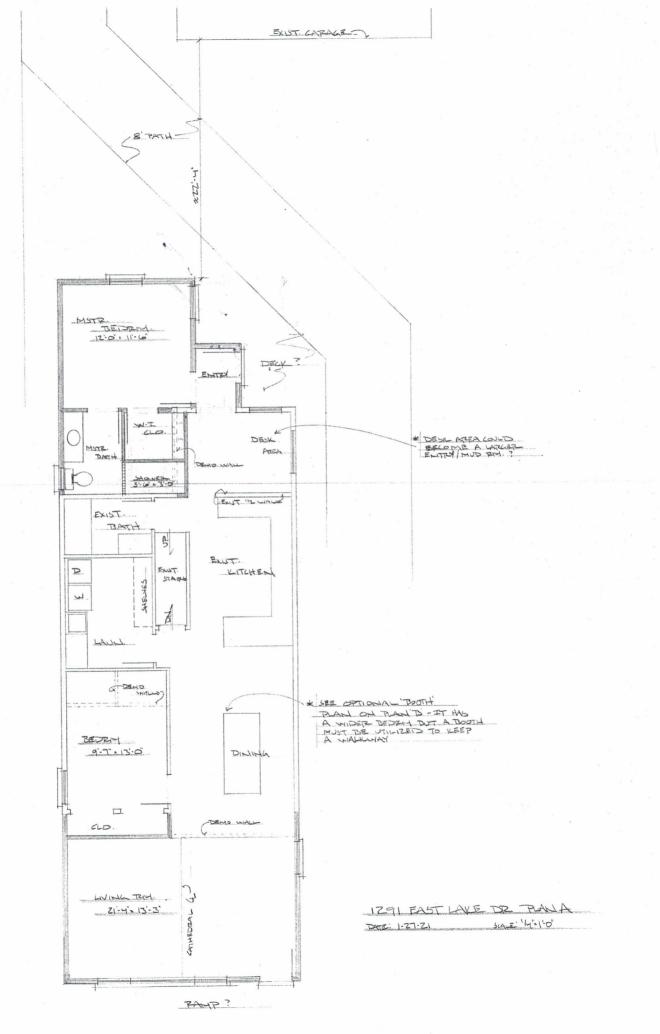
Explain how the Dimensional Variance will not cause an adverse impact on surrounding property, property values, or the use and enjoyment of property in the neighborhood or zoning district.

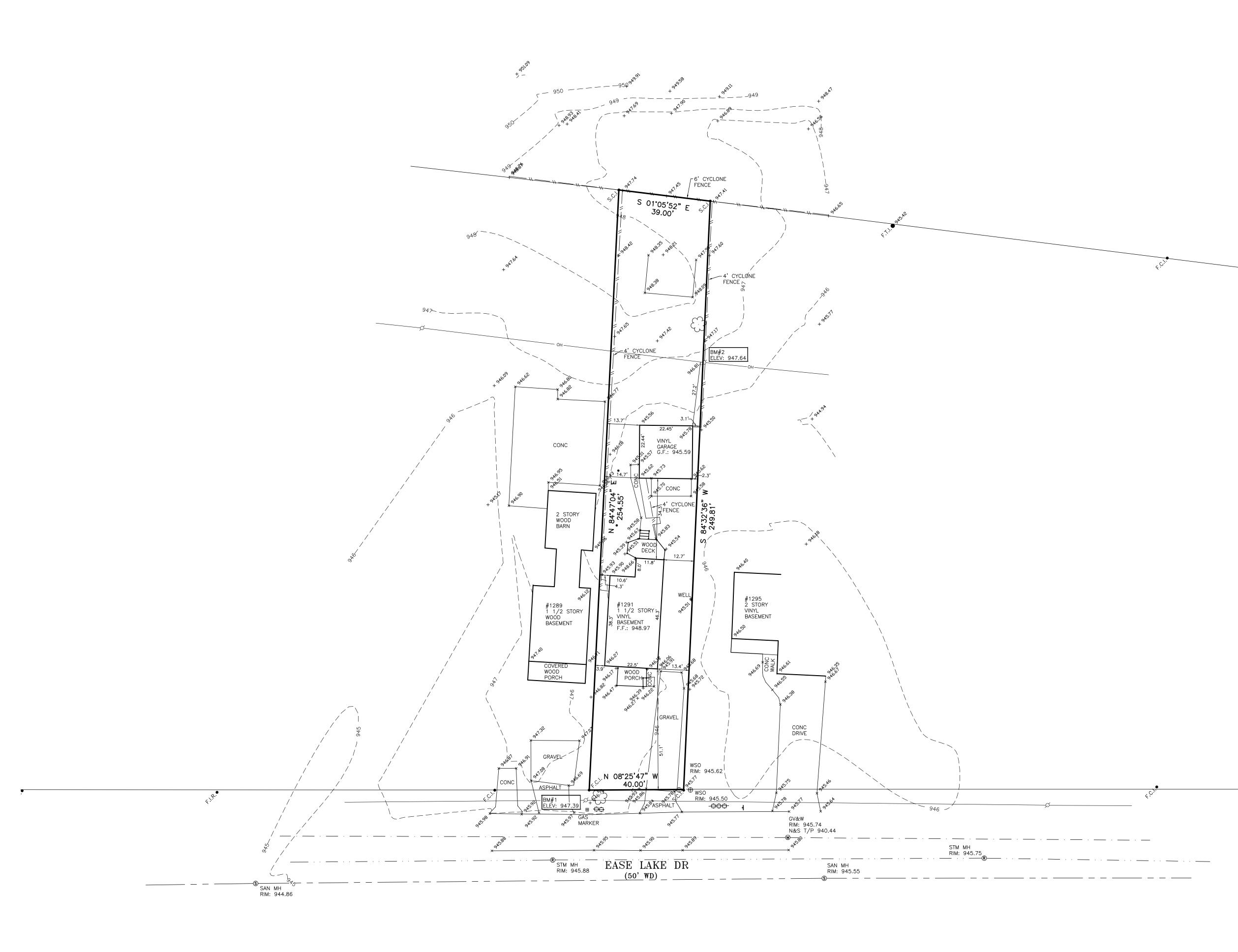
The northern neighbor uses his lot the same as the applicant except in reverse, with the driveway on the north side and the non-conforming use on the applicant's side. The southern neighbor is virtually unaffected because in the back there is the rquired setback on the south side and in the front the applicant is only encroaching by approximately 1' for 8' of the additional front room.

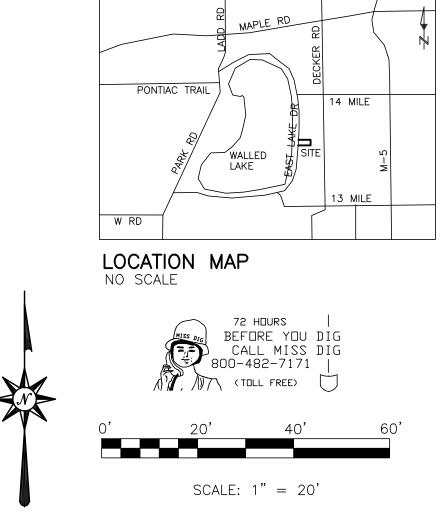
The current front room of the applicant's house is an enclosed porch with no foundation. The addition will remove this mess and have a cement foundation with a legal crawl space and a nice facade. The applicant will upgrade the electrical, plumbing, mchanical, garage and driveway as part of the renovation.

1291 East Lake 20'-× KARU -To be removed for- + agal Setback-- + -13' Existing House Bathroom + Bedroom NEW ADDITION MOND EXISTING-WALLS ų Existing Room (WAYNAW) 8' 6' >22' TO Garage 1291 ELAKE Drive Colthurst ADDition Backyard Addition DRIVEWAY

ATTACHMENT to Variane Application North 1291 E.Lake Existing Bodrooms 22' Remove existing Walls Froposed 1 LEAVE J Existing Bedrooms 22' -Remove existing walls - 46' X K With Current Setbacks Remove existing walls XX New area after walls are removed ALL MEasurements approximate







LEGAL DESCRIPTION

LOT 37 OF **SHORE ACRES SUBDIVISION**, PART OF THE N.W. 1/4 SECTION 2, T.1N., R.8E., TOWNSHIP OF NOVI (NOW CITY OF NOVI), OAKLAND CO., MICHIGAN AS RECORDED IN LIBER 20 OF PLATS, PAGE 2 OAKLAND COUNTY RECORDS.

CLIENT: CLIENT ERIC COLTHURST ADDRESS TOWN

BENCHMARKS

BM#1

MAG NAIL SET IN SOUTH FACE OF UTILITY POLE LOCATED EAST OF EAST LAKE DRIVE IN FRONT OF PROPERTY #1291 ELEV.: 947.39 NAVD88 BM#2

MAG NAIL SET IN NORTH FACE OF UTILITY POLE LOCATED EAST OF EAST LAKE DRIVE BEHIND HOUSE PROPERTY #1291 ELEV.: 947.64 NAVD88

ZONING & SETBACKS

ZONED: R-4 SINGLE FAMILY RESIDENTIAL SETBACK REQUIREMENTS: FRONT: 30 FEET REAR: 35 FEET SIDES: 10 FEET ONE SIDE 25 FEET TOTAL

SUBJECT PROPERTY LIES IN FLOOD ZONE X WHICH IS AN AREA DETERMINED TO BE OUTSIDE OF 0.2% ANNUAL CHANCE FLOODPLAIN PER FEMA FLOOD MAP SERVICE CENTER FOR NOVI, OAKLAND COUNTY, MICHIGAN.

MAP NUMBER: 26125C0488F

EFFECTIVE DATE: 09/29/2006


UTILITY NOTE

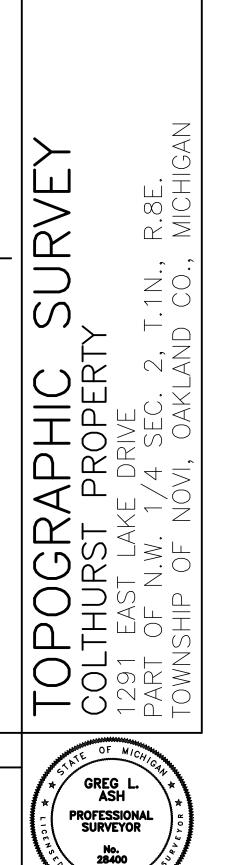
UNDERGROUND UTILITY LINES AND STRUCTURES SHOWN ARE PER RECORDS MADE AVAILABLE BY UTILITY OR MUNICIPALITY, AND BY FIELD OBSERVATION WHERE POSSIBLE. ALL MUNICIPALITIES AND UTILITY COMPANIES SHOULD BE NOTIFIED BY CONTRACTOR FOR FIELD LOCATION OF ALL UTILITIES PRIOR TO CONSTRUCTION.

LEGEND

BENCHMARK	B.M.	STORM MANHOLE	R
FINISHED FLOOR	F.F.	STORM CATCH BASIN	≡≡
FINISHED GRADE	F.G.	SANITARY MANHOLE	S
EXISTING	EX.	GATE VALVE & WELL	\otimes
FIELD MEASURE	F.M.	DET. EDISON MANHOLE	©
INVERT ELEVATION	I.E.	WATER/GAS SHUT OFF	\otimes
GAS MAIN	g	FIRE HYDRANT	Y
WATERMAIN		UTILITY POLE	Ø
STORM SEWER	r	SOIL BORING	\bigotimes
SANITARY SEWER	s	SEPTIC TANK	
OVERHEAD WIRES	— он ———	WELL	$oldsymbol{O}$
1" WATER SERVICE	— ws ———	POLE OR POST	•
6" SANITARY LEAD	— SL ———	MAILBOX	¢
PROP. SUMP LEAD	-SUMP	SIGN	d
FENCE		LIGHT	*
PROP. ELEVATION		DECIDUOUS TREE	දි
EX. SPOT ELEVATION	×0.5	EVERGREEN TREE	*
RECORDED DISTANCE		FLAGPOLE	P
MEASURED DISTANCE	М.	HANDICAPPED STALL	ዼ
SET IRON	S.I.	PAY PHONE	
FOUND IRON	F.I.	GUYWIRE	
FOUND CONC. MON.	F.C.M.	EX. GAS PUMP	\bowtie
POINT OF BEGINNING	P.O.B.	GAS MARKER	\odot
TOP OF PIPE	T/P	MONITORING WELL	MW
TOP OF CURB	T/C	SECTION CORNER	•
GUTTER	G	UTILITY PEDESTAL	⊞
		CULVERT	

FILE NO.: 3404-037	NO.: 3404-037	
DESIGNED BY: XXX		SHEET No.
DRAWN BY: BGW	1 1	
CHECKED BY: G.L.A.		
SCALE: 1" = 20'		











https://mail.google.com/mail/u/0/?ui=2&view=btop&ver=ops2cvpehp6#attid%253Datt_17a31549653b7840_0.1_2c2e364c_6f0130fe_fc793b78_250cd... 1/1





https://mail.google.com/mail/u/0/?tab=rm&ogbl#inbox?projector=1

