

CITY of NOVI CITY COUNCIL

September 27, 2021

SUBJECT: Final Approval of the request of A.C.R. Investments, LLC, for Morgan Place, JZ19-17, with Zoning Map Amendment 18.731 to rezone property in Section 36, located on the east side of Haggerty Road, north of Eight Mile Road, from Freeway Service (FS) to General Business (B-3) with a Planned Rezoning Overlay (PRO), and corresponding PRO Concept Plan and PRO Agreement. The property consists of approximately 0.48 acres and is currently vacant land. The applicant is proposing to develop an approximately 2,420 square foot single-story building.

SUBMITTING DEPARTMENT: Community Development Department - Planning

BACKGROUND INFORMATION:

The petitioner is requesting to rezone property located on the east side of Haggerty Road, north of Eight Mile Road, from Freeway Service (FS) to General Business (B-3) with a Planned Rezoning Overlay (PRO), and corresponding PRO Concept Plan and PRO Agreement. The property consists of approximately 0.48 acres of vacant land. The applicant is proposing to develop a 2,420 square foot single story building. The property contains two existing parallel easements for high pressure gas pipelines running through the property's center that are 20 feet wide and 27 feet wide, respectively.

This property was previously rezoned with a Planned Rezoning Overlay (PRO) from FS, Freeway Service to B-3, General Business in 2007, under the project name Triangle Place. Several extensions to the 2007 PRO Agreement had been granted by the City Council, but the most recent extension expired on May 30, 2016. Additionally, the applicant had previously received approval of a Final Site Plan in 2008, and again in 2014. The site plan approvals have expired as well. Due to these expirations, the zoning of the property has reverted back to FS, Freeway Service. The applicant is now proposing a similar request to rezone the property to General Business (B-3) with a PRO.

Ordinance Deviations Requested

Section 7.13.2.D.i.c(2) permits deviations from the strict interpretation of the Zoning Ordinance within a PRO agreement. These deviations must be accompanied by a finding by City Council that "each Zoning Ordinance provision sought to be deviated would, if the deviation were not granted, prohibit an enhancement of the development that would be in the public interest, and that approving the deviation would be consistent with the Master Plan and compatible with the surrounding areas."

The deviations requested are the following:

- 1. Landscape deviation from Section 5.5.3.C.(3) Chart footnote for lack of three perimeter parking lot trees, because underground utility easements occupy 90 linear feet of parking lot perimeter.
- 2. Landscape deviation from Section 5.5.3.B.ii and iii for underage of greenbelt plantings by two large evergreen or canopy trees and three subcanopy trees, because the trees cannot be planted in 90 linear foot wide gas pipeline easements.

- 3. Landscape deviation from Section 5.5.3.B.ii and iii for lack of berm along Haggerty Road, due to the unusual shape of the site.
- 4. Planning deviation from Section 5.3.13 for not meeting the minimum distance requirement between the parking from the street ROW. A minimum of 25 feet is required, varied widths from 16 feet to 20 feet proposed, because less traffic is expected in and out the site.
- 5. A Section 9 waiver for overage of Asphalt shingles on the west and east facades (25% maximum allowed, 48% on West and 46% on east proposed), because the proposed elevations meet the intent of the façade ordinance.
- 6. Planning deviation from Section 3.1.12.D for not meeting the minimum required rear yard building setback (minimum of 20 feet is required, four feet is proposed), as the proposed building location is limited by the existing gas line easement on the site.
- 7. Planning deviation from Section 3.1.12.D for not meeting the minimum required front yard parking setback (minimum of 20 feet is required, ten feet is proposed), due to the unusual shape of the lot.
- 8. Planning deviation from Section 5.4.2 for lack of required loading zone, because the proposed conditions include restricting the uses permitted on the site to those that would not require a loading zone.
- 9. Planning deviation from Section 4.19.2.F for allowing the dumpster in the interior side yard in lieu of required rear yard, as the applicant has committed to comply with trash pick-up services so as not to interfere with site operations or traffic along Haggerty Road.

PRO Conditions

The Planned Rezoning Overlay process involves a PRO concept plan and specific PRO conditions in conjunction with a rezoning request. The submittal requirements and the process are codified under the PRO ordinance (Section 7.13.2). Within the process, which is completely voluntary by the applicant, the applicant and City Council can agree on a series of conditions to be included as part of the approval. The following conditions have been identified:

- 1. The applicant offers installation of sidewalk in front of the detention basin, immediately south of the subject site, to connect with right-of-way sidewalk improvements for this development (approximately 180 linear feet), as shown on sheet \$3 of the PRO Plan.
- 2. The applicant offers the planting of native shrubs and trees along the right-of-way in front of the detention ponds to the south of the subject site and on the opposite side of Haggerty Road, as shown on sheets L-1 and L-2 of the PRO Plan.
- Applicant offers a pedestrian connection and landscaped seating feature located in front of the proposed building, providing an additional pedestrian amenity to the area.
- 4. The applicant has offered to restrict the uses on the site, to include a list of uses that shall **not** be permitted on the property, unless otherwise approved by the City of Novi, with a finding that adequate parking is available.

Public Interest/Benefits to the Public under PRO Ordinance

Section 7.13.2.D.ii states that the City Council must determine that the proposed PRO rezoning would be in the public interest and the benefits to public of the proposed PRO rezoning would clearly outweigh the detriments. The applicant's statements are provided in *italics*. Staff's comments in are provided in <u>underline</u>, below:

- 1. The proposed rezoning will remove the potential for many of the high intensity uses allowed in the FS, Freeway Service District while permitting those office uses that are more appropriate for the site. Refer to the comments about allowable uses in the Planning Review letter.
- 2. Development of the property for office use eliminates the need for an unsightly loading zoning in the front yard, since large deliveries are not anticipated. This is an incidental benefit due to restricted uses.
- 3. This project includes the installation of sidewalks, both on- and off-site, to complete the pathway connection on that stretch of Haggerty Road. This will help create a more walkable and bikeable corridor, in an area that is currently dominated by heavy vehicular traffic. The applicant is referring to segments along the east side of Haggerty Road. This is considered a benefit.
- 4. Off-site trees and shrubs are being planted to supplement the project and improve the aesthetics in the corridor. This is considered a benefit.
- 5. High-quality building elevations are being provided to help ensure that the intended high-quality character of the area is being maintained. The proposed elevations would require a Section 9 Façade waiver. While the elevations are harmonious and use good quality materials, they are not considered to be above and beyond the expected quality along a major corridor. This is **not** considered a benefit.
- 6. A pedestrian connection and landscaped seating feature is located in front of the building, providing an additional pedestrian amenity to the area. While this is a good concept, there is more scope for beautification to be qualified for a public benefit. As the landscape review noted, there is scope for additional shrubbery along the parking lot perimeter.
- 7. The proposed project utilizes a small, physically challenged site and adds to the tax base of the City while requiring limited additional public services. This is an incidental benefit.

Previous City Council Consideration

The City Council granted tentative approval of the request at the April 20, 2020 meeting, and directed the City Attorney's Office to prepare a PRO Agreement.

City Council Action


Because the attached draft PRO Agreement is consistent with the rezoning with PRO requested, and tentatively approved by the City Council at the April 20, 2020 meeting, the City Council is now asked to consider the actual text of the Planned Rezoning Overlay Agreement and give final approval of the agreement, the PRO Plan and the rezoning. As the Planning Commission had already recommended conditional approval of the Preliminary Site Plan if the Council were to approve the PRO, following Council's final

approval, the applicant will submit for Final Site Plan approval under standard site plan review procedures.

RECOMMENDED ACTION:

Final approval of the request of A.C.R. Investments, LLC for Morgan Place, JZ19-17, with Zoning Map Amendment 18.371 to rezone property in Section 36, located on the east side of Haggerty Road, north of Eight Mile Road, from Freeway Service (FS) to General Business (B-3). This approval is subject to the related Planned Rezoning Overlay (PRO) Agreement, and corresponding PRO Concept Plan, and subject to the conditions listed in the staff and consultant review letters, and with any changes and/or conditions as discussed at the City Council meeting, with any final minor alterations required in the determination of the City Manager and City Attorney to be incorporated by the City Attorney's office prior to the execution of the final agreement. This motion is made for the following reasons:

- 1. The proposed rezoning will remove the potential for many of the high-traffic uses allowed in the FS, Freeway Service District while permitting those office uses that are more appropriate for the site;
- 2. The requested PRO overlay and deviations requested will allow flexibility with meeting the dimensional challenges of this site;
- 3. The project is consistent with the Master Plan goal to retain and support the growth of existing businesses and attract new businesses to the City of Novi; and
- 4. As stated in the Engineering memo, when compared with the current development potential of the site, no negative impact is expected on public utilities.



JZ19-17 TRIANGLE PLACE LOCATION





LEGEND

Subject Property



City of Novi

Dept. of Community Development City Hall / Civic Center 45175 W Ten Mile Rd Novi, MI 48375 cityofnovi.org

Map Author: Lindsay Bell Date:3/18/2020 Project: TRIANGLE PLACE Version #: 1

0 25 50 100 150



1 inch = 126 feet

MAP INTERPRETATION NOTICE

JZ19-17 TRIANGLE PLACE

Zoning





LEGEND

R-A: Residential Acreage

FS: Freeway Service District

OSC: Office Service Commercial

Subject Property



City of Novi

Dept. of Community Development City Hall / Civic Center 45175 W Ten Mile Rd Novi, MI 48375 cityofnovi.org

Map Author: Lindsay Bell Date:3/18/2020 Project: TRIANGLE PLACE Version #: 1

0 25 50 100 15

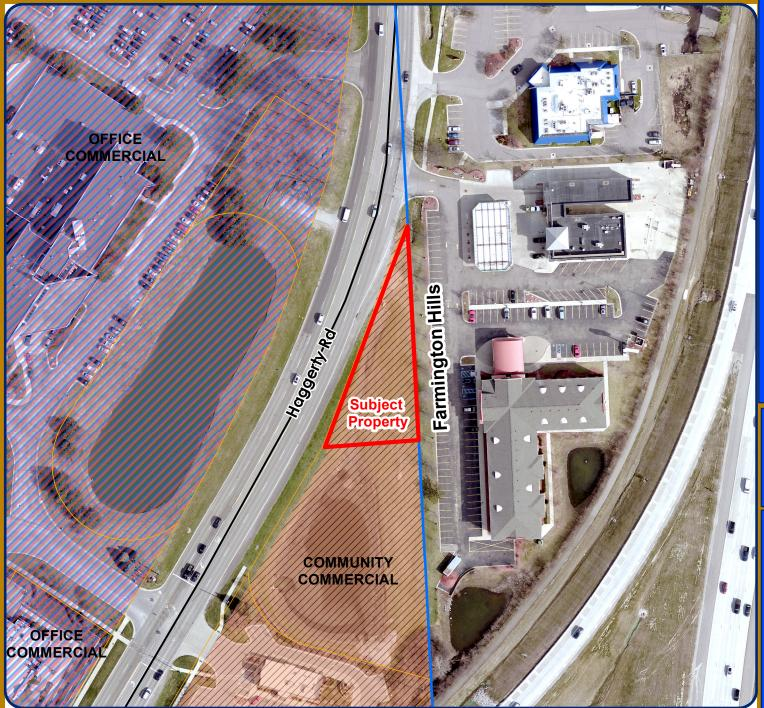


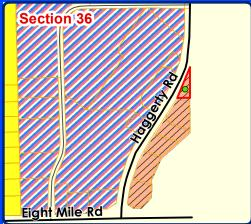
1 inch = 126 feet

MAP INTERPRETATION NOTICE

JZ19-17 TRIANGLE PLACE

Future Land Use





LEGEND

Single Family

Office Commercial

Community Commercial

Subject Property



City of Novi

Dept. of Community Development City Hall / Civic Center 45175 W Ten Mile Rd Novi, MI 48375 cityofnovi.org

Map Author: Lindsay Bell Date:3/18/2020 Project: TRIANGLE PLACE Version #: 1

0 25 50 100 15



1 inch = 126 feet

MAP INTERPRETATION NOTICE

JZ19-17 TRIANGLE PLACE

Natural Features





LEGEND









City of Novi

Dept. of Community Development City Hall / Civic Center 45175 W Ten Mile Rd Novi, MI 48375 cityofnovi.org

Map Author: Lindsay Bell Date:3/18/2020 Project: TRIANGLE PLACE Version #: 1

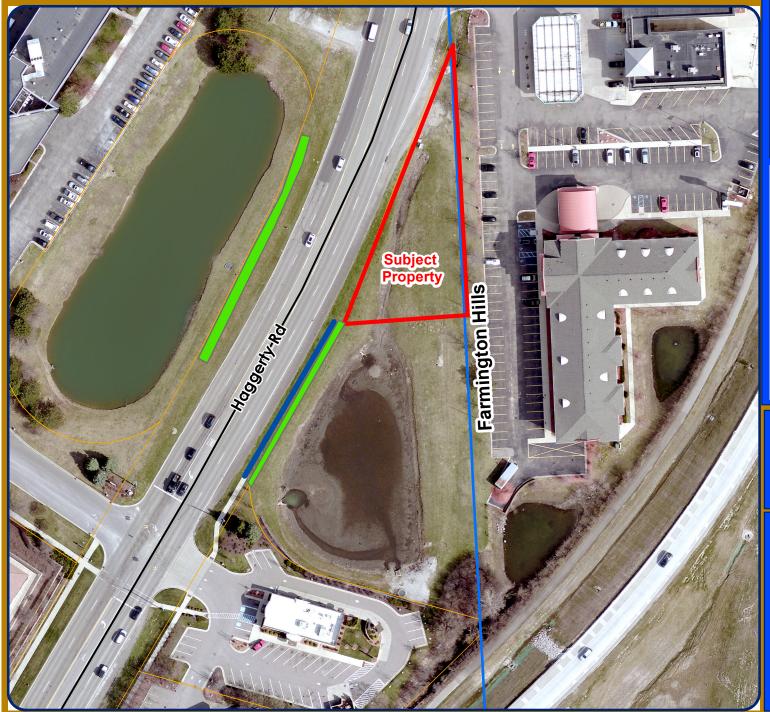


1 inch = 126 feet

MAP INTERPRETATION NOTICE

JZ19-17 MORGAN PLACE

Off-Site Improvements





LEGEND

Subject Property

Off-Site Planting Locations

Off-Site Sidewalk Segment



City of Novi

Dept. of Community Development City Hall / Civic Center 45175 W Ten Mile Rd Novi, MI 48375 cityofnovi.org


Map Author: Lindsay Bell Date: 4/20/2020 Project: MORGAN PLACE Version #: 1

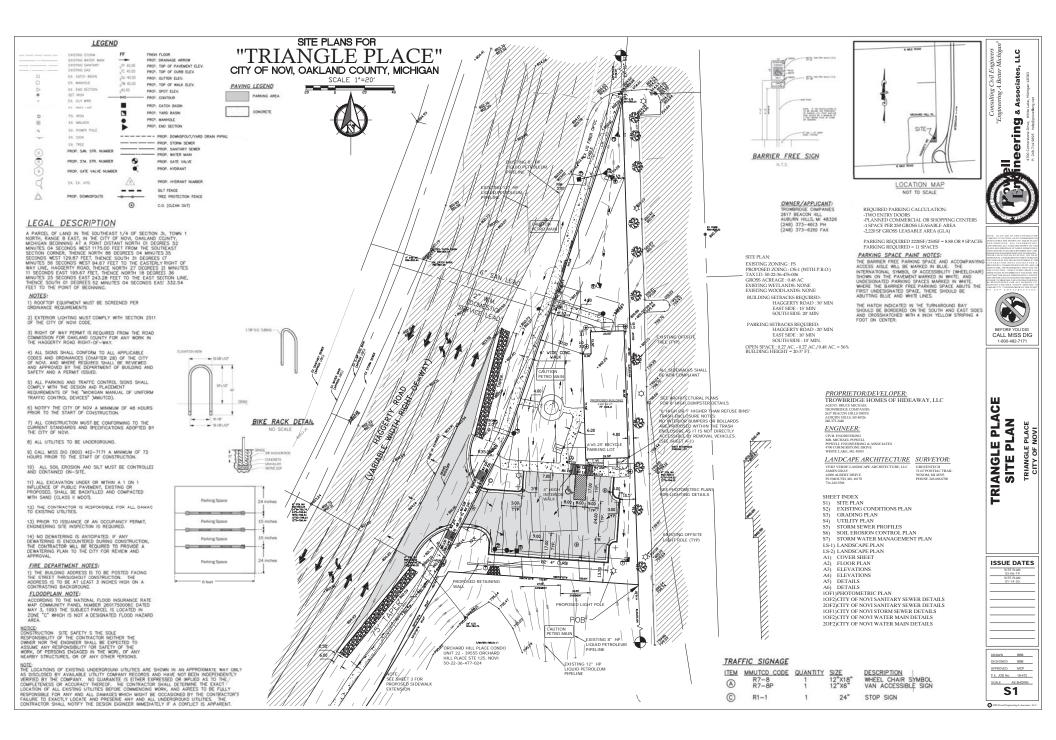
0 20 40 80 12

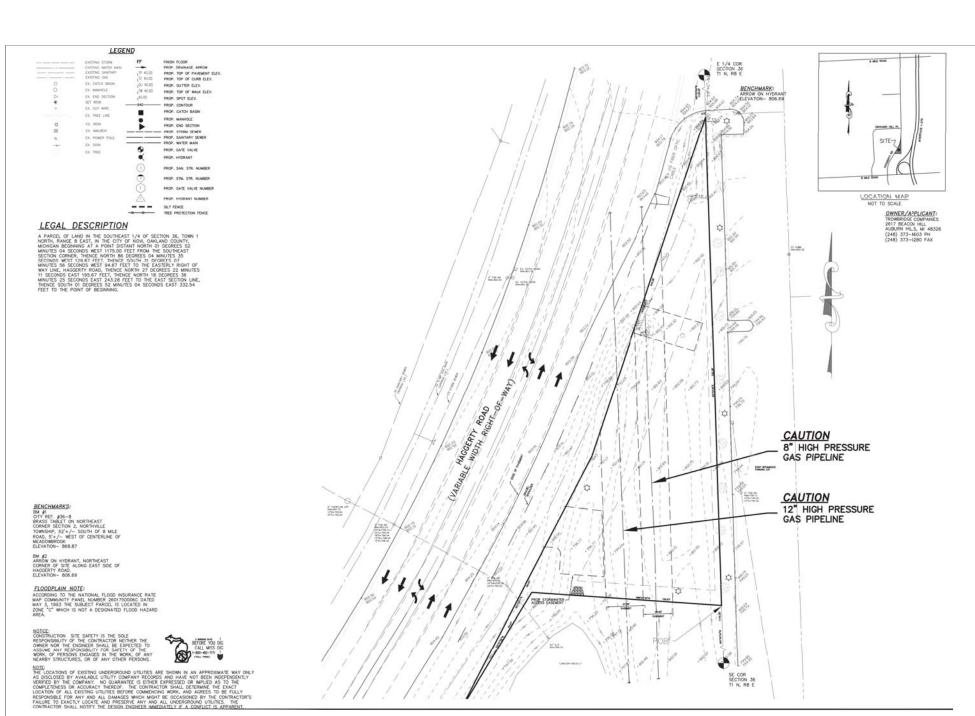


1 inch = 100 feet

MAP INTERPRETATION NOTICE







Consulting Civil Engineers "Engineering A Better Michiga

ell ineering & Associates,

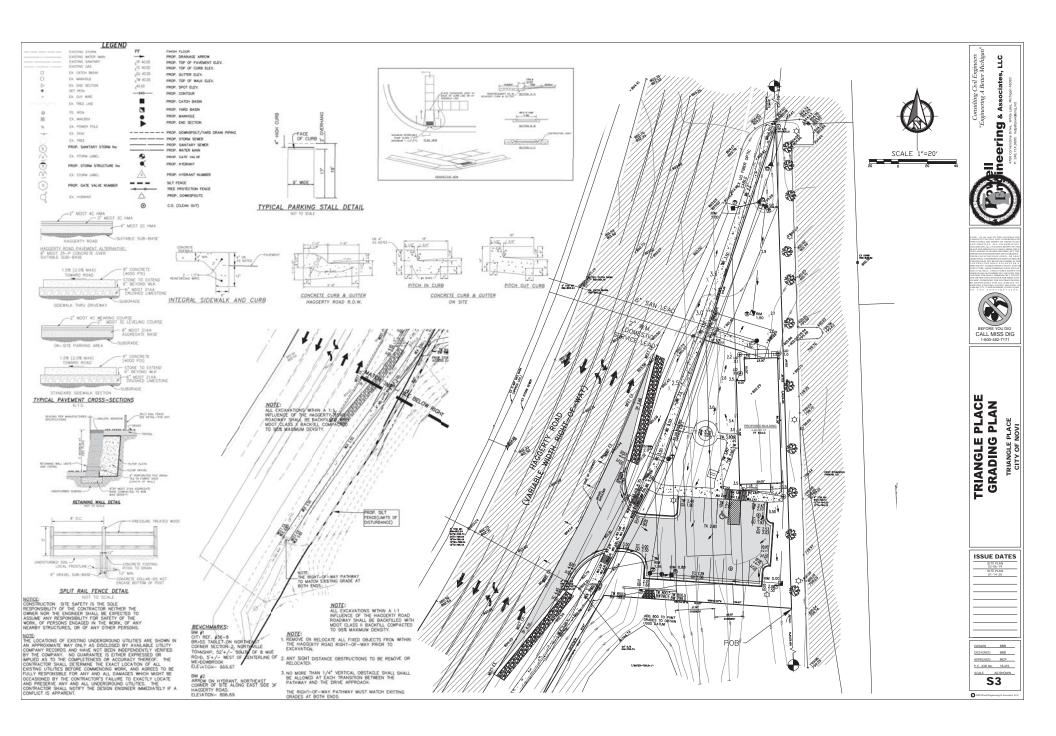


TRIANGLE PLACE
CONDITIONS PLAN TRIANGLE PLACE CITY OF NOVI EX.

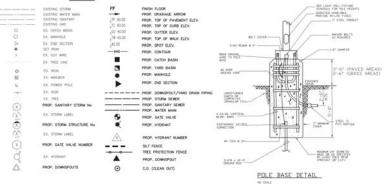
ISSUE DATES

DRAWN BBB DESIGNED BBB APPROVED MCP P.E. JOB No. 18-472 SCALE AS SHOWN **S2**

O.2001



LEGEND



STORM SEWE							
STRUCTURE	TYPE	RM ELEV	INVERTIOUT	INVERT IN	INVERT IN	CASTING	NOTES
1.	CMU HEADWALL						FORM WALL AROUND PIPE
2	5 DIA MANHOLE	801.96	24°5 796.68	18"N 796.54	12°E 799.68	EJRW 1040 TYPE BF	The state of the s
3	4 DIA MANHOLE	804.00	18°S 796.81	18"N 796,81	12°W 801.58	EJIW 1040 TYPE BY	BANKS STREET, BURG
EN4	PIPE CONNECTION	100		EX 18"N 797.12		NO END TREATMENT	CONNECT TO EXIST, STM
5	12' END SECTION		12°E 802.00			BAR SCREEN	
6	4 DIA MANHOLE	800.88	12'W 795.78			EJIW 1040 TYPE BT	SEE DETAIL
7	4 CATCH BASIN	801,10			6°E 796.18	EJM 7045 TYPE "M1"	45" SUMP, OLEGREASE SEPARATOR
8	8" HOPE PIPE END			8°S 799.50		NO END TREATMENT	
9	2 YARD BASIN	801.50	5"N 500.25			EJW 1030	TYPE '01'
10	12" END SECTION			12'SW 799.50		BAR SCREEN	
11	2 NLET	803.00	12'NE 799.70			EJWV 1040	TYPE 'N'
12	18" END SECTION		18"N 800.13	-	_	BAR SCREEN	
INDERGROUN	DETENTION						
	ACCESS RIMS	SEE PLAN				EJIW 1040 TYPE B'	
	NEPECTION PORT	SEE PLAN				EJIW 8371 ADJUSTABLE BOX	
SANTARY SE							
	MONITORING MANHOLE	803.00	6"NW 800.00			EJIW 1040 AGS	PRESSURE TIGHT

QUANTITIES:

ITEM	QUANTITY	
Sanitary Sewer		
6" Sanitary Sewer Lead (SDR 23.5)	178	EA
Monitoring Manhole	1	EA
Water Main		
Water Service Shut Off	1	EA
2" Water Service	147	LF
Storm Sewer		
12" C76-IV Storm Sewer	109	LF
15" C76-IV Storm Sewer	25	LF
18" C76-IV Storm Sewer	182	LF
6" HDPE Storm Sewer	228	LF
8" HDPE Storm Sewer	75	LF
12" 16 Ga CMP Culvert	14	LF
2' Inlet	1	EA
2' Yard Basin	2	EA
4' Manhole	2	EA
12" Concrete End Section	1	EA
18" Concrete End Section	1	EA
AnuaSwirt AS-2 Mechanical Chamber	1	FA

NOTICE:
CONSTRUCTION SITE SAFETY IS THE SOLE
FRESPONSIBILITY OF THE CONTRACTION NEITHER THE
CONTRACTOR NOR THE ENGINEER SHALL BE EXPECTED TO
CONTRACT NOR THE ENGINEER SHALL BE EXPECTED TO
WORK, OF PERSONS ENGAGED IN THE WORK, OF ANY
NEARBY STRUCTURES, OR OF ANY OTHER PERSONS.

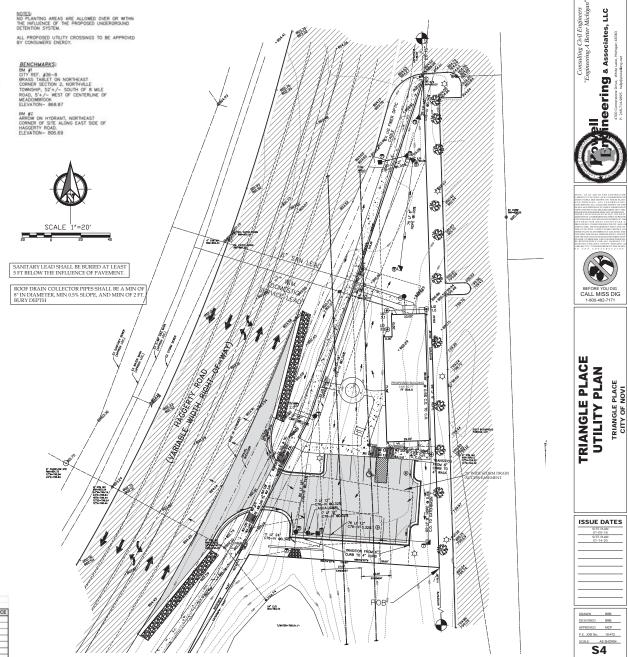


NOTE.

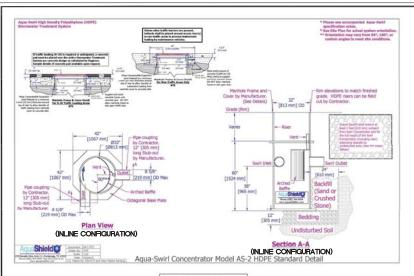
THE LOCATIONS OF DISTING UNDERGROUND UTILITIES ARE SHOWN IN AN APPROXIMATE WAY ONLY AS DISCUSSED BY AVAILABLE UTILITY COMPANY RECORDS AND MAKE NOT BEEN INDEPEDDANTLY WERRIED INFORMATION OF A CONTRACTOR SHALL DETERMINE THE EDACT LOCATION OF ALL OF THE CONTRACTOR SHALL DETERMINE THE EDACT LOCATION OF ALL OF THE EDACT LOCATION OF THE EDACT LOCATION

UTILITY CROSSING SCHEDULE

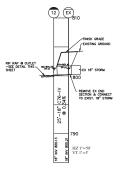
CROSSING	UTILITY	X-ING ELEV.	@ UTILITY	X-ING ELEV	CLEARANCE
A	6" SANITARY LEAD	INV=799.30	12" HP GAS MAIN	T/P=793.5 +/-	5.8
В	6" SANITARY LEAD	INV=799.60	8" HP GAS MAIN	T/P=792.4+/-	7.2
С	2" WATER SERVICE	INV=799.50	12" HP GAS MAIN	T/P=793.5 +/-	6.0'
D	2" WATER SERVICE	INV=800.00	8" HP GAS MAIN	T/P=792.4+/-	7.6
E	12" STORM SEWER	INV=795.78	12" HP GAS MAIN	T/P=793.0 +/-	2.6
F	12" STORM SEWER	INV=795.85	8" HP GAS MAIN	T/P=792.6+/-	3.0"
G	6" SANITARY LEAD	INV=800.05	6" DOWNSPOUT STM	T/P=798.54	1.5

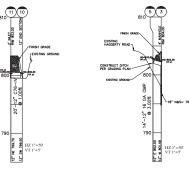


O:00



(3) 75'-8" HDPE @ 1.00% FOR AQUA SWELL FX 1578± 785-54 -9" N INV 798.98 90'-18" C76-IV @ 0.34% 80'-18" C76-IV REMOVE EX END SECTION & CONNECT TO EXIST. 18" STORM CAUTION: 12" HIGH PRESSURE LP. GAS TRANSMISSI MAIN -24" C76-I 790 CAUTION: 8" HIGH PRESSURE LP. GAS TRANSMISSE MAIN 76'-12" C76-© 0.32% 24 S 795.67 24 S 795.68 16 N 796.54 DATUM ELEV \$ HZ 1"=50" VT 1"=5" HZ 1"=50' VT 1"=5'





A AT .



ineering & Associates, LLC

TRIANGLE PLACE STORM SEWER PROFILES TRIANGLE PLACE CITY OF NOVI

ISSUE DATES SITE PLAN 03-06-19 SITE PLAN 01-14-20

DRAWN BBB DESIGNED BBB APPROVED MCP P.E. JOB No. 18-472 SCALE AS SHOWN **S5**

AGUA-SWRL CALC 1 YEAR STORM EVENT FRST FLUSH = 1.6 = 0.76 = 0.35 =0.436 CFS AN AS-2 CAN TREAT UP TO 1.10 OFS

1 =	175(T+25)	C=	0.79	T=	15	MIN.						SHEET	1	OF	1								
ROJECT	TRIANGLE	TACE			J08 NO.	12-153		COMM	IUNITY)		City Of Next				COUNTY	OAK	LAND						
FROM	TO	INCRE-		EQUIV.	TOTAL	T	1	Q=CIA	CAPAC-	DIAM	LENGTH	SLOPE	MIN HG	HG FOR	ACTUAL	VEL.	TIME	H.G.	HG.	GROUND	ELEV.	INVERT	ELEV.
MH INPUT	МИ	MENT ACRES (A)	c	AREA 100% ACRES CA	AREA 100% ACRES SUM CA	(MIN.)	(IN PER HOUR)	C.F.S. FLOW	ITY OF SEWER (C.F.S.)	OF PIPE (IN.)	OF LINE (FT.)	OF PIPE (%)	BASED ON "Q" (%)	2.5 FPS GIVEN "D" (%)	HG (%)	FLOW FULL (FT/ SEC.)	OF FLOW (MIN.)	ELEV. UPPER END	LOWER END	UPPER END	LOWER	END	LOWER
100	3	EXTENDE	XISTING	IN DIAMETE	R STORM SE	WERTO			6.12	18	.90	0.34	0.00	0.18	0.34	3.5	0.4	798.32	798.01	1.0	804.00	797.12	796.81
3	2	DETENTION	N BASIN	EXISTING P	SESLOPE -	0.34%			6.12	18	80	0.34	0.00	0.18	0.34	3.5	0.4	798.01	797.74	804.00	803.00	796.81	796.54
2	1			711					7.15	24	10.7	0.10	0.00	0.12	0.12	2.1	0.1	797.24	797.27	905.00	802.00	795.68	795.67
5	3	0.10	0.70	0.07	0.07	15.00	4.38	0.31	6,17	12	14	300	0.01	0.50	3.00	2.9	0.0	802.80	802.38	-	304.00	802.00	801.58
. 11	10	0.02	0.70	0.01	0.08	15.00	436	0,37	3.56	.12	20	1.00	0.01	0.30	1.00	4.5	0.1	800.50	800.30	803.00	-	799,70	799.50
EX	12			18° DIAMETE					6.12	18	25	034	0.00	0.18	0.34	3.5	0.1	801-41	NO1.33	803.00	. 14	800.21	800.13
		DETENTIO	N BASIN	EXISTING P	SPENOR -	0.34%																	
7.	- 6"	0.06	0.95	0.05	0.05	15.00	4.38	0.23	0.81	- 6	360	1:00			0.01	. 4.1	0.6	796.98	796.80	901.00	R01.85	796.18	795.85
6	2	0.36	0.00	0.00	0.05	15:00	4.38	0.23	2.02	12	30	0.32	0.00	0.30	0.01	2.6	0.1	796.80	796.80	801.85	BOL 95	795.85	795.82

	EXISTING STORM EXISTING MATER MAIN EXISTING SANCTARY EXISTING GAS	ETP 40.00 LTC 40.00	FINSH FLOOR PROP. DRAINAGE ARROW PROP. TOP OF PAYEMEN PROP. TOP OF CURB ELI
	DK. CATCH BASIN	,CU 40.00	PROP. GUTTER ELEV.
0	EK WAYHOLE	"TW 40.00	PROP. TOP OF WALK ELE
	EX. END SECTION SET MON	g40.00	PROP. SPOT ELEV. PROP. CONTOUR
	EX. THEE LINE		PROP. CATCH BASIN
0	FD. (RDN)		PROP, YARD BASIN
8	EX. MALBOX	•	PROP. MANHOLE
	EX. POWER POLE		PROP. END SECTION
	DL 50N		PROP. DOWNSPOUT/YARD
	EX. TREE		PROP. STORM SEWER
×	PROP. SANITARY STORM No.	===	PROP. SANITARY SEWER PROP. WATER MAIN
(x)	EX. STORM LABEL	•	PROP. GATE VALVE
(3)	PROP. STORM STRUCTURE No.	•	PROP. HYSRANT
U.S.	EX. STORM LABEL	A	PROP, HYDRANT NUMBER
(×)	PROP. GATE VALVE NUMBER		SILT FENCE

NOTE:
THE LOCATIONS OF ENSTING UNDERGROUND UTILITIES ARE SHOWN IN AN APPROXIMATE WAY ONLY AS DISCLOSED BY AVAILABLE UTILITY TO AN APPROXIMATE WAY ONLY AS DISCLOSED BY AVAILABLE UTILITY OF THE COMPACT OF THE STORY EXPENSES OF THE COMPACT OF THE STORY EXPENSES OF THE COMPACT OF THE STORY EXPENSES OF THE STORY

NOTE:

IN MAY 2013, THE APPLICANT HAD

TWO TEST PITS DUE TO DETERMINE

TWO TEST PITS DUE TO DETERMINE

12° CAS MAINS. THE EXISTING SOLS

ARE AS FOLLOW.

O"-6" DP. TOPSOR.

(TOMMER ROAD SUBRADE)

18°-8" OP. BROWN & BUEL CH

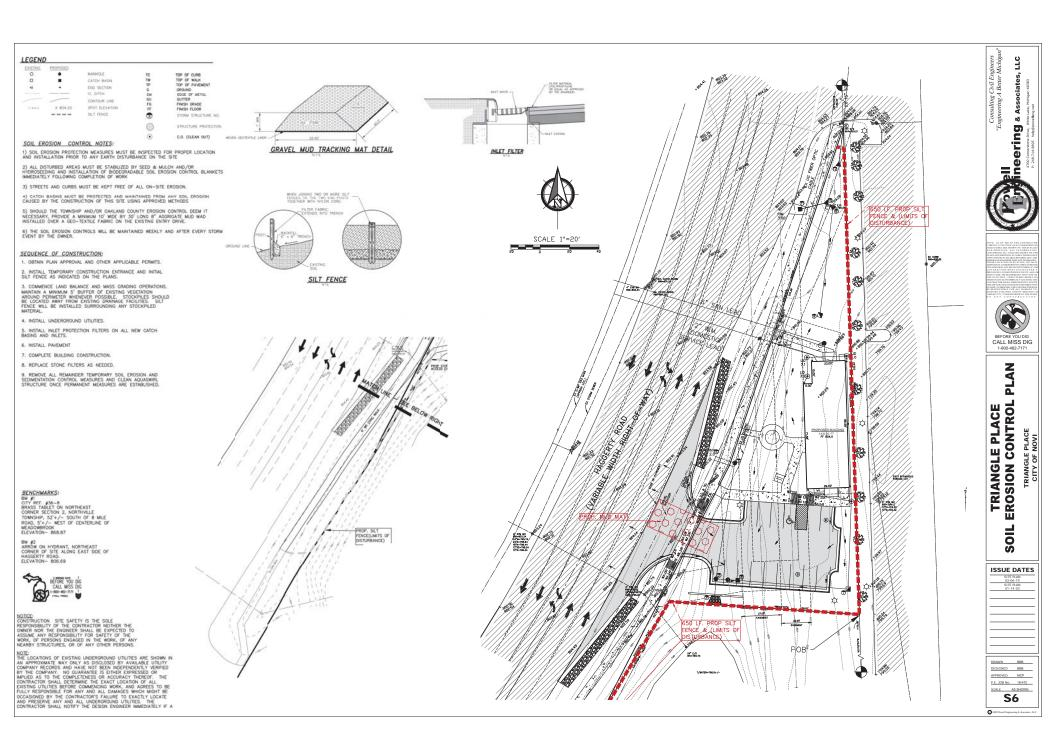
NO WATER ENCOUNTERED TO 8' DEPTH

BENCHMARKS: BM #] GITY REF. #36-8 BRASS TABLET ON NORTHEAST COMERS SECTION 2. NORTHFALE TOWNSBP, 52+/- SOUTH OF 8 MEE ROAD, 54-/- MEST OF CENTERLINE OF BENCHMARKS ASSESSED.

BM #2 ARROW ON HYDRANT, NORTHEAST CORNER OF SIZE ALONG EAST SIDE OF HAGGERTY ROAD. ELEVATION— 806.69

	LEGEND		
	EXISTING STORM EXISTING WATER MAIN EXISTING SASETMEY EXISTING GAS	pp 40,00	FINSH FLOOR PROP. DRAINAGE ARROW PROP. TOP OF PAVEMENT ELEV. PROP. TOP OF CARB ELEV.
	DK. CATCH BASIN	,CU 40.00	PROP. GUTTER ELEV.
0	EX. WAYHOLE	TW 40.00	PROP. TOP OF WALK ELEV.
D-	EK. END SECTION	40.00	PROP. SPOT ELEV.
	SET RON		PROP. CONTOUR
	EX. DUT WHE		PROP. CATCH BASIN
	EX. THEE LINE	790	PROP. YARD BASIN
0	FD. HIDN	-	PROP. MANHOLE
88	DK WALBOX		PROP. DND SECTION
-	EX. POWER POLE		PROF. DIS SECTION
	DL SON		PROP. DOWNSPOUT/YARD DRAIN PIPIN
	EX. TREE		PROP. STORM SEWER
	PROP. SANITARY STORM No.		PROP. SANTARY SEWER PROP. WATER MAIN
(x)	DK STORM LABOL	•	PROP. GATE VALVE
8088	PROP. STORM STRUCTURE No.	•	PROP. HYDRANT
U.S.	EX. STORW LABEL	A	PROP, HYDRANT NUMBER
(8)	PROP. GATE VALVE NUMBER		SULT FENCE THEE PROTECTION FENCE
Q.	EX. HYD.	1000 Bt 10	
Δ	PROP, DOWNSPOUTS		

O 2007



STORM WATER DETENTION CALCULATIONS PRE DEVELOPMENT RUNOFF COEFFICIENT CALCULATION

LAND USE	AREA (A)	RUNOFF COEFFICIENT (C
BLDG & WALKS	0.00	0.95
PAVEMENT & PARKING	0.00	0.95
OFF-SITE PAVEMENT	0.00	0.95
OPEN SPACE AREA	0.35	0.35
TOTAL AREA	0.35	

CALCULATE THE WEIGHTED RUNOFF COEFFICIENT:

C=SIM (A \times C) / A = $\{-0.00 \times 0.95 \}$ + $\{-0.00 \times 0.95 \}$ + $\{-0.00 \times 0.95 \}$ + $\{-0.35 \times 0.35 \}$

PRE-DEVELOPMENT SITE RUNDFF USING RATIONAL FORMULA Q=CIA WITH INITIAL TIME OF CONCENTRATION OF 15 MINUTES C=0.35 I=275/15+25 = 6.875 A= 0.35 AC Q100=C1'A=0.35 6.875 0.35 = 0.11 CFS
THE PRE-DEVELOPMENT SITE RUNOFF IS 0.11 CFS

POST DEVELOPMENT RUNOFF COFFFICIENT CALCULATION

LAND USE	AREA (A)	RUNOFF COEFFICIENT (C)
	(acres)	
BLDG & WALKS	0.07	0.95
PAVEMENT & PARKING	0.15	0.95
OFF-SITE PAVEMENT	0.03	0.95

OPEN SPACE AREA 0.10 0.35 TOTAL AREA

CALCULATE THE WEIGHTED RUNOFF COEFFICIENT

CHSUM (A x Q) / A	6	0.07	×	0.96	,	+	015× 096)+(0.03 ×	096)+(0.10 × 0.35
	П				П	0.36				
		0.76								

Qo = ((Qa)/(A)(Cr):	0.19	cfs/acre in	ingrett.
T = -25 + ((10312.5/Qo))0.5:	206.57	min.	
Storage Volume Required	t.		
Vs = (16500(T)/(T+25)) - 40Q o(T):	13129.68	cl/acre imp.
Vt = (V =)(A)(C r):	3,584	cf	
First Flush (Sedimenation	Basin)		

From table on the right choose an

Aquaswirl AS 2

Q = CIA = 0.78 * 1.6 * 0.35= 0.436 cfs

VOLUME PROVIDED

OLE TO THE LACK OF AVAILABLE LAND TO PROVIDE ABOVE GRADE STORAGE
AS A MORE EFFICIENT MILANS OF STORM WATER STORAGE DETERMINE THE
RISE IN ELEVATION IF STORM WATER STREATED AND THEN DISCHARGED INTO
THE PROVID TO THE SOUTH

From Oakland County GIS and shown in the attached areial the High Water of the pond is estimated at 790 with an area of 30,048 s q ft.

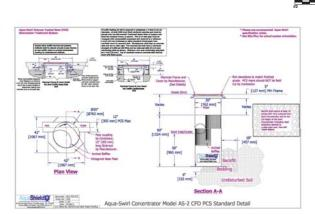
Change of Elevation of the Pond(100 yr) do to strom water from Triangle Place
3584 cult/ 33,049 s qfi= 0.1084 ft
Therefore meets storage requirements



NOTICE:
CONSTRUCTION SITE SAFETY IS THE SOLE RESPONSIBILITY OF THE CONTRACTOR NETHER THE RESPONSIBILITY OF THE ENGINEE SHALL BE EXPECTED TO ASSUME ANY RESPONSIBILITY FOR SAFETY OF THE WORK, OF PERSONS ENGAGES IN THE WORK, OF PERSONS CHORDES IN THE WORK, OF PERSONS CONTROLLED THE WORK OF ANY OF A

MOIE

THE LOCATIONS OF DISTING UNDERGROUND UTILITIES ARE SHOWN IN AN APPROXIMATE MAY NOT SECURED BY AVAILABLE UTILITY COMPANY RECEIPED AND HAVE NOT BEEN INDEPENDENTLY MERPIED BY THE COMPANY. NO GUARANTEE IS EITHER DOPRESSED OF MINUED AS TO THE COMPLETIONS OF ACCURACY THEREOF. THE MINUED AS TO THE COMPLETIONS OF ACCURACY THEREOF. THE DISTING UTILITIES BEFORE COMMENCING WORK, AND ADRESS TO BE FULLY RESPONSIBLE FOR ANY AND ALL DAMAGES WHICH MIGHT BE OCCASIONED BY THE CONTRACTOR'S FAULUE TO EXACTLY LOCATE AND PRESSIVE ANY AND ALL UNDERGROUND UTILITIES. THE CONTRACTOR SHALL NOTIFY THE DESIGN EVENTURE. THE CONTRACTOR SHALL NOTIFY THE DESIGN EVENTURE THE MINUTAL STATE OF THE SHAPE OF THE SHAP



Aqua-Swirl™ Sizing Chart (English)

Aqua-Swirt** Model	Swirl Chamber Diameter (ft.)	Stub-C Outer D	mum lut Pipe liameter n.)	Water Quality Treatment Flow (cs)	Oil/Debris Storage Capacity (gal)	Sediment Storage Capacity (ft ²)
AS-2	2.50	OLOBbie 8	12	11	37	10
AS-3	3.25	10	16	18	110	20
A5-4	4.25	12	18	32	190	32
AS-5	5.00	12	24	44	270	45
AS-6	6.00	14	30	6.3	390	65
AS-7	7.00	16	36	8.6	540	90
AS-8	8.00	18	42	11.2	710	115
AS-9	9.00	20	48	14.2	910	145
AS-10	10.0	22	54	17.5	1130	180
AS-12	12.0	24	48	25.2	1698	270
AS-XX	Custom	**		>26		

The Aqua-Swirt[™] Conveyance Flow Diversion (CFD) provides full treatment of the Yest flush.* While the peak design storm is diverted and channeled through the main conveyance pipe. Please refer to your local representative for more information.

() Many regulatory agencies are establishing "safer quality treatment flow rates" for their areas based on the initial incomment of pollutaris into the storm durings system. The treatment flow rate of the Aqua-Smirl" system is regimened to meet or exceed the Aqua-Smirl" system is regulated presented to meet or exceed the Jocal water quality treatment chemia. This "water quality treatment flow rate" typically represents approximately \$90% to \$9% of the Smirl annual rund" over the property of the property of the present of the property of the property

The design and orientation of the Aqua-Filter¹⁰¹ generally entails some degree of outdimization. For assistance in design and specific sizing using historical rainfal data, please refer to an AquaShiedi¹⁰¹ representa



City of Novi Landscape Specifications

Site Landscape Calculations

INTERIOR PARKING AREA LANDSCAPE REQUIREMENTS: (P)

- C: TOTAL SF OF LANDSCAPED ISLANDS: 362 (C=A+B) OR (362+0 = 362SF)
- D: REQUIRED CANOPY TREES IN PARKING LOT AREAS : 362 SF (C / 200)

- F. A MINIMUM OF ONE CANOPY TREE PER 35 LF OF PARKING LOT PERIMETER IS RECURED. (280 110) LF 35 4 Note: 110 lF is n existing utility easements, applicant requests a waiver tha length not be included in the calculation

R.O.W. STREET TREE REQUIREMENTS: (R)

HAGGERTY ROAD:

Note: 90 If is in existing utility easements, applicant requests a waiver that this length not be included in the calculation

TOTAL R.O.W. TREES REQUIRED: 7 (255+95-90)/35 TOTAL R.O.W. TREES PROVIDED: 7

GREENBELT REQUIRED LANDSCAPE: (G)

CANOPY / EVERGREEN TREES HAGGERTY ROAD:

165 LF NOT ADJ. TO PARKING / 40 = 3 TRES (255-90)/60 85 LF ADJACENT TO PARKING / 35 = 2 TRES

Note: 90 If is in existing utility easements, applicant requests a waiver that this length not be included in the calculation

TOTAL CANOPY / EVERGREEN TREES REQUIRED: 5 TOTAL CANOPY / EVERGREEN TREES PROVIDED: 5

SUB-CANOPY TREES
HAGGERTY ROAD:
228 LF NOT ADJ. TO PARKING / 40 - 6 TREES (318-90)/40
85 LF ADJACENT TO PARKING / 20 - 4 TREES

Note: 90 If is in existing utility easements, applicant requests a waiver that this length not be included in the calculation

TOTAL SUB-CANOPY TREES REQUIRED: 10 TOTAL SUB-CANOPY TREES PROVIDED: 10

BUILDING FOUNDATION REQUIRED LANDSCAPE:

City of Novi Maintenance Notes

MAINTENANCE OR REQUIRED PLANTINGS BY THE OWNER SHALL BE CARRIED OUT SO AS TO PRESENT A HEALTHY, NEAT AND ORDERLY APPEARANCE FREE FROM REFUSE AND DEBRIS.

ALL UNHEALTHY AND DEAD MATERIAL SHALL BE REPLACED WITHIN THREE MONTHS, OR THE NEXT APPROPRIATE PLANTINGS PRIOR, WHICHEVER OCCURS FIRST.

ALL LANDSCAPED AREAS SHALL BE PROVIDED AND AUTOMATIC IRRIGATION SYSTEM (SEE ATTACHED PLANS).

TREE STAKES, GUY WIRES AND TREE WRAP SHALL BE REMOVED AFTER ONE WINTER SEASON. PLANTINGS SHALL BE GUARANTEED FOR TWO (2) GROWING SEASONS AFTER DATE OF THE ACCEPTANCE OF INSTALLATION.

IF GRASS OR WEEDS EXCEED THE HEIGHT SPECIFIED IN CHAPTER 21 OF THE NOVI CODE OF ORDINANCES, OR IF SHRUBS ARE ALLOWED TO OBSTRUCT VISION ACROSS ANY PORTION OF THE SLAMO, ADD THE RESPONSIBLE PARTY IS LUMWILLIAD TO RECTUP! THE PROGREM THE CITY WILL ABART SUCH VIOLATIONS AND SHALL ACCESS THE COST OF SUCH ABARTEMENT MEASURES IN ITEM MANUER PROPOSED BY THE CEVILOR RAID APPROVED BY THE CITY IN

City of Novi Standard Notes

ALL LANDSCAPE MATERIALS, INSTALLATION, AND MAINTENANCE SHALL COMPLY W/ SECTION 5.5

ALL PLANT MATERIAL SHALL BE LOCALLY GROWN OR OF THIS NORTH MIDWEST AMERICAN REGION AND CONFORM TO THE CURRENT AAN STANDARDS. USE NO.1 GRADE PLANT MATERIAL.

PLANTING PERIOD SHALL BE: NO EARLIER THAN MARCH 15 AND NO LATER NOV. 15 ANTICIPATED: 2019-2020

ALL PLANT MATERIAL SHALL BE MAINTAINED IN A HEALTHY GROWING COMBION HER OF WIEDS AND DEBES WIN ON CLEIR MAINTON FOR WEED CONTROL FIRE MORE DIRECT, AND AD MOLECTS HE STEAMSMENT FOR THE CONTROL FIRE MORE DIRECT, AND AD MOLECTS HE STEAMSMENT FOR THE CONTROL FIRE MORE DIRECT, AND ADMINISTRATION FOR THE MORE THAN THE MORE PLANTINGS BY THE CITY OF NOW, REPLACEDIMEN OF ANY FALING FLANT MATERIAL NUCLEUR FIRE MOY CONTROL FIRE MOY CONTROL FOR THE MOY CONTROL SHALL SHALL BE REPLACED WINNER HER MOY CONTROL OF THE HELD GROWING STARCH.

ALL LANDSCAPE AREAS SHALL BE IRRIGATED BY AN AUTOMATIC IRRIGATION

ALL TREE WRAP, STAKES AND GUY WIRES SHALL BE REMOVED AFTER ONE WINTER SEASON.

NO PLANTINGS GREATER THAN 12" HIGH SHALL BE PLANTED WITHIN TEN (10) FEET OF FIRE HYDRANTS. PLANT MATERIAL SHALL NOT BLOCK VISIBILITY OF HYDRANT.

ANY AND ALL SUBSTITUTIONS OR DEVIATIONS SHALL BE APPROVED IN WRITING BY THE CITY PRIOR TO INSTALLATION.

NATURAL COLOR, FINELY SHREDDED HARDWOOD BARK-SEE PLANTING DETAILS FOR DEPTH.

NO PLANT MATERIAL SHALL BE PLANTED WITHIN 4 FEET OF THE PROPERTY LINE

Note Key:

- PROPOSED ASPHALT PARKING LOT, SEE CIVIL ENGINEERING DRAWINGS
- PROPOSED DUMPSTER ENCLOSURE, SEE
 ARCHITECTURAL DRAWINGS
- PROPOSED TRANSFORMER PAD, SEE TYPICAL CITY
 OF MOVED TABLE
- (6) EXISTING TREES TO REMAIN
- (6) PROPOSED CONCRETE SIDEWALK, TYPICAL
- (8) EXISTING LIQUID PETROLEUM PIPELINES

PLANT SCHEDULE

TREE	15				_			_		_	
att	2196	BOTANICAL NAME	COMMON NAME	100	SPACING	ROOT	COMMENTS		UNIT		TOTAL
-	All	Acer rubsum	First Mapie	2.1" cat.	as shown	040	Degle stought hurs.	1	400.00	1	- 0
- 3	CK	Corner towns Milkywey!	Milliyeery Nouna Depress?	716	as shown	849	Single straight hunk	1	250.00	1	.79
6	PG	Pices glace	White Sprince	F-9"14.	an shean	DAR	Unoheared, branched to govural		525.00		1.62
7	AL.	Amelianchier larvis	Downy Stanicationy	67'M.	as shows	848	Minimum 5 storm	3	250.00		1.79
1	LT	Limitation draw hallythree	Talg Tee	2.5° cst.	dis shown	DAD	Timple straight trunk		125.00	1	2.21
	CEL	Quernas bicaler	Swarp White out	2.5" cal.	as shown	DAS	Tiesple straight havin		325.00	1	1.50
	TA.	Tita amentana Nedmond	Findment American Basement	2.5" cat	as shown	640	Single stoogs turk		225.00	1	1,62
SHR	195										
13	10	Tanata in Desafarray	Denue Year	24"14.	as shown	040		т	90.00	т	- 60
210	WE	Wegela I Time Work	Fine Wine Weigela	40	as shown	cord	West resident		10.00	1	1.50
.14	TH.	Tarus em Nickos	Hicks Yes	36" NL	as shown	BAB	Tires to Heelige		50.00		70
	MP	Myrsia permylansia	Nothern Baylerry	42° NL	as shown	848			50.00	1	2.29
21	VT	Vidoanium tribatum	Highlanh Crarberry	30" N.	as shown	649			58.00		1.06

i	Ji	Jungenia I. Netz Columnar	Hetz Gelannar Amper	TH	as shown	848	Ton to risige at if	i	10.00	ì.	400.00	
PER	ENNIA	LS										
37	167	Holda Francee'	Francee Hosta	#1	3f ec.	cust	Well respect	-	15.00	т	165.90	1
4	PV	Parecure v. Yeany Metal	Here Metal Swhiftgrave	80	an shown	1394	Wed rested		15:00	1	60:00	
18	W	Rudieckia f. 'Coldsture'	Diack-eyed Supan	#1	18" 0.0.	1000	Well rooted	. 1	15.00	5	279.00	
39	14.	Hererocalis 'Little Chapette'	Lette Grapette Daylily	81	Wes.	cont	Web rooted		15 00	1	585.00	3.2
n	CA	Double Shreided Hardwood Mulch						1	35.00	1	875.00	95.
						1280	Impator extrase Herbody Burgans Soc (IVI)	,	6.00	1	4,000.00 7,060.00	14.

·

 DECIDUOUS CANOPY TREE, SEE TYPICAL CITY OF NOVI PLANTING DETAILS EVERGREEN TREE, SEE TYPICAL CITY OF NOVI PLANTING DETAILS ORNAMENTAL TREE, SEE TYPICAL CITY OF NOVI PLANTING DETAILS SHRUB AND PERENNIAL PLANTING, SEE TYPICAL CITY OF NOVI PLANTING DETAILS 7 Det 1, 200 Med 1, 20 (14) SNOW STORAGE AREA (15) CLEAR VISION TRIANGLE HAGGERIV ROAD

8-

(a)



	Issued For:
02.21.2019	Revised Preliminary SPR
07.22.2019	Revised Per City
12.11.2019	Revision

TRIANGLE PLACE Novi. Michigan

Trowbridge Companies 2617 Beacon Hill Drive Auburn Hills, MI 48326

ZONED: FARMINGTON HILLS COMMERCIAL

Landscape Plan

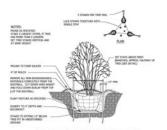




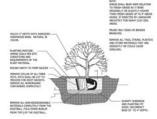
Drawn:	JG
Checked:	JG
Date:	02.12.2018
Scole:	1" = 20'-0"

19.007 L-1

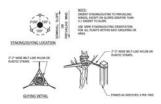





MULTI-STEM TREE PLANTING DETAIL



SHRUB PLANTING DETAIL

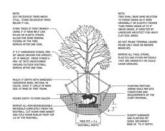


TREE STAKING DETAIL

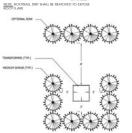


EVERGREEN TREE PLANTING DETAIL

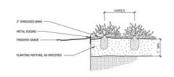
CITY OF NOVI LANDSCAPE NOTES:



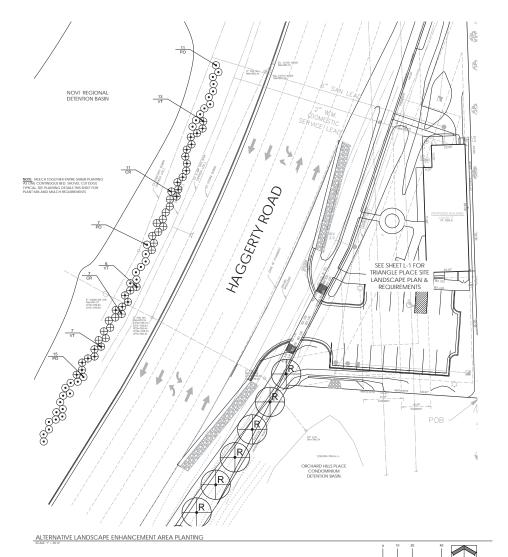
DECIDUOUS TREE PLANTING DETAIL



TRANSFORMER SCREENING DETAIL



PERENNIAL PLANTING DETAIL



PL	ANT	SCHEDULE									
SHR	UBS										
24	. 17	Vilumen blidgen	Highbush Cherbarry	30° M.	as shown	848		1	56.00	1	1,300.00
33	PO	Physiciagus spolition	Nindat	30°N.	as shown	196	Well rested	- 1	50:00		1.650.00
18	CN	Contus rocemena	Gray Dopword	30" 14:	as shown	040	Well rested	- 1	50.00		900.00
						Labeliance Co.	of Endougle - All Planting	Line		1	5.885.00



TRIANGLE PLACE Novi, Michigan

Trowbridge Companies 2617 Beacon Hill Drive Auburn Hills, MI 48326

Landscape Plan and Details

NOT FOR CONSTRUCTION



02.12.2018 As Noted

19.007

L-2



Triangle Medical Commercial Building

Novi, MI

Drav	wing Schedule	Issued	Issued	Issued	Issued	Issued	Issued
		PERMIT					
SP-1	Title Sheet	07-21-09					
A-1	Foundation Plan	07-21-09				1	
A-2	Floor Plan	07-21-09					
A-3	Elevations	07-21-09					
A-4	Elevations	07-21-09					
A-5	Wall Section & Details	07-21-09					
A-6	Wall Section & Details	07-21-09					
E-1	Electrical Plan	07-21-09					
	<u> </u>						

NOTE: PROVIDE TACTILE SIGN STATING EXIT COMPLYING WITH ICC A117.1 ADJACENT TO EACH EXIT DOOR

CODE INFORMATION - MICHIGAN BUILDING CODE

DRAWINGS COMPLY WITH THE MICHIGAN BUILDING CODE.

MICHANICAL, INTERNATIONAL FUSE GAS B FLUMBING CODES AND

MICHIGAN ELECTRICAL CODE NEC WI PART 8 STATE-AMENIMENTS.

MICHIGAN BARRIER FREE (COZASIA 117.1. MICHIGAN LIMIFORM ENERGY

CODE RULES PART 10 WITH ANSIASHRAEMESNA STANDARD 90.1

MITERNATIONAL FINE CODE

CONSTRUCTION TYPE: VB

CUPANT LOAD BY CODE: BUSINESS 2,575 SF /100 SF/PERS.

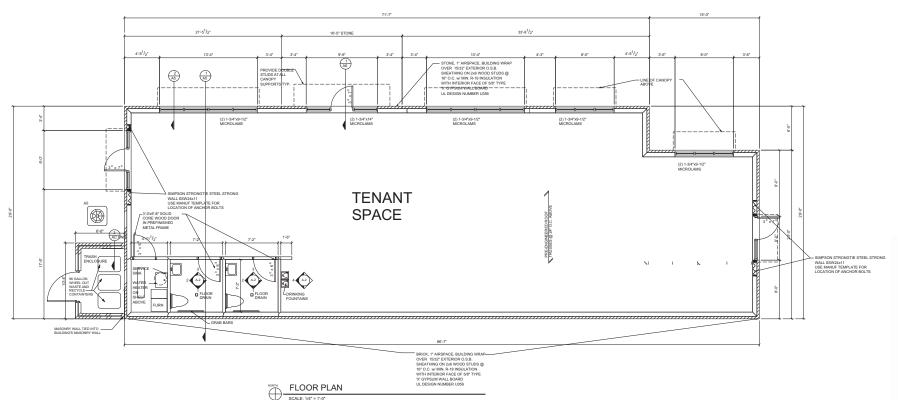
TWO MEANS OF EGRESS PROVIDED

THE INTERIOR WALLAND CEILING FINISHES WILL COMPLY WITH SECTION 803.5 (CLASS & FOR CORRIDORS, CLASS C FOR ROOMS AND ENCLOSED SPACES.)

THE INTERIOR IS OF COMPLINED WILL COMPLY WITH SECTION 8M









Muturer Corner Asso 4551 Delectors Copel Reput Oak, MI 48072 549.049.4000 years 549.049.7200 laus.

Trilium

Companies, Inc.

FREE PROSPECTOR COMMISSION OF SECTION

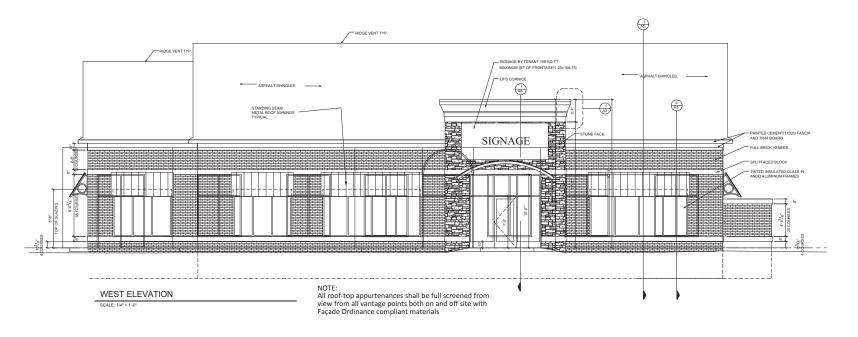
People Title Tenant Space

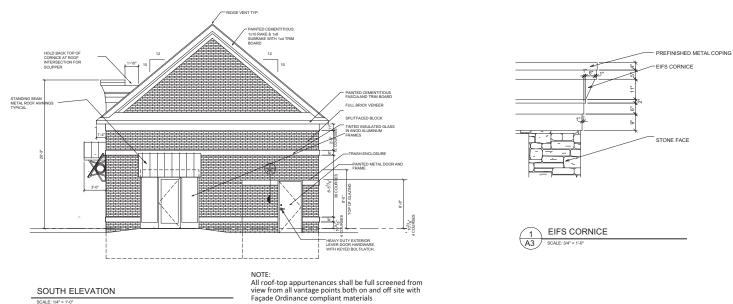
Happywith Phonoi Hone, MI

FLOOR PLAN

Project Number (1742) Draw by A33 (hosball by Approved by Date: 01-10-bit month

A-2





MCA

Motorer Coming Assumition, Str. 4021 Delevers, Coupt Impel Oak, M. 48072 348.048.4000 veins 548.049.7300 tape.

www.missen-garden.com

of 2011.

Introduction Associates for the control of the control o

has been all the services and the last services and the services are services as the services are services are services as the services are services are

Trilium

Companies, Inc.

Tenant Space

WEST & SOUTH ELEVATIONS

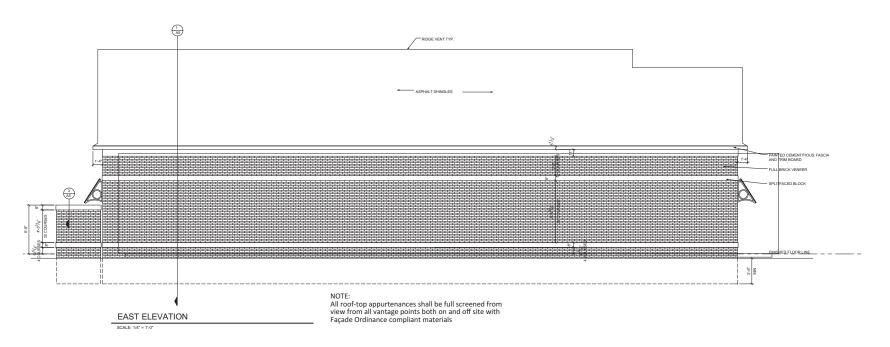
Drawn By: A1M (Decised By: Approved By: Date: 01-10405

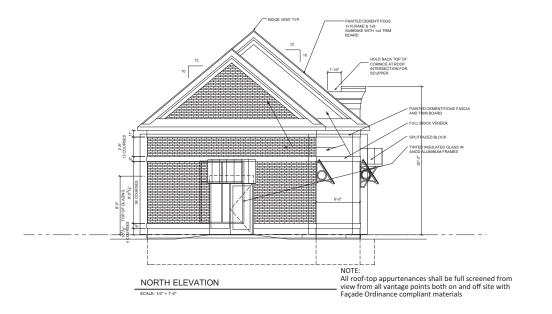
Service Service &

White A Million

A-3

THE #10 (00010,00010)







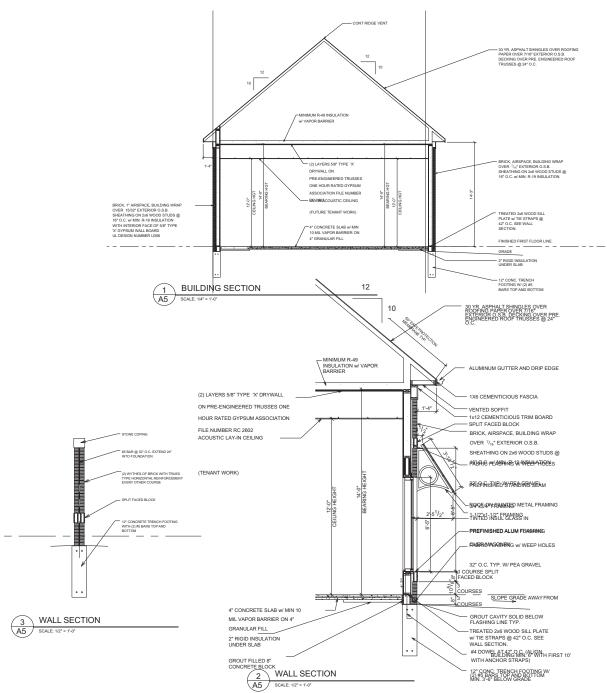
549.549.4000 versus 549.549.7200 taus.

Gent Trillium

Companies, Inc.

People Title. Tenant Space Happywelly Phonoi Those, MR

EAST & NORTH ELEVATIONS





Mutuser/Corden Assessed 4521 Delectors Court Reput Oats, MI 48072 248-249-4000 seion 248-249-7000 tape.

www.fridaece-garden.ecm

Gegenhafts

A rea of Place districtly in Equation or the Place for the original process Placeton has requiright by a service to be also belong

I be self some the thought

Trillium

Companies, Inc.

Tenant Space

Happyorty Phasel Hosp., MR

Short Title

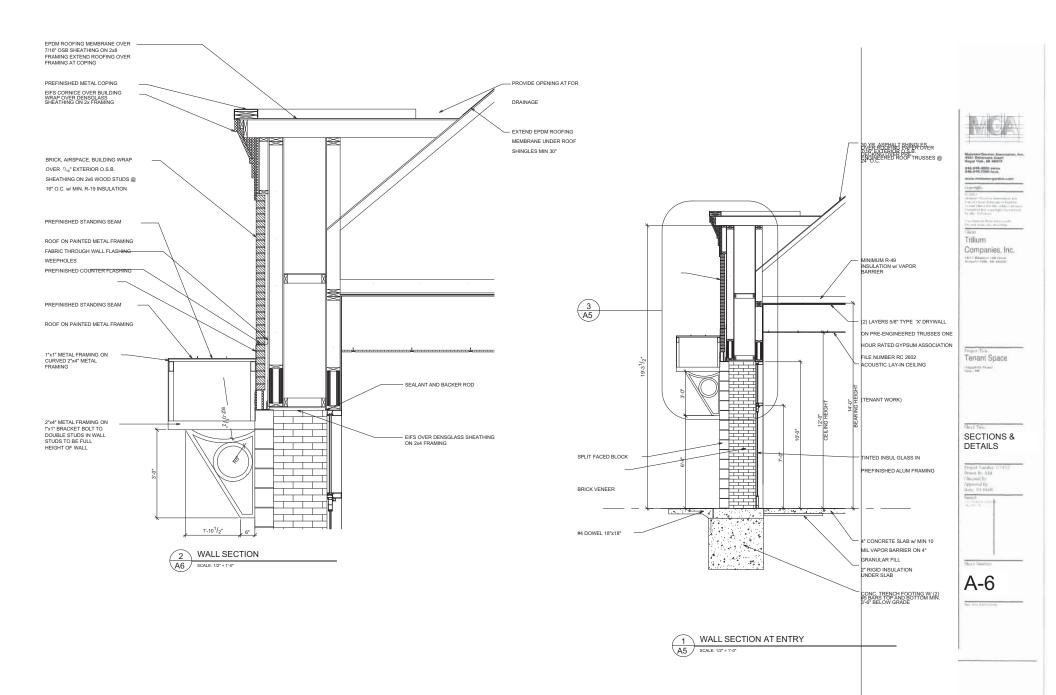
SECTIONS & DETAILS

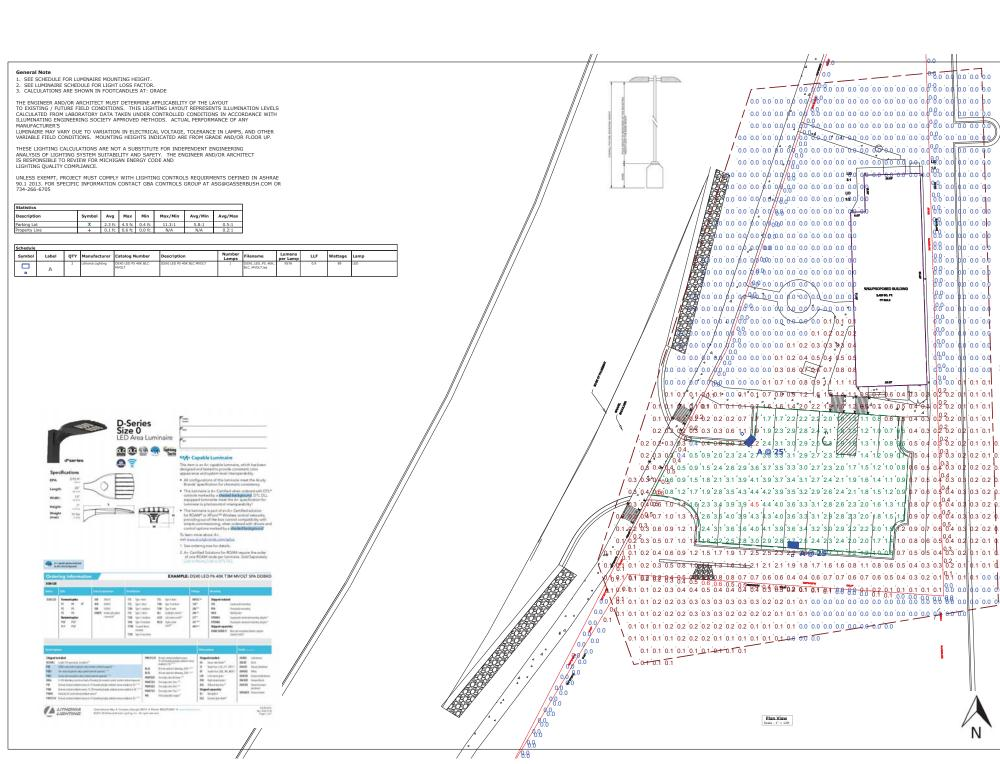
Proport Samber (17452) Drawn By, Allif (Michael By Approved By Dong (114048)

Name of Street

A-5

Tio #10 (0010,0010)





GB≜

rawing No. 13-14857-V7 1 of 1

TRIANGLE PLACE



SHINGLES OWENS CORNING TRUE DEF - PACIFIC WAVE

CORNICE FYPON OR EQUAL

TRIM PAINT


AWNINGS STANDING SEAM


WINDOWS GLAZING – BRONZE FRAME – ANOD ALUM BRONZE

BRICK MERIDIAN GRAND HAVEN

TRIM
INDIANA LIMESTONE
BUFF

STONE SHOULDICE ESTATE HAMPTON





PLANNED REZONING OVERLAY (PRO) AGREEMENT MORGAN PLACE

AGREEMENT, by and between A.C.R. INVESTMENTS, LLC a Michigan limited liability company, whose address is 2617 Beacon Hill Dr., Auburn Hills, MI 48326 ("**Applicant**") and the City of Novi, 45175 Ten Mile Road, Novi, MI 48375-3024 ("**City**").

RECITATIONS:

- A. Applicant is the owner and developer of an approximately 0.48-acre parcel of property located on the east side of Haggerty Road, north of Eight Mile, herein known as the "Land" or the "Development" and described on **Exhibit A**, attached and incorporated herein.
- B. For purposes of improving and using the Land for a 2,420 square foot single story building, the Applicant has petitioned the City for an amendment of the Zoning Ordinance, as amended, so as to reclassify the 0.48 acre parcel from FS (Freeway Service) to B-3 (General Business). The FS classification shall be referred to as the "Existing Classification" and B-3 shall be referred to as the "Proposed Classification."
- C. The Proposed Classification would provide the Applicant with certain material development options not available under the Existing Classification, and would be a distinct and material benefit and advantage to the Applicant.
- D. The City has reviewed and approved the Applicant's proposed petition to amend the zoning district classification of the Land from the Existing Classification to the Proposed Classification under the terms of the Planned Rezoning Overlay (PRO) provisions of the City's Zoning Ordinance, and has reviewed the Applicant's proposed PRO Plan, attached hereto and incorporated herein as **Exhibit B** (the "PRO Plan"). The PRO Plan is a conceptual or illustrative plan for the potential development of the Land under the Proposed Classification, and not an approval to construct the proposed improvements shown thereon, as any development on the Property will require final site plan approval from the City as provided by this Agreement.
- E. The City has further reviewed the proposed PRO conditions offered or accepted by the Applicant. The City has further reviewed both (i) the requested deviations as contained in this Agreement (the "Deviations") from the strict terms of the City's

Zoning Ordinance and other land use ordinances and regulations (collectively, the "City Ordinances") and (ii) the proposed PRO Conditions (as defined in Paragraph G(iii) below) offered or accepted by Developer, and has concluded the following: (1) that the proposed PRO Plan constitutes an overall public benefit that outweighs the Deviations to the City Ordinances; (2) that a determination not to approve the Deviations would impede an enhancement of the Development that is in the public interest; and (3) that approving the Deviations would be consistent with the City's Master Plan and compatible with the surrounding area. Without the PRO Conditions as set forth herein and Developer's (and/or its successors' and assigns') continuing obligations to comply with the terms of this Agreement, however, the City would not have approved the rezoning to the Proposed Classification or the Deviations.

- F. Applicant desires to proceed with obtaining the site plan and engineering approval and the issuance of permits required to develop the Land in accordance with the approved PRO Plan (collectively, the "Development"). The City desires to ensure that all of the land that is depicted on the PRO Plan is developed in accordance with, and used only for the specific uses permitted by, this Agreement, the related documents and undertakings of Developer, and all applicable laws, City Ordinances, regulations, and standards of the City and other regulatory bodies. This Agreement will govern the development of the Land and is to be recorded with the Register of Deeds for the County of Oakland following execution by the parties.
- G. As an integral part of the Applicant's request to the City for rezoning to the Proposed Classification, Developer agrees to develop and construct the sanitary sewer, storm water sewer system, utilities, roads, municipal water system, sidewalks, and other infrastructure necessary to develop and use the Land in conformance with the following undertakings and forbearances by Developer (such undertakings and forbearances hereafter referred to as the "Undertakings"): "Undertakings"):
 - i. <u>Uses Permitted</u>. Applicant shall develop and use the Land solely for the construction of one single story building to be used in accordance with the list of restricted uses provided for the Property as set forth in Paragraph iii.d below. Applicant shall forbear from developing and/or using the Land in any manner other than as authorized and/or limited by this Agreement.
 - develop the Land in accordance with all applicable laws and regulations, and with all applicable ordinances, including all applicable setback requirements of the Zoning Ordinance with respect to the Proposed Classification, except as expressly authorized herein or as shown on the PRO Plan. The PRO Plan is acknowledged by both the City and Applicant to be a conceptual plan for the purpose of depicting the general area contemplated for development. Some deviations from the provisions of the City's ordinances, rules, or regulations that are depicted in the PRO Plan

are approved by virtue of this Agreement; however, except as to such specific deviations enumerated herein, the Applicant's right to develop the single story building under the requirements of the Proposed Classification shall be subject to and in accordance with all applications, reviews, approvals, permits, and authorizations required under applicable laws, ordinances, and regulations, including, but not limited to, site plan approval, storm water management plan approval, façade approval, landscape approval, and engineering plan approval, except as expressly provided in this Agreement. In addition to any other ordinance requirements, Applicant shall comply with all applicable ordinances for storm water and soil erosion requirements and measures throughout the site during the design and construction phases, and subsequent use, of the development contemplated in the Proposed Classification.

- iii.. **PRO Conditions**. In consideration of the rezoning and approval of the Concept Plan, the following PRO Conditions shall apply to the Land and/or be undertaken by Applicant:
 - a. Installation of sidewalk along Haggerty Road in front of the detention basin immediately south of the subject site, to connect right-of-way sidewalk improvements for this development with those existing in front of 21090 Haggerty Road (approximately 190 linear feet). The sidewalk shall be completed no later than prior to receiving any certificate of occupancy. Applicant shall be responsible for all costs associated with the completion of the sidewalk as set forth herein, in accordance with the final approved site plan, and all applicable laws and ordinances. Applicant shall be responsible for the acquisitions of any and all easements and permits necessary to complete the sidewalk. The estimated cost of completing the sidewalk as set forth herein is \$45,034.35. The City shall collect a financial guarantee for the off-site sidewalk to be held in accordance with Chapter 26.5 of the City of Novi Code of Ordinances.
 - b. Planting of native shrubs along the right-of-way in front of the detention ponds to the south of the subject site and on the opposite side of Haggerty Road in accordance with the final approved Landscape Plan and all applicable laws and ordinances. The plantings shall be installed prior to any certificate of occupancy; The City shall collect a financial guarantee for the off-site plantings to be held in accordance with Chapter 26.5 of the City of Novi Code of Ordinances.
 - c. Construction of a pedestrian connection and landscaped seating feature located in front of the building, providing an additional pedestrian amenity to the area in accordance with the final approved site plan, the Landscape Plan and all applicable laws and ordinances. This on-site amenity shall be completed prior to any certificate of occupancy.

- d. Limitation in the form of the following list of uses **not** permitted on the property, unless otherwise approved by the City of Novi with a finding that adequate parking and loading area is available:
 - 1. Retail business and retail business service uses;
 - 2. Off-street parking lots;
 - 3. Restaurants having the character of a drive in or having a drive-through window;
 - 4. Theaters, assembly halls, concert halls, museums or similar places of assembly;
 - 5. Business schools and colleges or private schools operated for profit;
 - 6. Day Care Centers and Adult Day Care Centers;
 - 7. Private clubs, fraternal organizations, and lodge halls;
 - 8. Hotels and motels;
 - 9. Mortuary establishments;
 - 10. Auto wash;
 - 11. Bus passenger stations;
 - 12. New and used car salesroom, showroom, or office
 - 13. Tattoo parlors;
 - 14. Outdoor space for sale of new or used automobiles, campers, recreation vehicles, mobile homes, or rental of trailers or automobiles:
 - 15. Businesses in the character of a drive-in or open front store;
 - 16. Plant materials nursery for the retail sale of plant materials and sales of lawn furniture, playground equipment and garden supplies;
 - 17. Public or private indoor recreational facilities;
 - 18. Mini-lube or quick oil change establishments;
 - 19. Gasoline service station and automobile repair; and
 - 20. Microbrewery or brew-pub.
- iv. **Performance Guarantees.** The City shall require Developer to provide performance and financial guarantees for the completion of the improvements, including, without limitation, sidewalk improvements as set forth above, right-of-way improvements, site amenities, and landscaping and tree planting activities. Such financial guarantees shall cover the site improvements as determined by the City in accordance with applicable City Ordinances and customary practice. Such financial guarantees may include cash deposits or letters of credit as allowed by the current provisions of the City's Code of Ordinances as determined by the City. Deposit and administration of financial guarantees shall be subject to the requirements and conditions of Chapter 26.5 of the City of Novi Code and any other related rules or regulations. Any deviations or requests for relief from this provision shall be considered by City Council as a deviation from Chapter 26.5, and will not require an amendment to the PRO Agreement or PRO Plan if approved by the City Council.

- v. <u>Compliance with Laws</u>. The development and use of the Land shall be in accordance with all applicable laws, ordinances, and regulations, including all applicable setback requirements of the Zoning Ordinance under the Proposed Classification, except as expressly authorized herein, and all storm water and soil erosion requirements and measures, both throughout the site during the design and construction phases of the Development and during the subsequent use of the Land as contemplated in this Agreement.
- vi. Other City Authority. Nothing in this Agreement shall prevent the City from exercising its regulatory and other authority with respect to the Overall Land and the Development in a manner consistent with the PRO Plan and this Agreement.
- vii. Application Fees; Connection Fees. Applicant shall be responsible to pay all application and review fees as and when required under the City Ordinances, including but not limited to planning, engineering, legal, and any consultant fees in connection with the review and approval of the Development. Such amounts shall be due upon invoice, and failure to pay amounts owed shall entitle the City to cease review, approval, and/or issuance of permits. In addition, Applicant shall pay all required water and sewer connection and tap charges and fees, without reduction, as provided in the City Ordinances as and when required.
- viii. Property Maintenance Obligations. Applicant agrees, at its expense, to operate, maintain, repair, manage, and improve the entire Development site during buildout of the development. Applicant shall be responsible to preserve and maintain the open space, storm water drainage facilities, paving, sidewalks and pathways, pond, and any and all areas disturbed in connection with the Development to ensure that the same continue to function as intended, and are stabilized, and meet all standards of applicable laws and ordinances for property maintenance, including, but not limited to regular snow and ice removal. Applicant shall establish a regular and systematic program of maintenance for the development to ensure that the physical condition and intended function of such areas and facilities shall be perpetually preserved and maintained.

Notwithstanding any other remedies in this Agreement, in the event that Applicant shall at any time fail to carry out the responsibilities above, and/or in the event of a failure to preserve and/or maintain such areas or facilities in reasonable order and condition, the City may serve written notice upon Applicant setting forth the deficiencies in maintenance and/or preservation. Notice shall also set forth a demand that the deficiencies be cured within a stated reasonable time period, and the date, time, and place of the hearing before the City Council, or such other Council, body, or official delegated by the City Council, for the purpose of allowing Applicant) to be heard as

to why the City should not proceed with the maintenance and/or preservation which has not been undertaken.

At the hearing, the time for curing the deficiencies and the hearing itself may be extended and/or continued to a date certain. If, following the hearing, the City Council or other body or official designated to conduct the hearing determines that the required maintenance and/or preservation have not been undertaken within the time specified in the notice, the City shall have the power and authority, but not the obligation, to enter upon the Property, or cause its agents or contractors to enter upon the property, and perform such maintenance and/or preservation as reasonably found by the City to be appropriate. The cost and expense of making and financing such maintenance and/or preservation, including the cost of notices by the City and reasonable legal fees incurred by the City, plus an administrative fee in the amount of 25% of the total of all costs and expenses incurred, shall be paid by Applicant and such amount shall constitute a lien on the Property.

The City may require the payment of such monies prior to the commencement of work. If such costs and expenses have not been paid within 30 days of a billing to the Applicant, all unpaid amounts may be placed on the delinquent tax roll of the City, and shall accrue interest and penalties, and be collected as, and deemed delinquent real property taxes, according to the laws made and provided for the collection of delinquent real property taxes. In the discretion of the City, such costs and expenses may be collected by suit initiated against Applicant, and, in such event, the Applicant shall pay all court costs and reasonable attorney fees incurred by the City in connection with such suit.

- ix. <u>Staff and Consultant Review Letters</u>. Applicant shall comply with all conditions listed in the staff and consultant review letters not inconsistent with the terms of this Agreement.
- x. <u>Applicant Representations</u>. Applicant hereby makes the following acknowledgments, representations, and warranties to City, which representations and warranties shall be true and correct as of the date hereof:
 - (a.) Applicant is duly organized and validly existing, in good standing under the laws of the State of Michigan, authorized to do business under the laws of the State of Michigan and has all requisite power and authority to own and operate its assets and properties, to carry on its business as now being conducted, and to enter into and perform the terms of this Agreement. Applicant has provided City with an accurate and complete copy of its Articles of Organization and Certificate of Good Standing in effect as of the date of this Agreement ("Organizational Documents"), and agrees to provide accurate and complete copies of any revisions or modifications to the Organizational Documents.

- (b.) Applicant has no notice of and there is no pending litigation, administrative action or examination, claim or demand before any court or any federal, state or municipal governmental department, commission, board, bureau, agency or instrumentality thereof which would affect Applicant or its principals from carrying out the covenants and promises made herein.
- (c.) Applicant is financially able to complete the Development.
- (d.) Applicant shall construct all improvements for the Development in a good and workmanlike manner employing quality contractor(s), construction manager(s), and other professional possessing the requisite experience and competency to construct such improvements.

NOW, THEREFORE, IT IS AGREED AS FOLLOWS:

- 1. <u>Developer Obligations</u>. Upon execution of this Agreement by the parties:
 - a. The Land shall be developed only in accordance with the Undertakings, the PRO Plan, the PRO Conditions, Legal Requirements, City Ordinances (as amended), and this Agreement (collectively, the "**PRO Documents**");
 - b. Applicant shall comply with the PRO Documents;
 - c. Applicant shall forbear from acting in a manner inconsistent with the PRO Documents;
 - d. Applicant shall complete all actions necessary to carry out all of the obligations in the PRO Documents.
- 2. <u>Authorized Deviations</u>. The following deviations from the standards of the Zoning Ordinance are hereby authorized pursuant to §3402.D.1.c of the City's Zoning Ordinance:
 - a. Landscape deviation from Section 5.5.3.C.(3) Chart footnote for lack of three perimeter parking lot trees, because underground utility easements occupy 90 linear feet of parking lot perimeter;
 - b. Landscape deviation from Section 5.5.3.B.ii and iii for underage of greenbelt plantings by two large evergreen or canopy trees and three subcanopy trees, because the trees cannot be planted within the 90 linear feet of gas pipeline easements;
 - c. Landscape deviation from Section 5.5.3.B.ii and iii for lack of berm along Haggerty Road, due to the unusual shape of the site;

- d. Planning deviation from Section 5.3.13 for not meeting the minimum distance requirement between the parking from the street Right of Way. A minimum of 25 feet is required, varied widths from 16 feet to 20 feet proposed, because of the shape of the lot and less traffic is expected in and out the site;
- e. A Section 9 waiver for an overage of Asphalt shingles on the west and east facades (25% maximum allowed, 48% on west and 46% on east proposed), because the proposed elevations meet the intent of the façade ordinance;
- f. Planning deviation from Section 3.1.12.D for not meeting the minimum required rear yard building setback (minimum of 20 feet is required, four feet is proposed), as the proposed building location is limited by the existing gas line easement on the site;
- g. Planning deviation from Section 3.1.12.D for not meeting the minimum required front yard parking setback (minimum of 20 feet is required, ten feet is proposed), due to the unusual shape of the lot;
- h. Planning deviation from Section 5.4.2 for lack of required loading zone, because the uses permitted on the site are restricted to those that would not require a loading zone; and
- i. Planning deviation from Section 4.19.2.F for allowing the dumpster in the interior side yard in lieu of required rear yard, as the applicant has committed to schedule trash pick-up services so as not to interfere with site operations or traffic along Haggerty Road.
- 3. **Revocation of Rights.** In the event Developer attempts to or proceeds with actions to complete improvement of the Land in any manner other than as described herein and shown on Exhibit B, the City shall be authorized to revoke all outstanding building permits and certificates of occupancy issued for such building and use.
- 4. Modifications; Required Amendments. Minor modifications to the approved PRO Plan may be approved administratively if the Zoning Ordinance (interpreted as though the approved PRO Plan is an approved site plan for purposes of this Paragraph only) would otherwise allow an administrative site plan review and approval, so long as the City Planner determines that the modifications (i) are minor, (ii) do not deviate from the general intent of the PRO Plan, and (iii) do not result in increased impacts on the surrounding development and existing infrastructure. The Planning Commission shall also be permitted to authorize amendments to the PRO Plan in its review of the site plans for the Development, with regard to parking-related, landscaping-related, and façade-related requirements, provided it would otherwise have that authority under the Zoning Ordinance. The following changes shall be permitted to be approved administratively as long as additional deviations are not required and associated

City Ordinance requirements can be met: (a) internal minor rearrangement of drive aisles as long as access and circulation are not adversely affected; (b) internal minor rearrangement of parking spaces as long as parking needs are not adversely affected; and (c) changes in floor plans which do not alter the character of the Development or its use.;

5. General Provisions:

- a. The Zoning Board of Appeals (the "ZBA") shall have no jurisdiction over the Land or the application of this Agreement until after site plan approval and construction of the Development as approved therein. In no event shall the ZBA be permitted to vary any terms or conditions of this Agreement.
- b. Except as may be specifically modified by this Agreement, the City Code and all applicable regulations of the City shall apply to the Land. A violation of the City Code by Applicant and/or any successor owners or occupants with respect to the Land shall be deemed a breach of this Agreement, as well as a violation of the City Code.
- A breach of this Agreement shall constitute a nuisance per se, which shall be abated. c. Applicant and the City therefore agree that, in the event of a breach of this Agreement by Applicant, the City, in addition to any other relief to which it may be entitled at law or in equity, or any other provisions of this Agreement, shall be entitled under this Agreement to relief in the form of specific performance (for site improvements and infrastructure determined necessary by the City to service the buildings constructed and to otherwise satisfy the PRO Conditions for the public benefit, but not for purposes of construction, except as to construction of the buildings, unless construction of a building has commenced) and an order of the court requiring abatement of the nuisance per se. In the event of a breach of this Agreement, the City may notify Applicant of the occurrence of the breach and issue a written notice requiring the breach be cured within thirty (30) days; provided, however, that if the breach, by its nature, cannot be cured within thirty (30) days, Applicant shall not be in the breach hereunder if Applicant commences the cure within the thirty (30) day period and diligently pursues the cure to completion. Failure to comply with such notice shall, in addition to any other relief to which the City may be entitled in equity or at law, render Applicant liable to the City in any suit for enforcement for actual costs incurred by the City including, but not limited to, reasonable attorneys' fees, expert witness fees and the like.
- d. This Agreement may not be amended except in writing signed by the parties and recorded in the same manner as this Agreement. In the event the Applicant desires to propose an amendment, an application shall be made to the City's Department of Community Development, which shall process the application in accordance with the procedures set forth in the Zoning Ordinance.

- e. Both parties understand and agree that if any part, term, or provision of this Agreement is held by a court of competent jurisdiction, and as a final enforceable judgment, to be illegal or in conflict with any law of the State of Michigan or the United States, the validity of the remaining portions or provisions shall not be affected, and the rights and obligations of the parties shall be construed and enforced as if this Agreement did not contain the particular part, term, or provisions held to be invalid.
- f. This Agreement shall be governed by the laws of the State of Michigan, both as to interpretation and performance. Any and all suits for any and every breach of this Agreement may be instituted and maintained in any court of competent jurisdiction in the County of Oakland, State of Michigan.
- g. No waiver of any breach of this Agreement shall be held to be a waiver of any other or subsequent breach. A delay in enforcement of any provision of this Agreement shall not be construed as a waiver or estoppel of the City's rights to eventually enforce, or take action to enforce, the terms of this Agreement. All remedies afforded in this Agreement shall be taken and construed as cumulative; that is, all remedies afforded in this Agreement are in addition to every other remedy provided by law.
- h. The signers of this Agreement warrant and represent that they have the authority to sign this Agreement on behalf of their respective principals and the authority to bind each party to this Agreement according to its terms. Further, each of the parties represents that the execution of this Agreement has been duly authorized and is binding on such parties as and when provided herein.
- i. This Agreement and all of its covenants, restrictions, and conditions are made for the benefit of the property and the community and shall run with the land described herein as the Land and bind the parties, their heirs, successors, and assigns. The parties acknowledge that the Land is subject to changes in ownership and/or control at any time, but that heirs, successors, and assigns shall take their interest subject to the terms of this Agreement, and all references to the "Applicant" in this Agreement shall also include all respective heirs, successors, and assigns of Applicant, all future owners of any parcels or units created by the proposed land divisions or condominium(s). The City shall have the right to enforce the Agreement and its covenants, restrictions, and conditions against Applicant or its heirs, successors, and assigns. This Agreement shall be recorded in the Oakland County Register of Deeds.
- j. All parties to this Agreement further agree that, notwithstanding anything in the Planned Rezoning Overlay (PRO) provisions of the City's Zoning Ordinance, Section 7.13, the PRO approval and this Agreement shall not expire or become void under Section 7.13.2.D.iii of the Ordinance, and the obligations of this Agreement shall remain in full force and effect, unless and until such time as it is amended or terminated by the City in accordance with the applicable procedures of the PRO

provisions of the City's Zoning Ordinance. Such amendment or termination shall be evidenced by the recording of an amendment or termination of this Agreement with the Oakland County Register of Deeds. The parties agree and acknowledge that for purposes of the PRO provisions of the Zoning Ordinance, the Development shall be considered to have commenced upon bona fide development of the Land. Because the City is the seller of its portion of the Land, as well as the approving body under the PRO provisions of the Zoning Ordinance, the requirements and obligations of Applicant set forth herein shall be considered to be in the nature of deed and/or use restrictions.

- k. Applicant has negotiated with the City the terms of the PRO Plan, the PRO Conditions, and this Agreement, and such documentation represents the product of the joint efforts and mutual agreements of Applicant and the City. Applicant fully accepts and agrees to the final terms, conditions, requirements and obligations of the PRO Plan and PRO Agreement, and Applicant shall not be permitted in the future to claim that the effect of the PRO Plan and PRO Agreement results in an unreasonable limitation upon uses of all or a portion of the Land, or claim that enforcement of the PRO Plan and PRO Agreement causes an inverse condemnation, other condemnation or taking of all or any portion of the Land. Applicant and the City agree that this Agreement and its terms, conditions, and requirements are lawful and consistent with the intent and provisions of local ordinances, state and federal law, and the Constitutions of the State of Michigan and the United States of America. Applicant has offered and agreed to proceed with the Undertakings, the PRO Conditions, and any other obligations as set forth in this Agreement in order to protect the public health, safety, and welfare and provide material advantages and development options for Applicant, all of which Undertakings, PRO Conditions, and other obligations Applicant and the City agree are necessary in order to ensure public health, safety, and welfare, to ensure compatibility with adjacent uses of land, to promote use of the Land in a socially, environmentally, and economically desirable manner, and to achieve other reasonable and legitimate objectives of the City and Applicant, as authorized under applicable City ordinances and the Michigan Zoning Enabling Act, MCL 125.3101, et seq., as amended.
- l. Applicant further agrees and acknowledges that the terms, conditions, obligations, and requirements of this Agreement are clearly and substantially related to the burdens to be created by the Development and use of the Land under the PRO Plan, and are, without exception, clearly and substantially related to the City's legitimate interests in protecting the public health, safety and general welfare.
- m. Applicant acknowledges that, at the time of the execution of this Agreement, Applicant has not yet obtained final site plan or engineering approvals for the Overall Land. Applicant acknowledges that the Planning Commission and City engineering staff/consultants may impose additional conditions other than those contained in this Agreement during site plan and engineering reviews and approvals as authorized by law; provided, however, that any such additional conditions shall

not be inconsistent with the PRO Plan and this Agreement and shall not change or eliminate any development right authorized thereby. Such conditions shall be incorporated into and made a part of this Agreement.

- n. None of the terms or provisions of this Agreement shall be deemed to create a partnership or joint venture between the Applicant and the City.
- o. The Recitations contained in this Agreement and all exhibits attached to this Agreement and referred to herein shall for all purposes be deemed to be incorporated in this Agreement by this reference and made a part of this Agreement. Headings are descriptive only. The Exhibits attached hereto are as follows:

Exhibit A - Description & Depiction of the Land/Property. Exhibit B - PRO Plan

- p. This Agreement is intended as the complete integration of all understandings between the parties related to the subject matter herein. No prior contemporaneous addition, deletion, or other amendment shall have any force or effect whatsoever, unless embodied herein in writing. No subsequent notation, renewal, addition, deletion, or other amendment shall have any force or effect unless embodied in a written amendatory or other agreement executed by the parties required herein, other than additional conditions which may be attached to site plan approvals as stated above.
- q. The parties intend that this Agreement shall create no third-party beneficiary interest except for an assignment pursuant to this Agreement. The parties are not presently aware of any actions by them or any of their authorized representatives which would form the basis for interpretation construing a different intent and expressly disclaim any such acts or actions, particularly in view of the integration of this Agreement.
- r. Where there is a question with regard to applicable regulations for a particular aspect of the Development, construction and use of all or any portion of the Land, or with regard to clarification, interpretation, or definition of terms or regulations, and there are no express provisions of the PRO Plan and this Agreement which apply, the City, in the reasonable exercise of its discretion, shall determine the regulations of the City's Zoning Ordinance, as such Ordinance may have been amended, or other City Ordinances that shall be applicable, provided that such determination is not inconsistent with the nature and intent of the PRO Plan and this Agreement and does not delay, change or eliminate any development rights authorized by the PRO Plan and this Agreement. In the event of a conflict or inconsistency between two or more provisions of the PRO Plan (including notes thereto) and/or this Agreement, or between such documents and applicable City ordinances, the more restrictive provision, as determined in the reasonable discretion of the City, shall apply.

- s. The parties acknowledge and agree that they have had the opportunity to have the PRO Plan and this Agreement reviewed by legal counsel.
- t. This Agreement may be signed in counterparts.

{Signatures begin on following page}

APPLICANT/DEVELOPER

A.C.R. INVESTMENTS, LLC, a Michigan limited liability company,

By:

Its:

STATE OF MICHIGAN)
COUNTY OF OAKLAND)
On this day of September, 2021, before me appeared Anthony F. Ray OAZZO, the Managing Member of A.C.R. INVESTMENTS, LLC, a Michigan limited liability company, who states that he has signed this document of his own free will duly authorized on its behalf.
Frances Patricia Tabbi NOTARY PUBLIC - STATE OF MICHIGAN County of Macomb My Commission Expires 7/15/2024 Acting in the County of Macomb
Frances Patricia Tabbi Acting in On County, Michigan Acting in On County, Michigan My commission expires: 7-15-203
M. Compliance continued on next page?

CITY OF NOVI

	By: Robert J. Gatt, Mayor
i.	By: Cortney Hanson, Clerk
Cortney Hanson, who stated that they had signed	, 2021, before me appeared Robert J. Gatt and this document of their own free will on behalf of
the City of Novi in their respective official capacitation	, Notary Public County, Michigan Acting in County, Michigan My commission expires:
Drafted by: Elizabeth Kudla Saarela Rosati, Schultz, Joppich & Amtsbeuchler, PC	When recorded return to: Cortney Hanson, Clerk City of Novi
27555 Executive Drive, Suite 250 Farmington Hills, MI 48331	45175 Ten Mile Road Novi, MI 48375-3024


EXHIBIT A

Legal description of the property:

A PARCEL OF LAND IN THE SOUTHEAST 1/4 OF SECTION 36, TOWN 1 NORTH, RANGE 8 EAST, IN THE CITY OF NOVI, OAKLAND COUNTY, MICHIGAN BEGINNING AT A POINT DISTANT NORTH 01 DEGREES 52 MINUTES 04 SECONDS WEST 1175.00 FEET FROM THE SOUTHEAST SECTION CORNER, THENCE NORTH 86 DEGREES 04 MINUTES 35 SECONDS WEST 129.87 FEET, THENCE SOUTH 31 DEGREES 07 MINUTES 56 SECONDS WEST 94.67 FEET TO THE EASTERLY RIGHT OF WAY LINE, HAGGERTY ROAD, THENCE NORTH 27 DEGREES 22 MINUTES 11 SECONDS EAST 195.67 FEET, THENCE NORTH 18 DEGREES 36 MINUTES 25 SECONDS EAST 243.28 FEET TO THE EAST SECTION LINE, THENCE SOUTH 01 DEGREES 52 MINUTES 04 SECONDS EAST 332.54 FEET TO THE POINT OF BEGINNING.

EXHIBIT B

PRO PLAN





PLAN REVIEW CENTER REPORT

March 05, 2020

Planning Review

Triangle Place
JZ 19-17 with Rezoning 18.730
JSP 19-21

PETITIONER

Trowbridge Companies

REVIEW TYPE

PRO Concept Plan

1st revision: Rezoning Request from FS Freeway Service to B-3, General Business with Planned

Rezoning Overlay Preliminary Site Plan

PROPERTY CHARACTERISTICS

Section	36	36		
Site Location	East sid	East side of Haggerty Road, north of Eight Mile Road		
Site School District	Novi Sc	hool District		
Current Site Zoning	FS Free	way Service		
Proposed Site Zoning	B-3, Ge	neral Business with Planned Rezoning Overlay		
Adjoining Zoning	North Farmington Hills			
	East Farmington Hills			
	West OSC: Office Service Commercial			
	South	FS Freeway Service		
Current Site Use	Vacan			
	North	BP Gas station		
Adjoining Usos	East	Holiday Inn		
Adjoining Uses	West	Warehouse Supply Office and Vacant Lots		
	South	Taco Bell (Fast food restaurant)		
Site Size	0.48 Ac	res		
Plan Date	01-14-2	0		

PROJECT SUMMARY

The parcel in question is located on the east side of Haggerty Road, north of Eight Mile Road in Section 36 of the City of Novi. The property totals 0.48 acres and contains two parallel existing easements for high pressure gas pipelines running through the property's center that are 20 feet wide and 27 feet wide respectively. The applicant is proposing the construction of an approximately 2,420 sq. ft. single story building.

PROJECT REVIEW HISTORY

This property was rezoned with a Planned Rezoning Overlay (PRO) from FS to B-3, General Business. The Planning Commission gave a positive recommendation for approval of the concept plan and rezoning to City Council on June 27, 2007. The rezoning with PRO appeared before the City Council on August 13, 2007. At that meeting, City Council granted preliminary approval of the plan and rezoning. On December 17, 2007, City Council granted final approval of the Rezoning with PRO and PRO Agreement. Several extensions to the PRO Agreement have been granted by the City Council, but the most recent extension expired on May 30, 2016.

Page 2 of 10

The applicant has received approval for final site plan once in 2008 and again in 2014. The applicant has restarted the site plan review again in 2017. However, it was kept on hold prior to Planning Commission consideration.

At this time, all the previous approvals/extensions for both the PRO and the site plan have expired. The subject property zoning was reverted back to FS. The applicant is therefore requesting to rezone the subject parcel from Freeway Service (FS) to General Business (B-3).

PRO OPTION

The PRO option creates a "floating district" with a conceptual plan attached to the rezoning of a parcel. As part of the PRO, the underlying zoning is proposed to be changed (in this case from FS to B-3) and the applicant enters into a PRO agreement with the City, whereby the applicant submits a conceptual plan for development of the site. The City Council reviews the Concept Plan, and if the plan may be acceptable, it directs for preparation of an agreement between the City and the applicant, which also requires City Council approval. Following final approval of the PRO concept plan and PRO agreement, the applicant will submit for Preliminary and Final Site Plan approval under standard site plan review procedures. The PRO runs with the land, so future owners, successors, or assignees are bound by the terms of the agreement, absent modification by the City of Novi. If the development has not begun within two (2) years, the rezoning and PRO concept plan expires and the agreement becomes void.

RECOMMENDATION

Given the history of the approvals and because the proposed layout is the same as the previous approved site plan, staff has considered the applicants request to review both PRO Concept plan and Preliminary Site Plan at the same time. The plan will be subject to all current ordinance requirements.

Approval for the Concept Plan and the Preliminary site plan is recommended contingent on following information being clarified prior to Planning Commission meeting 1) allowable uses 2) public benefits and 3) justification for the deviations. Please refer to Comments section for more details.

REVIEW CONCERNS

The proposed layout is similar to the previously approved layout. The plan has to go through approval process because previous approvals have expired. Based on the applicant's request, the current submittal is reviewed for conformance with the Planned Rezoning Overlay Plan and the Site Plan requirements.

- 1. **Allowable Uses:** As part of the narrative, the applicant provided a list of restricted uses for this property from B-3 allowable uses. These are the uses that would not be feasible due to site and building size. It would mean, the uses listed below are permitted for this location. Staff recommends that the uses in **bold** should be restricted as well for couple of reasons: 1) There is no loading zone proposed that would be required for such uses, 2) Traffic is currently recommending approval, because the narrative referred to office type uses 3) The possibility of uses in **bold** will increase trip generation and traffic recommendation will be most likely invalid.
 - Retail business uses
 - ii. Retail business service uses
 - iii. Dry cleaning establishments
 - iv. Business establishments that perform services on the premises: such as but not limited to: banks, loan companies, insurance offices and real estate offices

- v. Professional services: Professional Services: Businesses which serve as offices for professional, executive, administrative, and medical uses, including the offices of architects, accountants, insurance, doctors, dentists, government and financial institutions.
- vi. Tattoo parlors
- vii. Professional and medical offices including laboratories
- viii. Microbreweries
- ix. Brewpubs
- x. Veterinary hospitals or clinics

The applicant should provide a clarification of allowable uses considering available parking at this location.

- 2. **Public benefits:** The applicant should refer to staff comments on page 7 and provide a response.
- 3. Deviations: The applicant's narrative or the response letter did not include the list of deviations listed below. The applicant should provide a narrative addressing "each Zoning Ordinance provision sought to be deviated would, if the deviation were not granted, prohibit an enhancement of the development that would be in the public interest, and that approving the deviation would be consistent with the Master Plan and compatible with the surrounding areas." Refer to page 6 for more details and provide response accordingly.
- 4. **Gas line easement**: The building line sits on the edge of the Buckeye gasline easement. The applicant should confirm if the foundation will be within the easement or outside. **A letter of no objection from the Buckeye gasline should be provided prior to the approval of final site plan.**
- 5. **Engineering:** The Staff Engineer has reviewed the rezoning request. The review noted that the PRO Concept plan meets the general requirements of Chapter 11 of the Code of Ordinances, the Storm Water Management Ordinance and/or the Engineering Design Manual.
- **6. Landscape:** Landscape review supports the two deviations that would be required. The plans should include information about off-site landscape that is being offered as a public benefit.
- 7. **Traffic:** According to the Traffic review, it does not appear that there are major concerns with the proposed design. Traffic recommends approval with additional comments to be addressed with final site plan.
- 8. **Rezoning Traffic Study:** A rezoning traffic study was provided. Traffic is currently recommending approval, because the narrative referred to office type uses only. **If retail uses are proposed, it raises serious concerns with trip generation and lack of loading zone.** An update to the study should be provided at the final site plan with the final approved list of uses.
- 9. Wetlands & Woodlands: There are no regulated wetlands and woodlands on the site.
- 10. **Façade**: Façade notes that the proposed elevations exceed the maximum allowable percentages for Asphalt Shingles. The deviation is supported.
- 11. **Fire**: Fire recommends approval.

LAND USE AND ZONING: FOR SUBJECT PROPERTY AND ADJACENT PROPERTIES

The following table summarizes the zoning and land use status for the subject property and surrounding properties.

	Existing Zoning	Existing Land Use	Master Plan Land Use Designation
Subject Property	FS Freeway Service	Vacant	Local Commercial (Uses consistent with B-2 or B-3)
Northern Parcels	Farmington Hills	Gas Station	NA
Eastern Parcels	Farmington Hills	Hotel	NA
Western Parcels (across Haggerty Road)	OSC: Office Service Commercial	Hotel	Office Commercial (Uses consistent with OSC: Office Service Commercial)
Southern Parcels	FS Freeway Service	Storm water Pond	Local Commercial (Uses consistent with B-2 or B-3)



Compatibility with Surrounding Land Use

The subject property is surrounded by compatible uses to the north, east and northwest as noted in the table above. The compatibility of the proposed rezoning with the zoning and uses on the adjacent properties should be considered by the Planning Commission in making the recommendation to City Council on the rezoning request. Parking calculations for the proposed Planned development indicate a Shopping Center for this use. The applicant should indicate possible uses for the site. All uses permitted in B-3 may not be feasible due to available parking and building size.

Comparison of Zoning Districts

The following table provides a comparison of the current (FS) and proposed (B-3) zoning classifications.

	FS (EXISTING)	B-3 (PROPOSED)	
Principal Permitted Uses	See attached copy of Section 3.1.17.B	See attached copy of Section 3.1.12.B Outdoor Storage yards*	
Special Land Uses	See attached copy of Section 3.1.17.C	See attached copy of Section 3.1.12.C	
Lot Size		overage shall be determined on the basis	
Lot Coverage	of off-street parking, loading, greenbelt so space requirements as set forth in this Orc		
Building Height	25 ft or 1 story, whichever is less	30 feet	
	Front: 30 feet	Front: 30 feet	
	Rear: 20 feet	Rear: 20 feet	
Building Setbacks	Side: 10 feet	Side: 15 feet	
	Exterior side yard setbacks same as front	Exterior side yard setbacks same as front	
	yard	yard	
	Front: 20 feet	Front: 20 feet	
	Rear: 10 feet	Rear: 10 feet	
Parking Setbacks	Side: 10 feet	Side: 10 feet	
	Exterior side yard setbacks same as front	Exterior side yard setbacks same as front	
	yard	yard	

DEVELOPMENT POTENTIAL

Current zoning would allow for small list of service uses such as gas station, motels, parking garage, minor automobile establishments. However, development under permitted may not be entirely possible due to odd shape of the site (triangle), small size (0.48 acres) and the setback requirements. As noted later in the review, the site plan as proposed would require multiple deviations from setbacks and greenbelt requirements. Therefore, the applicant is proposing to rezone to B-3 with a Planned rezoning overlay. This would allow developing the property with the required deviations as part of the PRO agreement. The applicant should indicate possible uses for the site. All uses permitted in B-3 may not be feasible due to available parking and building size.

2016 MASTER PLAN FOR LAND USE: GOALS AND OBJECTIVES

The proposed development could be said to follow some of the objectives listed in the 2016 Master Plan for Land Use update (adopted by Planning Commission on July 26, 2017) as listed below.

General Goal: Economic Development
 Objective: Retain and support the growth of existing businesses and attract new businesses to the City of Novi.

MAJOR CONDITIONS OF PLANNED REZONING OVERLAY AGREEMENT

The Planned Rezoning Overlay process involves a PRO concept plan and specific PRO conditions in conjunction with a rezoning request. The submittal requirements and the process are codified under the PRO ordinance (Section 7.13.2). Within the process, which is initiated by the applicant, the applicant and City Council can agree on a series of conditions to be included as part of the approval which must be reflected in the Concept Plan and or the PRO agreement.

The PRO conditions must be in material respects, more strict or limiting than the regulations that would apply to the land under the proposed new zoning district. Development and use of the property shall be subject to the more restrictive requirements shown or specified on the PRO Plan, and/or in the PRO Conditions imposed, and/or in other conditions and provisions set forth in the PRO Agreement. The applicant should continue working with the staff to finalize the list of conditions. Timing of completion of offered benefits is recommended condition. The narrative lists conditions which are also listed as public benefits.

ORDINANCE DEVIATIONS

Section 7.13.2.D.i.c(2) permits deviations from the strict interpretation of the Zoning Ordinance within a PRO agreement. These deviations must be accompanied by a finding by City Council that "each Zoning Ordinance provision sought to be deviated would, if the deviation were not granted, prohibit an enhancement of the development that would be in the public interest, and that approving the deviation would be consistent with the Master Plan and compatible with the surrounding areas." Such deviations must be considered by City Council, who will make a finding of whether to include those deviations in a proposed PRO agreement. A proposed PRO agreement would be considered by City Council only after tentative approval of the proposed concept plan and rezoning.

The Concept Plan submitted with an application for a rezoning with a PRO is not required to contain the same level of detail as a preliminary site plan. Staff has reviewed the applicant's Concept Plan in as much detail as possible to determine what deviations from the Zoning Ordinance are currently shown. The applicant may choose to revise the concept plan to better comply with the standards of the Zoning Ordinance, or may proceed with the plan as submitted with the understanding that those deviations would have to be approved by City Council in a proposed PRO agreement. The following are deviations from the Zoning Ordinance and other

applicable ordinances shown on the concept plan. The applicant's narrative or the response letter did not include the list of deviations listed below. The applicant should provide a narrative addressing "each Zoning Ordinance provision sought to be deviated would, if the deviation were not granted, prohibit an enhancement of the development that would be in the public interest, and that approving the deviation would be consistent with the Master Plan and compatible with the surrounding areas."

SUPPORTED BY STAFF

- 1. Landscape deviation from section 5.5.3.C.(3) Chart footnote for lack of three perimeter parking lot trees. This is supported because underground utility easements occupy 90lf of parking lot perimeter.
- Landscape deviation from section 5.5.3.B.ii and iii for underage of greenbelt plantings by two
 large evergreen or canopy trees and three subcanopy trees. This is supported because the
 trees cannot be planted in 90lf wide gas pipeline easements
- 3. Landscape deviation from section 5.5.3.B.ii and iii for lack of berm along Haggerty Road. This is supported due to impractical shape of the site.
- 4. Planning deviation from section 5.3.13 for not meeting the minimum distance requirement between the parking from the street ROW. A minimum of 25 feet is required, varied widths from 16 feet to 20 feet proposed. This is supported because of the fewer traffic expected in and out the site.
- 5. A section 9 waiver for overage of Asphalt shingle on the west and east facades. 25% maximum allowed, 48% on West and 46% on east proposed. This is supported because the proposed elevations meet the intent of the façade ordinance.
- 6. Planning deviation from section 3.1.12.D for not meeting the minimum required rear yard building setback. A minimum of 20 feet is required, four feet is proposed. This is supported as the proposed building location is limited by the existing gasline easement on the site.
- 7. Planning deviation from section 3.1.12.D for not meeting the minimum required front yard parking setback. A minimum of 20 feet is required, ten feet is proposed. **This is supported due to unusual shape of the lot**.

SUPPORTED BY STAFF IF SATISFACTORY REVISIONS COMPLETED PRIOR TO PLANNING COMMISSION MEETING

- 1. Planning deviation from section 5.16 for not meeting the minimum required width for access path to the bike racks. A minimum of 20 feet is required, five to six feet is proposed. Please refer to traffic review for more details. Staff recommends revising the plan to conform.
- 2. Planning deviation from section 5.4.2 for lack of required loading zone contingent on the restricted uses for this site. This can be supported if list of allowable uses is revised per staff's recommendation. Refer to comments for more details.
- 3. Planning deviation from section 4.19.2.F for allowing the dumpster in the interior side yard in lieu of required rear yard. The dumpsters are not accessible by the truck. Staff contacted the trach collection services and they indicated that the occupants should place the dumpsters in a convenient location. The applicant should indicate how and where dumpsters will be rolled out for trash pick-up. The applicant should contact the trash pick-up services to identify the times of pick up for this location and provide how it will be handled for this site. Staff wanted to make sure that the temporary location does not conflict with site operations or traffic along Haggerty Road.

4. Planning deviation from section 5.7 for not meeting the minimum required standards for the lighting and photometric plan. Please refer to Plan review chart for more comments. The lighting and photometric plan currently does not meet the Ordinance standards. Staff strongly recommends revising to comply. Or provide justification for the deviations required. A final list will be determined based on the response letter.

All deviations from the ordinance requirements are preferred to be identified and included in PRO Agreement. Any deviations identified during later reviews after Concept Plan approval will restart the PRO concept process.

APPLICANT'S BURDEN UNDER PRO ORDINANCE

The Planned Rezoning Overlay ordinance (PRO) requires the applicant to demonstrate that certain requirements and standards are met. The applicant should be prepared to discuss these items, especially in number 1 below, where the ordinance suggests that the enhancement under the PRO request would be unlikely to be achieved or would not be assured without utilizing the Planned Rezoning Overlay. Section 7.13.2.D.ii states the following:

- 1. (Sec. 7.13.2.D.ii.a) Approval of the application shall accomplish, among other things, and as determined in the discretion of the City Council, the integration of the proposed land development project with the characteristics of the project area, and result in an enhancement of the project area as compared to the existing zoning, and such enhancement would be unlikely to be achieved or would not be assured in the absence of the use of a Planned Rezoning Overlay.
- 2. (Sec. 7.13.2.D.ii.b) Sufficient conditions shall be included on and in the PRO Plan and PRO Agreement on the basis of which the City Council concludes, in its discretion, that, as compared to the existing zoning and considering the site specific land use proposed by the applicant, it would be in the public interest to grant the Rezoning with Planned Rezoning Overlay; provided, in determining whether approval of a proposed application would be in the public interest, the benefits which would reasonably be expected to accrue from the proposal shall be balanced against, and be found to clearly outweigh the reasonably foreseeable detriments thereof, taking into consideration reasonably accepted planning, engineering, environmental and other principles, as presented to the City Council, following recommendation by the Planning Commission, and also taking into consideration the special knowledge and understanding of the City by the City Council and Planning Commission.

PUBLIC INTEREST/ BENEFITS TO PUBLIC UNDER PRO ORDINANCE

Section 7.13.2.D.ii states that the City Council must determine that the proposed PRO rezoning would be in the public interest and the benefits to public of the proposed PRO rezoning would clearly outweigh the detriments. Staff comments in **bold** are provided below

Below are the key project benefits supporting the PRO rezoning request as listed in the applicant's narrative:

- 1. The proposed rezoning will remove the potential for many of the high intensity uses allowed in the FS, Freeway Service District while permitting those office uses that are more appropriate for the site; please refer to the comments about allowable uses under page 2.
- 2. Development of the property for office use eliminates the need for an unsightly loading zoning in the front yard, since large deliveries are not anticipated; this is an incidental benefit due to restricted uses.
- 3. This project includes the installation of sidewalks, both on- and off-site, to complete the pathway connection on that stretch of Haggerty Road. This will help create a more

walkable and bikeable corridor, in an area that is currently dominated by heavy vehicular traffic; the applicant is referring to segments along east of Haggerty Road. The applicant should provide an estimate for the design and construction of these improvements. Also, indicate the timing of completion of these improvements. This is considered a benefit.

- 4. Off-site shrubs are being planted to supplement the project and improve the aesthetics in the corridor; this is considered a benefit.
- 5. High-quality building elevations are being provided to help ensure that the intended high-quality character of the area is being maintained; the proposed elevations would require a section 9 waiver. While the elevations are harmonious and use good quality materials, they are not considered to be above and beyond the expected quality along a major corridor. This is not considered a benefit.
- 6. A pedestrian connection and landscaped seating feature is located in front of the building, providing an additional pedestrian amenity to the area; while this is a good concept, there is more scope for beautification to be qualified for a public benefit. As landscape review noted, there is scope for additional shrubbery along the parking lot perimeter.
- 7. The proposed project utilizes a small, physically challenged site and adds to the tax base of the City while requiring limited additional public services; this is an incidental benefit

Previously approved PRO agreement included the following benefit, which is currently not included in the applicant's narrative. Please provide us with an update in your response letter if this benefit is still valid. If yes, provide additional information. If no, please indicate if any additional benefits are offered in lieu of this one.

1. If Owner is able to secure approval to discharge storm water from the Land to the storm water retention area on the west side of Haggerty Road (as opposed to dealing with it though typical on-site retention), Owner shall extend the public sidewalk approximately 500 linear feet along City-owned property on the west side of Haggerty Road as shown on the PRO plan. The developer agreed to extend the public sidewalk 500 linear feet along the City owned property on the west side of Haggerty road provided an agreement could be reached with the adjacent property owner to allow the storm water generated by the subject property to discharge into the storm water retention area on the west side of Haggerty Road.

NEXT STEP: PLANNING COMMISISON MEETING

The rezoning request is scheduled for a public hearing for Planning Commission recommendation to City Council. Given the history and multiple reviews the plan went through over the years, staff is also recommending approval of Preliminary site plan, contingent of PRO agreement approval. Please submit the following no later than 9 am on March 16, 2020.

- 1. A response letter addressing all staff comments
- 2. Site plan submittal (all sheets) dated 01-14-20 in PDF format, with no changes made to address these comments.

AFTER PLANNING COMMISISON APPROVAL

1. City Council Meeting

If Planning Commission approves, the request will be presented to the City Council twice: 1) for the tentative approval of the plan, 2), for the final approval of the plan and the PRO agreement.

2. Final Site Plan Submittal

If the receiving City Council grants approval, the applicant should submit for final site plan approval. Please submit the following for Final Site Plan review and approval:

1. Five copies of Final Site Plan addressing all comments from Preliminary review

2. Response letter addressing all comments and refer to sheet numbers where the change is reflected

- 3. Final Site Plan Application
- 4. Final Site Plan Checklist
- 5. Engineering Cost Estimate
- 6. Landscape Cost Estimate
- 7. Other Agency Checklist
- 8. <u>Hazardous Materials Packet</u> (Non-residential developments)
- 9. Non-Domestic User Survey (Non-residential developments)
- 10. No Revision Façade Affidavit (if no changes are proposed for Façade. If changes are proposed, include an additional set of plans in the submittal.)
- 11. Legal Documents as required

 Drafts of any legal documents (note that off-site easements need to be executed and any on-site easements.

3. Electronic Stamping Set Submittal And Response Letter

After receiving Final Site Plan approval, please submit the following for Electronic stamping set approval:

- 1. Plans addressing the comments in all of the staff and consultant review letters in PDF format.
- 2. Response letter addressing all comments in ALL letters and ALL charts and refer to sheet numbers where the change is reflected.

4. Stamping Set Approval

Stamping sets are still required for this project. After having received all of the review letters from City staff the applicant should make the appropriate changes on the plans and submit 9 size 24" x 36" copies with original signature and original seals, to the Community Development Department for final Stamping Set approval. Pre-Con meetings are generally held after Stamping Sets have been issued.

5. Pre-Construction Meeting

A Pre-Construction meeting is required for this project. Prior to the start of any work on the site, Pre-Construction (Pre-Con) meetings must be held with the applicant's contractor and the City's consulting engineer. No work on the site may be commenced before a pre-construction meeting is held. Please contact Sarah Marchioni [248.347.0430 or smarchioni@cityofnovi.org] in the Community Development Department. There are a variety of requirements, fees and permits that must be issued before a Pre-Con can be scheduled.

SIGNAGE

Exterior Signage is not regulated by the Planning Division or Planning Commission. Please contact the Ordinance Division 248.735.5678 for information regarding sign permits. <u>The followings items shown on the current plans would require a sign permit and are not considered as part of the current approva</u>l.

- 1. Temporary mural signs of the Guernsey cow images
- 2. Building signage
- 3. Relocation of monument sign is subject to City of Novi Community relations review
- 4. Murals painted on the building such as the blue ribbon

CHAPTER 26.5

Chapter 26.5 of the City of Novi Code of Ordinances generally requires all projects be completed within two years of the issuance of any starting permit. Please contact Sarah Marchioni at 248-347-0430 for additional information on starting permits. The applicant should review and be aware of the requirements of Chapter 26.5 before starting construction.

Triangle Place: JZ 19-17 with Rezoning 18.730 & JSP 19-21

Planned Rezoning Overlay Concept Plan & Preliminary Site Plan: Planning Review (1st revision)

March 06, 2020 Page 10 of 10

If the applicant has any questions concerning the above review or the process in general, do not hesitate to contact me at 248.735.5607 or skomaragiri@cityofnovi.org.

838

Sri Ravali Komaragiri - Planner



PLANNING REVIEW CHART

B-3 Community Business District

Review Date: March 02, 2020

Review Type: PRO Concept Plan and Preliminary Site Plan (1st Revision)
Project Name: JZ 19-17 with Rezoning 18.730 & JSP 19-21: Triangle Place

Plan Date: 01-14-20

Prepared by: Sri Ravali Komaragiri

Contact: E-mail: skomaragiri@cityofnovi.org Phone: 248.735.5607

Items in **Bold** need to be addressed by the applicant with the next submittal Items in **Bold and Underlined** do not comply with the Zoning Ordinance at this time Items <u>underlined</u> need to be addressed prior to the approval of the stamping sets or later as noted

Item	Required Code	Proposed	Meets Code	Comments
Zoning and Use Red	quirements			
Master Plan (adopted July 26, 2017)	Local Commercial	Retail Center	Yes	
Area Study	None		NA	
Zoning (Effective Dec. 25, 2013)	B-3: General Business District	B-3: General Business District	Yes	
Uses Permitted (Sec 3.1.12.B & C) (Sec 3.1.21.B & C)	Sec 3.1.12.B: Principal Uses Permitted. Sec 3.1.12C: Special Land Uses	2,420 sq. ft. single story building	Yes?	The applicants narrative has a list of restricted uses
Phasing	Phasing is not proposed with concept plan	the current proposed	NA	
PRO Concept Plan	Submittal: Additional requirem	ents	•	
Written Statement (Site Development Manual)	Potential development under the proposed zoning and current zoning	A narrative is provided	Yes	Refer to Plan review letter for more comments.
The statement should describe the following	Identified benefit(s) of the development	Narrative includes proposed benefits	Yes?	Refer to Plan review letter for more comments.
	Conditions proposed for inclusion in the PRO Agreement (i.e., Zoning Ordinance deviations, limitation on total units, etc.)	Narrative includes proposed conditions	Yes?	Refer to Plan review letter for more comments.
Sign Location Plan (Page 23,SDM)	Installed within 15 days prior to public hearing	Provided	Yes	Sign draft approved, scheduled to be

	<u> </u>		T	
Item	Required Code	Proposed	Meets Code	Comments
	Located along all road frontages			installed by 3-6-20.
Rezoning Traffic Impact Study (Site development manual)	A Rezoning Traffic Impact Study as required by the City of Novi Site Plan and Development Manual.	Provided	Yes	
Community Impact Statement (Sec. 2.2)	 Over 30 acres for permitted non-residential projects Over 10 acres in size for a special land use All residential projects with more than 150 units A mixed-use development, staff shall determine 	Not required	NA	
B-3 Business District	Required Conditions (Sec. 3.10))		
Uses enclosed within buildings (Sec. 3.10.1.B)	All business, servicing or processing, except for offstreet parking, loading/unloading shall be conducted within completely enclosed buildings	Unable to determine	No?	Please add this note to the site plan
Height, bulk, densit	y and area limitations (Sec 3.1.	12)		
Frontage on a Public Street. (Sec. 5.12)	Frontage on a Public Street is required	Frontage on Haggerty Road	Yes	
Access to Major Thoroughfare (Sec. 5.12)	Vehicular access shall be provided only to an existing or planned major thoroughfare or freeway service drive. Refer to Section 5.12 for exceptions	Access to Haggerty Road	Yes	
Minimum Zoning Lot Size and Lot width (Sec 3.6.2.D)	Except where otherwise provided in this Ordinance, the minimum lot area and width, and the maximum			
Lot Size and Lot width	Except where otherwise provided in this Ordinance, the minimum lot area and	Not indicated	No	Provide the maximum % of lot covered under site data
Lot Size and Lot width (Sec 3.6.2.D) Maximum % of Lot Area Covered	Except where otherwise provided in this Ordinance, the minimum lot area and width, and the maximum percent of lot coverage shall be determined on the basis of off-street parking, loading, greenbelt screening, yard setback or usable open space.	Not indicated 20'-3"	No Yes	maximum % of lot covered under site

Item	Required Code	Proposed	Meets Code	Comments
Front (Haggerty Road)	30 ft.	30 ft.	Yes	Rear setback does not does not meet the minimum requirements. It is
Rear (east)	20 ft.	4 ft.	No?	considered a deviation
Side (south)	15 ft.	15 ft.	Yes	
Parking Setback (S	ec 3.1.12.D)			
Front (Haggerty Road)	20 ft.	10 ft.	No?	Front parking setback does not
Rear (east)	10 ft.	15 ft.?	Yes?	meet the minimum requirements. It is
Side (south)	10 ft.	12 ft.?	Yes?	considered a deviation
Note To District Star	ndards (Sec 3.6.2)			
Exterior Side Yard Abutting a Street (Sec 3.6.2.C)	All exterior side yards abutting a street shall be provided with a setback equal to the front yard setback requirement of the district in which located.	Not applicable	NA	
Minimum Lot Area (Sec. 3.6.2.D)	The minimum lot area and width, and the maximum percent of lot coverage shall be determined on the basis of off-street parking, loading, greenbelt screening, yard setback or usable open space requirements	Proposed	Yes	
Off-Street Parking in Front Yard (Sec 3.6.2.E)	Off-street parking shall be permitted in the front yard, except that said parking shall observe the minimum off-street parking setback requirements in Sec. 3.1 and 5.5.3	Proposed	Yes	
Wetland/ Watercourse Setback (Sec 3.6.2.M)	Refer to Sec 3.6.2 for more details.	There are no regulated wetlands and buffers on site	NA	
Parking setback screening	Required parking setback area shall be landscaped	Landscape plan is provided	No?	See landscape letter for additional

Item	Required Code	Proposed	Meets Code	Comments
(Sec 3.6.2.P)	per sec 5.5.3.			details
Modification of parking setback requirements (Sec 3.6.2.Q)	Refer to Sec 3.6.2 for more details	None proposed	NA	
Parking setback for properties abutting residential (Sec 3.6.2.L)	Wherever property directly abuts or is adjacent to residentially zoned property, the minimum parking yard setback shall be twenty (20) feet	Not applicable	NA	
Parking, Loading, a	and Dumpster Requirements		•	
Office uses	Based on applicants calculations, 1 space for 222 GLA For 2,250 GLA, 10 spaces required	11 spaces proposed	Yes	Refer to Plan Review letter for more comments and additional information requested The applicant should contact Community Development prior to leasing space to verify parking availability
Parking Space Dimensions and Maneuvering Lanes (Sec. 5.3.2)	 90° Parking: 9 ft. x 19 ft. 24 ft. two way drives 9 ft. x 17 ft. parking spaces allowed along 7 ft. wide interior sidewalks as long as detail indicates a 4" curb at these locations and along landscaping 	- 90° Parking: - 24 ft. two way drives 9 ft. x 17 ft. parking spaces allowed along 7 ft. wide interior sidewalks	Yes	Refer to Traffic's comments
Parking stall located adjacent to a parking lot entrance (public or private) (Sec. 5.3.13)	Shall not be located closer than twenty-five (25) feet from the street right-of-way (ROW) line, street easement or sidewalk, whichever is closer	NA	NA	

Item	Required Code	Proposed	Meets Code	Comments
End Islands (Sec. 5.3.12)	 End Islands with landscaping and raised curbs are required at the end of all parking bays that abut traffic circulation aisles. The end islands shall generally be at least 8 feet wide, have an outside radius of 15 feet, and be constructed 3' shorter than the adjacent parking stall as illustrated in the Zoning Ordinance 	Proposed	Yes	
Barrier Free Spaces Barrier Free Code (2012 Michigan Building Code)	- For 1 to 25 spaces 1 van accessible is required -	1 van accessible proposed	Yes	
Barrier Free Space Dimensions Barrier Free Code (2012 Michigan Building Code)	 8' wide with an 8' wide access aisle for van accessible spaces 5' wide with a 5' wide access aisle for regular accessible spaces 	8 ft. wide spaces with 8 ft. wide access aisle proposed.	Yes	
Barrier Free Signs Barrier Free Code	One sign for each accessible parking space.	Sign indicated	Yes	
Minimum number of Bicycle Parking (Sec. 5.16.1)	Five (5) percent of required automobile spaces, minimum two (2) spaces Required: 2 spaces	2 spaces	Yes	
Bicycle Parking General requirements (Sec. 5.16)	 No farther than 120 ft. from the entrance being served When 4 or more spaces are required for a building with multiple entrances, the spaces shall be provided in multiple locations Spaces to be paved and the bike rack shall be inverted "U" design Shall be accessible via 6 ft. paved sidewalk 	Appears to comply Accessible by 5 ft. sidewalk	No	Refer to Planning review and Traffic review for more details. This is considered a deviation, but should be revised.
Bicycle Parking Lot layout (Sec 5.16.6)	Parking space width: 6 ft. One tier width: 10 ft. Two tier width: 16 ft. Maneuvering lane width: 4 ft.	Standard layout included	No	Provide a layout that meets the standards for two spaces

Item	Required Code	Proposed	Meets Code	Comments
	Parking space depth: 2 ft. single, 2 ½ ft. double			
Loading Spaces (Sec. 5.4.2)	 Loading, unloading space shall be provided in the rear yard at a ratio of 10 sq. ft. for each front foot of building Except in the case of a double frontage lot, loading-unloading, as well as trash receptacles may be located in an interior side yard beyond the minimum side yard setback requirement of the district; location subject to approval by the City. 	Not proposed due to office type uses	No	This is considered a deviation
Dumpster (Sec 4.19.2.F)	 Located in rear yard or interior side yard in case of double frontage Attached to the building OR No closer than 10 ft. from building if not attached Not located in parking setback If no setback, then it cannot be any closer than 10 ft, from property line. Away from Barrier free Spaces 	Dumpster is located in the side yard Attached to the building, but closer than 10 feet from the property line	Yes	Location of dumpster in the side yard and not meeting the minimum distance are considered deviations. Provide more detail how trash pick-up will be handled
Dumpster Enclosure (Sec. 21-145. (c))	 Screened from public view A wall or fence 1 ft. higher than height of refuse bin And no less than 5 ft. on three sides Posts or bumpers to protect the screening Hard surface pad. Screening Materials: Masonry, wood or evergreen shrubbery Equipment Requirements	It is enclosed in brick	Yes	No posts or bumpers to protect the screening because it is not accessible by vehicles.

Item	Required Code	Proposed	Meets Code	Comments
Exterior lighting (Sec. 5.7)	Photometric plan and exterior lighting details needed at time of Final Site Plan submittal	A lighting plan is provided	Yes	Refer to more comments further in this chart
Roof top equipment and wall mounted utility equipment (Sec. 4.19.2.E.ii)	 All roof top equipment must be screened and all wall mounted utility equipment must be enclosed and integrated into the design and color of the building 	Unable to determine	Yes	Please indicate if rooftop equipment is proposed and/or how is it screened.
Roof top appurtenances screening	Roof top appurtenances shall be screened in accordance with applicable facade regulations, and shall not be visible from any street, road, or adjacent property	Unable to determine	Yes	A façade permit is required for approval of screening
Sidewalk Requirem	ents			
Sidewalks (Sec. 7.4.2 of the Engineering Design Manual)	- 6 foot sidewalk required along Novi Road	Six foot sidewalk proposed along Haggerty Road	Yes?	It is extended beyond the property line to the south to fill a gap. A small gap to the north is in Farmington Hills.
Pedestrian Connectivity	Whether the traffic circulation features within the site and location of automobile parking areas are designed to assure safety and convenience of both vehicular and pedestrian traffic both within the site and in relation to access streets	A connection to Haggerty road sidewalk is proposed in three locations	Yes	It may seem excessive for such a small frontage. The applicant can consider eliminating the walk from the landscape cul-desac.
Building Code and	Other Design Standard Require	ments		
Building Code	Building exits must be connected to sidewalk system or parking lot.	Proposed	Yes	
Design and Construction Standards Manual	Land description, Sidwell number (metes and bounds for acreage parcel, lot number(s), Liber, and page for subdivisions).	Provided	Yes	

Item	Required Code	Proposed	Meets Code	Comments	
General layout and dimension of proposed physical improvements	Location of all existing and proposed buildings, proposed building heights, building layouts, (floor area in sq. ft.), location of proposed parking and parking layout, streets and drives, and indicate sq. ft. of pavement area (indicate public or private).	Mostly provided	Yes?	Refer to all review letters for more comments	
Economic Impact	 Total cost of the proposed building & site improvements Number of anticipated jobs created (during construction & after building is occupied) 	Not provided at this time	No	Required prior to Planning Commission meeting	
Other Permits and Approvals					
Development/ Business Sign	Signage if proposed requires a permit.	Not provided at this time	Yes	For sign permit information contact Maureen Underhill at 248-347-0438.	
Development and Street Names	Development and street names must be approved by the Street Naming Committee before Preliminary Site Plan approval	Previous approvals may have expired	No	For approval of project and street naming contact Madeleine Kopko at 248-735-0579	
Property Split	The proposed property split must be submitted to the Assessing Department for approval.	Not applicable	NA		
Other Legal Requirements					
Conservation easements	Conservation easements may be required for woodland impacts	Not applicable	NA		
Lighting and Photometric Plan (Sec. 5.7)					
Intent (Sec. 5.7.1)	Establish appropriate minimum levels, prevent unnecessary glare, reduce spillover onto adjacent properties & reduce unnecessary transmission of light into the night sky	A lighting plan is provided	Yes		


Item	Required Code	Proposed	Meets Code	Comments
Lighting Plan (Sec. 5.7.A.1)	Site plan showing location of all existing & proposed buildings, landscaping, streets, drives, parking areas & exterior lighting fixtures	Provided	Yes	
Building Lighting (Sec. 5.7.2.A.iii)	Relevant building elevation drawings showing all fixtures, the portions of the walls to be illuminated, illuminance levels of walls and the aiming points of any remote fixtures.	It is unclear whether building lighting is proposed	No	Please show light levels on building elevation
Lighting Plan (Sec.5.7.A.2)	Specifications for all proposed & existing lighting fixtures	Partly provided	Yes?	The schedule shows two types of lighting, but the plan and spec sheet refers to one light. Please clarify
	Photometric data	Provided	Yes	
	Fixture height	Not provided	No	Provide the height
	Mounting & design	Pole mounted	Yes	
	Glare control devices	Unable to determine. Specification sheets not included	No	
	Type & color rendition of lamps	LED for Pole lights		
	Hours of operation	Not indicated	No	Provide hours of operation in the response letter prior to PC meeting
Maximum Height of the Poles (Sec. 5.7.3.A)	Height not to exceed maximum height of zoning district (or 25 ft. where adjacent to residential districts or uses)	25 feet	Yes	
Lighting Notes (Sec. 5.7.3.B)	 Electrical service to light fixtures shall be placed underground Flashing light shall not be permitted Only necessary lighting for security purposes & limited operations shall be permitted after a site's hours of operation 	Notes not added	No	Please add the notes to the lighting plan

Item	Required Code	Proposed	Meets Code	Comments
Security Lighting (Sec. 5.7.3.H) Lighting for security purposes shall be directed only onto the area to be secured.	 All fixtures shall be located, shielded, and aimed at the areas to be secured. Fixtures mounted on the building and designed to illuminate the facade are preferred. 	Unable to determine	No	Indicate hours of operation and identify what lights will be turned on after hours for security purposes in the response letter prior to PC meeting
Avg/Min Ration (Sec.5.7.3.E)	Average to minimum light level of the surface being lit to the lowest light of the surface being lit not to exceed 4:1	5.8:1	No	This is considered a deviation
Required Conditions (Sec. 5.7.3.F)	Use of true color rendering lamps such as metal halide is preferred over high & low pressure sodium lamps	Appears to be LED	Yes?	Please clarify
Min. Illumination (Sec. 5.7.3.k)	Parking areas: 0.2 min	Complies	Yes	
	Loading & unloading areas: 0.4 min	Complies	Yes	
	Walkways: 0.2 min	Northern sidewalk connecting the building exit to Haggerty Road sidewalk does not meet the minimum	No	Please revise. This is considered a deviation
	Building entrances, frequent use: 1.0 min	Light levels are 0.7 at the main entrance	No	Revise the plan to comply. This is considered a deviation
	Building entrances, infrequent use: 0.2 min	Complies	Yes	
Max. Illumination adjacent to Non- Residential (Sec. 5.7.3.K)	When site abuts a non- residential district, maximum illumination at the property line shall not exceed 1 foot candle	Property line is not shown at the correct location	No	Show the property line in the right location
Max. Illumination adjacent to Residential (Sec. 5.7.3.L)	 Cut off angles of fixtures must be 90° adjacent to residential districts Max illumination at the property line shall not exceed 0.5 foot candle 	Not applicable	NA	

Item	Required Code	Proposed	Meets	Comments
			Code	

NOTES:

- 1. This table is a working summary chart and not intended to substitute for any Ordinance or City of Novi requirements or standards.
- 2. The section of the applicable ordinance or standard is indicated in parenthesis. Please refer to those sections in Article 3, 4, and 5 of the zoning ordinance for further details.
- 3. Please include a written response to any points requiring clarification or for any corresponding site plan modifications to the City of Novi Planning Division with future submittals.





PLAN REVIEW CENTER REPORT

February 28, 2020

Engineering Review

Triangle Place 2019 JZ19-0017/JSP19-0021

Applicant

ACR Investments LLC

Review Type

PRO Concept Plan + Preliminary Site Plan

Property Characteristics

Site Location: North of Eight Mile Road, East of Haggerty Road

Site Size: 0.48 acresPlan Date: 03/06/2019

Design Engineer: Powell Engineering & Associates, LLC

Project Summary

- Construction of an approximately 2,420 square-foot building and associated parking. Site access would be provided via Haggerty Road.
- Water service would be provided by a 2-inch lead from the existing 12-inch water main along the west side of Haggerty Road.
- Sanitary sewer service would be provided by a 6-inch lead from the existing 10-inch sanitary sewer along the west side of Haggerty Road.
- Storm water would be collected by a single storm sewer collection system and either discharged to the detention basin on the property to the South or discharged to the swale in the northern portion of the site.

Recommendation

Approval of the Preliminary Site Plan and Preliminary Storm Water Management Plan is recommended, with items to be addressed at the time of Final Site Plan submittal.

Comments:

The Preliminary Site Plan meets the general requirements of Chapter 11 of the Code of Ordinances, the Storm Water Management Ordinance and the Engineering Design Manual with the following exceptions, which can be addressed the time of Final Site Plan submittal:

General

- 1. Revise the plan set to reference at least one city established benchmark. An interactive map of the City's established survey benchmarks can be found under the 'Map Gallery' tab on www.cityofnovi.org.
 - a. The closest City benchmark is #3644, which is at an elevation of 815.96.
- 2. Provide a note on the plans that all work shall conform to the current City of Novi standards and specifications.
- 3. Clearly distinguish between proposed improvements and existing features of the site.
 - a. Remove any line work on the utility sheet that muddles the plan. It should be clear whenever or not there is a swale or closed pipe storm sewer along the entirety of the Haggerty Road frontage.
- 4. The Non-domestic User Survey form shall be submitted to the City so it can be forwarded to Oakland County.
- 5. Provide sight distance measurements for the Haggerty Road entrance in accordance with Figure VIII-E of the Design and Construction Standards.
- 6. Show and label the master planned 60-foot half right-of-way width for Haggerty Road. The dedication of the master-planned half right-of-way is requested for the project. Label the additional right-of-way width to be dedicated along Haggerty Road as "proposed" right-of-way.
- 7. A right-of-way permit will be required from the City of Novi and the Oakland County Road Commission.
- 8. Provide a traffic control sign table listing the quantities of each sign type proposed for the development. Provide a note along with the table stating all traffic signage will comply with the current MMUTCD standards.
- 9. Traffic signs in the RCOC right-of-way will be installed by RCOC.
- 10. Light poles in a utility easement will require a License Agreement. Light poles in the public right-of-way are discouraged.
- 11. Coordinate with Buckeye Pipeline for all proposed work over the Buckeye Pipeline easements.
- 12. Coordinate with the Oakland County Road Commission for all proposed paving of Haggerty Road.
- 13. Provide the City's standard detail sheets for water main (5 sheets-rev. 02/16/2018), sanitary sewer (3 sheets-rev. 02/16/2018), storm sewer (2 sheets-rev. 02/16/2018) and paving (2 sheets-rev. 03/05/2018) at the time of the **Stamping Set submittal**. These details can be found on the City's website at this location: http://cityofnovi.org/Government/City-Services/Public-

<u>Services/Engineering-Division/Engineering-Standards-and-Construction-Details.aspx</u>

Water Main

14. A tapping sleeve, valve and well is required at the connection to the existing water main.

Sanitary Sewer

- 15. Label the sanitary sewer monitoring manhole and label the width of the 20-foot wide access easement.
- 16. Place cleanouts along the sanitary sewer lead as necessary (every 75 feet).

Storm Sewer

- 17. A minimum cover depth of 3 feet shall be maintained over all proposed storm sewer. Currently, a few pipe sections do not meet this standard. Grades shall be elevated and minimum pipe slopes shall be used to maximize the cover depth. In situations where the minimum cover <u>cannot</u> be achieved, Class V pipe must be used with an absolute minimum cover depth of 2 feet. An explanation shall be provided where the cover depth cannot be provided.
- 18. Match the 0.80 diameter depth above invert for pipe size increases.
- 19. The minimum slope of a 24-inch storm sewer is 0.12 feet per 100 feet. Revise the plans accordingly.

Storm Water Management Plan

- 20. The Storm Water Management Plan for this development shall be designed in accordance with the Storm Water Ordinance and Chapter 5 of the new Engineering Design Manual.
- 21. Provide a 20-foot wide access easement for maintenance over the pretreatment structure.
- 22. An off-site drainage easement may be required for the storm sewer outlet that discharges directly onto the southern property. This easement would be required to be approved by the City and executed prior to stamping set approval.

Paving & Grading

- 23. Remove all paving details on sheet S3 that do not meet City standards and replace with details that meet/exceed City Standard Paving Detail requirements.
- 24. Detectable warning plates are required at all barrier free ramps, hazardous vehicular crossings and other areas where the sidewalk is flush with the adjacent drive or parking pavement. The barrier-free ramps shall comply with current MDOT specifications for ADA Sidewalk Ramps. Provide the latest version of the MDOT standard detail for detectable surfaces.
- 25. Verify the slopes along the ingress/egress routing to the building from the barrier-free stalls. All barrier-free stalls shall comply with Michigan Barrier-Free regulations.

- 26. Provide existing and proposed contours on the Grading Plan at the time of the Final Site Plan submittal.
- 27. The grade of the drive approach shall not exceed 2-percent within the first 25 feet of the intersection. Provide spot grades as necessary to establish this grade.
- 28. Provide additional spot grades as necessary to demonstrate that a minimum 5-percent slope away from the building is provided for a minimum distance of ten feet around the perimeter of the building.
- 29. Provide the standard MDOT detail 'M' approach at the Haggerty Road driveway.

Soil Erosion and Sediment Control

30. A SESC permit is required. A full review has not been completed at this time. Please address the comments below and submit a SESC permit application under separate cover. The application can be found on the City's website at http://cityofnovi.org/Reference/Forms-and-Permits.aspx.

Off-Site Easements

- 31. Any off-site utility easements anticipated must be executed **prior to final approval of the plans**. If you have not already done so, drafts of the easements and a recent title search shall be submitted to the Community Development Department as soon as possible for review, and shall be approved by the Engineering Division and the City Attorney prior to executing the easements.
- 32. Approval from the neighboring property owner for the work associated with the off-site storm sewer outlet shall be forwarded to the Engineering Division prior to site plan approval.

The following must be submitted with the Final Site Plan:

- 33. A letter from either the applicant or the applicant's engineer must be submitted with the Stamping Set highlighting the changes made to the plans addressing each of the comments listed above <u>and indicating the revised sheets involved</u>. Additionally, a statement must be provided stating that all changes to the plan have been discussed in the applicant's response letter.
- 34. An itemized construction cost estimate must be submitted to the Community Development Department for the determination of plan review and construction inspection fees. This estimate should only include the civil site work and not any costs associated with construction of the building or any demolition work. *The estimate must be itemized* for each utility (water, sanitary, storm sewer), on-site paving (square yardage), right-of-way paving (including proposed right-of-way), grading, and the storm water basin (basin construction, control structure, pre-treatment structure and restoration).

The following must be submitted with the Stamping Set:

(Please note that all documents must be submitted together as a package with the Stamping Set submittal with a legal review transmittal form that can be found on the City's website. Partial submittals will <u>not</u> be accepted.)

- 35. A draft copy of the Storm Drainage Facility Maintenance Easement Agreement (SDFMEA), as outlined in the Storm Water Management Ordinance, must be submitted to the Community Development Department. Once the agreement is approved by the City's Legal Counsel, this agreement will then be sent to City Council for approval/acceptance. The SDFMEA will then be recorded at the office of the Oakland County Register of Deeds. This document is available on our website.
- 36. A draft copy of the 20-foot wide access easement for the sanitary sewer monitoring manhole to be constructed onsite must be submitted to the Community Development Department. This document is available on our website.
- 37. A draft copy of the warranty deed for the additional proposed right-of-way along Haggerty Road must be submitted for review and acceptance by the City.
- 38. A 20-foot wide easement where storm sewer or surface drainage crosses lot boundaries must be shown on the Exhibit B drawings of the Master Deed.
- 39. Executed copies of approved off-site utility easements.

The following must be addressed prior to construction:

- 40. A pre-construction meeting shall be required prior to any site work being started. Please contact Sarah Marchioni in the Community Development Department to setup a meeting (248-347-0430).
- 41. A City of Novi Grading Permit will be required prior to any grading on the site. This permit will be issued at the pre-construction meeting (no application required). No fee is required for this permit.
- 42. Material certifications must be submitted to Spalding DeDecker for review prior to the construction of any onsite utilities. Contact Ted Meadows at 248-844-5400 for more information.
- 43. Construction inspection fees in an amount that is to be determined must be paid to the Community Development Department.
- 44. Legal escrow fees in an amount that is to be determined must be deposited with the Community Development Department. All unused escrow will be returned to the payee at the end of the project. This amount includes engineering legal fees only. There may be additional legal fees for planning legal documents.
- 45. A storm water performance guarantee in an amount equal to 120% of the cost required to complete the storm water management facilities, as

- specified in the Storm Water Management Ordinance, must be posted at the Community Development Department.
- 46. Water and Sanitary Sewer Fees must be paid prior to the pre-construction meeting. Contact the Water & Sewer Division at 248-347-0498 to determine the amount of these fees.
- 47. A street sign financial guarantee in the amount of \$400 per traffic control sign proposed must be posted at the Community Development Department. Signs must be installed in accordance with MMUTCD standards.
- 48. A Soil Erosion Control Permit must be obtained from the City of Novi. Contact Sarah Marchioni in the Community Development Department, Building Division (248-347-0430) for forms and information. The financial guarantee and inspection fees will be determined during the SESC review.
- 49. A permit for all proposed work activities within the road right-of-way must be obtained from the City of Novi. This application is available from the City Engineering Division or on the City website and can be filed once the Final Site Plan has been submitted. Please contact the Engineering Division at 248-347-0454 for further information. Please submit the cover sheet, standard details and plan sheets applicable to the permit only.
- 50. A permit for work within the road right-of-way of Haggerty Road must be obtained from the Road Commission for Oakland County (RCOC). Please contact the RCOC (248-858-4835) directly with any questions. The applicant must forward a copy of this permit to the City. Provide a note on the plans indicating all work within the road right-of-way will be constructed in accordance with the RCOC standards.
- 51. An inspection permit for the sanitary sewer tap must be obtained from the Oakland County Water Resource Commissioner (OCWRC).

<u>The following must be addressed prior to issuance of a Temporary Certificate of Occupancy (TCO) approval for the development:</u>

- 52. The amount of the incomplete site work performance guarantee for any outstanding site improvement items (limited to top course of pavement and other minor items), is calculated at 1.2 times the amount required to complete the site improvements (as specified in the Performance Guarantee Ordinance).
- 53. All easements and agreements referenced above must be executed, notarized and approved by the City Attorney and Engineering Division.
- 54. A Bill of Sale for the utilities conveying the improvements to the City of Novi must be submitted to the Community Development Department. This document is available on our website.

- 55. The City's consultant Engineer Spalding DeDecker will prepare the record drawings for this development. The record drawings will be prepared in accordance with Article XII, Design and Construction Standards, Chapter 11 of the Novi Code of Ordinances.
- 56. Submit to the Community Development Department, Waivers of Lien from any parties involved with the installation of each utility as well as a Sworn Statement listing those parties and stating that all labor and material expenses incurred in connection with the subject construction improvements have been paid.
- 57. Submit an up-to-date Title Policy (dated within 90 days of City Council consideration of acceptance) for the purpose of verifying that the parties signing the Easement and Bill of Sale documents have the legal authority to do so. Please be sure that all parties of interest shown on the title policy (including mortgage holders) either sign the easement documents themselves or provide a Subordination Agreement. Please be aware that the title policy may indicate that additional documentation is necessary to complete the acceptance process.
- Provide a warranty deed for the additional proposed road right-of-way along Haggerty Road for acceptance by the City.

<u>Prior to preparing stamping sets</u>, the Applicant is advised to provide any revised sheets directly to the Engineering Division for an informal review and approval.


To the extent this review letter addresses items and requirements that require the approval of or a permit from an agency or entity other than the City, this review shall not be considered an indication or statement that such approvals or permits will be issued.

Please contact Kate Richardson at (248) 347-0586 with any questions.

Kate Richardson, EIT Plan Review Engineer

cc: Sri Komaragiri, Community Development

Ben Croy, PE; Engineering Victor Boron, Engineering





PLAN REVIEW CENTER REPORT

January 29, 2020

Revised PRO Concept Plan - Landscaping

Triangle Place

Review TypeProject NumberPRO Concept Plan Landscape ReviewJZ19-0017

Property Characteristics

• Site Location: East of Haggerty, North of 8 Mile Road

• Site Zoning: OS-1 with PRO

Adjacent Zoning: East: Farmington Hills Commercial, South: FS, West: OSC

Plan Date: January 14, 2020

Recommendation:

This project is **recommended for approval for PRO Concept Plan**. There are two deviations required due to the existing site utility easements that are supported by staff.

LANDSCAPE DEVIATIONS REQUIRED:

- 1. Deficiency of 3 canopy parking lot perimeter trees. Supported by staff because underground utility easements occupy 90lf of parking lot perimeter.
- 2. Deficiency in required greenbelt plantings (2 large evergreen or canopy trees and 3 subcanopy trees between building and Haggerty Road. Supported by staff because the trees can't be planted in in the 90ft wide gas pipeline easements.
- 3. Lack of required greenbelt plantings in the narrow strip of land south of the parking lot. This deviation is supported by staff because there is insufficient room to plant the required trees.
- 4. Lack of greenbelt berm. Supported by staff because proposed hedge will be more attractive and fit with the site better than a berm would.

Please show these deviations on Sheet L-1.

Ordinance Considerations

This project was reviewed for conformance with Chapter 37: Woodland Protection, Zoning Article 5.5 Landscape Standards, the Landscape Design Manual and any other applicable provisions of the Zoning Ordinance. Items in **bold** below must be addressed and incorporated as part of the Preliminary Site Plan submittal. Underlined items need to be addressed on Final Site Plans. Please follow guidelines of the Zoning Ordinance and Landscape Design Guidelines. This review and the Landscape Chart are summaries and are not intended to substitute for any Ordinance.

EXISTING ELEMENTS

Existing Soils (Preliminary Site Plan checklist #10, #17)

Please provide.

Existing and proposed overhead and underground utilities, including hydrants.(LDM 2.e.(4))

Provided

Existing Trees and Tree Protection (Sec 37 Woodland Protection, Preliminary Site Plan checklist #17 and LDM 2.3 (2))

- 1. There are no existing trees on the site.
- 2. Offsite trees very close to the property line are protected with silt fence.

LANDSCAPING REQUIREMENTS

Adjacent to Public Rights-of-Way - Berm (Wall) & Buffer (Zoning Sec. 5.5.3.B.ii and iii)

- 1. A 20 foot wide greenbelt is required between parking and the right-of-way. 20'7" minimum greenbelt is provided.
- 2. A 3 foot tall berm is required between parking and the right-of-way. No berm is provided but evergreen hedges are provided to screen the parking. *Staff supports this deviation, but* please add additional screening north of the sidewalk along the parking since the parking is very visible from Haggerty due to the configuration of the site.
- 3. Based on the frontage, less the width of the drive and utility easements, 4 canopy trees or large evergreen trees are required and 5 evergreens are provided. Also based on the frontage, 6 subcanopy trees are required and 9 are provided. If the applicant wishes to revise the plan to reduce the number of trees provided to more closely meet the requirement, they may do so.
- 4. A landscape deviation for 2 canopy trees and 3 subcanopy trees that can't be planted within the 90lf wide gas pipe line easements would be supported by staff.
- 5. As there is insufficient room in the greenbelt sliver south of the driveway for plantings, that 95 lf of greenbelt does not have to have greenbelt landscaping (but it does need to have street trees). **This is a landscape deviation** but *it is supported by staff due to the lack of room for the required trees.*

Street Tree Requirements (Zoning Sec. 5.5.3.E.i.c and LDM 1.d.)

- 1. Based on the frontage, net of the entrance and utility easements, 7 street trees are required and 7 are provided within the right-of-way. If the Road Commission for Oakland County rules that any or all of the proposed street trees can't be planted, approval is not required to not plant them, but a copy of the ruling must be provided to the City.
- 2. 4 additional street trees south of the property are proposed as a public benefit.

Parking Lot Landscape (Zoning Sec. 5.5.3.C.)

- 1. Based on the paved vehicular use areas in the parking lots, 361sf of interior landscape area and 2 canopy trees are required (1 per 200 sf of paved area). 2 canopy trees are provided in the in the southwest and northeast corners of the parking lot.
- 2. Please move the northeast corner tree to the northwest corner of the parking lot (5 feet spacing from underground utility lines must be provided).

Parking Lot Perimeter Canopy Trees (Zoning Sec. 5.5.3.C.(3) Chart footnote)

- 1. Based on the 231lf perimeter, 7 canopy trees are required. 4 canopy trees are provided.
- 2. A landscape deviation can be requested for the 90lf of perimeter located within the utility easements (3 trees) where canopy trees can't be planted. It would be supported by staff.

<u>Building Foundation Landscape (Zoning Sec 5.5.3.D.)</u>

- 1. Based on the building perimeter of 231 lf, 1849 sf of foundation landscaping is required at the base of the building and 1849sf is provided.
- 2. Approximately 83% of the building foundation facing the road is landscaped. This exceeds the 60% requirement.

Storm Basin Landscape (Zoning Sec 5.5.3.E.iv and LDM 1.d.(3)

- 1. An underground detention system is provided.
- 2. A 280lf line of native shrubs along the west side of the detention pond across Haggerty is provided as a public benefit.

<u>Transformer/Utility Box and Fire Hydrant Plantings (LDM 1.3 from 1-5, Zoning Sec 5.5.3.C.ii.d</u> The utility box shown at the northeast corner of the building is properly screened.

OTHER REQUIREMENTS

Plant List, Notations and Details (LDM 2.h. and t.)

Please see the comments regarding the notes, details and plant list on the Landscape Chart.

Cost estimates for Proposed Landscaping (LDM 2.t.)

Provided

Irrigation (LDM 1.a.(1)(e) and 2.s)

An irrigation plan for all landscaped areas must be provided in Final Site Plans, electronic stamping sets at the latest.

Proposed topography. 2' contour minimum (LDM 2.e.(1))

- 1. Proposed spot elevations are provided on Sheet S3.
- 2. Proposed contours are shown on the Landscape Plan.

Snow Deposit (LDM.2.q.)

Ml Meady

Provided

Corner Clearance (Zoning Sec 5.9)

The RCOC clear vision zone is provided.

If the applicant has any questions concerning the above review or the process in general, please do not hesitate to contact me at 248.735.5621 or rmeader@cityofnovi.org.

Rick Meader - Landscape Architect

PRO CONCEPT PLAN LANDSCAPE REVIEW SUMMARY CHART

Review Date: January 29, 2020

Project Name: JZ19-17: TRIANGLE PLACE

Plan Date: January 14, 2020

Prepared by: Rick Meader, Landscape Architect E-mail: rmeader@cityofnovi.org;

Phone: (248) 735-5621

Items in **Bold** need to be addressed by the applicant before approval of the Preliminary Site Plan. Underlined items need to be addressed for Final Site Plan.

LANDSCAPE DEVIATIONS REQUIRED:

- 1. Deficiency of 3 canopy parking lot perimeter trees. Supported by staff because underground utility easements occupy 90lf of parking lot perimeter.
- 2. Deficiency in required greenbelt plantings (2 large evergreen or canopy trees and 3 subcanopy trees between building and Haggerty Road. Supported by staff because the trees can't be planted in in the 90ft wide gas pipeline easements.
- 3. Lack of required greenbelt plantings in the narrow strip of land south of the parking lot. This deviation is supported by staff because there is insufficient room to plant the required trees.
- 4. Lack of greenbelt berm. Supported by staff because proposed hedge will be more attractive and fit with the site better than a berm would.

Please show these deviations on Sheet L-1.

Item	Required	Proposed	Meets Code	Comments		
Landscape Plan Requi	Landscape Plan Requirements (LDM (2)					
Landscape Plan (Zoning Sec 5.5.2, LDM 2.e.)	 New commercial or residential developments Addition to existing building greater than 25% increase in overall footage or 400 SF whichever is less. 1"=20' minimum with proper North. Variations from this scale can be approved by LA Consistent with plans throughout set 	Scale: 1"=20'	Yes			
Project Information (LDM 2.d.)	Name and Address	Location map on cover sheet	Yes	Please copy the location map to the Landscape Plan. It can be smaller than it is on S2.		
Owner/Developer Contact Information (LDM 2.a.)	Name, address and telephone number of the owner and developer or association	Yes	Yes			

Item	Required	Proposed	Meets Code	Comments
Landscape Architect contact information (LDM 2.b.)	Name, Address and telephone number of RLA	Yes	Yes	
Sealed by LA. (LDM 2.g.)	Requires original signature	Yes	Yes	Original signature required on stamping sets.
Miss Dig Note (800) 482-7171 (LDM.3.a.(8))	Show on all plan sheets	Yes	Yes	
Zoning (LDM 2.f.)	Include all adjacent zoning	Site: FS Proposed: OS-1 with PRO East: Farmington Hills Commercial South: FS West: OSC	No	Please show adjacent properties' zoning on the landscape plan.
Survey information (LDM 2.c.)	Legal description or boundary line surveyExisting topography	 Legal description on Sheet S1. Existing topography on Sheet S2. 	Yes	
Existing plant material Existing woodlands or wetlands (LDM 2.e.(2))	 Show location type and size. Label to be saved or removed. Plan shall state if none exists. 	None on siteAdjacent site has trees near border.	Yes	
Soil types (LDM.2.r.)	 As determined by Soils survey of Oakland county Show types, boundaries 	No	No	Please provide somewhere in site plan set
Existing and proposed improvements (LDM 2.e.(4))	Existing and proposed buildings, easements, parking spaces, vehicular use areas, and R.O.W	Yes	Yes	
Existing and proposed utilities (LDM 2.e.(4))	Overhead and underground utilities, including hydrants	 Storm structures, underground utilities and easement lines are shown. Light posts are shown. 	Yes	
Proposed grading. 2' contour minimum (LDM 2.e.(1))	Provide proposed contours at 2' interval	 Proposed contours are shown on the landscape plan Relative spot elevations are shown on Sheet S3. 	Yes	

Item	Required	Proposed	Meets Code	Comments
Snow deposit (LDM.2.q.)	Show snow deposit areas on plan	Yes	Yes	
LANDSCAPING REQUIRE	MENTS			
Parking Area Landscap	e Requirements LDM 1.c. &	Calculations (LDM 2.0	.)	
General requirements (LDM 1.c)	Clear sight distance within parking islandsNo evergreen trees	Yes	Yes	
Name, type and number of ground cover (LDM 1.c.(5))	As proposed on planting islands	Sod is proposed on entire site.	Yes	
General (Zoning Sec 5.	5.3.C.ii)			
Parking lot Islands (a, b. i)	 A minimum of 200 SF with a canopy tree planted in it to qualify 6" curbs Islands minimum width 10' BOC to BOC 	No interior islands are proposed but corners meet the requirements.	Yes	
Curbs and Parking stall reduction (c)	Parking stall can be reduced to 17' and the curb to 4" adjacent to a sidewalk of minimum 7 ft.	Yes	Yes	
Contiguous space limit (i)	Maximum of 15 contiguous spaces	Largest bay is 9 spaces	Yes	
Plantings around Fire Hydrant (d)	 No plantings with matured height greater than 12' within 10 ft. of fire hydrants Trees at least 10 feet from other utility structures, 5 feet from underground lines 	 Fire hydrants are at extreme northern corner of site, off site, and across Haggerty Road. All trees are located at least 10 feet from utility structures. 	Yes	
Landscaped area (g)	Areas not dedicated to parking use or driveways exceeding 100 sq. ft. shall be landscaped	Yes	Yes	All areas not otherwise landscaped are to be sodded.
Clear Zones (LDM 2.3.(5))	25 ft corner clearance required. Refer to Zoning Section 5.5.9	The RCOC clear vision zones are shown and no trees are proposed within them.	Yes	
	OS-2, OSC, OST, B-1, B-2, B-3 district (Zoning Sec 5.5.3.C.		C-1, RC, Sp	ecial Land Use or non-
A = Total square footage of vehicular use area up to 50,000 sf x 7.5%	■ A = x 7.5% = sf ■ x * 7.5% = A sf ■ A = (4817)*.075 = 361sf			

Item	Required	Proposed	Meets Code	Comments
B = Total square footage of additional paved vehicular use areas over 50,000 SF) x 1 %	■ B = (VUA – 50000) x 1% = B sf	NA		
Category 2: For: I-1 and	I I-2 (Zoning Sec 5.5.3.C.iii)			
A. = Total square footage of vehicular access area x 5%	■ A = 5% x xx sf = xx sf	NA		
B= Total square footage of additional paved vehicular use areas over 50,000 SF x 0.5%	■ B = (VUA – 50000) *0.5% = B SF	NA		
All Categories				
C = Total square footage of landscaped islands C = A+B	■ A + B = C SF ■ 361 + 0 = 361 sf	600 sf in parking lot corners	Yes	
D = C/200 Number of canopy trees required	■ 361/200 = 2 Trees	2 canopy trees in east corners	Yes	Please move the interior tree in the northeast corner to the northwest corner and spread the 4 perimeter trees on the east out more. The northwest corner will provide more shade to the lot in the hot afternoons and make the site look better from the road.
Perimeter Green space	 1 Canopy tree per 35 If (231-90)If/35 = 4 deciduous canopy trees 90If is within existing utility easements where trees can't be planted. 	4 canopy trees	No	The deviation to not include the 90lf length in the calculation (3 trees) is supported by staff.
Parking land banked	NA	None		

Berms, Walls and ROW Planting Requirements

Berms

- All berms shall have a maximum slope of 33%. Gradual slopes are encouraged. Show 1ft. contours
- Berm should be located on lot line except in conflict with utilities.
- Berms should be constructed with 6" of top soil.

Residential Adjacent to Non-residential	(Sec 5 5 3 A) & (IDM 1 a)
residential Adiacent to Non-residential	(SEC S.S.S.A) & (LDIVI I.a)

Berm requirements	Site is not adjacent to	None	Yes	
-------------------	-------------------------	------	-----	--

Item	Required	Proposed	Meets Code	Comments
(Zoning Sec 5.5.A)	residentially zoned property so no buffering berm is required.			
Planting requirements (LDM 1.a.)	LDM Novi Street Tree List	NA		
Adjacent to Public Righ	ts-of-Way (Sec 5.5.B) and (LDM 1.b)		
Berm requirements (Zoning Sec 5.5.3.A.(5))	 Adjacent to parking: 3 ft tall berm with 3 ft crest Not adj to parking: no berm 	 Bayberry hedges are provided along the north section of the property, outside of the gas line easements. Junipers are provided as screening between the parking lot and the road. 	Yes	 As the OS-1 district does not require a hedge for frontage not adjacent to parking, the bayberry hedges are not required and can be removed if desired. Using a hedge instead of a berm between the parking lot and Haggerty Road is a landscape deviation. It is supported by staff as the proposed berm will be more attractive screening than a berm would be. Due to the orientation of the road and parking lot, please add a line of screening landscaping such as ornamental grasses on the north side of the parking lot sidewalk, since a hedge can't be planted in the easement, to screen the parking lot from southbound Haggerty Road.
Cross-Section of Berms	(LDM 2.j)			
Slope, height and width	 Label contour lines Maximum 33% Constructed of loam with 6" top layer of topsoil 	No berms are provided so no cross section is provided.	Yes	
Type of Ground		NA		

Item	Required	Proposed	Meets Code	Comments
Cover				
Setbacks from Utilities	Overhead utility lines and 15 ft. setback from edge of utility or 20 ft. setback from closest pole	NA		 Underground utility lines extending the length of the property provide limitations to normal landscaping requirements. No overhead lines exist on the property.
Walls (LDM 2.k & Zoning	Sec 5.5.3.vi)			
Material, height and type of construction footing	Freestanding walls should have brick or stone exterior with masonry or concrete interior	A retaining wall is proposed at the south border.	NA	
Walls greater than 3 ½ ft. should be designed and sealed by an Engineer				Retaining wall will be reviewed with building plans.
ROW Landscape Scree	ning Requirements (Sec 5.5.	3.B. ii)		
Greenbelt width (2)(3) (5)	Adjacent to parking:20 feetNot adjacent to parking: 25 feet	20'7"	Yes	
Min. berm crest width	 Adjacent to parking: 3 feet Not adjacent to parking: none 	No berm	No	 A landscape deviation is required for the lack of the berm between parking and Haggerty Road. It is supported by staff because the proposed hedge will provide more attractive screening than the small berm would. Please add screening vegetation on the north side of the parking lot to screen it from southbound Haggerty Road.
Minimum berm height (9)	Adjacent to parking: 3 feetNot adjacent to parking: none	No bermEvergreen hedge between road and parking lot	Yes	

Item	Required	Proposed	Meets Code	Comments
3' wall	• (4)(7)	NA – no wall is proposed in right- of-way		
Canopy deciduous or large evergreen trees Notes (1) (10)	 Adj to Pkg: 1 tree per 35 If (65-30)35/35= 1 tree Not adj to Pkg: 1 tree per 60 If (278-90)/60= 3 trees 90If is in easements (3 trees) 95If is in front of detention pond to south without sufficient room for planting (3 trees) 	5 large evergreen trees	No	 A landscape deviation for the 90lf in the utility easements (2 trees) can be requested to deduct that footage from the calculation. It would be supported by staff. A landscape deviation for the lack of trees in the 95lf strip of greenbelt south of the parking lot is also required. It is supported by staff due to the lack of room for the required trees.
Sub-canopy deciduous trees Notes (2)(10)	 Adj to Pkg: 1 tree per 20 If (65-30)/20= 2 trees Not adj to Pkg: 1 tree per 60 If (278-90)/40= 5 trees 90If is in easements (5 trees) 95If is in front of detention pond to south without sufficient room for planting (5 trees) 	9 trees	Yes	See above.
Canopy deciduous trees in area between sidewalk and curb (Novi Street Tree List)	 1 tree per 35 lf (278-90+95-30)/35= 7 trees 	7 trees + 4 additional trees in front of detention pond per original PRO agreement	Yes	3 trees are located just on the property due to the location of the sidewalk. This is acceptable.
	Sec 5.5.3.E.iii & LDM 1.d (2) V, building foundation land	scape, parking lot land	dscaping a	nd LDM
Screening of outdoor storage, loading/unloading (Zoning Sec. 3.14, 3.15, 4.55, 4.56, 5.5)		No loading zone is proposed		
Transformers/Utility boxes (LDM 1.e from 1 through 5)	 A minimum of 2ft. separation between box and the plants Ground cover below 	The box at the northeast corner of the building appears to be	Yes	

Item	Required	Proposed	Meets Code	Comments			
	4" is allowed up to pad. No plant materials within 8 ft. from the doors	screened effectively.					
Building Foundation Lar	Building Foundation Landscape Requirements (Sec 5.5.3.D)						
Interior site landscaping SF	 Equals to entire perimeter of the building x 8 with a minimum width of 4 ft. 231 If x 8ft = 1849 SF 	1849 sf	Yes				
Zoning Sec 5.5.3.D.ii. All items from (b) to (e)	If visible from public street a minimum of 60% of the exterior building perimeter should be covered in green space	96/115 is landscaped (83%)	Yes				
Detention/Retention Ba	sin Requirements (Sec. 5.5.3	3.E.iv)					
Planting requirements (Sec. 5.5.3.E.iv)	 Clusters shall cover 70-75% of the basin rim area 10" to 14" tall grass along sides of basin Refer to wetland for basin mix 	 No above-ground detention is provided. A 280lf line of native shrubs along the east side of the detention pond across Haggerty Road is proposed as a public benefit. 	Yes				
LANDSCAPING NOTES, I	DETAILS AND GENERAL REQU	JIREMENTS					
•	ze City of Novi Standard No	otes	T	I			
Installation date (LDM 2.1. & Zoning Sec 5.5.5.B)	Provide intended date	Between March 15 and Nov 15	Yes				
Maintenance & Statement of intent (LDM 2.m & Zoning Sec 5.5.6)	 Include statement of intent to install and guarantee all materials for 2 years. Include a minimum one cultivation in June, July and August for the 2-year warranty period. 	Yes	Yes	Please change the City of Novi Landscape Note #7 on L-2 to state that failing plant material shall be replaced within 3 months, not 1 year.			
Plant source (LDM 2.n & LDM 3.a.(2))	Shall be northern nursery grown, No.1 grade.	Yes	Yes				
Irrigation plan (LDM 2.s.)	 A fully automatic irrigation system and a method of draining is 	A note has been added.	Yes	The irrigation plan or alternative watering plans must be provided			

Item	Required	Proposed	Meets Code	Comments
	required with Final Site Plan Alternative means of providing sufficient water for establishment and long-term survival may be proposed.			in Final Site Plans.
Other information (LDM 2.u)	Required by Planning Commission	NA		
Establishment period (Zoning Sec 5.5.6.B)	2 yr. Guarantee	Yes	Yes	
Approval of substitutions. (Zoning Sec 5.5.5.E)	City must approve any substitutions in writing prior to installation.	Yes	Yes	
Plant List (LDM 2.h.) - In	clude all cost estimates			
Quantities and sizes		Yes	Yes	
Root type	■ Refer to LDM	Yes	Yes	
Botanical and common names	suggested plant list Tree Diversity should follow guidelines of LDM Section 4 At least 50% of species used should be native	 12 of 20 species (60%) used are native to Michigan. The tree diversity is acceptable. 	Yes	
Type and amount of lawn	to Michigan.	Sod	Yes	
Cost estimate (LDM 2.t)	For all new plantings, mulch and sod as listed on the plan	Yes	Yes	
Planting Details/Info (LE	OM 2.i) - Utilize City of Novi	Standard Details		
Canopy Deciduous Tree		Yes	Yes	
Evergreen Tree		Yes	Yes	
Shrub	Refer to LDM for detail	Yes	Yes	
Perennial/ Ground Cover	drawings	Yes	Yes	
Tree stakes and guys. (Wood stakes, fabric guys)		Yes	Yes	
Tree protection fencing	Located at Critical Root Zone (1' outside of dripline)	Silt fence is proposed along the eastern property line will protect offsite trees.	Yes	Any off-site trees that are damaged during the construction will need to be replaced by the applicant.
Other Plant Material Re			T	
General Conditions (LDM 3.a)	Plant materials shall not be planted within 4 ft. of property line	Yes	Yes	


January 29, 2020

JZ19-0017: Triangle Place Landscape Review

Item	Required	Proposed	Meets Code	Comments
Plant Materials & Existing Plant Material (LDM 3.b)	Clearly show trees to be removed and trees to be saved.	NA - No existing plant materials are on site.		
Landscape tree credit (LDM3.b.(d))	Substitutions to landscape standards for preserved canopy trees outside woodlands/wetlands should be approved by LA. Refer to Landscape tree Credit Chart in LDM	No		
Plant Sizes for ROW, Woodland replacement and others (LDM 3.c)	Canopy Deciduous shall be 3" and sub-canopy deciduous shall be 2.5" caliper. Refer to section for more details	Yes	Yes	
Plant size credit (LDM3.c.(2))	NA	No		
Prohibited Plants (LDM 3.d)	No plants on City Invasive Species List	None are proposed	Yes	
Recommended trees for planting under overhead utilities (LDM 3.e)	Label the distance from the overhead utilities	NA		There are no overhead lines on the site.
Collected or Transplanted trees (LDM 3.f)		No		
Nonliving Durable Material: Mulch (LDM 4)	 Trees shall be mulched to 4"depth and shrubs, groundcovers to 3" depth Specify natural color, finely shredded hardwood bark mulch. Include in cost estimate. Refer to section for additional information 	Yes	Yes	

NOTES:

- 1. This table is a working summary chart and not intended to substitute for any Ordinance or City of Novi requirements or standards.
- 2. The section of the applicable ordinance or standard is indicated in parenthesis. For the landscape requirements, please see the Zoning Ordinance landscape section 5.5 and the Landscape Design Manual for the appropriate items under the applicable zoning classification.
- 3. Please include a written response to any points requiring clarification or for any corresponding site plan modifications to the City of Novi Planning Department with future submittals.





To:

Barbara McBeth, AICP City of Novi 45175 10 Mile Road Novi, Michigan 48375

CC:

Sri Komaragiri, Lindsay Bell, Kate Richardson, Madeleine Kopko, Victor Boron AECOM 27777 Franklin Road Southfield MI, 48034 USA aecom.com

Project name:

JZ19-17 Triangle Place Revised PRO Concept Plan Traffic Review

From: AECOM

Dotos

Date: March 4, 2020

Memo

Subject: JZ19-17 Triangle Place Revised PRO Concept Plan Traffic Review

The revised PRO concept site plan was reviewed to the level of detail provided and AECOM recommends **approval** for the applicant to move forward with the condition that the comments provided below are adequately addressed to the satisfaction of the City.

GENERAL COMMENTS

- 1. The applicant, ACR Investments, LLC, is proposing a 2,420 SFT office facility on the east side of Haggerty Road, between 8 Mile Road and Orchard Hill Place.
- 2. Haggerty Road is under the jurisdiction of the Road Commission for Oakland County (RCOC).
- 3. The parcel is currently zoned FS (Freeway Services). The applicant is proposing a PRO to change the zoning to B-3 (General Business).
- 4. Summary of traffic-related waivers/variances:
 - a. A deviation will be required for a lack of a loading zone.
 - b. A deviation will be required for parking setback.

TRAFFIC IMPACTS

1. AECOM performed an initial trip generation based on the ITE Trip Generation Manual, 10th Edition, as follows.

ITE Code: 712 - Small Office Building

Development-specific Quantity: 2,420 SF Gross Floor Area

Zoning Change: FS to B-3

Trip Generation Summary							
	Estimated Trips	Estimated Peak- Direction Trips	City of Novi Threshold	Above Threshold?			
AM Peak-Hour Trips	5	4	100	Yes			

PM Peak-Hour Trips	6	4	100	No
Daily (One- Directional) Trips	39	N/A	750	No

- 2. The number of trips does not exceed the City's threshold of more than 100 trips in the AM or PM peak hour or the daily trips threshold.
- 3. AECOM recommends performing the following traffic impact study in accordance with the City's requirements.

Trip Impact Study Recommendation				
Type of Study:	Justification			
Rezoning Traffic Study (RTS)	Applicant is proposing rezoning the site and has submitted an RTS, which is reviewed in a separate letter dated May 17, 2019. AECOM requests an addendum to that RTS that includes trip generation for the existing zoning to complete the RTS requirements, to be submitted with the final site plan.			

EXTERNAL SITE ACCESS AND OPERATIONS

The following comments relate to the external interface between the proposed development and the surrounding roadway(s).

- 1. The applicant is proposing one driveway on Haggerty Road.
 - a. The proposed radii is within the range provided in Figure IX.1 of the City's Code of Ordinances. However, it is the extreme end of the allowable range. The applicant should consider changing it to match the standard of 20' radii or provide narrative on why a radius of 35' is required at the driveway entrance.
 - b. The 31' width is within the allowable range for driveway widths, as provided in Figure IX.1 of the City's Code of Ordinances. However, the applicant should consider changing the driveway width to the standard of 30' or provide narrative on why a width of 31' is required.
- 2. The applicant is proposing tapers and an additional lane on Haggerty Road.
 - a. The applicant should dimension the taper length *along the road centerline*, not along the taper. The lane lengths should also be dimensioned. Standard dimensions may be found in section 6.7.3 of RCOC's Permit Specifications, however they are identical to the standards and ranges that are provided in Figure IX.11 of the Citv's Code of Ordinances.
- 3. The applicant should include sight distance measurements for the driveway along Haggerty Road. If the minimum required sight distance cannot be met, a deviation may be required. Refer to Figure VIII-E of the City's Code of Ordinances for more information.
- 4. The applicant should dimension the driveway spacing along Haggerty Road. Section 11.216.d and Figure IX.12 of the City's Code of Ordinances require 230' driveway spacing for same side commercial approaches on a road with a speed limit of 45 mph.
- 5. There is existing sidewalk along Haggerty Road for a portion of the length of the property and the applicant is proposing tying into the existing sidewalk, with sidewalk ramps at the proposed driveway.

INTERNAL SITE OPERATIONS

The following comments relate to the on-site design and traffic flow operations.

- 1. General Traffic Flow
 - a. The applicant has not provided the size and location of the proposed loading zone but indicated in the project narrative that large deliveries are not anticipated. As stated in Section 5.4.1 of the City's Zoning

- Ordinance, in B districts, a loading space shall be provided at a ratio of ten (10) square feet per front foot of building up to a maximum of 360 square feet. The applicant is seeking a deviation for no loading zone.
- b. The applicant has indicated aisle widths throughout the site that meet the minimum requirement.
- c. The applicant has indicated one trash receptacle location on the southeast side of the site.
 - i. The trash receptacle is not accessible by vehicles, being up the curb and adjacent to the building. The applicant should confirm that this location is acceptable to the trash collectors for the site.
- d. The applicant could consider reducing the radius of the southwest corner of the parking lot to increase green space.

2. Parking Facilities

- a. The applicant is proposing 15 parking spaces. The applicant should refer to Section 5.2.12 of the City's Zoning Ordinance as well as the Planning Review Letter for parking quantity requirements.
- b. The applicant has ensured that there are no more than 15 parking spaces adjacent to each other without an island.
- c. The applicant has indicated 17' long parking spaces.
 - i. The applicant has indicated 4" curbs at the 17' parking spaces.
 - ii. The applicant has proposed one (1) accessible space that has been designated as van accessible.
 - iii. The accessible parking space dimensions are in compliance with City standards.
- d. The parking spaces do not meet the 25' setback from the ROW as required in section 5.3.13 of the Zoning Ordinance. A deviation will be required for a reduced parking setback. AECOM would support this deviation.
- e. Two (2) bicycle parking spaces are required per Section 5.16.1 of the City's Zoning Ordinance and the applicant is proposing three (3) spaces.
 - The applicant has indicated the layout of bicycle parking. However, it should be revised to reflect the dimensions listed for the bicycle parking in the site plan and accurate reflect the number of spaces.
 - ii. The applicant should revise the design of the bicycle rack to ensure compliance with the 36" minimum height requirement per Section 5.16.5.B of the City's Zoning Ordinance.
 - iii. The applicant should note that a 6' path is required from the bicycle parking to the street. The 7' sidewalk connecting the bicycle parking to the road is not sufficient due to the 2' clear overhang that is included from the parking spaces abutting it. The portion of the sidewalk from the bicycle parking to the sidewalk along Haggerty Road should be increased to 8' wide to accommodate the 2' clear overhang and the 6' bicycle path requirements. Refer to Section 5.16 of the City's Zoning Ordinance for more information regarding the City requirements.
 - 1. The applicant could widen the route to the sidewalk ramps serving the barrier free parking space as an alternative bicycle route.

3. Sidewalk Requirements

- a. The applicant has indicated where sidewalks are proposed on the site along with dimensions.
 - i. The applicant has included a sidewalk connection to the facilities from the street.
 - ii. Generally the sidewalks throughout the site meet the required minimum of 5' wide.
 - 1. There is a 4' wide sidewalk proposed connecting the building to the sidewalk along Haggerty Road. This should be widened to at least 5'.
 - iii. Note that when a 17' parking space abuts a sidewalk, the sidewalk shall be four inches in height and a minimum of 7' wide to accommodate a 2' vehicle overhang and provide 5' of unobstructed travel way for non-motorized users.
- b. The applicant has labeled all sidewalk ramps on the plans. The applicant has included the latest Michigan Department of Transportation (MDOT) sidewalk ramp detail.
 - i. Note that sidewalk ramps are required near the accessible parking spaces.

SIGNING AND STRIPING

- 1. All on-site signing and pavement markings shall be in compliance with the Michigan Manual on Uniform Traffic Control Devices (MMUTCD). The following is a discussion of the proposed signing and striping.
 - a. The applicant has provided a signing table that includes the MMUTCD designation, quantity, and proposed size.
 - b. The proposed stop sign (R1-1) should be increased to 30" in size.
- 2. The applicant should provide notes and details related to the proposed signing.
 - a. Single signs with nominal dimensions of 12" x 18" or smaller in size shall be mounted on a galvanized 2 lb. U-channel post. Multiple signs and/or signs with nominal dimension greater than 12" x 18" shall be mounted on a galvanized 3 lb. or greater U-channel post as dictated by the weight of the proposed signs.
 - b. The applicant should indicate a bottom height of 7' from final grade for all signs installed.
 - c. The applicant should indicate that all signing shall be placed 2' from the face of the curb or edge of the nearest sidewalk to the near edge of the sign.
 - d. Traffic control signs shall use the FHWA Standard Alphabet series.
 - e. Traffic control signs shall have High Intensity Prismatic (HIP) sheeting to meet FHWA retroreflectivity requirements.
- 3. The applicant has included parking space striping notes to indicate that:
 - a. The standard parking spaces shall be striped with four (4) inch white stripes.
 - b. The accessible parking space and associated aisle should be striped with four (4) inch blue stripes.
- 4. The applicant has included a note stating that where a standard space is adjacent to an accessible space, abutting blue and white stripes shall be installed.
- 5. The applicant should provide a detail for the proposed international symbol for accessibility pavement markings that may be placed in the accessible parking space.
- 6. The applicant should remove the note about yellow hatch striping or indicate on the site plan where this hatch is proposed.

Should the City or applicant have questions regarding this review, they should contact AECOM for further clarification.

Sincerely,

AECOM

Patricia Thompson, EIT


Patricia a Thompson

Traffic Engineer

Josh A. Bocks, AICP, MBA

Josh Book

Senior Transportation Planner/Project Manager





To:

Barbara McBeth, AICP City of Novi 45175 10 Mile Road Novi, Michigan 48375

CC:

Lindsay Bell, Darcy Rechtien, Madeline Kopko, Kate Richardson

AECOM 27777 Franklin Road Southfield MI, 48034 USA aecom.com

Project name:

JSP19-21 Triangle Place 2019 PRO Rezoning Traffic Study Review Letter

From: AECOM

Date:

April 14, 2020

Memo

Subject: JSP19-21 Triangle Place 2019 PRO Rezoning Traffic Study Review Letter

The Rezoning Traffic Study for Triangle Place 2019 PRO was reviewed to the level of detail provided and AECOM **recommends approval** of the Rezoning Traffic Study.

GENERAL COMMENTS

1. The memo will provide comments on a section-by-section basis following the format of the submitted report.

BACKGROUND INFORMATION

- The traffic volume for Haggerty Road is 26,600 vehicles.
- 2. Adjacent land uses include hotel, office, retail, and restaurant.

DESCRIPTION OF REQUESTED USE

- 1. The applicant is proposing a commercial retail building.
- 2. The applicant updated the current zoning to FS, Freeway Services.

TRIP GENERATION

- 1. The applicant has provided trip generation information for the proposed development.
 - a. The applicant used average weight for the AM Peak Hour trips. It is noted that the assumption used for this property is that the tenant will not include a coffee, donut, or bagel shop. For this reasoning, it is acceptable to use the average weight rather than the fitted curve, as the numbers are more what is expected for the small space with no morning food traffic.
 - b. The land uses for existing zoning has been updated to reflect the actual existing zoning (FS).

CONCLUSIONS AND RECOMMENDATIONS

1. The proposed zoning and use is expected to generate significantly less traffic than the existing zoning.

2. The applicant has indicated that if a coffee, bagel, or donut shop requests a certificate of occupancy for the site, that the City may request a revised traffic analysis for the AM peak hour.

Should the City or applicant have questions regarding this review, they should contact AECOM for further clarification.

Sincerely,

AECOM

Patricia A. Thompson, EIT

Patricia a Thompson

Traffic Engineer

Saumil Shah, PMP, LEED AP ND

Saumin Shal

Senior Traffic Engineer/Infrastructure Planner



To:

Barbara McBeth, AICP City of Novi 45175 10 Mile Road Novi, Michigan 48375

CC:

Sri Komaragiri, Lindsay Bell, George Melistas, Darcy Rechtien, Hannah Smith, Kate Richardson AECOM 27777 Franklin Road Southfield MI, 48034 USA aecom.com

Project name:

JSP19-21 Triangle Place 2019 PRO Rezoning Traffic Study Review Letter

From: AECOM

Date:

May 17, 2019

Memo

Subject: JSP19-21 Triangle Place 2019 PRO Rezoning Traffic Study Review Letter

The Rezoning Traffic Study for Triangle Place 2019 PRO was reviewed to the level of detail provided and AECOM **recommends denial** of the Rezoning Traffic Study; the applicant should review the comments provided below and provide a revised rezoning study to the City.

GENERAL COMMENTS

1. The memo will provide comments on a section-by-section basis following the format of the submitted report.

BACKGROUND INFORMATION

- 1. The traffic volume for Haggerty Road is 26,600 vehicles.
- 2. Adjacent land uses include hotel, office, retail, and restaurant.

DESCRIPTION OF REQUESTED USE

- 1. The applicant is proposing a commercial retail building.
- The applicant states the current zoning is B-3, however the actual current zoning for the site is FS, Freeway Services.

TRIP GENERATION

- 1. The applicant has provided trip generation information for the proposed development.
 - a. The applicant used average weight for the AM Peak Hour trips, instead of fitted curve. As there are more than 20 data points, the fitted curve equation is to be used as per Figure 4.2 in the *Trip Generation Handbook*, 3rd Edition. In addition, the applicant should provide more information regarding the planned tenant, as the size of the building could allow for a more accurate prediction of trips based on usage.
 - AM Peak Hour trips with the fitted curve equation may include a bagel or coffee shop in the shopping centers used to generate the equation.
 - b. The land uses for existing zoning should be updated to reflect the actual existing zoning (FS).

CONCLUSIONS AND RECOMMENDATIONS

- 1. In summary, the RTS should be revised to reflect the currently existing zoning as well as the correct number of expected AM Peak Hour trips based on the handbook.
- 2. The applicant should review the remaining comments contained herein and provide a rezoning study to the City.

Should the City or applicant have questions regarding this review, they should contact AECOM for further clarification.

Sincerely,

AECOM

Patricia A. Thompson, EIT


Patricia a Thompson

Traffic Engineer

Josh A. Bocks, AICP, MBA

Jos Book

Senior Transportation Planner/Project Manager







March 19, 2020

City of Novi Planning Department 45175 W. 10 Mile Rd. Novi, MI 48375-3024 Façade Review Status:

Approved, Section 9 Waiver Recommended

Attn: Ms. Barb McBeth – Director of Community Development

Re: FACADE ORDINANCE – PRO Concept Plan and Preliminary Site Plan

Triangle Place, JSP19-21

Façade Region: 1, Zoning District: FS, Building Size: 2,400 S.F.

Dear Ms. McBeth:

The following is the Facade Review for PRO Concept Plan and Preliminary Site Plan Approval of the above referenced project based on the drawings prepared by MGA Architect (date not legible). The percentages of materials proposed for each façade are as shown on the table below. The maximum percentages allowed by the <u>Schedule Regulating Façade Materials</u> of Ordinance Section 5.15 are shown in the right hand column. Materials in non-compliance with the Facade Schedule, if any, are highlighted in **bold**.

Façade Region	West (Front)	South	East	North	Ordinance Maximum (Minimum)
Brick	30%	66%	47%	66%	100% (30% Min)
Asphalt Shingles	48%	7%	46%	7%	25%
Stone	6%	0%	0%	0%	50%
EIFS	2%	1%	0%	1%	25%
Painted Trim	3%	15%	2%	15%	15%
Split Faced CMU	4%	6%	5%	6%	10%
Awnings, Standing Seam Metal	7%	5%	0%	5%	10%

As shown above the percentage of Asphalt Shingles exceeds the maximum percentage allowed by the Façade Ordinance on the west and east façades. Asphalt Shingles are allowed up to 50% on "residential style architecture" (footnote 14). However, in this case the building cannot be considered residential style architecture due to the storefront windows, awnings, and other features not typically found on residential structures. A Section 9 Waiver is therefore required for this deviation. No sample board was provided at the time of this review.

Recommendation – The percentage of Asphalt Shingles is consistent with the Section 9 Waiver previously granted by the Planning Commission during their April 30, 2008 meeting. The applicant has replaced the wood siding with brick as was a condition of that approval. It is our recommendation that the overall architectural design is consistent with the intent and purpose of the Façade Ordinance. A Section 9 Waiver is therefore recommended for the overage of Asphalt Shingles. This is contingent upon the applicant providing the sample board required by Section 5.15.4.D of the Ordinance, not less than 5 days prior to the Planning Commission Meeting.

Notes to the Applicant:


- 1. Façade Ordinance requires inspection(s) for all projects. Materials displayed on the approved sample board will be compared to materials delivered to the site. It is the applicant's responsibility to request the inspection of each façade material at the appropriate time. Inspections may be requested using the Novi Building Department's Online Inspection Portal with the following link. Please click on "Click here to Request an Inspection" under "Contractors", then click "Façade". http://www.cityofnovi.org/Services/CommDev/OnlineInspectionPortal.asp.
- 2. No roof- top equipment or screening is indicated on the drawings. The applicant should note that all roof-top appurtenances must be full screened from view from all vantage points both on and off site using materials compliant with the Façade Ordinance.

If you have any questions regarding this project please do not hesitate to call.

Sincerely,

DRN & Associates, Architects PC

Douglas R. Necci, AIA





CITY COUNCIL

Mayor

Bob Gatt

Mayor Pro Tem Dave Staudt

Andrew Mutch

Laura Marie Casey

Kelly Breen

Hugh Crawford

Justin Fischer

City Manager Peter E. Auger

Director of Public Safety Chief of PoliceDavid E. Molloy

Fire Chief

Jeffery R. Johnson

Assistant Chief of Police

Erick W. Zinser

Assistant Chief of Police

Scott R. Baetens

Assistant Fire Chief John B. Martin January 30, 2020

TO: Barbara McBeth- City Planner Sri Ravali Komaragiri- Plan Review Center Lindsay Bell-Plan Review Center Madeleine Kopko-Planning Assistant

RE: Triangle Place 2019 Revised PRO

PSP# 20-0007

PSP# 19-0075

Project Description:

Build a 2420 S.Q.F.T. single story office building off of Haggerty Rd north of Eight Mile Rd.

Comments:

- All fire hydrants MUST in installed and operational prior to any combustible material is brought on site. IFC 2015 3312.1
- <u>Corrected 1/30/20 KSP-</u>From the loading zone to the parking lot to the south does not meet city standards, shall have a minimum fifty (50) feet outside turning radius and designed to support a minimum of thirty-five (35) tons. (D.C.S. Sec 11-239(b)(5))
- A hazardous chemical survey is required to be submitted to the Planning & Community Development Department for distribution to the Fire Department at the time any Preliminary Site Plan is submitted for review and approval. Definitions of chemical types can be obtained from the Fire Department at (248) 735-5674.

Recommendation:


APPROVED WITH CONDITIONS

Sincerely,

Kevin S. Pierce-Fire Marshal City of Novi – Fire Dept.

cc: file

Novi Public Safety Administration 45125 Ten Mile Road Novi, Michigan 48375 248.348.7100 248.347.0590 fax





March 18, 2020

Ms. Barb McBeth, AICP, City Planner City of Novi Development Department 47175 10 Mile Road Novi, MI 48375

Subject: Project Narrative and Planner's Report Supporting the Rezoning Request for Triangle Place,

located on the east side of Haggerty Road, north of Eight Mile Road, from FS, Freeway Service to

B-3, General Business with a Planned Rezoning Overlay (PRO).

Dear Ms. McBeth:

Please accept this project narrative and planner's report for consideration by the City to re-zone the above referenced parcel of land from FS, Freeway Service to B-3, General Business with a Planned Rezoning Overlay (PRO). The project entails development of a one-story office building, associated parking lot, site amenities and public improvements along Haggerty Road. The property is currently vacant and the triangular shape, small size (.48 acres in area), and easements through the site make it challenging to develop. Access to the site will be exclusively from Haggerty Road, which is a major thoroughfare. This site was previously approved for a PRO rezoning under the B-3 zoning designation but could not be developed for those uses with the associated PRO plan, given the above-mentioned constraints of the site.

Project Narrative

The parcel of land is located on the east side of Haggerty Road, north of the intersection with Eight Mile Road, and just west of I-275, in the City of Novi, Michigan. It is located directly in front of the BP mini-mart and opposite the Sheraton Hotel on Haggerty Road. The property is currently undeveloped and abuts a large detention basin to the south. Since the property is small, triangular in shape and zoned FS, Freeway Service, there are very few uses that can be accommodated on the site and still meet ordinance requirements. This is further complicated by the number of easements that run through the site.

Due to the unusual shape of the parcel, there are limitations on where the building can be located and the parking must be to the south of the building, instead of directly in front. Retailers typically like to have some parking in front of the building and since there is none, the site is not attractive for retail use. Retail use of the site would also necessitate a loading zone, with the only possible location being the front yard. A front yard loading zone would be unsightly and further limit the already deficient number of parking spaces that could be placed on-site. The use of shared parking with the property to the east but the request was denied by the owner.

The most reasonable use of the property is for office and similar uses, and the requested B-3 zoning designation is less intense than the current F-S district. The requested PRO overlay will also allow some flexibility with meeting the dimensional challenges of this site. As shown on the attached PRO Preliminary Site Plan, additional improvements under the PRO include: an extension of the sidewalk and planting of additional street trees in front of the detention pond frontage; installation of a circular landscape bed/seating

Ms. Barb McBeth, AICP, City Planner City of Novi, MI Triangle Place PRO Rezoning Application March 18, 2020

area in front of the proposed office building; and the planting of additional native shrubs in front of the detention basin on the opposite side of Haggerty Road.

PRO Rezoning Criteria

Per Section 713, Amendments to Ordinance, Subsection 2(D)(ii), "The applicant shall have the burden of demonstrating that the following requirements and standards are met by the PRO Plan, Conditions, and PRO Agreement:"

a. Approval of the application shall accomplish, among other things, and as determined in the discretion of the City Council, the integration of the proposed land development project with the characteristics of the project area, and result in an enhancement of the project area as compared to the existing zoning, and such enhancement would be unlikely to be achieved or would not be assured in the absence of the use of a PRO.

The subject site is currently zoned FS, Freeway Service and permits a wide range of commercial uses that cannot be accommodated on the subject site (.48 acres) and still meet the dimensional requirements of the ordinance. By rezoning the property to B-3, General Business with a Planned Rezoning Overlay (PRO), an office building can be constructed with an acceptable amount of parking and site amenities that are appropriate for a site this size. A loading zone for tractor trailers will not be needed, due to the office use, and a pathway and seating area will be provided in front of the building instead.

PRO Benefits/Conditions

The list of additional benefits (Appendix A) and conditions (Appendix C) under the PRO rezoning include: removing the potential for many of the high intensity uses allowed in the current FS, Freeway Service District while permitting those office and similar uses that are more appropriate for the site; installation of sidewalks, both on- and off-site, to complete the pathway connection on that stretch of Haggerty Road and help create a more walkable and bikeable corridor, in an area that is currently dominated by heavy vehicular traffic; off-site shrubs are being planted to supplement the project and improve the aesthetics in the corridor; and a pedestrian connection and landscaped seating feature is located in front of the building, providing an additional pedestrian amenity to the area. Many of these features would not be attainable under the current site plan and FS, Freeway Service District zoning requirements. The off-site improvements are also listed under Appendix C and would be included in the associated PRO Development Agreement.

b. Sufficient conditions shall be included on and in the PRO Plan and PRO Agreement on the basis of which the City Council concludes, in its discretion, that, as compared to the existing zoning and considering the site specific land use proposed by the applicant, it would be in the public interest to grant the rezoning with PRO; provided, in determining whether approval of a proposed application would be in the public interest, the benefits which would reasonably be expected to accrue from the proposal shall be balanced against, and be found to clearly outweigh the reasonably foreseeable detriments thereof, taking into consideration reasonably accepted planning, engineering, environmental and other principles, as presented to the City Council, following recommendation by the Planning Commission, and also taking into consideration the special knowledge and understanding of the City by the City Council and Planning Commission.

It is anticipated that the PRO Plan and associated PRO Agreement can be adjusted to ensure that the project is developed as promised. The requested waivers will allow the unusually shaped property to be developed

Ms. Barb McBeth, AICP, City Planner City of Novi, MI Triangle Place PRO Rezoning Application March 18, 2020

in an attractive fashion while still meeting the intent of the zoning ordinance. The conditions identified in Appendix C include: 1) the installation of sidewalk in front of the detention basin, immediately south of the subject site, to connect with right-of-way sidewalk improvements for this development (approximately 180 linear feet; 2) the planting of native shrubs along the right-of-way in front of the detention ponds to the south of the subject site and on the opposite side of Haggerty Road (5 native shrubs); and 3) a list of limitations on uses that would be allowed in the B-3 District. The proposed development would therefore advance the public interest by providing amenities that would normally have to be paid for by the City while permitting less intense development than would be allowed under the current FS, Freeway Service zoning district

c. In the discretion of the City Council, it shall be determined that there is compliance with all of the General Standards for the approval of uses subject to special approval are met, as enumerated in Section 6.1.2.C.

The proposed uses are all identified as either Permitted or Special Land Uses under the proposed B-3, General Business District, except those excluded in Appendix C. Should there be any future uses that require special land use approval, all conditions will be met.

Conclusion

In conclusion, we kindly request positive consideration by the City of Novi Planning Commission and City Council on this matter. The requested B-3, General Business District with a Planned Rezoning Overlay (PRO) is the best option in the ordinance to allow development of this small and unusually shaped site. It is also a good location for a high-quality office building that is easy to access and allows tenants to take advantage of the numerous retail and service amenities in the area. The benefits being offered under the PRO option will help improve the aesthetics of the area and complete sidewalk connections for pedestrians walking the corridor. We also understand that site plan approval will be still be needed and are ready to work cooperatively with the City to implement this project.

If you have any questions, please do not hesitate to contact me.

Respectfully submitted,

CIB PLANNING

Carmine P. Avantini, AICP

President

Appendix A: Summary of Key Project Benefits

Below are the key project benefits supporting the PRO rezoning request:

- ✓ The proposed rezoning will remove the potential for many of the high intensity uses allowed in the FS, Freeway Service District while permitting those office uses that are more appropriate for the site;
- ✓ This project includes the installation of sidewalks, both on- and off-site, to complete the pathway connection on that stretch of Haggerty Road. This will help create a more walkable and bikeable corridor, in an area that is currently dominated by heavy vehicular traffic;
- ✓ Off-site shrubs are being planted to supplement the project and improve the aesthetics in the corridor;
- ✓ A pedestrian connection and landscaped seating feature is located in front of the building, providing an additional pedestrian amenity to the area; and

Appendix B: Summary of Requested Deviations


The following deviations are being requested under the PRO Rezoning application:

- 1. Landscape deviation from section 5.5.3.C.(3) Chart footnote for lack of three perimeter parking lot trees;
- 2. Landscape deviation from section 5.5.3.B.ii and iii for underage of greenbelt plantings by two large evergreen or canopy trees and three subcanopy trees;
- 3. Landscape deviation from section 5.5.3.B.ii and iii for lack of berm along Haggerty Road;
- 4. Planning deviation from section 5.3.13 for not meeting the minimum distance requirement between the parking from the street ROW. A minimum of 25 feet is required, varied widths from 16 feet to 20 feet proposed;
- 5. A section 9 waiver for overage of Asphalt shingle on the west and east facades. 25% maximum allowed, 48% on West and 46% on east proposed;
- 6. Planning deviation from section 3.1.12.D for not meeting the minimum required rear yard building setback. A minimum of 20 feet is required, four feet is proposed;
- 7. Planning deviation from section 3.1.12.D for not meeting the minimum required front yard parking setback. A minimum of 20 feet is required, ten feet is proposed;
- 8. Planning deviation from section 5.16 for not meeting the minimum required width for access path to the bike racks. A minimum of 20 feet is required, five to six feet is proposed;
- 9 Planning deviation from section 5.4.2 for lack of required loading zone, contingent on the restricted uses for this site; and
- 10. Planning deviation from section 4.19.2.F for allowing the dumpster in the interior side yard in lieu of required rear yard. We will comply with requirements of the trash collection services to ensure the dumpster is accessible.

Appendix C: List of PRO Conditions

Below are the PRO Conditions that would be associated with this project and be identified in the associate PRO Agreement:

- 1. The installation of sidewalk in front of the detention basin, immediately south of the subject site, to connect with right-of-way sidewalk improvements for this development (approximately 180 linear feet;
- 2. The planting of native shrubs along the right-of-way in front of the detention ponds to the south of the subject site and on the opposite side of Haggerty Road (5 native shrubs); and
- 3. The following principal permitted uses and/or special uses listed in the B-3 zoning district regulations are *not permitted* on the property, unless approved by the City of Novi:
 - 1. Retail business uses
 - 2. Retail business service uses
 - 3. Off-street parking lots
 - 4. Restaurants having the character of a drive in or having a drive-through window
 - 5. Theaters, assembly halls, concert halls, museums or similar places of assembly when conducted completely within enclosed buildings
 - 6. Business schools and colleges or private schools operated for profit
 - 7. Day Care Centers and Adult Day Care Centers
 - 8. Private clubs, fraternal organizations, and lodge halls
 - 9. Hotels and motels
 - 10. Mortuary establishments
 - 11. Auto wash
 - 12. Bus passenger stations
 - 13. New and used car salesroom, showroom, or office
 - 14. Tattoo parlors
 - 15. Outdoor space for exclusive sale of new or used automobiles, campers, recreation vehicles, mobile homes, or rental of trailers or automobiles
 - 16. Businesses in the character of a drive-in or open front store
 - 17. Plant materials nursery for the retail sale of plant materials and sales of lawn furniture, playground equipment and garden supplies
 - 18. Public or private indoor recreational facilities
 - 19. Mini-lube or quick oil change establishments
 - 20. Gasoline service station and automobile repair
 - 21. Motels, hotels, and transient lodging facilities
 - 22. Microbreweries
 - 23. Brewpubs



4700 Cornerstone Drive White Lake, MI 48383 Phone: (248)714-9895 Fax: (248)694-9222

Email: help@powelleng.net

March 19, 2020

Lindsay Bell, Senior Planner City of Novi 45175 Ten Mile Road Novi MI, 48375

RE: Triangle Place, Preliminary Site Plan. JSP 16-09 Triangle Place

P.E. Job No. 18-472

Dear Lindsay:

This letter addresses the comments in the City's review Memo based on the March 05, 2020.

Review Concerns:

- 1. **Allowable uses:** The four bolded uses are added to Appendix "C" of the PRO Report prepare by C.I.B.
- 2. **Public Benefits:** Appendix "A" of the PRO Report by C.I.B. will be revised to match the City's memo. Also, the comment immediately following the public benefit review mentions the installation of a 500 ft. path on the West side of Haggerty as a previously sought-after benefit. The owner is not in need of any stormwater discharge on the West side of Haggerty road and is not proposing to extend this sidewalk. However, the owner is discharging stormwater into the drainage pond on the East side of the road and has agreed to extend the public sidewalk along the East side of Haggerty.

3. Deviations:

- A) The deviations 1-7 as "SUPPORTED BY STAFF" will be added to Appendix "B" of the PRO Report prepare by C.I.B.
- B) The deviations 2 and 3 as "SUPPORTED BY STAFF IF SATISFACTORY REVISIONS COMPLETED PRIOR TO PLANNING COMMISSION MEETING" will be added to Appendix "B" of the PRO Report prepare by C.I.B. Deviations 1 and 4 are not needed.

Deviation #1 – *Is not necessary* as the Bike Rack can be revised to be in compliance with the ordinance.

Deviation #2 – *Is necessary* and we are revising the allowable uses in Appendix "A" to be in compliance with City's review letter.

Deviation #3 – *Is necessary* and the owner had previously contacted pick-up services for input on this layout. The owner will comply with pick-up services so as not to interfere with site operations or traffic.

Deviation #4 – *Is not necessary* as The Photometric Plan can be revised to comply with the ordinance.

- 4. **Gas Line Easement:** The owner agrees to get a letter of no objection from Buckeye Gas Line prior to final site plan approval. This language is being added to Appendix "C" of the PRO Report prepare by C.I.B.
- 5. **Engineering:** PRO Concept Plan meets the general requirements.
- 6. **Landscaping:** Please find the attached reponse letter from the Landscape Architect addressing the City's memo.
- 7. **Traffic:** PRO Concept Plan meets the general requirements.
- 8. **Rezoning Traffic Study:** PRO Concept Plan meets the general requirements. The allowable use list is updated and a new traffic study will be needed for any use that raises concerns with the City.
- 9. **Wetlands & Woodlands:** As noted in the City's memo there are no wetlands or woodlands.
- 10. **Façade:** The deviation is supported by staff.
- 11. **Fire:** PRO Concept Plan meets the general requirements.

Please find the attached response memo from the Landscape Architect and the Revised PRO Report by C.I.B. with Appendices. If you have any questions or comments, feel free to contact our office.

Sincerely,

POWELL ENGINEERING & ASSOCIATES

Michael C. Powell, P.E President

P:\2018\18-472 Triangle Place - Randazzo (Novi)\Docs\Ltr 2020-03-19 NOVI RESPONSE LETTER.doc





March 19, 2020

Mr. Rick Meader, PLA Landscape Architect City of Novi

RE: Response to Landscape Review for Triangle Place Project Number: JZ19-0017

Dear Mr. Meader:


The comments provided in you Plan Review Center Report dated January 29, 2020 have been addressed as follows. Revisions will appear on the resubmitted site plan documents.

- 1. The landscape deviations will be added to sheet L-1
- 2. Additional ornamental grasses will be planted north of the sidewalk along the parking lot to screen from Haggerty Road.
- 3. The tree in the northeast corner of the parking lot will be moved to the northwest corner.
- 4. City of Novi standard note #7 on sheet L-2 will be changed to read 3 months instead of one year

If we can provide you any additional information, or answer any questions, please do not hesitate to contact our office.

Sincerely, Vert Verde Landscape Architecture, LLC

James Gray, PLA Principal





PLANNING COMMISSION MINUTES

CITY OF NOVI Regular Meeting March 25, 2020 7:00 PM

Remote Meeting 45175 W. Ten Mile (248) 347-0475

CALL TO ORDER

The meeting was called to order at 7:00 PM.

ROLL CALL

Present: Member Anthony, Member Avdoulos, Member Ferrell, Member Gronachan,

Member Lynch, Member Maday (joined late), Chair Pehrson

Absent: None.

Also Present: Barbara McBeth, City Planner; Lindsay Bell, Senior Planner; Rick Meader,

Landscape Architect; Kate Richardson, Staff Engineer; Thomas Schultz, City Attorney; Josh Bocks, City Traffic Consultant; Pete Hill, City Environmental

Consultant

APPROVAL OF AGENDA

Chair Pehrson requested that a motion be made to remove the first audience participation from the agenda.

Moved by Member Gronachan and seconded by Member Ferrell.

VOICE VOTE TO APPROVE THE MARCH 25, 2020 PLANNING COMMISSION AGENDA WITH REMOVAL OF THE FIRST AUDIENCE PARTICIPATION MADE BY MEMBER GRONACHAN AND SECONDED BY MEMBER FERRELL.

Motion to approve the March 25, 2020 Planning Commission Agenda. Motion Carried 6-0.

CORRESPONDENCE

There was no correspondence.

COMMITTEE REPORTS

There were no Committee Reports.

CITY PLANNER REPORT

There was no City Planner Report.

CONSENT AGENDA - REMOVALS AND APPROVALS

DENSITY MULTIPLE-FAMILY WITH A PLANNED OVERLAY CONCEPT PLAN MADE BY MEMBER AVDOULOS AND SECONDED BY MEMBER ANTHONY.

In the matter of Novaplex, JZ19-37, with Zoning Map Amendment 18.733, motion to postpone making a recommendation to the City Council to rezone the subject property from Office Service Technology (OST) to High-Density Multiple Family (RM-2) with a Planned Rezoning Overlay Concept Plan. This motion is made for the following reasons:

- 1. To allow the applicant time to provide a revised submittal which reflects the changes described in their response letters dated 3-9-2020 and 3-16-2020;
- 2. To allow the applicant time to develop a list of conditions to be imposed on the development in line with the PRO Concept Plan proposed;
- 3. To allow the applicant time to address the comments in the wetland and traffic review letters;
- 4. To allow staff time to review the additional information provided by the applicant in their response letter dated 3-16-2020, such as wetland mitigation, traffic calming measures, and carport details;
- 5. To allow staff to review the revisions to the plans to identify any additional deviations and conditions that would be needed in the PRO Agreement, and evaluate any new information provided;
- 6. To allow the applicant to work with staff to reduce the number of deviations requested;
- 7. To allow additional time for the applicant to submit additional evidence/information in support of the public benefits to be achieved through this development and to justify the proposed ordinance deviations and the intent of the section 7.13.2.D.ii that the proposed PRO rezoning would be in the public interest and the benefits to public of the proposed PRO rezoning would clearly outweigh the detriments.
- 8. The applicant shall have the opportunity to clarify through a modified submittal if any PRO conditions are being offered under the PRO provisions of the Zoning Ordinance. *Motion carried 7-0.*

2. MORGAN PLACE JZ19-17 WITH REZONING 18.731

Public hearing at the request of Trowbridge Companies for Planning Commission's recommendation to City Council for a Zoning Map amendment from Freeway Service (FS) to General Business (B-3) with a Planned Rezoning Overlay, as well as Preliminary Site Plan consideration. The subject property is approximately 0.48 acres and is located on the east side of Haggerty Road, north of Eight Mile Road (Section 36). The applicant is proposing to develop an approximately 2,420 square foot single story building.

Planner Bell said the subject property is located on the east side of Haggerty Road, north of 8 Mile Road on a triangular-shaped parcel. This project has historically been called Triangle Place, but recently the applicant requested a name change which has been approved, which is Morgan Place. If there is any confusion on the references in the packets, that is why. This parcel is currently zoned Freeway Service (FS) with the same zoning on the south and Office Service Commercial (OSC) to the west. The site borders Farmington Hills on the east which is developed with commercial uses including a hotel, car wash, and some restaurant uses. The future land use designation is for community commercial. There are no existing natural features on the site. This property was previously rezoned with a Planned Rezoning Overlay from FS to B-3, General Business, in 2007. Several extensions of that PRO Agreement that were granted by City Council over the years, but the most recent extension expired in 2016 and therefore the property reverted back to the FS Zoning District.

The applicant is back with a similar request now with a very similar layout of a single story

building of approximately 2,420 square feet. The applicant would restrict the uses of the building in the proposed conditions of the PRO Agreement to those allowed within the B-3 District, which are less intensive and would not be big traffic generators or require much parking since the site is so small. The list of deviations are largely related to the size and shape of the parcel and the presence of the several utility easements both underground and overhead lines. The applicant has provided further justification and clarification for certain deviations that were requested by staff in their response letter.

As a community benefit, the applicant has offered to install an approximately 180 linear feet of sidewalk in front of the detention basin immediately to the south. So they would fill the gap that is there now as well as the sidewalk that they are required to provide. The applicant also offers to plant native shrubs along the right-of-way in front of the detention pond to the south of the subject site and on the opposite side of Haggerty Road. The applicant offers a pedestrian connection and landscape seating feature located in front of the building providing an addition pedestrian amenity in the area. You may have noticed the only review not recommending approval was for the rezoning traffic impact study, which was originally reviewed in May of last year. As of today, the requested update to that document has been provided so our consultant will be able to review that prior to the PRO Agreement being presented to City Council. That was included as a condition in your draft motion.

Tonight the Planning Commission is asked to have the public hearing and make a recommendation to City Council. If the recommendation is for approval, the Planning Commission is also asked to consider a conditional approval of the Preliminary Site Plan and Stormwater Management Plan. Staff as well as our traffic consultant are available to answer any questions you may have and Brian from Powell Engineering is here to tell you more about their proposal and answer any questions.

Brian Biskner, Powell Engineering, said first I wanted to thank the City of Novi for holding this meeting in the crazy times that were in. We very much appreciate being able to keep the ball rolling on this project. Lindsay went over the project very well. I don't know how long you have all been on the board but you may have seen this 3-4 years ago as its most recent submittal and we'd just like to highlight a couple of things that are different between this one and that one.

We removed the loading zone that had once been there and approved mainly because as we strengthened our list of uses that will not be able to go into this building, we can't have any retail uses that would make use of anything like that. So we were very happy to pull that out of there as it didn't make very much sense. We have added a small circular sidewalk area with landscaping in the front to beautify the front as part of strengthening our public benefit and then we added a sidewalk connection from the north side of the building to the sidewalk that we'll put in front of the property as well. That's about it, it's a very difficult piece to develop obviously due to all the easements and utilities on there and we're happy to be where we are right now and I look forward to any questions you may have.

Chair Pehrson opened the public hearing for public comments and seeing no one wished to speak asked for the correspondence in which there was none. Chair Pehrson closed the public hearing and turned it over to the Planning Commission for consideration.

Member Anthony said overall, I like this project. It's a really difficult site to work with anytime you have a 3-sided property, so I have no objection to it. I mainly just have a curiosity on some of the information from the City and that is at the very end. We have a conditional approval from

the Fire Marshal and the issue was the Hazardous Chemical Survey. I'm assuming that is part of the community to have a right to know if you disclose using hazardous materials to the City Fire Department so this question is to the developer: what are the Hazardous Chemicals that you are anticipating in this use?

Brian Biskner said we are not anticipating any hazardous materials on-site and I'm not sure why that's there, but we will obviously take care of that. Powell Engineering has been involved with this property in the early 2000's as part of a possible residential submittal at one point and there were no issues back then and nothing came up with the previous engineer that I'm aware of. I'm not sure why that was flagged there. I don't anticipate any, but we will comply fully.

Member Anthony said so you don't expect anything beyond regular office use?

Brian Biskner said correct. For this zoning classification, obviously there are uses by right and uses by special land use, out of those uses we have picked a list of 23 uses that we feel along with your staff obviously that are inappropriate to put here, so we've spent a lot of time on trying to figure out what's the best way to develop the property in regards to uses so anything high density and obviously generating a lot of parking we tried to pull out.

Member Anthony said okay I can support this.

Member Avdoulos said I was on the Planning Commission in 2007, when I saw this come in and thought obviously that this was a difficult site and looking to see that piece of property be developed in an appropriate manor and it's been worked out with the city so I have no issue with it at all. I think all the deviations that are noted here are basically all supported by the staff. There are some that are conditional and I think there was one that was landscape related, but I think that was addressed in the motion sheet. Rick, do you recall the lack of a greenbelt because of the hedge alternative?

Rick Meader said because of the zoning they are proposing a hedge instead of a berm. There really is no room for any significant berm anyway. It's perfectly fine with all their waivers they are going to need.

Member Avdoulos said okay with that I'm going to make a motion.

Motion made by Member Avdoulos and seconded by Member Gronachan.

In the matter of Morgan Place, JZ19-17, with Zoning Map Amendment 18.731, motion to recommend approval to City Council to rezone the subject property from Freeway Service (FS) to General Business (B-3) with a Planned Rezoning Overlay Concept Plan.

Part 1: The recommendation includes the following ordinance deviations for consideration by the City Council:

- 1. Landscape deviation from section 5.5.3.C.(3) Chart footnote for lack of three perimeter parking lot trees, because underground utility easements occupy 90 linear feet of parking lot perimeter.
- 2. Landscape deviation from section 5.5.3.B.ii and iii for underage of greenbelt plantings by two large evergreen or canopy trees and three subcanopy trees, because the trees cannot be planted in 90 linear foot wide gas pipeline easements.
- 3. Landscape deviation from section 5.5.3.B.ii and iii for lack of berm along Haggerty Road, due to the unusual shape of the site.

- 4. Planning deviation from section 5.3.13 for not meeting the minimum distance requirement between the parking from the street ROW. A minimum of 25 feet is required, varied widths from 16 feet to 20 feet proposed, because less traffic is expected in and out the site.
- 5. A section 9 waiver for overage of Asphalt shingles on the west and east facades (25% maximum allowed, 48% on West and 46% on east proposed), because the proposed elevations meet the intent of the façade ordinance.
- 6. Planning deviation from section 3.1.12.D for not meeting the minimum required rear yard building setback (minimum of 20 feet is required, four feet is proposed), as the proposed building location is limited by the existing gas line easement on the site.
- 7. Planning deviation from section 3.1.12.D for not meeting the minimum required front yard parking setback (minimum of 20 feet is required, ten feet is proposed), due to the unusual shape of the lot.
- 8. Planning deviation from section 5.4.2 for lack of required loading zone, because the proposed conditions include restricting the uses permitted on the site to those that would not require a loading zone.
- 9. Planning deviation from section 4.19.2.F for allowing the dumpster in the interior side yard in lieu of required rear yard, as the applicant has committed to comply with trash pick-up services so as not to interfere with site operations or traffic along Haggerty Road.

Part 2: If the City Council approves the rezoning, the Planning Commission recommends the following conditions be made part of the PRO Agreement:

- 1. The applicant offers installation of sidewalk in front of the detention basin, immediately south of the subject site, to connect with right-of-way sidewalk improvements for this development (approximately 180 linear feet).
- 2. The applicant offers the planting of native shrubs along the right-of-way in front of the detention ponds to the south of the subject site and on the opposite side of Haggerty Road (5 native shrubs);
- 3. Applicant offers a pedestrian connection and landscaped seating feature is located in front of the building, providing an additional pedestrian amenity to the area.
- 4. The following uses are not permitted on the property, unless otherwise approved by the City of Novi with a finding that adequate parking is available:
 - a. Retail business and retail business service uses;
 - b. Off-street parking lots;
 - c. Restaurants having the character of a drive in or having a drive-through window;
 - d. Theaters, assembly halls, concert halls, museums or similar places of assembly;
 - e. Business schools and colleges or private schools operated for profit;
 - f. Day Care Centers and Adult Day Care Centers;
 - g. Private clubs, fraternal organizations, and lodge halls;
 - h. Hotels and motels;
 - i. Mortuary establishments;
 - j. Auto wash;
 - k. Bus passenger stations;
 - I. New and used car salesroom, showroom, or office;
 - m. Tattoo parlors;
 - n. Outdoor space for sale of new or used automobiles, campers, recreation vehicles, mobile homes, or rental of trailers or automobiles;
 - o. Businesses in the character of a drive-in or open front store;
 - p. Plant materials nursery for the retail sale of plant materials and sales of lawn furniture, playground equipment and garden supplies;
 - q. Public or private indoor recreational facilities;

- r. Mini-lube or quick oil change establishments;
- s. Gasoline service station and automobile repair; and
- t. Microbrewery or brew-pub.
- 5. The applicant shall provide an updated Rezoning Traffic Impact Study as requested in the AECOM review letter dated May 17, 2019.

Part 3: This motion is made because the proposed the General Business (B-3) zoning district is a reasonable alternative to the Master Plan for Land Use, and because:

- 1. The proposed rezoning will remove the potential for many of the high-traffic uses allowed in the FS, Freeway Service District while permitting those office uses that are more appropriate for the site;
- 2. The requested PRO overlay and deviations requested will allow flexibility with meeting the dimensional challenges of this site;
- 3. The project is consistent with the Master Plan goal to retain and support the growth of existing businesses and attract new businesses to the City of Novi.
- 4. There is no negative impact expected on public utilities as compared with the current development potential as stated in the Engineering memo.

Member Maday said I appreciate the fact that somebody is interested in this unusual piece of property. It's going to generate some revenue for the City and you've been working so nicely with the city and I appreciate that.

ROLL CALL VOTE TO RECOMMEND APPROVAL TO CITY COUNCIL TO REZONE THE SUBJECT PROPERTY FROM FREEWAY SERVICE TO GENERAL BUSINESS WITH A PRO CONCEPT PLAN MADE BY MEMBER AVDOULOS AND SECONDED BY MEMBER GRONACHAN.

In the matter of Morgan Place, JZ19-17, with Zoning Map Amendment 18.731, motion to recommend approval to City Council to rezone the subject property from Freeway Service (FS) to General Business (B-3) with a Planned Rezoning Overlay Concept Plan.

Part 1: The recommendation includes the following ordinance deviations for consideration by the City Council:

- Landscape deviation from section 5.5.3.C.(3) Chart footnote for lack of three perimeter parking lot trees, because underground utility easements occupy 90 linear feet of parking lot perimeter.
- 2. Landscape deviation from section 5.5.3.B.ii and iii for underage of greenbelt plantings by two large evergreen or canopy trees and three subcanopy trees, because the trees cannot be planted in 90 linear foot wide gas pipeline easements.
- 3. Landscape deviation from section 5.5.3.B.ii and iii for lack of berm along Haggerty Road, due to the unusual shape of the site.
- 4. Planning deviation from section 5.3.13 for not meeting the minimum distance requirement between the parking from the street ROW. A minimum of 25 feet is required, varied widths from 16 feet to 20 feet proposed, because less traffic is expected in and out the site.
- 5. A section 9 waiver for overage of Asphalt shingles on the west and east facades (25% maximum allowed, 48% on West and 46% on east proposed), because the proposed elevations meet the intent of the façade ordinance.
- 6. Planning deviation from section 3.1.12.D for not meeting the minimum required rear yard building setback (minimum of 20 feet is required, four feet is proposed), as the proposed building location is limited by the existing gas line easement on the site.
- 7. Planning deviation from section 3.1.12.D for not meeting the minimum required front

- yard parking setback (minimum of 20 feet is required, ten feet is proposed), due to the unusual shape of the lot.
- 8. Planning deviation from section 5.4.2 for lack of required loading zone, because the proposed conditions include restricting the uses permitted on the site to those that would not require a loading zone.
- 9. Planning deviation from section 4.19.2.F for allowing the dumpster in the interior side yard in lieu of required rear yard, as the applicant has committed to comply with trash pick-up services so as not to interfere with site operations or traffic along Haggerty Road.

Part 2: If the City Council approves the rezoning, the Planning Commission recommends the following conditions be made part of the PRO Agreement:

- 1. The applicant offers installation of sidewalk in front of the detention basin, immediately south of the subject site, to connect with right-of-way sidewalk improvements for this development (approximately 180 linear feet).
- 2. The applicant offers the planting of native shrubs along the right-of-way in front of the detention ponds to the south of the subject site and on the opposite side of Haggerty Road (5 native shrubs);
- 3. Applicant offers a pedestrian connection and landscaped seating feature is located in front of the building, providing an additional pedestrian amenity to the area.
- 4. The following uses are not permitted on the property, unless otherwise approved by the City of Novi with a finding that adequate parking is available:
 - a. Retail business and retail business service uses;
 - b. Off-street parking lots;
 - c. Restaurants having the character of a drive in or having a drive-through window;
 - d. Theaters, assembly halls, concert halls, museums or similar places of assembly;
 - e. Business schools and colleges or private schools operated for profit;
 - f. Day Care Centers and Adult Day Care Centers;
 - g. Private clubs, fraternal organizations, and lodge halls;
 - h. Hotels and motels;
 - i. Mortuary establishments:
 - j. Auto wash;
 - k. Bus passenger stations;
 - I. New and used car salesroom, showroom, or office;
 - m. Tattoo parlors;
 - n. Outdoor space for sale of new or used automobiles, campers, recreation vehicles, mobile homes, or rental of trailers or automobiles;
 - o. Businesses in the character of a drive-in or open front store;
 - p. Plant materials nursery for the retail sale of plant materials and sales of lawn furniture, playground equipment and garden supplies;
 - q. Public or private indoor recreational facilities;
 - r. Mini-lube or quick oil change establishments;
 - s. Gasoline service station and automobile repair; and
 - t. Microbrewery or brew-pub.
- 5. The applicant shall provide an updated Rezoning Traffic Impact Study as requested in the AECOM review letter dated May 17, 2019.

Part 3: This motion is made because the proposed the General Business (B-3) zoning district is a reasonable alternative to the Master Plan for Land Use, and because:

1. The proposed rezoning will remove the potential for many of the high-traffic uses allowed in the FS, Freeway Service District while permitting those office uses that are more appropriate for the site;

- 2. The requested PRO overlay and deviations requested will allow flexibility with meeting the dimensional challenges of this site;
- 3. The project is consistent with the Master Plan goal to retain and support the growth of existing businesses and attract new businesses to the City of Novi.
- 4. There is no negative impact expected on public utilities as compared with the current development potential as stated in the Engineering memo.

 Motion carried 7-0.

Motion made by Member Avdoulos and seconded by Member Gronachan.

ROLL CALL VOTE TO APPROVE PRELIMINARY SITE PLAN FOR PROJECT JSP19-21 MORGAN PLACE MADE BY MEMBER AVDOULOS AND SECONDED BY MEMBER GRONACHAN.

In the matter of Morgan Place, JSP19-21, motion to approve the Preliminary Site Plan based on and subject to the following:

- 1. The City Council granting final approval of the PRO Agreement and PRO Concept Plan;
- 2. All conditions and deviations in the final PRO Agreement and PRO Concept Plan being addressed on the Final Site Plan;
- 3. The findings of compliance with Ordinance standards in the staff and consultant review letters and the conditions and the items listed in those letters being addressed on the Final Site Plan.

This motion is made because the plan is otherwise in compliance with Article 3, Article 4, and Article 5 of the Zoning Ordinance and all other applicable provisions of the Ordinance. *Motion carried 7-0*.

Motion made by Member Avdoulos and seconded by Member Gronachan.

ROLL CALL VOTE TO APPROVE STORMWATER MANAGEMENT PLAN MADE BY MEMBER AVDOULOS AND SECONDED BY MEMBER GRONACHAN.

In the matter of Morgan Place, JSP19-21, motion to approve the Stormwater Management Plan, based on and subject to:

- 1. The City Council granting final approval of the PRO agreement and PRO Concept Plan;
- 2. The findings of compliance with Ordinance standards in the staff and consultant review letters and the conditions and items listed in those letters being addressed on the Final Site Plan.

This motion is made because the plan is otherwise in compliance with Chapter 11 of the Code of Ordinances and all other applicable provisions of the Ordinance. *Motion carried 7-0*.


Brian Biskner said thank you very much board members, I really appreciate it. Stay safe and enjoy your time at home.

MATTERS FOR CONSIDERATION

1. APPROVAL OF THE FEBRUARY 26, 2020 PLANNING COMMISSION MINUTES.

Motion made by Member Gronachan and seconded by Member Ferrell.

ROLL CALL VOTE TO APPROVE THE FEBRUARY 26, 2020 PLANNING COMMISSION MINUTES MADE BY MEMBER GRONACHAN AND SECONDED BY MEMBER FERRELL.



REGULAR MEETING OF THE COUNCIL OF THE CITY OF NOVI MONDAY, APRIL 20, 2020 AT 7:00 P.M.

Mayor Gatt called the meeting to order at 7:00 P.M.

In accordance with Executive Order 2020-48, this meeting was held remotely.

PLEDGE OF ALLEGIANCE

ROLL CALL: Mayor Gatt, Mayor Pro Tem Staudt, Council Members Breen,

Casey, Crawford, Fischer, Mutch

ALSO PRESENT: Pete Auger, City Manager

Victor Cardenas, Assistant City Manager

Thomas Schultz, City Attorney

APPROVAL OF AGENDA:

CM 20-04-039 Moved by Crawford, seconded by Casey; CARRIED UNANIMOUSLY

To approve the Agenda as presented.

Roll call vote on CM 20-04-039 Yeas: Staudt, Breen, Casey, Crawford, Fischer,

Mutch

Nays: None

PRESENTATIONS: None

MANAGER/STAFF REFORT: None

ATTORNEY REPORT: None

CONSENT AGENDA REMOVALS AND APPROVALS:

CM 20-04-040 Moved by Crawford, seconded by Breen; CARRIED UNANIMOUSLY

To approve the Agenda as presented.

- A. Approval of Minutes from April 6, 2020 Regular Meeting
- B. Approval of the 2020 Summer Maintenance Agreement between the City of Novi and the Road Commission for Oakland County for street sweeping selected County Roads in Novi; and adoption of resolution authorizing Novi to provide summer maintenance on selected County roads.
- C. Approval of a Storm Drainage Facility Maintenance Easement Agreement from Pulte Homes of Michigan, LLC for Heritage Woods located south of Eleven Mile Road and east of Taft Road (parcel 50-22-22-101-021).

- D. Adoption of a resolution authorizing traffic signal maintenance, and approval of an installation, maintenance, and operations agreement with the Road Commission for Oakland County (RCOC) for a Rectangular Rapid Flashing Beacon (RRFB) Traffic Signal Maintenance at a proposed pedestrian path crossing at 11 Mile Road, 200 feet west of Arcadia Drive.
- E. Approval of Claims and Warrants Warrant No. 1058

Roll call vote on CM 20-04-040 Yeas: Breen, Casey, Crawford, Fischer, Mutch,

Staudt

Nays: None

MATTERS FOR COUNCIL ACTION

1. Consideration of a resolution to authorize Budget Amendment #2020-3

CM 20-04-041 Moved by Staudt, seconded by Crawford; CARRIED UNANIMOUSLY

To approve a resolution to authorize Budget Amendment #2020-3.

Roll call vote on CM 20-04-041 Yeas: Casey, Crawford, Fischer, Mutch, Staudt,

Breen

Nays: None

2. Consideration of approval of Change Order No. 5 to Great Lakes Contracting Solutions, Inc. for the 2020 Concrete Panel Repair Program in the amount of \$888,979.20.

Member Mutch said he understood we were looking at extending the current contract based on pricing that was done in 2018 and 2019. In light of the huge change in the local and state economy as well as the impact on commodity prices for things like concrete and materials that go into those repairs, he wondered if it would be worthwhile for the City to re-bid. He said no one is doing any work and he thought we would get aggressive pricing from companies that were looking for work. He said this is essential work so they would be able to do it whereas other projects have been pulled. He said even if the Governor allows construction to move forward, many projects would be postponed of canceled in the private sector. He asked administration if we gave consideration to that and whether that might be an alternative to going with the pricing we had from 2018 and 2019. City Manager Auger said we look at that but this company has worked very well with our team and has the system down for panel He added that the opposite could occur as far as prices for construction going up as things re-open. We thought since we had a good contractor and were able to hold the old prices steady, this was the best solution. Member Mutch asked what the timeline would be to re-bid. Director of Public Works Herczeg said we would have to create new contract books because we are working off the previous ones. He agreed with City Manager Auger that the prices would come in higher because we bid a larger volume when we did the two-year program and are still

working off those prices. We would also save money by not advertising and not going through the effort in engineering design services again. Member Mutch asked if we have seen other municipalities doing any kind of bidding and seeing pricing come Director of Public Works Herczeg said he hasn't looked at what other municipalities are doing. We have a few things that are set to go out. He said we are only paying the increase of the concrete price with this extension of the change order. If we go to bid with a smaller volume, we would pay more in unit prices. He added that Great Lakes has done a fantastic job over the last two years and it would be seamless to go from last year to this year. Member Mutch said he appreciated the feedback.

Mayor Pro Tem Staudt asked when we would expect them to start working, and if this would be an essential project where they could start immediately when their season starts. Director of Public Works Herczeg said the funding isn't for this fiscal year. We do have project savings from last year to start earlier. We are waiting to see what happens. We would view this as essential and would like to get started in June.

CM 20-04-042 Moved by Staudt, seconded by Gatt; CARRIED UNANIMOUSLY

> To approve Change Order No. 5 to Great Lakes Contracting Solutions, Inc. for the 2020 Concrete Panel Repair Program in the amount of \$888,979.20

Roll call vote on CM 20-04-042 Yeas: Crawford, Fischer, Mutch, Staudt, Breen,

Nays: None

3. Consideration for tentative approval of the request of Trowbridge Companies for Morgan Place, JZ19-17, with Zoning Map Amendment 18.371 to rezone property in Section 36, located on the east side of Haggerty Road, north of Eight Mile Road, from Freeway Service (FS) to General Business (B-3) with a Planned Rezoning Overlay (PRO), and corresponding Concept Plan. The property consists of approximately 0.48 acres and is currently vacant land. The applicant is proposing to develop an approximately 2,420 square foot single story building.

Brian Biskner, Powell Engineering and Associates, thanked Council for having remote meetings during this time. He shared a document on screen to highlight a couple differences between this version and previous versions that have been around since 2007. The difference is they moved the loading zone, which is one of the deviations. They added a courtyard by the pathway. It's very similar to what's been presented before. They have landscaping in the City of Novi public space and will be connecting a sidewalk to the south with landscaping.

Member Mutch said it wasn't clear to him which uses are allowed for this project. He said he saw a lot of uses that weren't allowed because of the constraints of the property and limitations on parking. He asked what they would be approving to allow on this site. Planner Bell said removing those uses that were supplied by the applicant

to exclude from the B-3 district would leave a dry cleaning establishment, a category called business establishments which performs services on the premises, professional services, professional and medical offices including laboratories, publicly owned and operated parks, parkways, and outdoor recreation facilities, public or private health and fitness facilities and clubs. She said one of the special land uses still included was veterinary hospitals or clinics. Member Mutch asked if all these were predicated on the fact that they have to fit within the space, he wasn't sure how many parking spaces were there. Planner Bell said it was pretty constrained in there. Member Mutch said he would find it more useful and easier to understand if we listed the uses that were allowed versus all the uses that are not allowed. He said that was a recommendation since this will come back before Council. He said he would also like to see the off-site improvements that are planned, including the sidewalk and additional landscaping. He wanted to see exactly what we are getting.

CM 20-04-043 Moved by Crawford, seconded by Casey; CARRIED UNANIMOUSLY

Tentative approval of the request of Trowbridge Companies for Morgan Place, JZ19-17, with Zoning Map Amendment 18.371 to rezone property in Section 36, located on the east side of Haggerty Road, north of Eight Mile Road, from Freeway Service (FS) to General Business (B-3) with a Planned Rezoning Overlay (PRO), and corresponding Concept Plan, based on the following findings, City Council deviations, and conditions, with the direction that the City Attorney's Office shall prepare the required Planned Rezoning Overlay Agreement and work with the applicant to return to the City Council for Final Consideration pursuant to the PRO Ordinance (THREE-PART MOTION):

Part 1: The PRO Agreement shall include the following ordinance deviations:

- Landscape deviation from Section 5.5.3.C.(3) Chart footnote for lack of three perimeter parking lot trees, because underground utility easements occupy 90 linear feet of parking lot perimeter.
- Landscape deviation from Section 5.5.3.B.ii and iii for underage of greenbelt plantings by two large evergreen or canopy trees and three subcanopy trees, because the trees cannot be planted in 90 linear foot wide gas pipeline easements.
- 3. Landscape deviation from Section 5.5.3.B.ii and iii for lack of berm along Haggerty Road, due to the unusual shape of the site
- Planning deviation from Section 5.3.13 for not meeting the minimum distance requirement between the parking from the street ROW. A minimum of 25 feet is required, varied

- widths from 16 feet to 20 feet proposed, because less traffic is expected in and out the site.
- 5. A Section 9 waiver for overage of Asphalt shingles on the west and east facades (25% maximum allowed, 48% on West and 46% on east proposed), because the proposed elevations meet the intent of the façade ordinance.
- 6. Planning deviation from Section 3.1.12.D for not meeting the minimum required rear yard building setback (minimum of 20 feet is required, four feet is proposed), as the proposed building location is limited by the existing gas line easement on the site.
- 7. Planning deviation from Section 3.1.12.D for not meeting the minimum required front yard parking setback (minimum of 20 feet is required, ten feet is proposed), due to the unusual shape of the lot.
- 8. Planning deviation from Section 5.4.2 for lack of required loading zone, because the proposed conditions include restricting the uses permitted on the site to those that would not require a loading zone.
- 9. Planning deviation from Section 4.19.2.F for allowing the dumpster in the interior side yard in lieu of required rear yard, as the applicant has committed to comply with trash pick-up services so as not to interfere with site operations or traffic along Haggerty Road.

Part 2: The following conditions shall be made part of the PRO Agreement:

- Installation of sidewalk in front of the detention basin, immediately south of the subject site, to connect with rightof-way sidewalk improvements for this development (approximately 180 linear feet).
- Planting of native shrubs along the right-of-way in front of the detention ponds to the south of the subject site and on the opposite side of Haggerty Road (5 native shrubs);
- 3. A pedestrian connection and landscaped seating feature located in front of the building, providing an additional pedestrian amenity to the area.
- 4. Limitation in the form of a list of uses <u>not</u> permitted on the property, unless otherwise approved by the City of Novi with a finding that adequate parking and loading area is available:
 - a. Retail business and retail business service uses;
 - b. Off-street parking lots;
 - c. Restaurants having the character of a drive in or having a drive-through window;

- d. Theaters, assembly halls, concert halls, museums or similar places of assembly;
- e. Business schools and colleges or private schools operated for profit;
- f. Day Care Centers and Adult Day Care Centers;
- g. Private clubs, fraternal organizations, and lodge halls;
- h. Hotels and motels;
- i. Mortuary establishments;
- j. Auto wash;
- k. Bus passenger stations;
- I. New and used car salesroom, showroom, or office
- m. Tattoo parlors;
- Outdoor space for sale of new or used automobiles, campers, recreation vehicles, mobile homes, or rental of trailers or automobiles;
- o. Businesses in the character of a drive-in or open front store:
- Plant materials nursery for the retail sale of plant materials and sales of lawn furniture, playground equipment and garden supplies;
- q. Public or private indoor recreational facilities;
- r. Mini-lube or quick oil change establishments;
- s. Gasoline service station and automobile repair; and
- t. Microbrewery or brew-pub.

Part 3: This motion is made because the proposed the General Business (B-3) zoning district is a reasonable alternative to recommendations of the Master Plan for Land Use, and because:

- The proposed rezoning will remove the potential for many of the high-traffic uses allowed in the FS, Freeway Service District while permitting those office uses that are more appropriate for the site;
- 2. The requested PRO overlay and deviations requested will allow flexibility with meeting the dimensional challenges of this site:
- The project is consistent with the Master Plan goal to retain and support the growth of existing businesses and attract new businesses to the City of Novi; and
- 4. As stated in the Engineering memo, when compared with the current development potential of the site, no negative impact is expected on public utilities.

Roll call vote on CM 20-04-043 Yeas: Fischer, Mutch, Staudt, Breen, Casey,

Crawford

Nays: None

4. Consideration of a tentative agreement between the Novi Police Lieutenants and Sergeants Association and the City of Novi for a one-year contract term, July 1, 2020 through June 30, 2021.

City Manager Auger said with the unknown economic times ahead, the Lieutenants and Sergeants Association agreed to a one-year contract. We will start negotiating that in about six months.

CM 20-04-044 Moved by Staudt, seconded by Casey; CARRIED UNANIMOUSLY

To approve a tentative agreement between the Novi Police Lieutenants and Sergeants Association and the City of Novi for a one-year contract term, July 1, 2020 through June 30, 2021.

Mayor Gatt thanks the command bargaining unit. When we were in trouble several years ago, they were very quick to agree to a contract that was within the realm of what we were hoping to accomplish at that time. They came through again. These men and women are in charge of the police department 16 hours a day, Monday through Friday and 24 hours over the weekend. They are very important to the safety and well-being of our citizens.

Roll call vote on CM 20-04-044 Yeas: Mutch, Staudt, Breen, Casey, Crawford,

Fischer

Nays: None

AUDIENCE COMMENT: None

COMMITTEE REPORTS: None

MAYOR AND COUNCIL ISSUES: None

COMMUNICATIONS: None

CONSENT AGENDA REMOVALS FOR COUNCIL ACTION: None

ADJOURNMENT – There being no further business to come before Council, the meeting was adjourned at 7:22 P.M.

Cortney Hanson, City Clerk Robert J. Gatt, Mayor

Transcribed by Cortney Hanson Date approved: May 4, 2020