CITY OF NOVI

CITY of NOVI CITY COUNCIL

Agenda Item I June 17, 2013

SUBJECT: Approval of a Storm Drainage Facility Maintenance Easement Agreement from J. S. Evangelista Development, LLC, for the Maple Manor Rehabilitation Center project located at 31215 Novi Road, southwest corner of Novi Road and Fourteen Mile Road. (parcel 22-02-201-001).

SUBMITTING DEPARTMENT: Department of Public Services, Engineering Division

CITY MANAGER APPROVAL:

BACKGROUND INFORMATION:

J. S. Evangelista Development, LLC requests approval of a Storm Drainage Facility Maintenance Easement Agreement for the Maple Manor Rehabilitation Center, located at 31215 Novi Road, at the southwest corner of Novi Road and Fourteen Mile Road, as shown on the attached map.

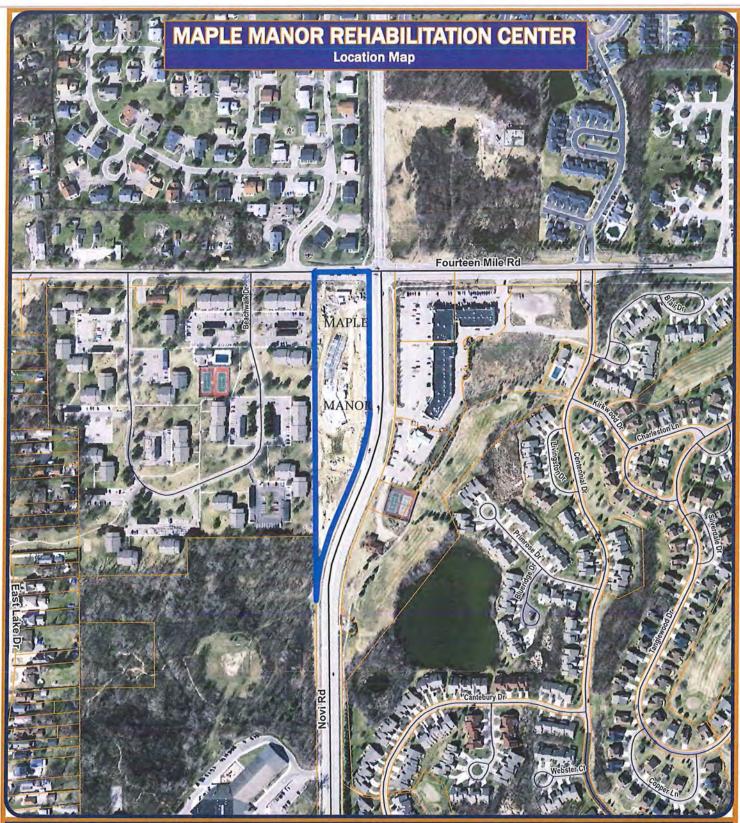
The Storm Drainage Facility Maintenance Easement Agreement is a requirement of the Storm Water Management Ordinance and details the responsibilities of the property owner to properly maintain its privately owned on-site storm water system. The agreement also contains a provision that permits the City to perform maintenance on the privately owned on-site storm water system, should the property owner fail to do so, at the expense of the property owner.

The enclosed agreement has been favorably reviewed by City Staff and the City Attorney (Beth Saarela's May 17, 2013 letter, attached) and is recommended for approval.

RECOMMENDED ACTION: Approval of a Storm Drainage Facility Maintenance Easement Agreement from J. S. Evangelista Development, LLC, for the Maple Manor Rehabilitation Center project located at 31215 Novi Road, southwest corner of Novi Road and Fourteen Mile Road. (parcel 22-02-201-001).

	1	2	Υ	N
Mayor Gatt				
Mayor Pro Tem Staudt				
Council Member Casey				
Council Member Fischer				

	1	2	Y	N
Council Member Margolis			1.	
Council Member Mutch				
Council Member Wrobel				



Map Author: Aaron J. Staup Date: May 31, 2013 Project: SDFMEA Version #: 1

Storm Drainage Facility Maintenance Easement Agreement

MAP INTERPRETATION NOTICE

Map information depicted in not intended to replace or substitute for any official or primary source. This map was intended to meet.

National Map Accuracy Standards and use the most recent, accurate sources available to the people of the City of Not, Boundary measurements and area coliculations are approximate and should not be constaued as any pressuments performed by all of 1970 as amended. Pleased contact the City GIS Manager to confirm secure and accuracy information related to the Rep. 1970 as amended. Pleased contact the City GIS Manager to



City of Novi

Engineering Division
Department of Public Services
26300 Delwal Drive
Novi, MI 48375
cityofnovi.org



· JOHNSON ROSATI SCHULTZ JOPPICH PC

34405 W. Twelve Mile Road, Suite 200 ~ Farmington Hills, Michigan 48331-5627 Phone: 248.489.4100 | Fax: 248.489.1726

Elizabeth Kudla Saarela esaarela@jrsjlaw.com

www.johnsonrosati.com

May 17, 2013

Rob Hayes, Public Services Director City of Novi, Department of Public Services Field Services Complex 26300 Lee BeGole Drive Novi, MI 48375

Re: Maple Manor - SP08-09D

Storm Drainage Facility Maintenance Easement Agreement

Dear Mr. Hayes:

We have received and reviewed, and enclosed please find, the Storm Drainage Facility Maintenance Easement Agreement for storm water drainage and detention facilities serving the Maple Manor Rehabilitation Center. The Agreement is in the City's standard format and has been executed by the property owner, J.S. Evangelista Development. Subject to review and approval of the exhibits by the City's Consulting Engineer, the Storm Drainage Facility Maintenance Easement Agreement is in order and may be placed on an upcoming City Council Agenda for approval. Once approved and executed by the City, the Agreement should be recorded with Oakland County Records by the City Clerk's Office.

ÍH K. SAARELA

Please feel free to contact me with any guestions or concerns in regard to this matter.

EKS

Enclosures

C: Maryanne Cornelius, Clerk (w/ Enclosures) (Original)

Charles Boulard, Community Development Director (w/Enclosures)
Barb McBeth, Deputy Community Development Director (w/Enclosures)

Sheila Weber, Treasurer's Office (w/Enclosures)

Kristin Pace, Treasurer's Office (w/Enclosures)

Aaron Staup, Construction Engineering Coordinator (w/Enclosures)

FARMINGTON HILLS | LANSING | MARSHALL

Rob Hayes, Public Services Director May 17, 2013 Page 2

Sarah Marchioni, Building Permit Coordinator (w/Enclosures)
David Beschke, Landscape Architect (w/Enclosures)
Crystal Sapp and Ted Meadows, Spalding DeDecker (w/Enclosures)
Sue Troutman, City Clerk's Office (w/Enclosures)
Marcus Evangelista, Esquire (w/Enclosures)
Thomas R. Schultz, Esquire (w/Enclosures)

STORM DRAINAGE FACILITY MAINTENANCE EASEMENT AGREEMENT

THIS EASEMENT AGREEMENT is made this 18th day of Felyway, 20 13, by and
between 3.5. Evang-Rister Development LLC.
whose address is 7071. Orchand Lake Rd West Bloomfield (hereinafter the "Owner"),
and the City of Novi, its successors, assigns, or transferees, whose address is 45175 W. Ten Mile
Road, Novi, MI 48375 (hereinafter the "City").

RECITATIONS:

- A. Owner is the owner and developer of a certain parcel of land situated in Section of the City of Novi, Oakland County, Michigan, described on the attached and incorporated Exhibit A (the "Property"). Owner has received final site plan approval for construction of a development on the Property.
- B. The worship howe Development, shall contain certain storm drainage, detention and/or retention facilities, including but not limited to, a detention/sedimentation basin, for the collection, conveyance, storage, treatment and/or discharge of storm water from the Property in accordance with all approved plans, and all applicable ordinances, laws and regulations.

NOW, THEREFORE, the Owner hereby covenants and agrees that the Owner shall, at its own expense, perpetually preserve, maintain, and repair all storm drainage, detention and retention facilities, including all wetlands which are part of the system, to insure that the same continue to function as intended. The Owner shall establish a regular and systematic program of maintenance (the "Schedule of Maintenance") for such facilities and areas to insure that the physical condition and intended function of such areas and facilities shall be preserved and maintained. The Schedule of Maintenance and the annual estimated costs for maintenance and repairs for the first three (3) years are described in the attached Exhibit B.

In the event that the Owner shall at any time fail to carry out the responsibilities specified within this agreement, and/or in the event of a failure to preserve and/or maintain the storm water drainage, detention and retention facilities in reasonable order and condition, the City may serve written notice upon the Owner setting forth the deficiencies in maintenance and/or preservation along with a demand that the deficiencies be cured within a stated reasonable time period, and the date, time and place for a hearing before the City for the purpose of allowing Owner an opportunity to be heard as to why the City should not proceed with the correction of the deficiency or obligation which has not been undertaken or properly fulfilled. At any such hearing, the time for curing and the hearing itself may be extended and/or continued to a date certain. If, following such hearing, the person conducting the hearing shall determine that the obligation has not been fulfilled or failure corrected within the time specified in the notice, as determined by the City in its reasonable discretion, the City shall thereupon have the power and authority, but not the obligation, to enter upon the Property, or cause its agents or contractors to enter the Property through the Ingress/Egress Easement Area as described and depicted in Exhibit A and perform such obligation or take such corrective measures as reasonably found by the City to be appropriate or necessary with respect to the detention/sedimentation basin within the Detention/Sedimentation Basin Easement Area described and depicted in Exhibit A for the purposes described above. The cost and expense of making and financing such actions by the City, including notices by the City and reasonable legal fees incurred by the City, plus an administrative fee in an amount equivalent to twenty-five (25%) percent of the total of all such costs and expenses incurred, shall be paid by Owner within thirty (30) days of a billing to the Owner. All unpaid amounts may be placed on the delinquent tax roll of the City as to the Property, and shall accrue interest and penalties, and shall be collected as, and shall be deemed delinquent real property taxes, according to the laws made and provided for the collection of delinquent real property taxes. In the discretion of the City, such costs and expenses may be collected by suit initiated against the Owner, and, in such event, the Owner shall pay all court costs and reasonable attorney fees incurred by the City in connection with such suit.

The parties hereto make this Agreement on behalf of themselves, their heirs, successors, assigns and transferees, and hereby warrant that they have the authority and capacity to execute this Agreement and bind the property as described in the terms and conditions of this agreement.

Invalidation of any of these covenants or conditions by Judgment or Court Order shall in no way affect the validity of any other provision which shall remain in full force and effect.

This agreement shall run with the land and be binding upon all owners, their agents, heirs, successors, assigns and transferees.

IN WITNESS WHEREOF, Owner has executed this Agreement as of the day and year first above set forth.

	_	
·	OWI JS A M By: Stall Its: Med	TER Evangelista Development LLC ichigan Timited hability company Melangelista a Evangelista mber
STATE OF MICHIGAN)) SS COUNTY OF OAKLAND)) <u>.</u>
The foregoing instrument was acknowly stella Evangeissa, a	wledged before me this 2 sthe Member	Aday of Felwary2013 of Js. Evangelista Development
CATHERINE LUNDBERG Notary Public - Michigan Oakland County My Commission Expires Dec 28, 2016 Acting In the County of Qakland		control Michigan sion Expires:
	CITY OF NO A Municipal	
	By: Its:	
STATE OF MICHIGAN)) SS COUNTY OF OAKLAND)		
The foregoing instrument was		
200, by,	on behalf of the Cr	ty of Novi, a Municipal

Notary Public
Oakland County, Michigan
My Commission Expires:

Drafted by: Elizabeth M. Kudla 30903 Northwestern Highway P.O. Box 3040 Farmington Hills, MI 48333-3040

And when recorded return to: Maryanne Cornelius, City Clerk City of Novi 45175 W. Ten Mile Rd Novi, MI 48375

602691v1


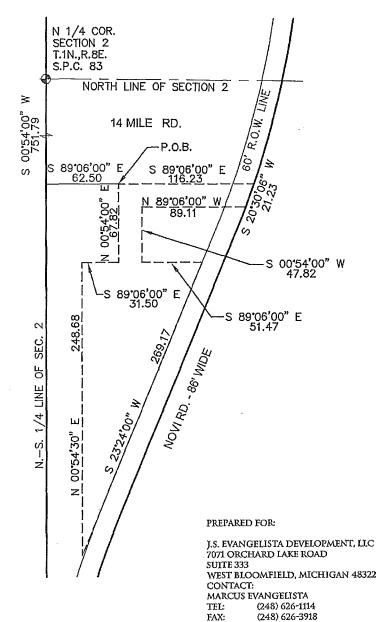


Exhibit A

DETENSION BASIN MAINTENANCE EASEMENT





NOWAK & FRAUS ENGINEERS 1310 N. STEPHENSON HWY. ROYAL OAK, MI 48067-1508 TEL (248) 399-0886 FAX. (248) 399-0805

SCALE 1" = 60'

DATE 12-22-09 Rev. 02-28-13 N.N.

DRAWN

JOB NO. F197

SHEET 1 of 3

Exhibit A

DETENSION BASIN MAINTENANCE EASEMENT

LEGAL DESCRIPTION: EASEMENT

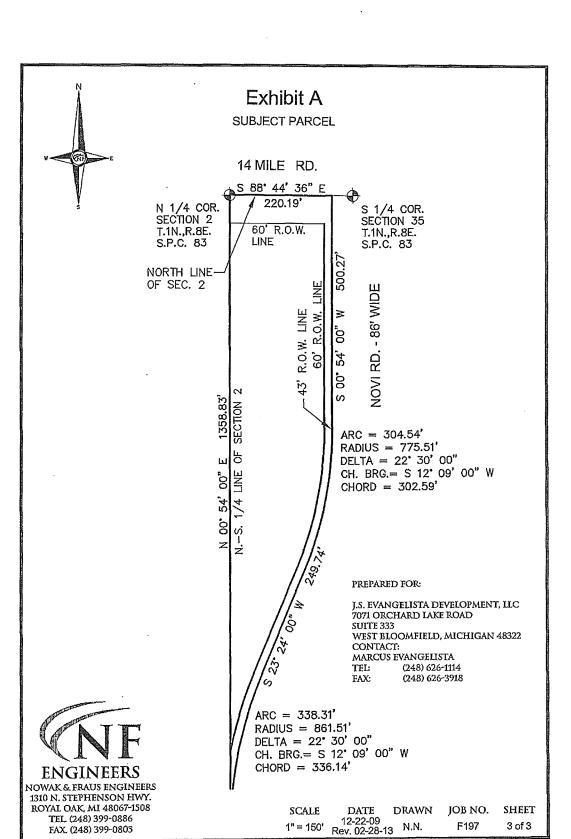
A PART OF THE NORTHEAST 1/4 OF SECTION 2, T.1N., R.8E., NOVI TOWNSHIP, OAKLAND COUNTY, MICHIGAN MORE PARTICULARLY DESCRIBED AS; BEGINNING AT A POINT DISTANT SO0'54'00"W, 751.79 FEET ALONG THE N.—S. 1/4 LINE OF SAID SECTION 2, AND S89'06'00"E, 62.50 FEET FROM THE N. 1/4 CORNER OF SAID SECTION 2; THENCE S89'06'00"E, 116.23 FEET; THENCE S20'30'06"W, 21.23 FEET; THENCE N89'06'00"W, 89.11 FEET; THENCE S00'54'00"W, 47.82 FEET; THENCE S89'06'00"E, 51.47 FEET; THENCE S23'24'00"W, 269.17 FEET; THENCE N00'54'30"E, 248.68 FEET; THENCE S89'06'00"E, 31.50 FEET; THENCE N00'54'00"E, 67.82 FEET TO THE POINT OF BEGINNING.

LEGAL DESCRIPTION: PARCEL

A PARCEL OF LAND LOCATED IN THE NORTHEAST 1/4 OF SECTION 2, T.1N., R.8E., NOVI TOWNSHIP, OAKLAND COUNTY, MICHIGAN MORE PARTICULARLY DESCRIBED AS; BEGINNING AT THE NORTH 1/4 CORNER OF SAID SECTION 2; THENCE ALONG THE NORTH LINE OF SAID SECTION 2, S88'44'36"E, 220.19 FEET TO A POINT ON THE WEST RIGHT-OF-WAY LINE OF NOVI ROAD (86 FEET WIDE); THENCE ALONG SAID WEST RIGHT-OF-WAY LINE OF NOVI ROAD THE FOLLOWING FOUR COURSES: 1) S00'54'00"W, 500.27 FEET, 2) 304.54 FEET ALONG A CURVE TO THE RIGHT, CHORD BEARS \$12'09'00"W, 302.59 FEET, RADIUS 775.51 FEET, CENTRAL ANGLE 22'30'00", 3) \$23'24'00"W, 249.74 FEET, 4) 338.31 FEET ALONG A CURVE TO THE LEFT, CHORD BEARS \$12'09'00"W, 336.14 FEET, RADIUS 861.51 FEET, CENTRAL ANGLE 22'30'00" TO A POINT ON THE NORTH—SOUTH 1/4 LINE OF SAID SECTION 2; THENCE ALONG THE NORTH—SOUTH 1/4 LINE OF SECTION 2, N00'54'00"E, 1358.83 FEET TO. THE POINT OF BEGINNING, CONTAINING 4.664 ACRES.



SCALE DATE DRAWN JOB NO. SHEET 12-22-09 Rev. 02-28-13 N.N. F197 2 of 3



Schedule of Maintenance and Estimated Costs Exhibit B

Tasks	Schedule	Budget	Amount
Inspect for sediment			
accumlation	Annually	\$	500
Removal of sediment			
accumulation	As Needed	\$	1,000
Inspect for floatables and			
debris	Annually	\$	300
Cleaning of flotables and			
debris	Annually	\$	450
Inspection fo Erosion	Annually	\$	250
RE-establish permanent		,	
vegetation on eroded slopes	As Needed	\$	1,000
Mowing	0-2 times per year	\$	1,500
Inspect structural elements			
during wet weather	Annually	\$	1,500
Make adjustments or			
replacements as determined			
by inspection	As Needed	\$	1,000
Total Annual Budget		\$	7,500

The Owner and/or Association shall maintain a log of all inspection and maintenance activities and make the log available to City Personnel as needed.