# **CITY of NOVI CITY COUNCIL**



Agenda Item L January 28, 2019

**SUBJECT:** Approval of Warranty Deeds and Quit Claim Deeds for two parcels within Novi Corporate Park located on the north side of Twelve Mile Road and east of West Park Drive to dedicate sixty feet of right-of-way along the north side of Twelve Mile Road to the Road Commission for Oakland County (parcels 50-22-09-451-031 and 50-22-09-451-032).

**SUBMITTING DEPARTMENT:** Department of Public Works, Engineering Division

## CITY MANAGER APPROVAL:

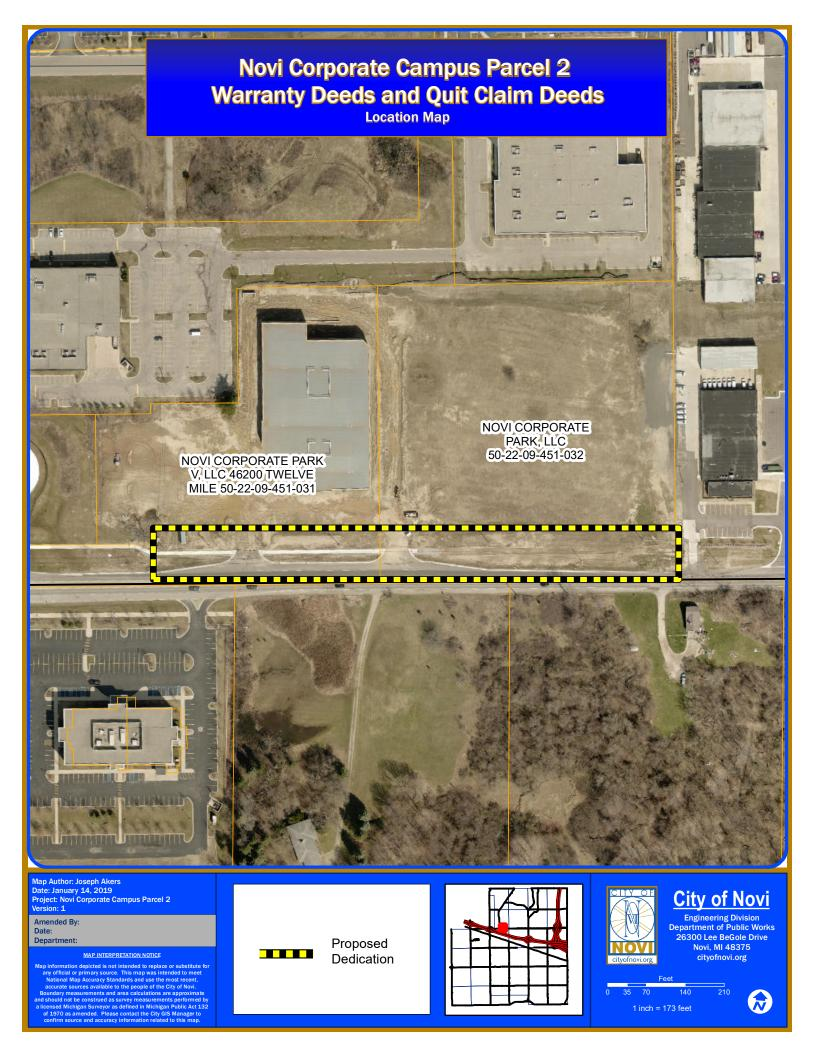
## BACKGROUND INFORMATION:

Novi Corporate Park, LLC, the owner of Novi Corporate Campus Parcel 2 is requesting the acceptance of a Warranty Deed conveying sixty feet of proposed right-of-way along the north side of Twelve Mile Road, east of West Park Drive. The proposed right-of-way dedication will bring this segment of Twelve Mile Road to a master planned sixty foot half-width right-of-way.

In connection with the Warranty Deeds accepted by City Council on January 28, 2019, sixty feet of right-of-way of the subject parcels needs to be dedicated to the Road Commission for Oakland County since it has jurisdiction over Twelve Mile Road. The Road Commission is willing to accept the right-of-way, and if approved by City Council, the Quit Claim Deed would be presented to the Oakland County Board of Road Commissioners for formal acceptance.

The enclosed letter by the City Attorney (Beth Saarela, September 4, 2018) provides the Warranty Deeds and Quit Claim Deeds that were prepared for this dedication. These documents and exhibits have been reviewed and approved by the City Attorney and by the City's Engineering Consultant, Spalding DeDecker (attached review letter dated December 22, 2017) and are recommended for acceptance.

**RECOMMENDED ACTION:** Approval of Warranty Deeds and Quit Claim Deeds for two parcels within Novi Corporate Park located on the north side of Twelve Mile Road and east of West Park Drive to dedicate sixty feet of right-of-way along the north side of Twelve Mile Road to the Road Commission for Oakland County (parcels 50-22-09-451-031 and 50-22-09-451-032).



ELIZABETH KUDLA SAARELA esaarela@rsjalaw.com

27555 Executive Drive, Suite 250 Farmington Hills, Michigan 48331 P 248.489.4100 | F 248.489.1726 www.rsjalaw.com



ROSATI | SCHULTZ JOPPICH | AMTSBUECHLER

September 24, 2018

Jeffrey Herczeg, Director of Public Works City of Novi 45175 Ten Mile Road Novi, MI 48375-3024

## RE: Novi Corporate Campus Parcel 2 – JSP 14-0060 Acceptance Documents

Dear Mr. Herczeg:

We have received and reviewed the following documents for Novi Corporate Campus Parcel 2 and have the following comments:

- 1. Warranty Deed (Parcel 22-09-451-031) (Approved)
- 2. Discharge of Mortgage (Parcel 22-09-451-031) (*Recorded Copy Approved*)
- 3. Title Search (Parcel 22-09-451-031)
- 4. Warranty Deed (Parcel 22-09-451-032) (*Approved*)
- 5. Partial Discharge of Mortgage (*Parcel 22-09-451-032*)
- 6. Partial Discharge of Mortgage (*Parcel 22-09-451-031*)
- 7. Title Search

## Warranty Deeds

The Warranty Deeds provided convey the City the 12 Mile Road Right of Way adjacent to Novi Corporate Campus Parcel 2. The property owner has obtained discharges of the mortgages over the portions of right-of-way being conveyed to the City. The Warranty Deeds should be placed on an upcoming City Council for acceptance.

Additionally, once accepted, the City should convey the 12 Mile Road right-of-way to the Board of County Road Commissioners, since 12 Mile is a County road. We have prepared and enclosed two (2) quit claim deeds to the Board of County Road Commissioners for this purpose. The Quit Claim Deeds should also be place on City Council's Agenda for approval.

Once approved, the Warranty Deeds should be recorded by the City and the original Quit Claim Deeds should be returned to my attention and I will contact the General Council for the Board of County Road Commissioners regarding acceptance.

Jeffrey Herczeg, Director of Public Works City of Novi September 24, 2018 Page 2

Please feel free to contact me with any questions or concerns in regard to this matter.

Very truly yours,

ROSATI SCHULTZ JOPPICH & AMTSBUECHLER PC Elizabeth Kudla Saarela

EKS

Enclosures

C: Cortney Hanson, Clerk (w/Enclosures-Originals to Follow) Charles Boulard, Community Development Director (w/Enclosures) Barb McBeth, City Planner (w/Enclosures) Sri Komaragiri, Planner (w/Enclosures) Lindsay Bell, Planner (w/Enclosures) Hannah Smith, Planning Assistant (w/Enclosures) Angie Sosnowski, Community Development Bond Coordinator (w/Enclosures) George Melistas, Senior Engineering Manager (w/Enclosures) Darcy Rechtien, Construction Engineer (w/Enclosures) Rebecca Runkel, Engineering Technician (w/Enclosures) Sarah Marchioni, Community Development Building Project Coordinator (w/Enclosures) Michael Freckelton, Taylor Reynolds & Ted Meadows, Spalding DeDecker (w/Enclosures) Sue Troutman, City Clerk's Office (w/Enclosures) Glenn Jones and Collette Lasala, Dembs Development (w/Enclosures) Thomas R. Schultz, Esquire (w/Enclosures)

## WARRANTY DEED

KNOW ALL MEN BY THESE PRESENTS, that Novi Corporate Park V LLC, a Michigan limited liability company, whose address is 27750 Stansbury, Suite 200 Farmington Hills Michigan 48334 conveys and warrants to City of Novi, a Michigan Municipal Corporation, whose address is 45175 West Ten Mile Road, Novi, Michigan 48375, the following described premises situated in the City of Novi, County of Oakland, State of Michigan, to wit:

See attached Exhibit "A" attached hereto and made a part hereof for public right-of-way purposes.

Together with all and singular the tenements, hereditaments and appurtenances thereunto belonging or in anywise appertaining, for the sum of <u>One and no/100-----Dollars</u> (\$1.00), subject to easements, building and use restrictions and other matters of record.

This Deed is exempt from transfer taxes by virtue of M.C.L.A. Section 207.505(a) and M.C.L.A. Section 207.526(a).

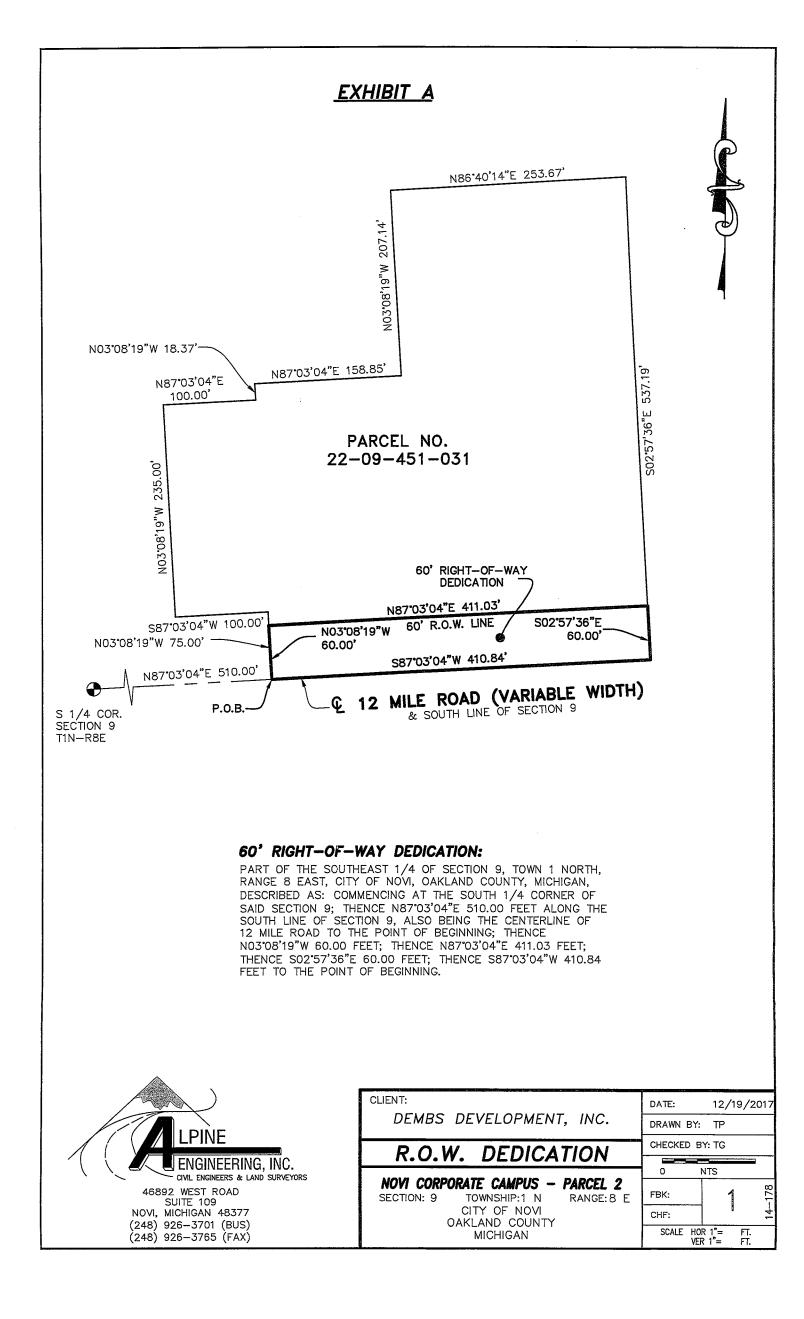
THE PROPERTY CONVEYED BY THIS DEED MAY BE LOCATED WITHIN THE VICINITY OF FARM LAND OR A FARM OPERATION. GENERALLY ACCEPTED AGRICULTURAL AND MANAGEMENT PRACTICES WHICH MAY GENERATE NOISE, DUST, ODORS, AND OTHER ASSOCIATED CONDITIONS MAY BE USED AND ARE PROTECTED BY THE MICHIGAN RIGHT TO FARM ACT.

8

1 E

Dated this $22$ day of <u>a</u>	June, 2018.	
	Signed by:	
	Novi Corporate Park	VLLC, a
	Michigan limited Liab	hty Company
		<u> </u>
	By: Ryan Dembs	
	It's: Authorized Repres	entative
STATE OF MICHIGAN )		
) ss. COUNTY OF <u>Oakland</u> )		
The foregoing instrument w <u>June</u> , 2018, by R Park V LLC, a Michigan limited 1	as acknowledged before me yan Dembs, the <u>Autworized Repr</u> iability company.	CSentative of Novi Corporate
COLLETTE LASALA		Ulity Josef
	Notary I	
NOTARY PUBLIC - STATE OF MICHIC		County, Michigan
COUNTY OF OAKLAND	My Con	nmission Expires: 6.14.23
My Commission Expires June 14, 2023		
When Recorded Return to: Maryanne Cornelius, Clerk City of Novi 45175 West Ten Mile Road Novi, MI 48375-3024	Send Subsequent Tax Bills to: City of Novi 45175 West Ten Mile Road Novi, Michigan 48375	Drafted by: Elizabeth M. Kudla 27555 Executive Drive, Suite 250 Farmington Hills, Michigan 48331
Part of Tax Parcel No.		
Job No Record	ing Fee Transfer Ta	X

3693433



LIBER 51973 PAGE 832

0112616

LIBER 51973 PAGE 832 \$21.00 MISC RECORDING \$4.00 REMONUMENTATION \$5.00 AUTOMATION 07/06/2018 07:09:16 PM RECEIPT# 75645 PAID RECORDED - Oakland County, MI Lisa Brown, Cierk/Register of Deeds

#### **DISCHARGE OF MORTGAGE**

# 40011505

KNOW ALL MEN BY THESE PRESENT, That Level One Bank, a Michigan Banking Corporation (the "Bank") duly organized and existing under and by virtue of the laws of the State of Michigan, does hereby remise, release and discharge the premises hereinafter particularly described from the liens of a certain Mortgage executed by Novi Corporate Park V, LLC, to the Bank, dated September 9, 2015 and recorded on September 24, 2015, in Liber 48635, Page 479, Oakland County Records, in the office of the Register of Decis for Oakland County. The above-mentioned premises being situated in the City of Novi, County of Oakland, and State of Michigan, and particularly described as follows:

See attached Exhibit A

Tax Item No. 22-09-451-031

Commonly known as: 46200 Twelve Mile Rd, Novi, MI 48377

#### IS FULLY PAID, SATISFIED, AND DISCHARGED

Dated: July 5, 2018

Level One Bank, a Michigan Banking Corporation

104 Mi (Jani Maria-Joao Garcia, Loan Servicing Manager

ACKNOWLEDGEMENT

STATE OF MICHIGAN )

) SS. COUNTY OF OAKLAND )

On this <u>day of July</u>, 2018 before me, a Notary Public in and for said County, appeared Maria-Joao Garcia, Loan Servicing Manager, Level One Bank, a Michigan Banking Corporation, on behalf of the Corporation

\$1(m

NOTARY FUELC, STATE OF M COUNTY OF CANLAND MY COMMASSION EXPIRES Jan 24, 2025 ACTING IN COUNTY OF Oakland J Colbert, Notary Public Oakland County, Michigan My Commission Expires: 01/24/2025 Acting in Oakland County, Michigan e-recorded

LIBER 51973 PAGE 830

0112615

LIBER 51973 PAGE 830 \$21.00 MISC RECORDING \$4.00 REMONUMENTATION 54.00 REMONUMENTATION \$5.00 AUTOMATION 07/06/2018 07:09:16 PM RECEIPT# 75645 PAID RECORDED - Oakland County, MI Lisa Brown, Cierk/Register of Deeds

#### DISCHARGE OF ASSIGNMENT OF RENTS

#40011505

KNOW ALL MEN BY THESE PRESENTS, That Level One Bank, a Michigan Banking Corporation (the "Bank") duly organized and existing under and by virtue of the laws of the State of Michigan, does hereby remise, release and discharge the premises hereinafter particularly described from the liens of a certain Assignment of Rents executed by Novi Corporate Park V, LLC, to the Bank, dated September 9, 2015 and recorded on September 24, 2015, in Liber 48635, Page 494, Oakland County Records, in the office of the Register of Deeds for Oakland County. The above-mentioned premises being situated in the City of Novi, County of Oakland, and State of Michigan, and particularly described as follows:

#### See attached Exhibit A

Tax Item No. 22-09-451-031

Commonly known as: 46200 Twelve Mile Rd, Novi, MI 48377

#### IS FULLY PAID, SATISFIED, AND DISCHARGED

Dated: July 5\_, 2018

Level One Bank, a Michigan Banking Corporation

1040 OTAL U ia-Joao Garcia, Loan Servicing Manager, Ma.

ACKNOWLEDGEMENT /

STATE OF MICHIGAN ) SS. COUNTY OF OAKLAND )

On this 5 day of July, 2018, before me, a Notary Public in and for said County, appeared Maria-Joao Garcia, Loan Servicing Manager, of Level One Bank, a Michigan Banking Corporation, on behalf of the Corporation.

JALLED

NOTARY PUBLIC, STATE OF MI COUNTY OF OMILAND MY COMMISSION EXPIRES 500 24, 2026 ACTING IN COUNTY OF C. C. K. Law C

J Colbert, Notary Public Oakland County, Michigan My Commission Expires: 01/24/2025 Acting in Oakland County, Michigan

**Issued Through:** 

SEARCH OF TITLE



Title Connect LLC a ##sinanance agency

NO. TC08-68960

#### SEARCH

FEE: \$350.00

## TITLE CONNECT, LLC 28470 W. 13 Mile Rd., STE 325 Farmington Hills, MI 48334

Effective Date: December 6, 2016 at 8:00 A.M. Today's Date: **December 14, 2016** 

From the examination of the records, starting on September 24, 2015, up to and including the search date above of **December 6, 2016** in the Register of Deeds office, County, Michigan for property described as follows to wit:

#### APPARENT OWNER OF RECORD:

Novi Corporate Park V, LLC

Land located in the City of Novi, County of Oakland, State of Michigan, described as:

Part of the Southeast quarter of Section 9, Town 1 North, Range 8 East, more particularly described as: Beginning at a point North 87 degrees 03 minutes 04 seconds East 510 feet from the South 1/4 corner of said Section 9; thence North 03 degrees 08 minutes 19 seconds West 75 feet; thence South 87 degrees 03 minutes 04 seconds West 100 feet; thence North 03 degrees 08 minutes 19 seconds West 235 feet; thence North 87 degrees 03 minutes 04 seconds 87 degrees 03 minutes 04 seconds 87 degrees 03 minutes 04 seconds West 100 feet; thence North 03 degrees 08 minutes 19 seconds West 235 feet; thence North 87 degrees 03 minutes 04 seconds East 19 seconds West 18.37 feet; thence North 87 degrees 03 minutes 04 seconds East 58.85 feet; thence North 03 degrees 08 minutes 19 seconds West 207.14 feet; thence North 86 degrees 40 minutes 14 seconds East 253.67 feet; thence South 02 degrees 57 minutes 36 seconds East 537.19 feet; thence South 87 degrees 03 minutes 04 seconds West 410.84 feet to the point of beginning

COUNTERSIGNED: TITLE CONNECT, LLC.

AUTHORIZED SIGNATORY

**Issued Through:** 

SEARCH OF TITLE



Title Connect LLC

NO. TC08-68960

Commonly known as: 22-08-451-031 Novi, MI Parcel I.D. Number: 22-09-451-031

Documents recorded with the County Register of Deeds Office:

Covenant Deed from Novi Corporate Park, L.L.C., a Michigan limited liability company to Novi Corporate Park V, LLC, a Michigan limited liability company, dated July 31, 2015, recorded September 24, 2015 in Liber 48635, Page 476, Oakland County Records.

Future Advance Mortgage in the amount of \$2,877,000.00 executed by Novi Corporate Park V, LLC, a Michigan limited liability company to Level One Bank, dated September 9, 2015, recorded September 24, 2015 in Liber 48635, Page 479, Oakland County Records.

Notice of Commencement executed by Novi Park V, LLC as owner, dated September 9, 2015, recorded September 24, 2015 in Liber 48635, Page 504, Oakland County Records.

Water Main Easement in favor of the City of Novi dated December 11, 1997, recorded August 12, 1999 in Liber 20400, Page 612, Oakland County Records.

Drainage Easement in favor of the City of Novi dated December 11, 1997, recorded August 12, 1999 in Liber 20400, Page 621, Oakland County Records.

Declaration of Building and Use Restrictions for Novi Corporate Park, LLC, Novi Corporate Campus, dated June 1, 2006, recorded February 21, 2007 in Liber 38787, Page 714. Said Instrument has been amended by Amendment recorded February 21, 2007 in Liber 38787, Page 731 and Second Amendment

SEARCH

#### SEARCH OF TITLE



XO

ŝ,

Title Connect LLC

SEARCH

NO. TC08-68960

recorded July 30, 2014 in Liber 47260, Page 247, Oakland County Records.

Easement Agreement in favor of Michigan Bell Telephone Company d/b/a AT&T Michigan, dated March 19, 2007, recorded April 16, 2007 in Liber 39014, Page 198, Oakland County Records.

Water System Easement in favor of the City of Novi dated May 5, 2008, recorded October 14, 2008 in Liber 40655, Page 185, Oakland County Records.

Declaration of Easements dated May 5, 2008, recorded October 14, 2008 in Liber 40655, Page 190, Oakland County Records.

Easement for Storm Water and Surface Drainage with the City of Novi dated July 10, 2012, recorded October 4, 2012 in Liber 44760, Page 119, Oakland County Records.

PAY THE FOLLOWING TAXES AND ASSESSMENTS AS INDICATED UNLESS SHOWN AS PAID. ALL TAXES INDICATED AS DUE ARE BASE AMOUNTS ONLY. PENALTY AND INTEREST, IF ANY WILL BE ADDED AT TIME OF CLOSING:

22-08-451-031 Novi, MI

Parcel ID Number: 22-09-451-031

Taxes are:

2016 Winter Amount: \$1,873.92 Due

2016 Summer Amount: \$5,043.27 Paid

Special Assessments: None

Easements, Restrictions, and Setback Lines of record were not examined. In addition no search was performed to determine any interest of others to any mineral, oil or other right to the subsurface of the property searched.

#### SEARCH OF TITLE

#### **Issued Through:**



t

Title Connect LLC

#### SEARCH

NO. TC08-68960

This report contains information from public land records available in the county indicated above

for whose accuracy and completeness we assume no responsibility. This report is released with the understanding that it is strictly confidential and only to be used by the party requesting it. This

report is not to be construed as an opinion of title or as a commitment for title insurance. For matters

of a legal nature we suggest you contact your attorney. The liability of Title Connect is limited to the amount paid for this report. Title Connect assumes no liability, financial or otherwise, in association

with the information in this report. Any loss, damage or expense of any kind incurred in reliance

on this search document by any party is limited to the amount paid for the search.

## WARRANTY DEED

KNOW ALL MEN BY THESE PRESENTS, that **Novi Corporate Park LLC**, a Michigan limited liability company, whose address is 27750 Stansbury, Suite 200 Farmington Hills Michigan 48334 conveys and warrants to City of Novi, a Michigan Municipal Corporation, whose address is 45175 West Ten Mile Road, Novi, Michigan 48375, the following described premises situated in the City of Novi, County of Oakland, State of Michigan, to wit:

See attached Exhibit "A" attached hereto and made a part hereof for public right-of-way purposes.

Together with all and singular the tenements, hereditaments and appurtenances thereunto belonging or in anywise appertaining, for the sum of <u>One and no/100-----Dollars</u> (\$1.00), subject to easements, building and use restrictions and other matters of record.

This Deed is exempt from transfer taxes by virtue of M.C.L.A. Section 207.505(a) and M.C.L.A. Section 207.526(a).

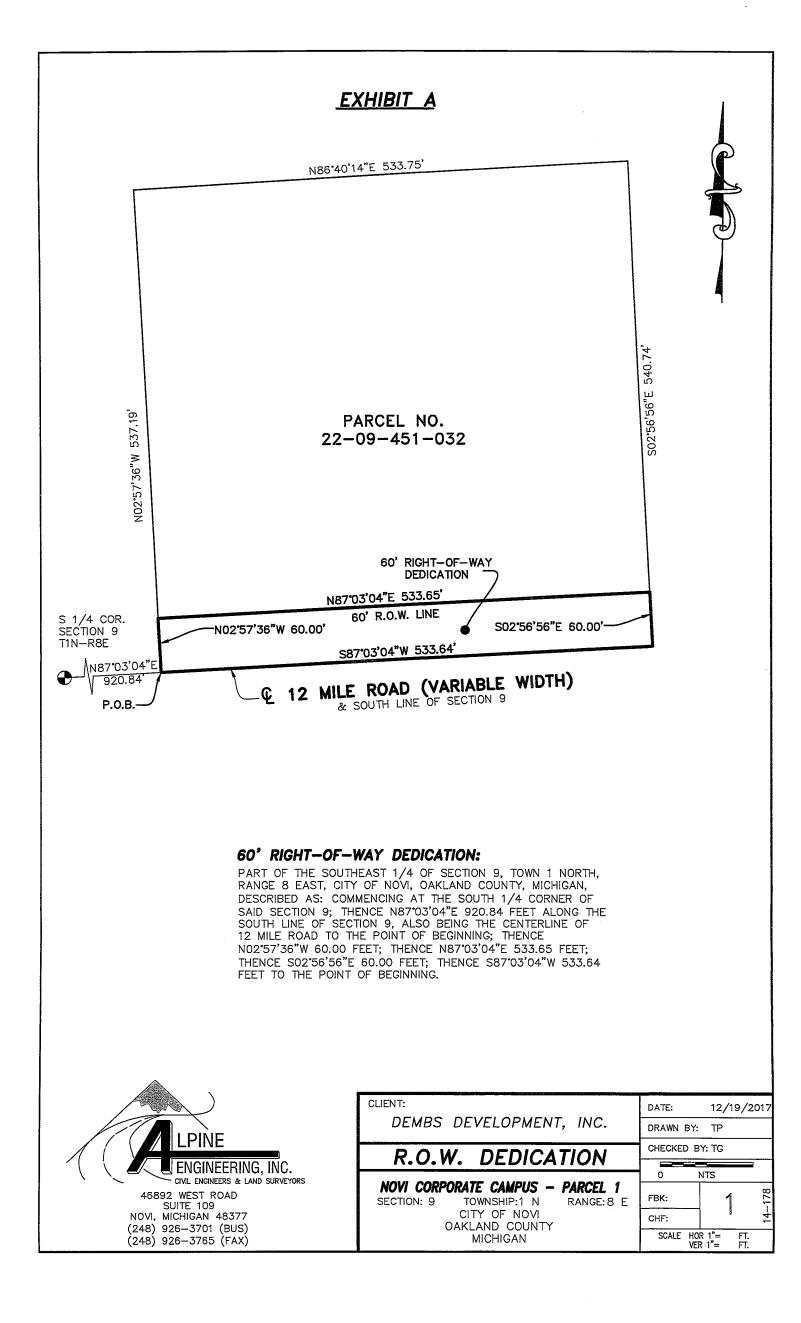
THE PROPERTY CONVEYED BY THIS DEED MAY BE LOCATED WITHIN THE VICINITY OF FARM LAND OR A FARM OPERATION. GENERALLY ACCEPTED AGRICULTURAL AND MANAGEMENT PRACTICES WHICH MAY GENERATE NOISE, DUST, ODORS, AND OTHER ASSOCIATED CONDITIONS MAY BE USED AND ARE PROTECTED BY THE MICHIGAN RIGHT TO FARM ACT.

۱

AB

Dated this 22 day of June	, 2018.
	Signed by:
	Novi Corporate Park LLC,
	Michigan limited Lighility Company
	By: Ryan Dembs
	It's: Authorized Representative
STATE OF MICHIGAN )	-
) ss.	
COUNTY OF Oakland )	
- <del></del>	
The foregoing instrument was acknow	owledged before me this <u>22</u> day of
, 2018, by Ryan Demb	s, the Authorized Representative of Novi Corporate
Park LLC, a Michigan limited liability con	
	Collitte Josefan
COLLETTE LASALA	Notary Public Collette Lasala
NOTARY PUBLIC - STATE OF MICHIGAN	Valland County, Michigan
	My Commission Expires: 6.14.23
COUNTY OF OAKLAND	- 0.14.25
My Commission Expires June 14, 2023	
Maryanne Cornelius, Clerk	
	Vest Ten Mile Road 27555 Executive Drive, Suite 250
45175 West Ten Mile Road Novi, Mi	chigan 48375 Farmington Hills, Michigan 48331
Novi, MI 48375-3024	
Part of Tax Parcel No	
Job No. Recording Fee	Transfer Tax

3693433



### PARTIAL DISCHARGE OF MORTGAGE

KNOWN ALL PERSONS BY THESE PRESENTS, that CIBC BANK USA, formerly known as The PrivateBank and Trust Company, an Illinois state chartered bank ("Mortgagee"), whose address is 34901 Woodward Avenue, Suite 200, Birmingham, Michigan 48009, hereby certifies that a certain Mortgage, encumbering a parcel of property as partially described on the attached **Exhibit A**, dated February 19, 2016, made and executed by NOVI CORPORATE PARK, L.L.C., a Michigan limited liability company ("Mortgagor"), whose address is 27750 Stansbury, Suite 200, Farmington Hills, Michigan 48334, and recorded in the Register Of Deed's Office for the County of Oakland and State of Michigan, in **Liber 49088, Page 511**, on February 23, 2016, is **PARTIALLY DISCHARGED** as to the property described on the attached **Exhibit A**, only. This Partial Discharge of Mortgage does not release, reduce, alter, dismiss or impair the underlying debt secured by the Mortgage.

Dated this  $\partial \ell^{\not L}$  day of August, 2018.

**IN WITNESS WHEREOF**, The PrivateBank and Trust Company, an Illinois state chartered bank, has executed this Discharge effective as of the day and year above written.

**CIBC BANK USA,** formerly known as The PrivateBank and Trust Company, an Illinois state chartered bank

By:

Brian Ramesbottom Its: Managing Director

[notary signature appears on the following page]

## STATE OF MICHIGAN

### COUNTY OF OAKLAND

Subscribed and sworn to before me this <u>30</u> day of August, 2018, by **Brian Ramesbottom**, the Managing Director of **CIBC BANK USA**, formerly known as The PrivateBank and Trust Company, an Illinois state chartered bank, on behalf of the limited liability company.

) ss

WENDY M. WOLCOTT NOTARY PUBLIC, STATE OF MI COUNTY OF OAKLAND MY COMMISSION EXPIRES OCT 1, 2028 ACTING IN COUNTY OF CRIMINAL

m. Wrecette. enner Wendy m. Wolcorr, Notary Public Cakland. County, MI Oakland County Acting in My Commission Expires: 10-01-2021.

### DRAFTED BY AND WHEN RECORDED RETURN TO:

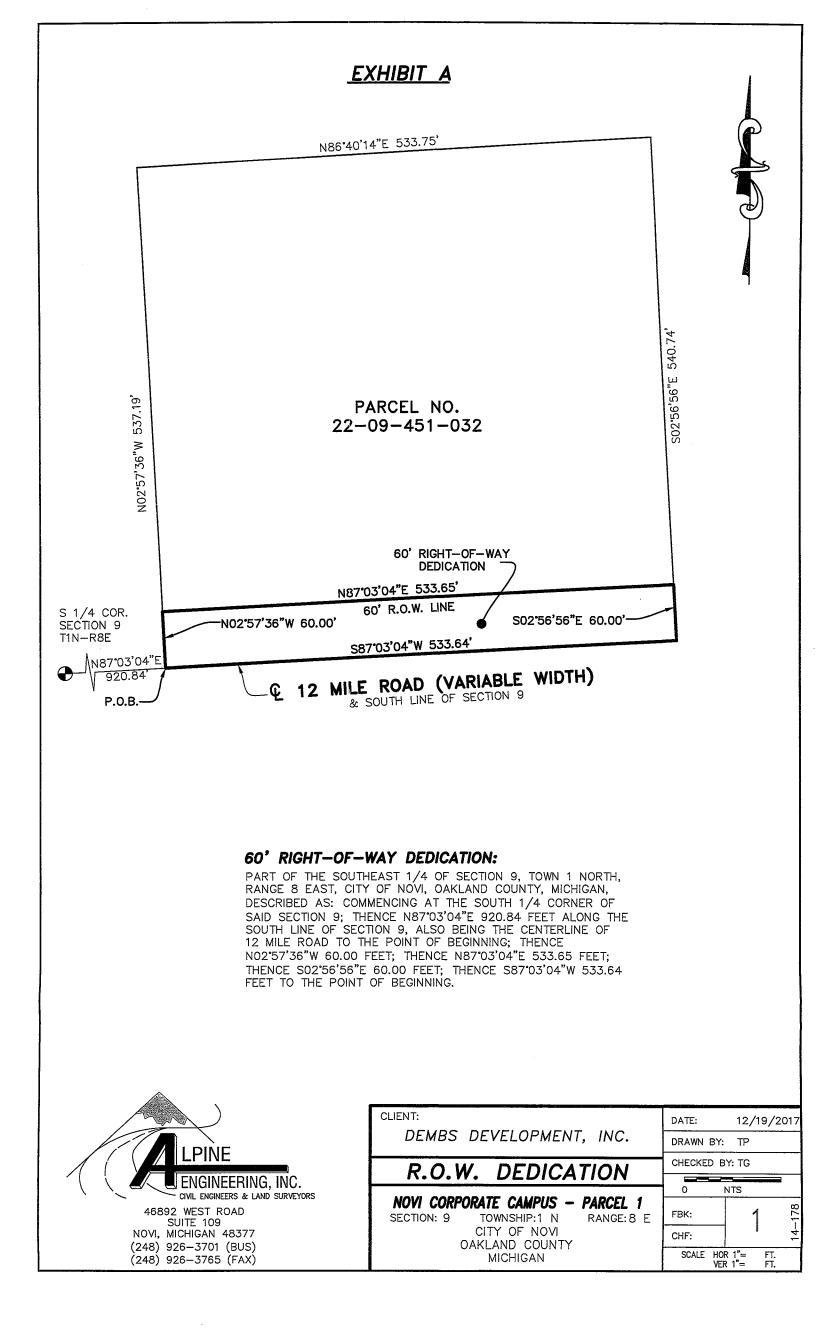
Andrea S. Todorovic Dykema Gossett PLLC 39577 Woodward Ave., Ste. 300 Bloomfield Hills, Michigan 48304

[notary page to Partial Discharge of Mortgage]

### EXHIBIT "A"

PART OF THE SOUTHEAST 1/4 OF SECTION 9, TOWN 1 NORTH, RANGE 8 EAST, CITY OF NOVI, OAKLAND COUNTY, MICHIGAN, DESCRIBED AS: COMMENCING AT THE SOUTH 1/4 CORNER OF SAID SECTION 9; THENCE N87°03'04"E 920.84 FEET ALONG THE SOUTH LINE OF SECTION 9, ALSO BEING THE CENTERLINE OF 12 MILE ROAD TO THE POINT OF BEGINNING; THENCE N02°57'36"W 60.00 FEET; THENCE N87°03'04"E 533.65 FEET; THENCE S02°56'56"E 60.00 FEET; THENCE S87°03'04"W 533.64 FEET TO THE POINT OF BEGINNING.

PART OF TAX PARCEL: 22-09-451-032



### PARTIAL DISCHARGE OF CONSTRUCTION MORTGAGE

KNOWN ALL PERSONS BY THESE PRESENTS, that CIBC BANK USA, an Illinois state chartered bank ("Mortgagee"), whose address is 34901 Woodward Avenue, Suite 200, Birmingham, Michigan 48009, hereby certifies that a certain Construction Mortgage, encumbering a parcel of property as partially described on the attached **Exhibit A**, dated June 29, 2018, made and executed by NOVI CORPORATE PARK V LLC, a Michigan limited liability company ("Mortgagor"), whose address is 27750 Stansbury, Suite 200, Farmington Hills, Michigan 48334, and recorded in the Register Of Deed's Office for the County of Oakland and State of Michigan, in **Liber 51977, Page 698**, on July 9, 2018, is **PARTIALLY DISCHARGED** as to the property described on the attached **Exhibit A**, only. This Partial Discharge of Mortgage does not release, reduce, alter, dismiss or impair the underlying debt secured by the Construction Mortgage.

Dated this 12 day of September, 2018.

**IN WITNESS WHEREOF**, The CIBC BANK, USA, an Illinois state chartered bank, has executed this Discharge effective as of the day and year above written.

CIBC BANK USA, an Illinois state chartered bank

By:

Brian Ramesbottom Its: Managing Director

[notary signature appears on the following page]

## STATE OF MICHIGAN

### COUNTY OF OAKLAND

Subscribed and sworn to before me this  $\frac{1}{2}$  day of September, 2018, by **Brian Ramesbottom**, the Managing Director of **CIBC BANK USA**, an Illinois state chartered bank, on behalf of the limited liability company.

) ss

CREDITED TO THE ACCOUNT OF THE WITHIN NAMED PAYEE OR ENDORSEE. ABSENCE OF ENDORSEMENT GUARANTEED.

Wenay m. Wilcott. 1 Jendy m. Wolcorr, Notary Public Oakland County, MI Acting in Oakland County 10-01-2021 My Commission Expires:

#### **CIBC Bank USA**

## DRAFTED BY AND WHEN RECORDED RETURN TO:

Andrea S. Todorovic Dykema Gossett PLLC 39577 Woodward Ave., Ste. 300 Bloomfield Hills, Michigan 48304

[notary page to Partial Discharge of Mortgage]

### EXHIBIT "A"

PART OF THE SOUTHEAST 1/4 OF SECTION 9, TOWN 1 NORTH, RANGE 8 EAST, CITY OF NOVI, OAKLAND COUNTY, MICHIGAN, DESCRIBED AS: COMMENCING AT THE SOUTH 1/4 CORNER OF SAID SECTION 9; THENCE N87°03'04"E 920.84 FEET ALONG THE SOUTH LINE OF SECTION 9, ALSO BEING THE CENTERLINE OF 12 MILE ROAD TO THE POINT OF BEGINNING; THENCE N03°08'19"W 60 FEET; THENCE N87°03'04"E 411.03 FEET; THENCE S02°57'36"E 60 FEET; THENCE S87°03'04W 410.84 FEET TO THE POINT OF BEGINNING.

PART OF TAX PARCEL: 22-09-451-031

## Record 1

Instrument # Y	VearD	ate	_1	rime	Do	cume	nt Tyn	eConside	erat	ionIn	nage Pages	
		2/23/2016						\$2,405,0			18	
	.010 0				1,1		1101	φ2, 100,		<u> </u>		
Liber						Pa	ge					
49088						51				· · · · · · · · · · · · · · · · · · ·	·····	
	artin alasas		,		attir alla s	s - 20 miles - nor d						
Property Seq#				ırt	Half		Ouarters			Section		
0001							SE		09			
Government Unit				Town	n, Stantado	Rang	e Acres		Area			
OA				01 N		08 E			2	VΙ		
Pin #											*****	
22-09-451-032												
Property Seq#	ŧ		P۶	ırt	Ha	f	Quart	ters		Secti	on	
0002							SE			09		
Government Unit				Town		Range		Acres		Area		
OA				01 N		08 E			22		VI	
Pin #												
22-09-451-026					nantana ka	an an an an an an an			at Storeman			
			P۶	Part H		alf Quar		ters		Section		
0003						SE			09		19 19	
Government I	Unit			Town		Rang	e Acres		Area			
OA				01 N 08 E				22 NOVI				
Pin #												
22-09-451-018			A. 19 (1974)		antin Per	distanti e dista		an sana mala mara				
							r			·		
· · · · · · · · · · · · · · · · · · ·		P:	Part		lf	Quarters		Section		on		
0004		Alter and the second second					SE			09		
Government	Unit			Town		Rang	e	Acres		Area		
OA				01 N		08 E	<u></u>		2	$2  \mathrm{NO}$	VI	
Pin #	-											
22-09-451-015	)		t i da		ya tanjinge				NYZ ZOS BODI	a da a manada ya	an a same and in the state of the	
		les /	-1.	٣								
Party CDANTTOD		Party		Name					Correction			
GRANTOR		0001	_			PORATE PK BANK TRUST CO				N N		
GRANTEE Document Da	tot	0002	F	KI V A I	CD	AINA .	ILUSI			Ν		
02192016	ite :											
02172010	an a			a an	5-7-1				10-00-000			

Public Search for Oakland County



Title Connect LLC

### Schedule A

Agents for: FIRST AMERICAN TITLE INSURANCE COMPANY	Issued by: Title Connect, LLC. 28470 W. 13 Mile Road, Suite 325 Farmington Hills, MI 48334					
Issue Date:	(248) 642-3256					
June 1, 2016 2006 ALTA COMMITMENT	Commitment No.: TC13-65587					
Effective Date: April 29, 2016 at 8:00 A.M.						
1. Policy or Policies to be issued:	AMOUNT					
a. ALTA Owner's Policy of Title Insurance	(6-17-06); \$ TBD					
Proposed Insured:						

ALTA Loan Policy of Title Insurance (6-17-06): Proposed Insured: \$TBD W/O STANDARD EXCEPTIONS

2. The estate or interest in the land described or referred to in this Commitment is: Fee Simple

- 3. Title to the estate or interest in the land is at the Effective Date vested in: Novi Corporate Park, L.L.C., a Michigan limited liability company
- The land referred to in this Commitment is described as follows: Land located in the City of Novi, County of Oakland, State of Michigan, described as:

A Part of the Southeast 1/4, Town 1 North, Range 8 East, Section 9, City of Novi, described as: Beginning at point distant North 87 degrees 03 minutes 04 seconds East 920.84 feet from the South 1/4 corner; thence North 02 degrees 57 minutes 36 seconds West 537.19 feet; thence North 86 degrees 40 minutes 14 seconds East 533.75 feet; thence South 02 degrees 56 minutes 56 seconds East 540.74 feet; thence South 87 degrees 03 minutes 04 seconds West 533.64 feet to beginning.

Schedule A

2006 ALTA Commitment Ofcommit

## Schedule B – Section I Requirements

#### 2006 ALTA COMMITMENT

Commitment No.: TC13-65587

The following requirements to be complied with:

Comply with the general requirements as set forth on the inside cover to this title commitment.

Specific Requirements:

1. Pay all premiums, fees and charges for the policy.

2. Documents creating the estate or interest to be insured, must be properly executed, delivered and recorded.

3. Payment of all taxes and/or assessments as indicated unless shown as paid. All taxes indicated as due are base amounts only, penalty and interest, if any, will be added at the time of closing.

4. Disclose, in writing, any interest of others to this property that you have knowledge of that is not included in this Commitment. We may then make additional requirements or exceptions.

5. If, per Public Act 201 of 2010, the land to be insured is defined as "Commercial Real Estate" and the proposed transaction is or will be the subject of a written commission agreement running in favor of a commercial real estate broker, the Company shall be immediately notified and this Commitment will be revised and made subject to such further requirements and exceptions as deemed necessary.

6. Provide Company with fully executed copy of Purchase Agreement.

7. Provide company with a final meter reading and a receipt indicating all amounts are paid in full prior to closing. If the final meter reading and a paid in full receipt is not provided before closing the following Exception will appear on the final Policy.

NOTE: This Policy does not insure against any delinquent or current water charges pertaining to the subject matter property as the parties failed to produce a final meter reading and/or final paid water bill prior to Closing.

8. Submit a copy of the Operating Agreement of Novi Corporate Park, L.L.C., a Michigan limited liability company. Further Requirements may be made upon review of the Operating Agreement.

9. Submit Limited Liability Company's Resolution from Novi Corporate Park, L.L.C., a Michigan limited liability company, authorizing said Limited Liability Company's to buy/sell/mortgage captioned property and further authorizing a designated member(s) to act on behalf of said company.

10. Submit evidence that Novi Corporate Park, L.L.C., a Michigan limited liability company is in good standing. Certificate of Good Standing should not be older than six (6) months.

11. Record Warranty Deed from Novi Corporate Park, L.L.C., a Michigan limited liability company to Proposed Purchaser.

12. Record Partial Discharge of the Mortgage in the original amount of \$2,405,000.00 executed by Novi Corporate Park, L.L.C., a Michigan limited liability company to The Private Bank and Trust Company dated February 19, 2016, and recorded February 23, 2016, in Liber 49088, Page 511, Oakland County Records. (Covers More Land).

Schedule B-2

2006 ALTA Commitment 06commit With respect to the issuance of any "survey-based" endorsements for either an Owner's Policy or for a Loan Policy insuring commercial property, we will require a currently-dated ALTA survey, certified to Title Connect, LLC and also to our underwriter, referenced on Schedule A.

13. PAY THE FOLLOWING TAXES AND ASSESSMENTS AS INDICATED UNLESS SHOWN AS PAID. ALL TAXES INDICATED AS DUE ARE BASE AMOUNTS ONLY. PENALTY AND INTEREST, IF ANY WILL BE ADDED AT TIME OF CLOSING:

**Property Address: Vacant** 

Parcel ID Number: 50-22-09-451-032

Taxes are:

2015 Summer Amount: \$6,958.98 Paid

2015 Winter Amount: \$2,565.07 Paid

**Special Assessments: None** 

Schedule B-2 - Continuation

2006 ALTA Commitment 06commit

## Schedule B-Section II Exceptions

#### 2006 ALTA COMMITMENT

Commitment No.: TC13-65587

Schedule B of the policy or policies to be issued will contain exceptions to the following matters unless the same are disposed of to the satisfaction of the Company:

#### Standard Exceptions:

- A. Rights or claims or claims of parties in possession not shown by the Public Records.
- B. Any encroachment, violation, variation, or adverse circumstances affecting the Title that would be disclosed by an accurate and complete survey of the Land.
- C. Easements or claims of easements not shown by the Public Records and existing water, mineral, oil and exploration rights.
- D. Any lien, or right to a lien, for services, labor, or material, heretofore or hereafter furnished, imposed by law and not shown by the Public Records.
- E. Any and all oil, gas, mineral, mining rights and/or reservations thereof.
- F. Taxes or assessments which are not shown as existing liens by the Public Records; proceedings by a public agency that may result in taxes or assessments, or notices of such proceedings, whether or not shown by the records of such agency or by the Public Records.
- G. Taxes and assessments that are not yet due and payable

#### Specific Exceptions:

1. The Company does not make any representation as to the value of the property.

2. Rights of tenants under any unrecorded leases.

3. Terms, provisions and conditions as contained in Water Main Easement in facor of the City Of Novi, as set forth in instrument recorded in Liber 20400, Page 612.

4. Terms, provisions and conditions of Detroit Edison Overhead and Underground Easement (Right of Way) in favor of The Detroit Edison Company, as set forth in instrument recorded in Liber 38744, page 41.

Schedule B-2 - Continuation

2006 ALTA Commitment Ofcommit 5. Terms, provisions and conditions as contained in Easement Agreement in favor of Michigan Bell Telephone Company, d/b/a AT&T Michigan, as set forth in instrument recorded in Liber 39014, Page 198.

6. Terms, provisions and conditions as contained in Declaration of Building and Use Restrictions, as set forth in instrument recorded in Liber 38787, Page 714, and amended by Instrument recorded in Liber 38787, Page 731, and further amended by Second Amendment recorded in Liber 47260, Page 247.

For Lender's Title Policy only:

Title Connect LLC is expressly not an agent of the insured Lender, or assignee of the insured Lender, either expressed nor implied, to ensure their compliance with any of the Anti-Terrorism laws (means any law relating to terrorism, trade sanctions programs and embargoes, import/export licensing, money laundering or bribery) notwithstanding any language in the closing instructions to the contrary. This disclaimer will only be provided with this commitment and not repeated on the final Title Insurance Policy.

COUNTERSIGNED: TITLE CONNECT, LLC.

AUTHORIZED SIGNATORY

NOTE: TITLE CONNECT CHARGES A TITLE PRODUCTION FEE FOR THIS TITLE COMMITMENT THAT WILL ONLY BE WAIVED IF A TITLE POLICY IS ISSUED AND PAID FOR PURSUANT TO THIS TITLE COMMITMENT. THE FEE FOR THIS SERVICE IS \$125.00 FOR RESIDENTIAL PROPERTY AND \$500.00 FOR COMMERCIAL PROPERTY. IF NO TITLE POLICY IS ISSUED AND PAID FOR THEN THIS FEE WILL BE DUE AND PAYABLE 180 DAYS AFTER THE EFFECTIVE DATE OF THIS COMMITMENT – UNLESS WAIVED, IN WRITING, BY THE PRESIDENT OF TITLE CONNECT, LLC.

Schedule B-2 - Continuation

2006 ALTA Commitment 06commit

### QUIT CLAIM DEED

KNOW ALL PERSONS that the City of Novi, a Michigan Municipal Corporation, whose address is 45175 Ten Mile Road, Novi Michigan, 48375, ("Grantor"), Quit Claim(s) to Board of County Road Commissioners of the County of Oakland, ("Board") State of Michigan, a public body corporate located at 31001 Lahser Road, Beverly Hills, Michigan 48025, a portion of the following described premises situated in the City of Novi, County of Oakland, State of Michigan, to-wit:

Part of Tax Parcel No.: 50-22-09-451-031

## SEE PARCEL DRAWING, ATTACHED AS EXHIBIT "A," AND LEGAL DESCRIPTION, ATTACHED AS EXHIBIT "B," BOTH OF WHICH ARE INCORPORATED BY REFERENCE HEREIN

If this parcel is unplatted, the following applies: The grantor grants to the grantee the right to make 0 divisions under section 108 of the land division act, Act No. 288 of the Public Acts of 1967, as amended. This property may be located within the vicinity of farmland or a farm operation. Generally accepted agricultural and management practices which may generate noise, dust, odors and other associated conditions may be used and are protected by the Michigan right to farm act.

Exempt from county and state taxation pursuant to MCL 207.505(a) and MCL 207.526(a).

WHEREFORE, upon approval by the City of Novi, City Council, the undersigned Grantor hereby creates, confirms, and conveys the Quit Claim Deed described herein for the sum of \$1.00.

Dated this \_\_\_\_\_ day of \_\_\_\_\_ 2018.

GRANTOR: THE CITY OF NOVI, a Michigan municipal corporation

Robert J. Gatt, Mayor

Cortney Hanson, Clerk

COUNTY OF OAKLAND

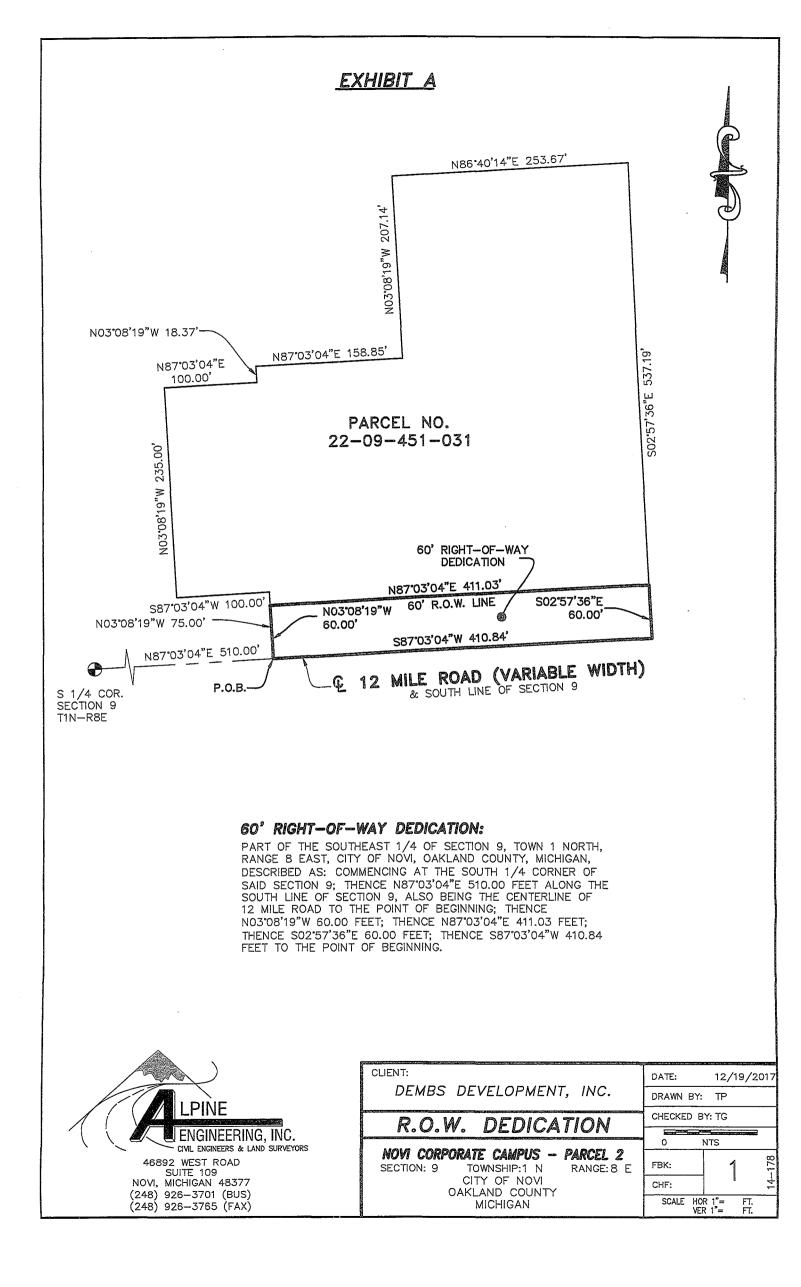
) ) ss.

)

STATE OF MICHIGAN

On this \_\_\_\_\_ day of \_\_\_\_\_ 2018, Robert J. Gatt, Mayor, and Cortney Hanson, Clerk, executed the foregoing document before me and, being duly sworn, on behalf of the City of Novi with its full authority and as its free act and deed.

Notary Public Acting in Oakland County, Michigan My commission expires:



## QUIT CLAIM DEED

KNOW ALL PERSONS that the City of Novi, a Michigan Municipal Corporation, whose address is 45175 Ten Mile Road, Novi Michigan, 48375, ("Grantor"), Quit Claim(s) to Board of County Road Commissioners of the County of Oakland, ("Board") State of Michigan, a public body corporate located at 31001 Lahser Road, Beverly Hills, Michigan 48025, a portion of the following described premises situated in the City of Novi, County of Oakland, State of Michigan, to-wit:

Part of Tax Parcel No.: 50-22-09-451-032

## SEE PARCEL DRAWING, ATTACHED AS EXHIBIT "A," AND LEGAL DESCRIPTION, ATTACHED AS EXHIBIT "B," BOTH OF WHICH ARE INCORPORATED BY REFERENCE HEREIN

If this parcel is unplatted, the following applies: The grantor grants to the grantee the right to make 0 divisions under section 108 of the land division act, Act No. 288 of the Public Acts of 1967, as amended. This property may be located within the vicinity of farmland or a farm operation. Generally accepted agricultural and management practices which may generate noise, dust, odors and other associated conditions may be used and are protected by the Michigan right to farm act.

Exempt from county and state taxation pursuant to MCL 207.505(a) and MCL 207.526(a).

WHEREFORE, upon approval by the City of Novi, City Council, the undersigned Grantor hereby creates, confirms, and conveys the Quit Claim Deed described herein for the sum of \$1.00.

Dated this \_\_\_\_\_ day of \_\_\_\_\_ 2018.

GRANTOR: THE CITY OF NOVI, a Michigan municipal corporation

Robert J. Gatt, Mayor

Cortney Hanson, Clerk

) ) ss.

)

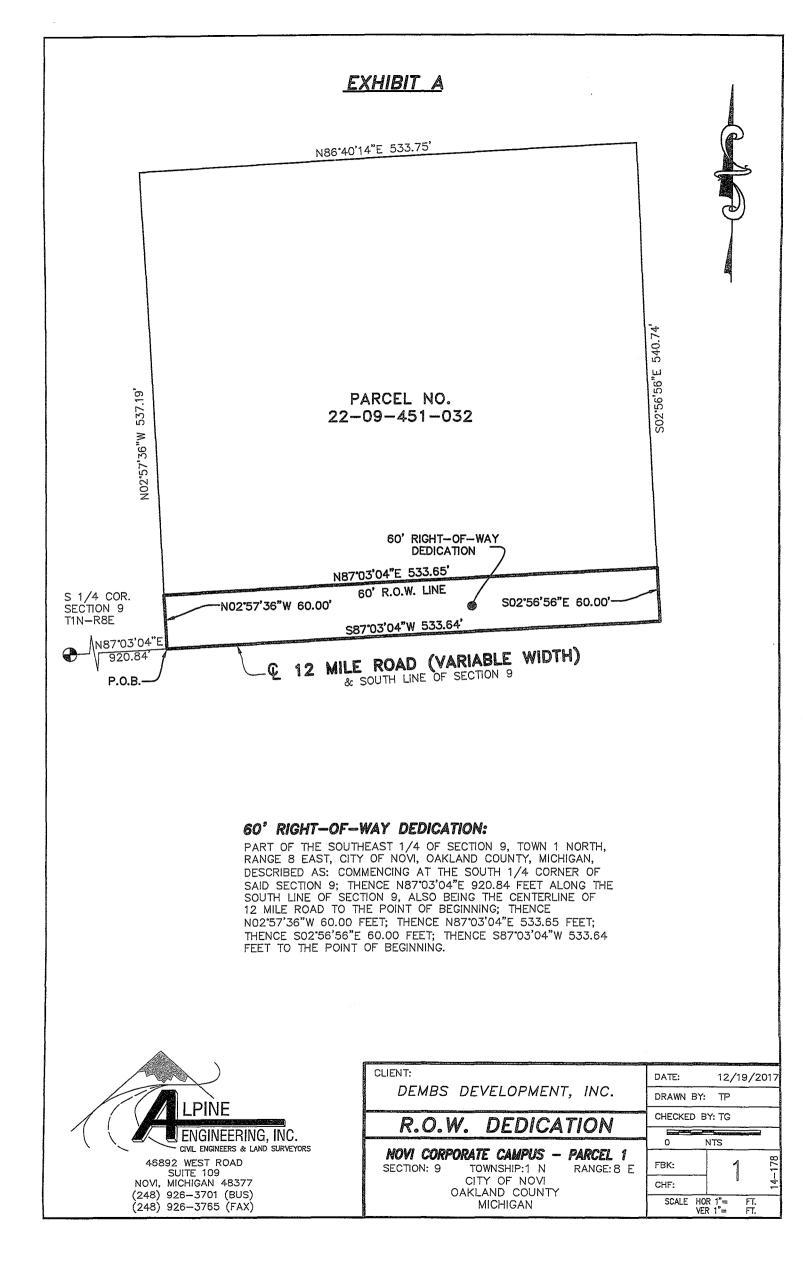
COUNTY OF OAKLAND

STATE OF MICHIGAN

On this \_\_\_\_\_ day of \_\_\_\_\_ 2018, Robert J. Gatt, Mayor, and Cortney Hanson, Clerk, executed the foregoing document before me and, being duly sworn, on behalf of the City of Novi with its full authority and as its free act and deed.

Notary Public Acting in Oakland County, Michigan My commission expires: \_\_\_\_\_

2



Please do not use the browser's back button. Please use the menu for a new search.

To see a copy of the actual document click the numbers under the "Images" column. Test Image Viewer

Pin Number Search Results for Oakland County

Pin Number	instrument #	Split	Year	Document Type	Property Type	File Date	Liber	Page	Images
22-09-451-031	0176393		2015	PART DIS FIN STMT	SEC	09/01/2015	48556	504	2
22-09-451-031	0191610		2015	DEED	SEC	09/24/2015	48635	476	3
22-09-451-031	0191611		2015	MORTGAGE	SEC	09/24/2015	48635	479	15
22-09-451-031	0191612		2015	ASSIGNMENT OF LEASE	SEC	09/24/2015	48635	494	10
22-09-451-031	0191613		2015	NOT OF COMMENCEMENT	SEC	09/24/2015	48635	504	1
22-09-451-031	0040121		2016	TERMINATION STMT	SEC	03/08/2016	49125	740	2
22-09-451-031	0088230		2017	EASEMENT	SEC	05/03/2017	50631	098	8
22-09-451-031	0070684		2018	PARTIAL DISCHARGE	SEC	04/25/2018	51756	100	4
22-09-451-031	0071448		2018	PART DIS OF MORTGAGE	SEC	04/26/2018	51760	312	4
22-09-451-031	0112615		2018	DIS OF ASG OF RENTS	SEC	07/06/2018	51973	830	2
22-09-451-031	0112616		2018	DIS OF MORTGAGE	SEC	07/06/2018	51973	832	2
22-09-451-031	0113345		2018	MORTGAGE	SEC	07/09/2018	51977	698	17
22-09-451-031	0113346	1	2018	ASSIGNMENT OF LEASE	SEC	07/09/2018	51977	715	7
22-09-451-031	0113347		2018	TERM NOT OF COMMENCE	SEC	07/09/2018	51977	722	2
22-09-451-031	0113348		2018	NOT OF COMMENCEMENT	SEC	07/09/2018	51977	724	1

Current Search Criteria:

Pin Number: 22-09-451-031 Doc Type: All App Code: Land Date Range: No Date Range

Terms of Service

NOTICE: We collect personal information on this site. To learn more about how we use your information, see our Privacy Policy. Contact us by email at one of the listings below for further information or support. Information & Support

© 2018 Conduent Business Services LLC. All rights reserved.



December 22, 2017

Glenn Jones Dembs Development 27750 Stansbury, Suite 200 Farmington Hills, MI 48334

#### Re: Novi Corporate Campus Parcel 2 - Acceptance Documents Review Novi # JSP14-0060 SDA Job No. NV15-246 FINAL DOCUMENTS APPROVED

Dear Mr. Jones:

We have reviewed the Acceptance Document Package received by our office on December 15, 2017 against the Final Site Plan (Stamping Set) approved on October 9, 2015 and against as-built records. We offer the following comments:

### **Final Acceptance Documents:**

The following items must be provided prior to the issuance of a Temporary Certificate of Occupancy. All documents must be completed using black ink as the County will reject them otherwise.

- 1. On-Site Water System Easement (executed: exhibit dated 5/14/2015) Exhibits Approved.
- 2. Off-Site Water System Easement (executed: exhibit dated 5/14/2015) Exhibits Approved.
- 3. On-Site Sanitary Sewer Easement (executed: exhibit dated 2/1/2017) Exhibits Approved.
- **4.** On-Site Sanitary Monitoring Manhole Access Easement (executed: exhibit dated 2/1/2017) Exhibits Approved.
- 5. Off-Site Sanitary Sewer Easement (executed: exhibit dated 5/14/2015) Exhibits Approved.
- 6. On-Site Storm Sewer Easement (executed: exhibit dated 5/14/2015) Exhibits Approved.
- 7. Off-Site Storm Sewer Easement (executed: exhibit dated 5/14/2015) Exhibits Approved.
- 8. Ingress/Egress Easement (executed: exhibit dated 5/14/2015) Exhibits Approved.
- 9. Bills of Sale: Sanitary Sewer System and Water Supply System SUPPLIED Approved.
- **10.** Full Unconditional Waivers of Lien from contractors installing public utilities –PROVIDED
- 11. Sworn Statement PROVIDED
- **12.** Warranty Deed for 12 Mile Road 60 foot right-of-way (unexecuted: exhibit dated 12/19/17) Exhibit Approved



Unless otherwise stated above, the documents as submitted were found to be acceptable by our office pending review by the City Attorney. Legal review will not occur until a current title policy is submitted to the City. For those documents which require revisions, please forward those revised documents to the City for further review and approval.

The City Attorney's Office will retain the original documents in their files until such time as they are approved and ready (notarized and executed properly) for the Mayor's signature.

**It should be noted** that the Plan Review Center Report dated May 5, 2015 contains all documentation requirements necessary prior to construction and occupancy of the facility.

If you have any questions regarding this matter, please contact this office at your convenience.

Sincerely,

## SPALDING DEDECKER

r E. Reynolds, PE

Senior Project Engineer

Cc (via Email):

Theresa Bridges, City Construction Engineer Cortney Hanson, City Clerk Sarah Marchioni, City Building Project Coordinator Ted Meadows, Spalding DeDecker George Melistas, City Engineering Senior Manager Darcy Rechtien, City Construction Engineer Angie Pawlowski, City Community Development Bond Coordinator Beth Saarela, Johnson Rosati, Schultz, Joppich PC Thomas Gizoni, Alpine Engineering