MEMORANDUM



TO: CITY OF NOVI PLANNING COMMISSION

FROM: CHRISTIAN CARROLL, PLANNER

THROUGH: BARBARA MCBETH, AICP, CITY PLANNER

SUBJECT: JSP 18-32 SRI VENKATESWARA TEMPLE AND

CULTURAL CENTER: PRELIMINARY SITE PLAN

EXTENSION

DATE: SEPTEMBER 11, 2020

The subject property is located in Section 16, south of Grand River Avenue and west of Taft Road, in residential acreage (RA) zoning district. The applicant has received Preliminary Site Plan approval for a temple and cultural center. Phase I of the project is complete and the applicant is requesting an extension in order to have more time to get the plans prepared for Phase II. The subject property is approximately 10.11 acres.

The Planning Commission held a public hearing and approved the Preliminary Site Plan and Storm Water Management Plan at the October 3, 2018 meeting. This approval is valid for two years.


The applicant has received Final Site Plan approval, but has yet to submit final stamping sets for Phase II of the project. The applicant intends to have all documents submitted to the City by the end of December.

The applicant is requesting a one-year extension of Preliminary Site Plan approval until October 2, 2021, as they are not yet ready to commence construction on the development. The Zoning Ordinance allows for three, one-year extensions of Preliminary and Final Site Plan approvals.

At this time, the Planning staff is not aware of any changes to the ordinances, or surrounding land uses, which would affect the approval of the requested extension for one year. **Approval of the extension of Preliminary Site Plan is recommended by staff**.

Attachments:

- 1. Letter of request for extension dated September 10, 2020 from Praveen Manyam, Manyam Group LLC
- 2. A copy of approved Preliminary Site Plan
- 3. Action Summary from October 3, 2018 Planning Commission meeting
- 4. Minutes from October 3, 2018 Planning Commission meeting



September 10, 2020

Lindsay Bell Planner City of Novi 45175 Ten Mile Road Novi, MI 48375

Dear Lindsay,

RE: SRI VENKATESWARA TEMPLE AND CULTURAL CENTER – PHASE II DEVELOPMENT JSP 18-32 : SITE PLAN REVIEW

The Sri Venkateswara Temple and Cultural Center wishes to request for an extension of time for the submission of the Final Stamping Set of drawings for the above-mentioned site plan review. We have been in the process of working with the relevant departments within the City of Novi to update information required to complete all necessary documents. However, during this time, our Civil Engineering team that was working with the City had restructured into two separate companies and with the additional shut downs due to the Covid-19 Executive Orders, it has been taking us a little longer to re-gather this information and put it back together for submission.


We have reached out to both of the engineering groups. One has responded back and is in the process of trying to work with us to collect this information, but some of the information may be with the other group. We are in that process of getting this sorted out. We anticipate we should have all these documents retrieved and put together within a few months' time, but anticipate no later than the end of December of this year in a worst-case scenario.

We appreciate your continued support as we complete this submission and look forward to an eventual successful development of our Phase II Cultural Center project for the organization and for the community.

Thank you,

MANYAM GROUP LLC

Praveen Manyam



CONTACT INFORMATION

CITY MANAGER PETE AUGER PHONE (248) 347-0420 45175 WEST 10 MILE ROAD NOVI, MI 48375

(248) 347-0475 45175 WEST 10 MILE ROAD NOVI, MI 48375

CITY OF NOVI PLANNER SRI KOMARAGIRI PHONE: (248) 735-5607 45175 WEST 10 MILE ROAD NOVI, MI 48375

CITY OF NOVI FIRE MARSHALL KEVIN PIERCE PHONE: (248) 347-0504 45175 WEST 10 MILE ROAD NOVI, MI 46376

CITY OF NOVI LANDSCAPE ARCHITECT RICK MEADER, R.L.A. PHONE: (248) 735-5621 45175 WEST 10 MILE ROAD NOVI, MI 48375

CITY OF NOVI CITY REVIEW ENGINEER DARCY RECHTIEN PHONE: (248) 347-0454 45175 WEST 10 MILE ROAD NOVI, MI 48375

	PERMIT & APPROVAL LIST		
	PRELIMINARY SITE PLAN PHASE 2: CITY OF NOVI	NOT APPROVED	
	FINAL SITE PLAN PHASE 2: CITY OF NOVI	NOT APPROVED	
	RIGHT-OF-WAY PERMIT; CITY OF NOVI	NOT REQUIRED	
	RIGHT-OF-WAY PERMIT, CAKLAND COUNTY ROAD COMMISSION	NOT REQUIRED	
	RIGHT-OF-WAY PERMIT: MICHIGAN DEPARTMENT OF TRANSPIRATION	NOT REQUIRED	
	STORM WATER MANAGEMENT PERMIT, OAKLAND COUNTY DRAIN COMMISSIONER	NOT REQUIRED	
	SOIL EROSION AND SEDIMENTATION CONTROL, CITY OF NOVI	NOT APPROVED	
	ACT 451 NOTICE OF COVERAGE: MICHIGAN DEPARTMENT OF ENVIRONMENTAL QUALITY	NOT REQUIRED	
	PART 301 INLAND LAKES & STREAMS AND PART 31 FLOCOPILAIN/WATER RESOURCES; MICHIGAN DEPARTMENT OF ENVIRONMENTAL QUALITY	NOT REQUIRED	
	PART 303 WETLAND PERMIT, MICHIGAN DEPARTMENT OF ENVIRONMENTAL QUALITY	NOT REQUIRED	
	WETLAND PERMIT, CITY OF NOVI	NOT REQUIRED	
	WOODLANDS PERMIT, CITY OF NOVI	NOT REQUIRED	
	PART 41 WASTEWATER SYSTEM PERMIT, MICHIGAN DEPARTMENT OF ENVIRONMENTAL QUALITY	NOT REQUIRED	
	ACT 399 WATER SYSTEM CONSTRUCTION	NOT REQUIRED	

ENGINEER/SURVEYOR

RMIT, MICHIGAN DEPARTMENT OF IVIRONMENTAL QUALITY



Matthew A Diffin, P.E.

PRELIMINARY SITE PLAN **SRI VENKATESWARA CULTURAL CENTER**

CITY OF NOVI, OAKLAND COUNTY, MICHIGAN **SECTION 16, TOWN 1 NORTH, RANGE 8 EAST**



SITE MAP

ARCHITECTURAL & PLANNING CONSULTANT



MANYAM GROUP energy consulting • facility manager CONTACT: PRAVEEN MANYAM 512 N. FRANKLIN STREET FRANKENMUTH, MICHIGAN 48734-1000 PHONE: 989.652.3030 FAX: 989.652.6879

OWNER \ DEVELOPER

Sri Venkateswara Temple and Cultural Center, Inc. 29482 Valley Bend Drive Farmington Hills, MI 48331

10 Mile Rd

SHEET INDEX				
SHE	ET NO.	DESCRIPTION		
"1 "2 "1 "4 "5 "6 "1 "8 "9 "10 "11 12 13 "14 "15 "16 "17 16 "17 16 "19 20 11 "22 23 24	TREE SURA WITLAND SITE PLAN SITE PLAN SITE GRADISTE GRADISTE GRADISTE GRADISTE GRADIST	HIG SURVEY I REMOVAL PLAN WEYN THEE REMOVAL, PLAN MINNEY VINTELAND DISTURBANCE PLAN NOI SOIL ENGINE CONTROL PLAN NO. 1 NOI SOIL ENGINE CONTROL PLAN NO. 2 NOI SOIL ENGINE CONTROL PLAN NO. 2 NOI SOIL ENGINE CONTROL PLAN NO. 2 CONTROL PLAN NOITER A COTTAN OF THE CONTROL PLAN NO. 1 CONTROL PLAN NOITER A CONTROL PLAN NO. 2 CONTROL PLAN NOITER MAN PLAN A PROPRIES NO. 1 CONTROL PLAN NOITER MAN PLAN A PROPRIES NO. 3 CONTROL PLAN NOITER MAN PLAN A PROPRIES NO. 4 CONTROL PLAN NOITER MAN PLAN A PROPRIES NO. 4 CONTROL PLAN NOITER MAN PLAN A PROPRIES NO. 4 CONTROL PLAN NOITER MAN PLAN A PROPRIES NO. 4 CONTROL PLAN NOITER MAN PLAN A PROPRIES NO. 4 CONTROL PLAN NOITER MAN PLAN A PROPRIES NO. 4 CONTROL PLAN NOITER MAN PLAN A PROPRIES NO. 4 CONTROL PLAN NOITER MAN PLAN A PROPRIES NO. 4 CONTROL PLAN NOITER MAN PLAN A NOTER NOITER MAN PLAN PLAN PLAN PLAN PLAN PLAN PLAN PL		
	AF	RCHITECTURAL PLANS		
A201 A202 A203 A204 A205 A206 *A301 *A302 *A303 *A304 *A305	PHASE 1 - T PHASE 1 - T PHASE 1 - T PHASE 1 - T PHASE 2 - C PHASE 2 - C PHASE 2 - C PHASE 2 - C	EMPLE FAN - PRET FLOOR BEHLE FAN - SECOND FLOOR EMPLE SECOND FLOOR EMPLE SECOND FOR EMPLE SECOND FOR SECOND FOR SECOND EMPLE SECOND FOR SECOND		
	CITY OF NOVI - STANDARD DETAILS			
"1 2 "3 "4 "5 "6 "7 e	SANITARY S SANITARY S WATER SYS WATER SYS LANDSCAPE	WER DETAILS NO. 1 SEWER DETAILS NO. 1 SEWER DETAILS NO. 2 STEM DETAILS NO. 1 STEM DETAILS NO. 2		

* INDICATES PLANS INCLUDED IN THE PHASE 2 SET, ALL OTHER SHEETS INCLUDE INFORMATION THAT WAS ALREADY CONSTRUCTED IN 2010.

WAVER REQUEST

I, THE DEVELOPER WAS GRANTED A WANTER FROM SECTION \$59K3/M ADJACENT RESIDENTIAL BERNT THE

I, THE DEVELOPER WAS GRANTED A WANTER FROM SECTION \$59K3/M ADJACENT RESIDENTIAL BERNT THE

THE CREENBLIT AREA AS PROPOSED THE EMBANKMENT WILL BE CONSTRUCTED TO PROVIDE 3'TO 5' GRADE

OFFERENTIAL BETWEEN THE PROPERTY LIBEA DIT THE PROPOSED PRARKING. IN 2010 THE DEVELOPER ISTALLED A 6' HIGH BRICK WALL, TREES, AND SHRUBS TO PROVIDE THE REQUIRED SCREENING OF THE PARKING LOT MEETING THE INTENT OF THE ORDINANCE.

THE INTERT OF THE ORDINANCE.

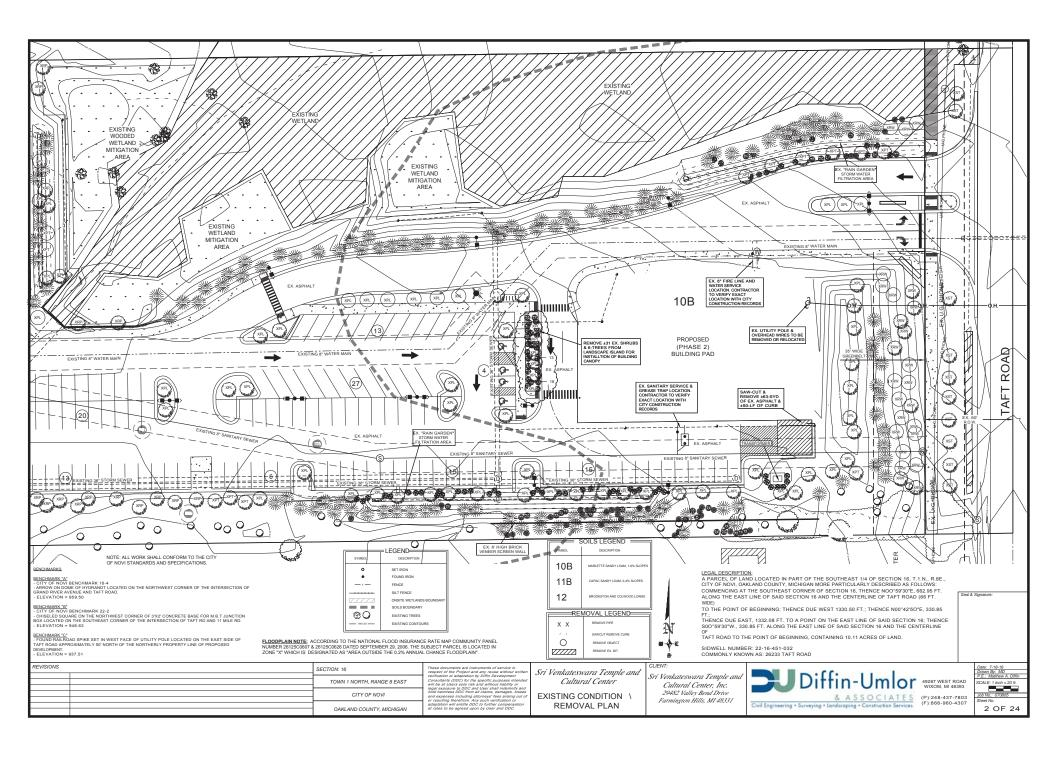
VARANCE REDUCEST
IN 2009 THE DEVELOPER WAS GRANTED A VARIANCE FROM
SECTION 2400 WHICH REQUIRES A 35 FOOT MAXIMUM
BUILDING HEIGHT FOR THE TEMPLE BUT NOT FOR THE
CULTURAL CHETIE, IT IS THE INTERNIT THAT THE MAIN BODY
OF THE 2 STORY TEMPL IS LESS THAN 35 FEET HIGH, THE
STEPPLES AND OTHER DECORATIVE ORDINANTS OF THE BUILDINGS ARE AS HIGH AS 55'-1" FEET.




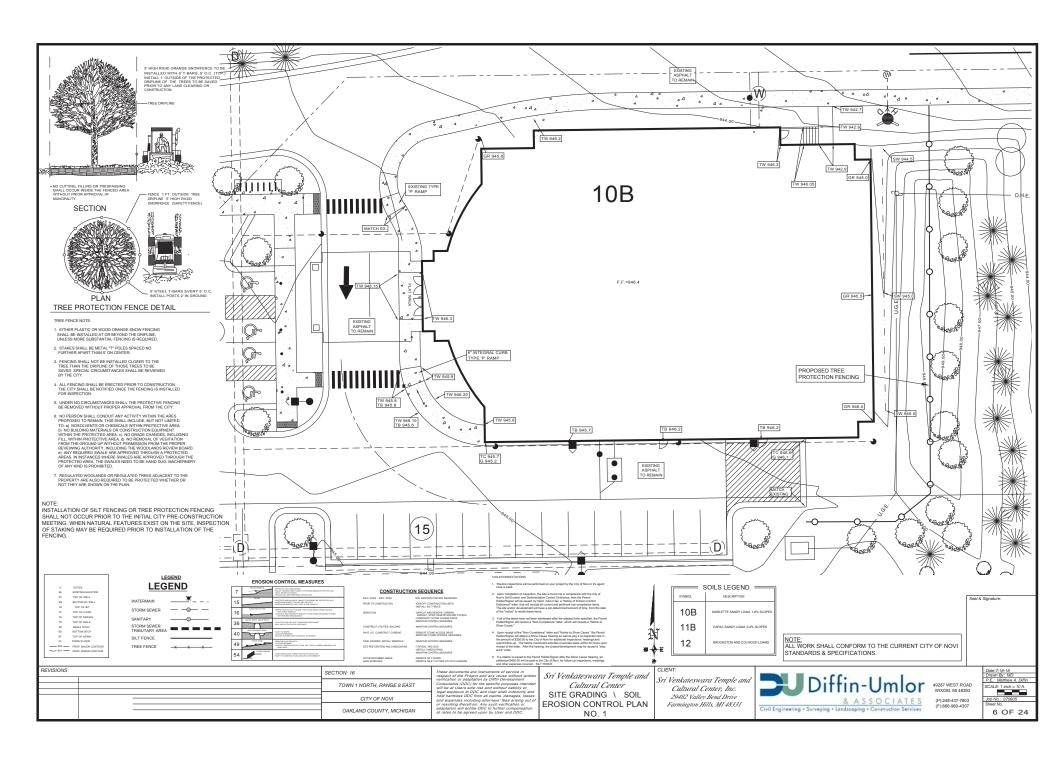


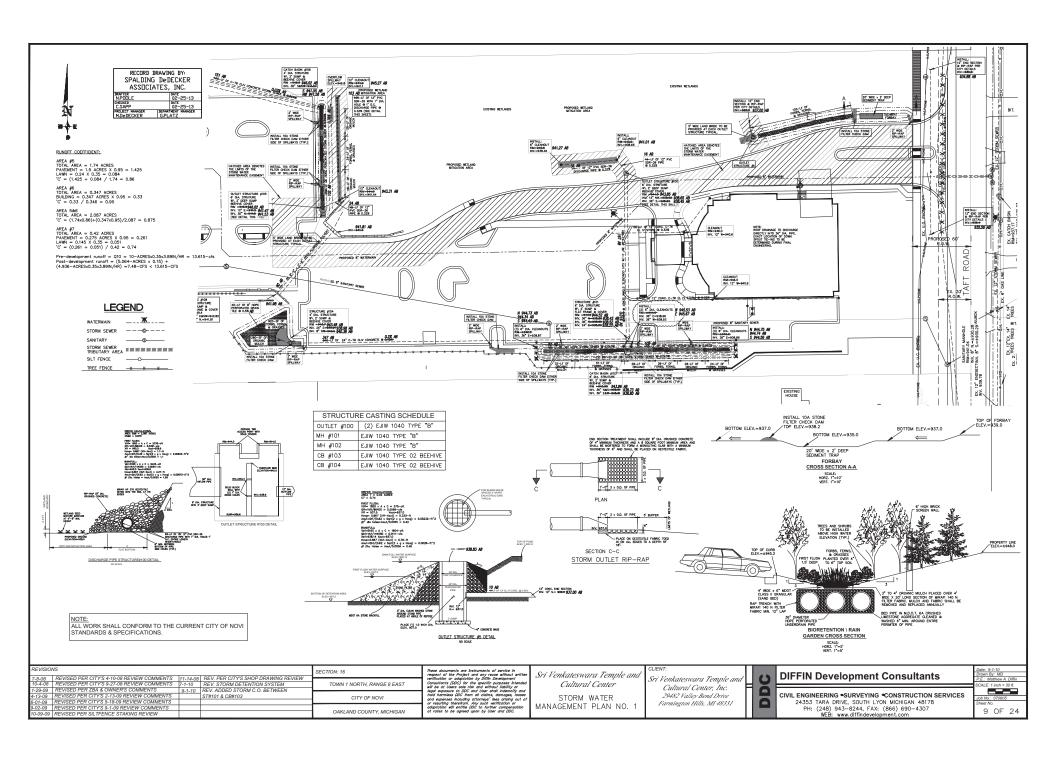
Venkateswara Cultural Ce PHASE 2 COVER SHEET

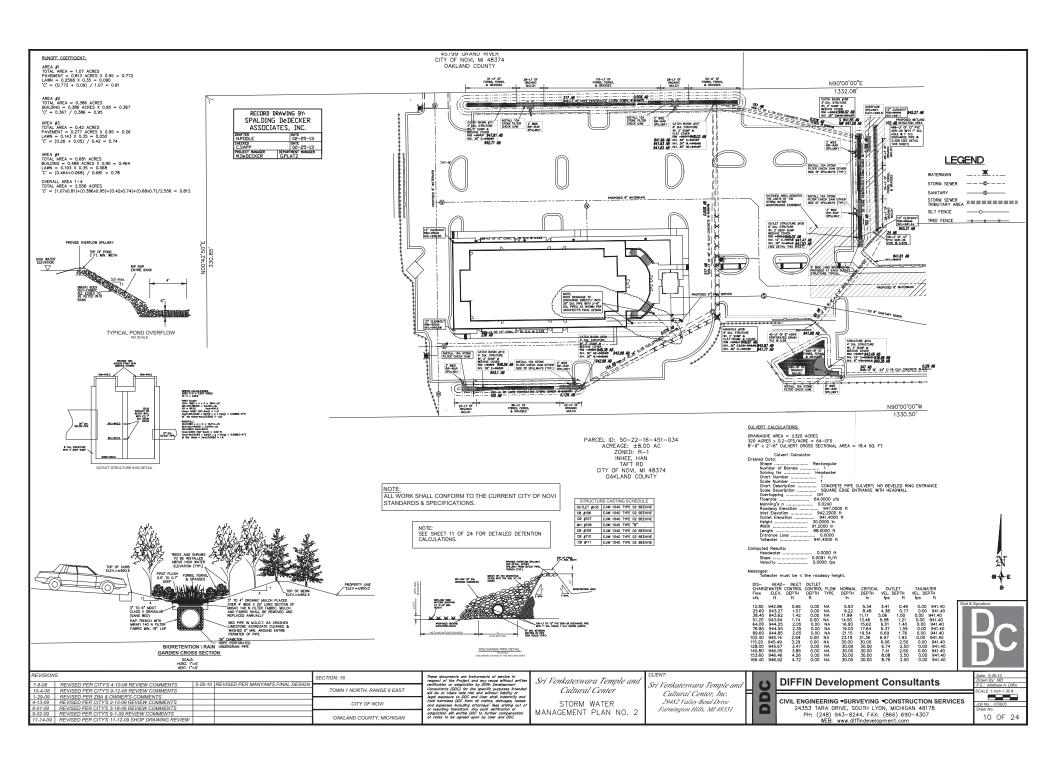
1 OF 24

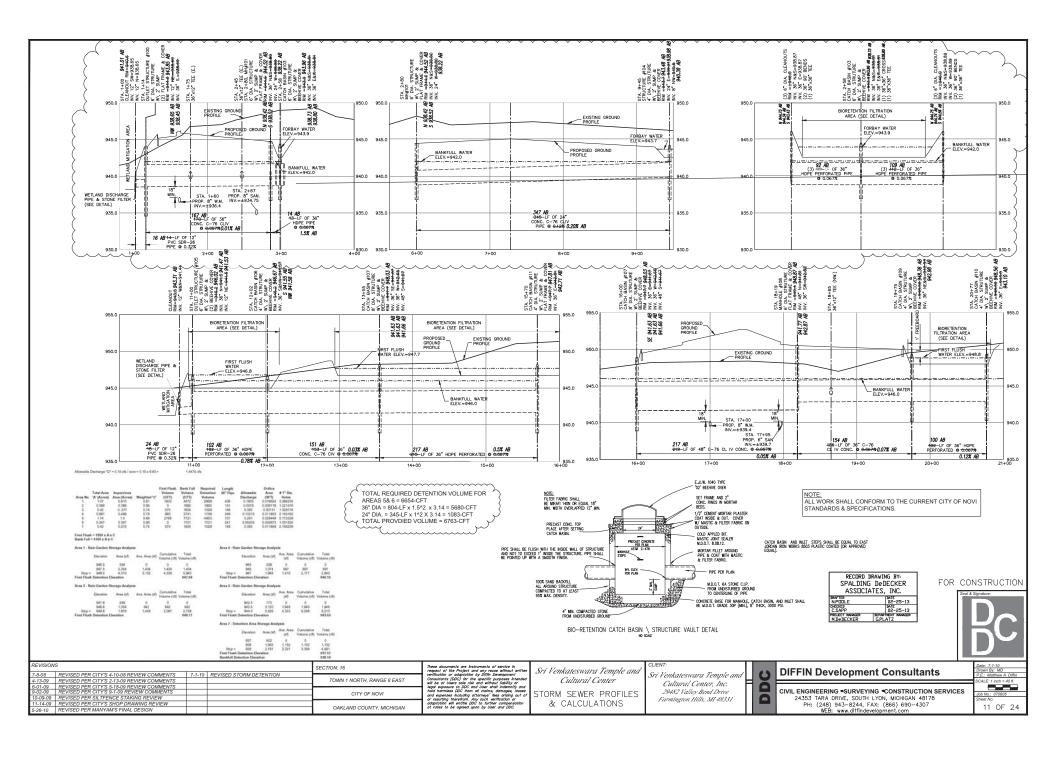


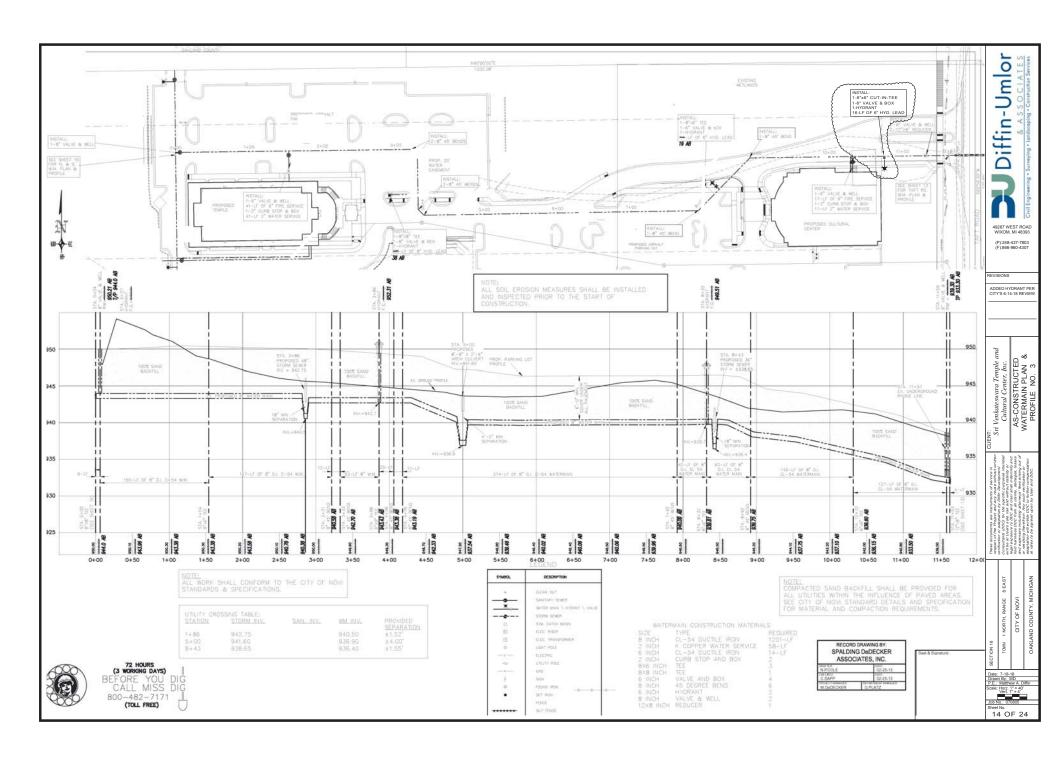












<u>→</u> N ♣ s

NOTE:
ALL SOIL EROSION MEASURES SHALL BE INSTALLED
AND INSPECTED PRIOR TO THE START OF
CONSTRUCTION.

INSTALL: 1-8" PLUG (N.)

950

935

STA. 0+12 8" VALVE & WELL 10 AB RIM=949.9 949.75 AB TP 943.85 AB

0+00

INSTALL: 1-8" VALVE & WELL

INSTALL:
1-8*x6" TEE
1-6* VALVE & bOX
1-HYDRANT
44-LF OF 6" HYD. LEAD

A. 0+16 DRANT -956-5 952.92 AB

330.85°

EX. GROUND PROFILE

PROP. GROUND PROFILE

PROPOSED 8 WATER

1+50

STA. 1+12 8"X8" TEE (SEE SHEET 15) IP 943.97 AB

1+00

EE.

0+50

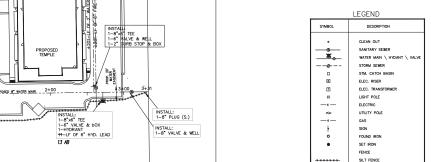
147 AB 448-LF OF 8" D.I. CL

943.73

2+00

NOTE: COMPACTED SAND BACKFILL SHALL BE PROVIDED FOR ALL UTILITIES WITHIN THE INFLUENCE OF PAVED AREAS.
SEE CITY OF NOVI STANDARD DETAILS AND SPECIFICATION
FOR MATERIAL AND COMPACTION REQUIREMENTS.

WATER	WATERMAIN CONSTRUCTION MATERIALS			
SIZE	TYPE	REQUIRED		
8 INCH	CL-54 DUCTILE IRON	331-LF		
6 INCH	CL-54 DUCTILE IRON	22-LF		
8X6 INCH	TEE	2		
6 INCH	VALVE AND BOX	2		
6 INCH	HYDRANT	2		
8 INCH	VALVE & WELL	2		
8 INCH	PLUG	2		



NOTE: ALL WORK SHALL CONFORM TO THE CURRENT CITY OF NOVI STANDARDS & SPECIFICATIONS

RECORD DRAWING BY: SPALDING DEDECKER ASSOCIATES, INC.



940 940 940 940 940 90+6 Well 10-940 90+6 We

3+50

STA. 2+68 8 x6 TEE TP 943.97 AB

2+50

943.00

3+00

72 HOURS (3 WORKING DAYS) | BEFORE YOU DIG CALL MISS DIG 800-482-7171 (TOLL FREE)



15 OF 24

DDC

REVISED PER CITY'S 5-18-09 REVIEW

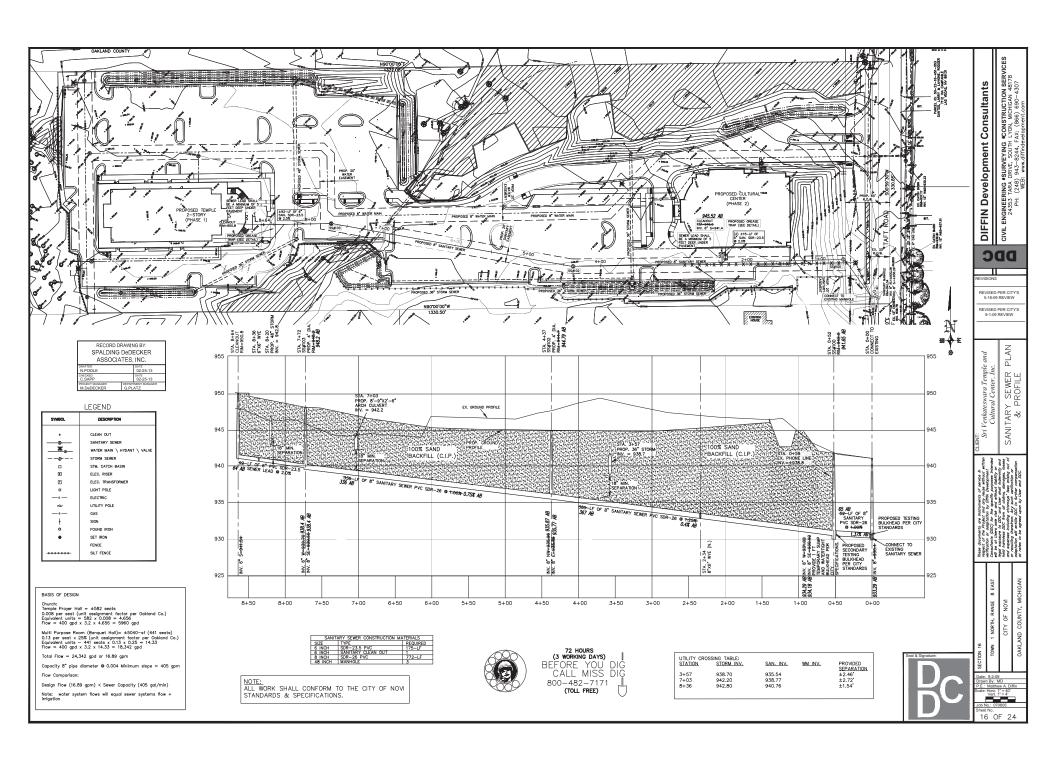
CIVIL ENGINEERING *SURVEYING *CONSTRUCTION SERVICES 24353 TARA DRIVE, SOUTH LYON, MICHIGAN 48178 PH. (248) 945–9244, R.N. (866) 690–4307 WEF. Journ Affichalmichant Prop. (1997) 940–9400

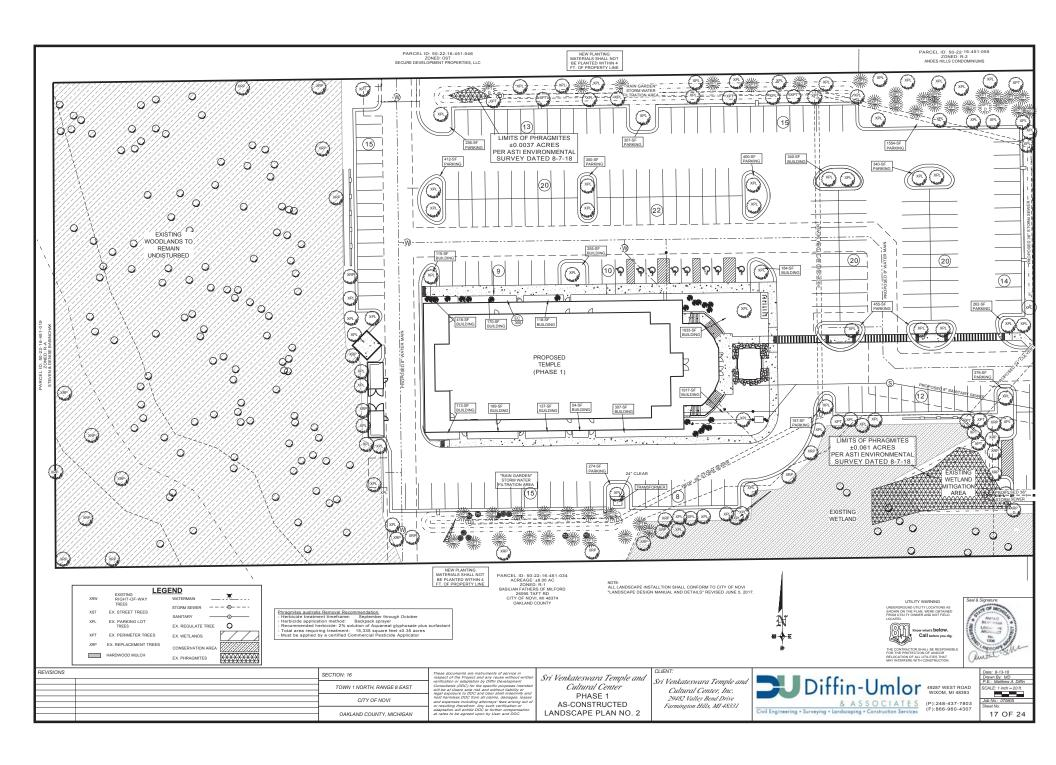
DIFFIN Development Consultants

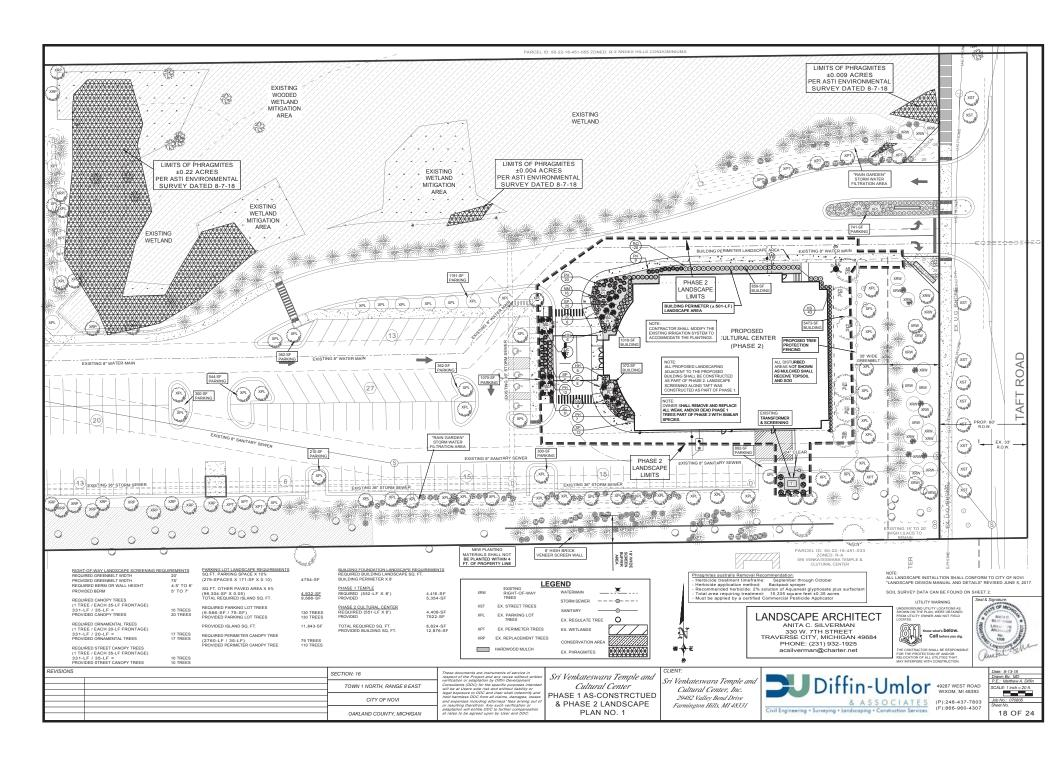
ઝ

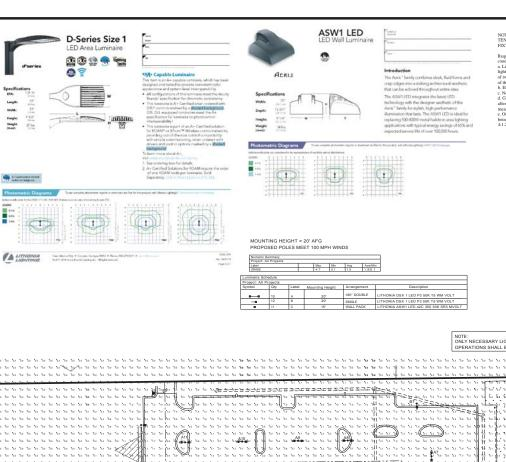
WATER MAIN PLAN PROFILE NO. 4 n: Sri Venkateswara Temple Cultural Center, Inc.

These documents are interpreted to denote in the memory of the place of any representation of the replace of any representation of the replace of any representation of the replace of the representation of the representat









NOTES: TENTATIVE HOURS OF OPERATION - SHALL BE 6 A.M. TO 10 P.M. DEPENDING ON FINAL USE. ALL LIGHT

Required conditions, When site plan approval is required for the installation or modification of exterior lighting, the following conditions shall apply be recorned in excess of the maximum height limitation of the distinct in which they are located. For example, the contraction of the contraction of the fature, which is the contraction of the fature.

In the contraction of the fature.

In Electrical service to light futures shall be placed underground.

In Contraction of the fature.

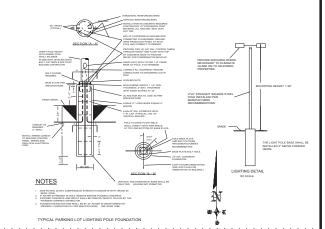
In Contraction of the fature experiment.

In Contraction of the fature.

In Contraction of the fature experiment.

In Contraction of the fature experiment.

In Contraction of the fature experiment experiments of the fature experiment experiments of the fature experiments of the



NOTE: ALL WORK SHALL CONFORM TO THE CITY OF NOVI STANDARDS AND SPECIFICATIONS.

NOTE: ONLY NECESSARY LIGHTING FOR SECURITY PURPOSES AND LIMITED OPERATIONS SHALL BE PERMITTED AFTER SITE'S HOURS OF OPERATION

REVISIONS SECTION: 16 TOWN 1 NORTH, RANGE 8 EAST OAKLAND COUNTY, MICHIGAN

Sri Venkateswara Temple and Cultural Center AS-CONSTRUCTED LIGHTING PHOTO METRIC PLAN

Sri Venkateswara Temple and Cultural Center, Inc. 29482 Valley Bend Drive Farmington Hills, MI 48331







- ALL SURPLUS FILL MATERIAL AND TOPSOIL SHALL BE REMOVED FROM SITE.
- THE EXISTING UTILITIES SHOWN ON THE DRAWINGS ARE APPROXIMAL LOCATIONS. THE CONTRACTOR SHOULD CONTACT THE APPROPRIE UTILITY COMPANY FOR THE EXACT LOCATION AND DEPTH OF EACH UTILITY.

- THE CONTRACTOR SHALL BE REQUIRED TO COMPLETE ALL WORK IN AN EXPEDITIOUS MANNER AND SHALL NOT STOP CONSTRUCTION FOR EXTENDED PERIODS ONCE CONSTRUCTION HAS BEGUN.
- THE CONTRACTOR SHALL FURNISH THE OWNER & THE CITY OF NOVI ONE COMPLETE SET OF "AS-BUILT" MYLARS UPON COMPLETION OF THE PROJECT. REFER TO ARTICLE 11-301-CI FOR CITY OF NOVI AS-BUILT REQUIREMENTS.
- THE CONTRACTOR SHALL REMOVE OFF SITE ALL TREES, VEGETATION, CONCRETE, STUMPS, FOOTING, AND FOUNDATIONS FROM PROJECT SITE AND DISPOSED OF AT A DISPOSAL SITE APPROVED TO ACCEPT THIS DEBRIS. PROVIDE OWNER WITH LOCATION(S) OF DISPOSAL SITE(S).
- DUMPSTER ENCLOSURE TO BE CMU CONSTRUCTION . CONTRACTOR TO SUBMIT FENCE GATE AND ENCLOSURE DETAILS TO ENGINEER PRIOR TO CONSTRUCTION.
- THE CONTRACTORS SHALL NOT ADJUST STRUCTURES TO FINAL GRADE UNTIL FINAL CURB AND PAVEMENT ELEVATIONS HAVE BEEN STAKED.
- UNTIL FINAL CURB AND FACEMENT SHOP DRAWINGS FOR ALL STRUCTURES.
 AND MATERIAL CERTIFICATIONS FOR APPROVAL PRIOR TO ORDERING

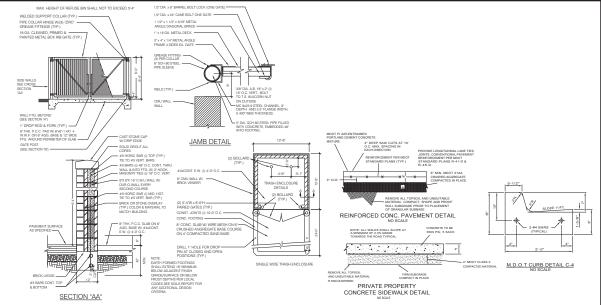
- CONTRACTOR TO THOROUGHLY CLEAN PAVEMENT PRIOR TO PLACEMENT OF FINAL LIFT BITUMINOUS SURFACING.
- ALL WORK TO BE DONE IN ACCORDANCE WITH M.D.O.T. 1990 STANDARD SPECIFICATIONS FOR CONSTRUCTION. SECTION 4.00.04 THRU 4.00.19.
- BITUMINOUS MIXTURE TO BE IN ACCORDANCE WITH M.D.O.T 7.10.06, TABLE 7.10.2.
- 5. ALL TRAFFIC CONTROL SIGNS AND PAVEMENT MARKINGS SHALL COMPLY WITH THE DESIGN AND PLACEMENT REQUIREMENTS OF THE MICHIGAN MANUAL OF UNIFORM TRAFFIC CONTROL DEVICES.
- 6. PARCHEMNT STRPING SHALL BE MOOT FAST DRY PAVEMENT MARKING.
 ALL ARROWS, STOP BARK, AND LANE LINES (4" WIDE SHOLL LINES
 AND LINES STRAINED WITH LINES AND LINES

- REINFORCED CONCRETE C-76 CL IV W/ PREMIUM JOINT.
- PRIOR TO CONSTRUCTION ANY DRAINAGE STRUCTURE, THE CONTRACTOR SHALL DETERMINE FOR HIMSELF WHAT TYPE OF TOP SECTION HE SHALL USE IN ESTABLISHING THE DESIGNATED RIM ELEVATIONS.
- MANHULES.

 4. CASTINGS WITHIN 18" CURB & GUTTER SHALL BE EJIW 7205M
- WATERLINE

 1. MINIMUM COVER TO TOP OF WATERMAIN SHALL BE 6 FEET FROM FINISHED GRADE.
- MINIMUM HORIZONTAL DISTANCE BETWEEN WATERMAINS AND SEWERS SHALL BE 10 FEET.
- ALL PRESSURE TAPS TO EXISTING WATERMAINS SHALL BE MADE ONLY UNDER CITY OF NOVI SUPERVISION. CONTRACTOR SHALL NOTIFY THE CITY OF NOVI FOR OPENING ANDIOR CLOSING. EXISTING VALVES OR WHEN CONNECTING TO EXISTING STUBS, AND FOR ALL PRESSURE TAPS.
- ALL MATERIALS TO BE APPROVED BY THE CITY OF NOVI PRIOR TO THE START OF CONSTRUCTION.

- TARY SEWER
 SANTARY SEWER PIPE:
 1) MANUNE: SDR-26 P.V.C. OR ABS TRUSSWELDED JOINTS.
 2) SEWER SERVICES: PVC ASTM D3034 SDR 23.5.
- ALL CONSTRUCTION AND MATERIALS SHALL CONFORM TO THE LATEST CITY OF NOVI STANDARD SPECIFICATIONS AND STANDARD DETAILS FOR SANITARY SEWER CONSTRUCTION.
- ALL SEWER WILL BE INSPECTED AND GIVEN FINAL APPROVAL BY THE CITY OF NOVI BEFORE BACKFILLING IS ALLOWED.
- ALL TRENCHES TO BE COMPACTED TO 95% MAXIMUM DENSITY ASTM D-1557



0

E

1 £

49287 WEST ROAD WIXOM, MI 48393

(P):248-437-7803 (F):866-960-4307

SHEET

DETAIL

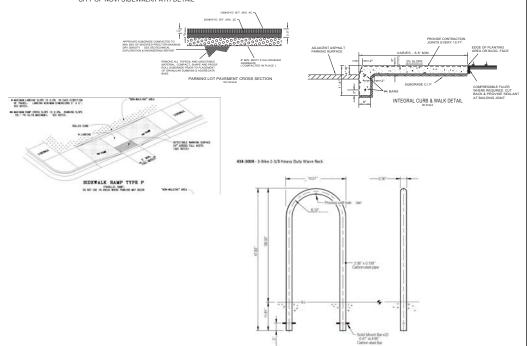
Sri Venkatesward Cultural (

7-18-18

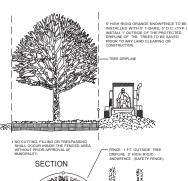
L.D. CH. M.D. P.M. MATTHEW A DIFFIN JOB NO. 070805

23 OF 24

CITY OF NOVI SIDEWALK/PATH DETAIL



BIKE RACK DETAIL



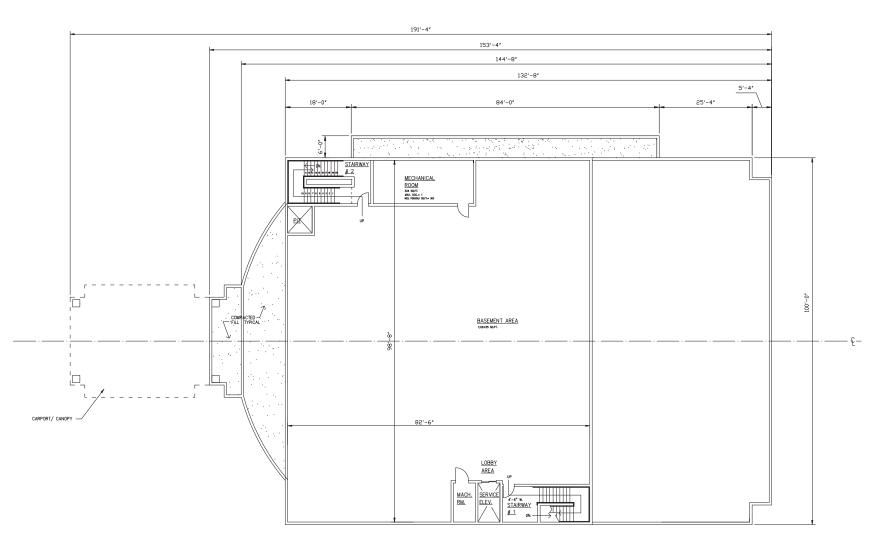
TREE PROTECTION FENCE DETAIL

- EITHER PLASTIC OR WOOD ORANGE SNOW FENCING SHALL BE INSTALLED AT OR BEYOND THE DRIPLINE UNLESS MORE SUBSTANTIAL FENCING IS REQUIRED.
- FENCING SHALL NOT BE INSTALLED CLOSER TO THE TREE THAN THE DRIPLINE OF THOSE TREES TO BE SAVED. SPECIAL CIRCUMSTANCES SHALL BE REVIEWED BY THE CITY.
- ALL FENCING SHALL BE ERECTED PRIOR TO CONSTRUCTION.
 THE CITY SHALL BE NOTIFIED ONCE THE FENCING IS INSTALLED FOR INSPECTION.
- BE REMOVED WITHOUT PROPER APPROVAL FROM THE CITY.

 NO PERSON SHALL CONDUIT ANY CATUTTY WITHIN THE ARES
 PROPOSED TO REMAIN, THIS SHALL INCLUDE, BUT NOT LIMITED.

 1) NO BULLION MATERIALS OR CONSTRUCTION EQUIPMENT
 WITHIN THE PROTECTED AREA. c) NO GRADE CHANGES, INCLUDING
 FROM THE GROUND UP WITHOUT FREMISSION FROM THE PROPERT
 REVIEWING AUTHORITY, BULLIONIC THE WOOD LANDS REVIEW BOAD
 AREAS. IN INSTANCES WHERE SWEEP AREA PROPED THROUGH THE
 PROTECTED AREA. THE SWALES NEED TO BE HAND DUG, MACHERNERY
 OF ARY MAD PERCHAINED.
- REGULATED WOOLANDS OR REGULATED TREES ADJACENT TO THE PROPERTY ARE ALSO REQUIRED TO BE PROTECTED WHETHER OR NOT THEY ARE SHOWN ON THE PLAN.

INSTALLATION OF SILT FENCING OR TREE PROTECTION FENCING SHALL NOT OCCUR PRIOR TO THE INITIAL CITY
PRE-CONSTRUCTION MEETING. WHEN NATURAL FEATURES EXIST ON THE SITE, INSPECTION OF STAKING MAY BE REQUIRED PRIOR TO INSTALLATION OF THE FENCING



GENERAL NOTES:

- 1. BUILDING CODE: 2012 MICHIGAN BUILDING CODE
- BUILDING USE & OCCUPANCY CLASSIFICATION: ASSEMBLY GROUP A, A-3 COMMUNITY HALLS EXIT ACCESS TRAVEL DISTANCE = 250 FT
- BUILDING WILL BE FULLY EQUIPPED THROUGHOUT WITH AN AUTOMATIC SPRINKLER SYSTEM.
- ALL SINGLE SWING DOORS SHALL BE 3"-0" WIDE. DOORS SWING INTO HALLS AND OR CORRIDORS SHALL BE EQUIPPED WITH DOOR CLOSURES.
- ALL DOUBLE DOORS SHALL BE (2) 3"-0" WIDE LEAFS. DOORS SWING INTO HALLS AND OR CORRIDORS SHALL BE EQUIPPED WITH DOOR CLOSURES.



SCALE: 1/8" = 1'-0"



MANYAM GROUP
OR A FRANCE OF THE STATE OF THE



PHASE II: CULTURAL CENTER - BASEMENT FLOOR PLAN
SV TEMPLE AND CULTURAL CENTER
NON, MOTEON

PH

THE STATE OF T

DRAWN BY DP CHECKED BY PM

SOUTE DATE

DATE 4-11-2018

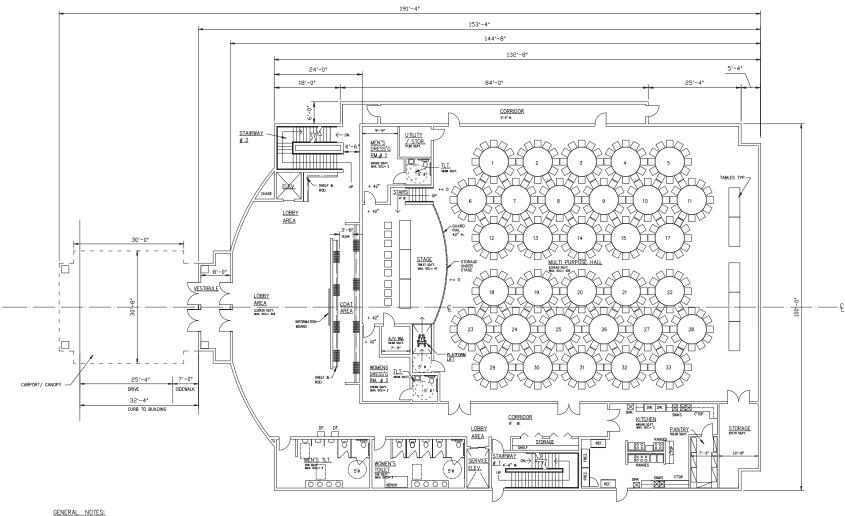
-

CENTER PHASE II: CULTURAL CENTER - FIRST FLOOR PLAN AND CULTURAL

PM

₩-1-0

4-1-208



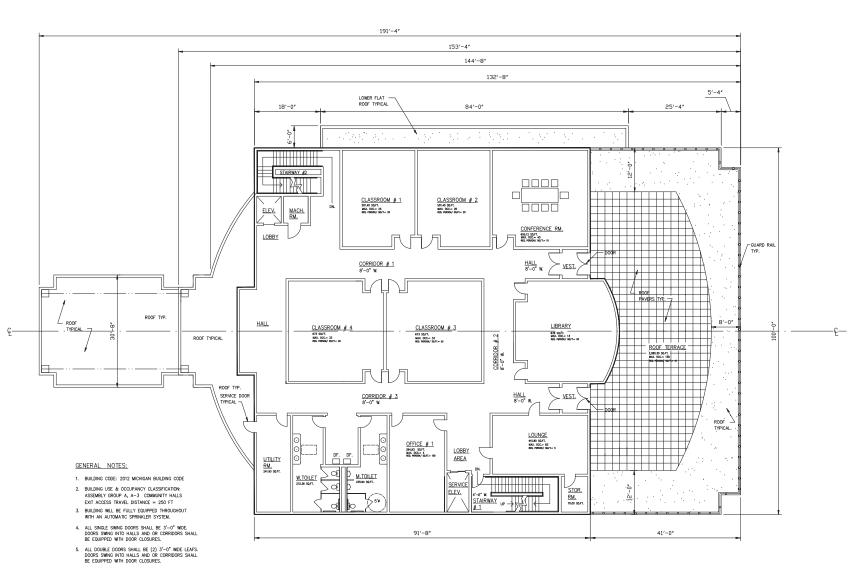
- 1. BUILDING CODE: 2012 MICHIGAN BUILDING CODE
- 2. BUILDING USE & OCCUPANCY CLASSIFICATION: ASSEMBLY GROUP A, A-3 COMMUNITY HALLS
 EXIT ACCESS TRAVEL DISTANCE = 250 FT
- 3. BUILDING WILL BE FULLY EQUIPPED THROUGHOUT WITH AN AUTOMATIC SPRINKLER SYSTEM.
- ALL SINGLE SWING DOORS SHALL BE 3'-0" WIDE. DOORS SWING INTO HALLS AND OR CORRIDORS SHALL BE EQUIPPED WITH DOOR CLOSURES.
- ALL DOUBLE DOORS SHALL BE (2) 3'-0" WIDE LEAFS. DOORS SWING INTO HALLS AND OR CORRIDORS SHALL BE EQUIPPED WITH DOOR CLOSURES.
- OCCUPANCY BASED ON MULTI-PURPOSE HALL, SQ.FT. = 6.516.63 REQ'D SQ. FT/ PERSON = 15 , TOTAL OCCUPANCY = 434
- NUMBER OF 8 FT. DIAMETER TABLES, TOTAL = 36 SEATING PER TABLE = 12 SEATS TOTAL OCCUPANTS BASED ON NUMBER OF TABLES AND SEATING PER TABLE, TOTAL OCCUPANTS FOR MULTI-PURPOSE HALL, TOTAL OCCUPANTS = 396
- OCCUPANCY BASED ON STAGE, SQ.FT = 708.57 REQ'D SQ.FT. / PERSON = 15 , TOTAL OCCUPANCY = 47 NUMBER OF 8 FT x 3 FT. TABLES, TOTAL = 2 SEATING PER TABLE = 3 SEATS TOTAL OCCUPANTS BASED ON NUMBER OF TABLES AND SEATING PER TABLE, TOTAL OCCUPANTS FOR

STAGE, TOTAL OCCUPANTS = 9

FIRST FLOOR PLAN

SCALE: 1/8" = 1'-0"





SECOND FLOOR PLAN

SCALE: 1/8" = 1'-0"

MANYAM GROUP



PHASE II: CULTURAL CENTER - SECOND FLOOR PLAN SV TEMPLE AND CULTURAL CENTER NOT, MOTEON

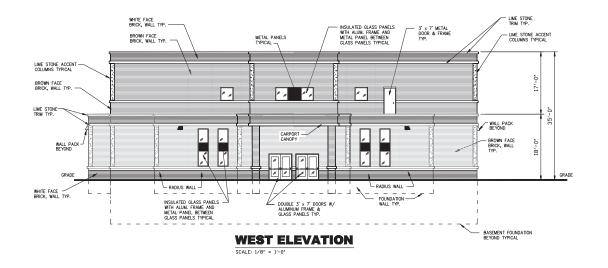
FREMENS / NOTES
FREMENS / NOTES
FREMENS OF THE ARMST LATOUT
OWER FREMENS FREMENS LATOUT

DEVOINEDA THE SE OF SE

DP OHEOGED BY PM SCALE 16"-1-0"

DATE 4-11-2018

JOS HAMSEN



MANYAM GROUP
BE N.FANGIN B.
FANGELITE, B. S. S.
MOTERINE : DEBENY (DAD)

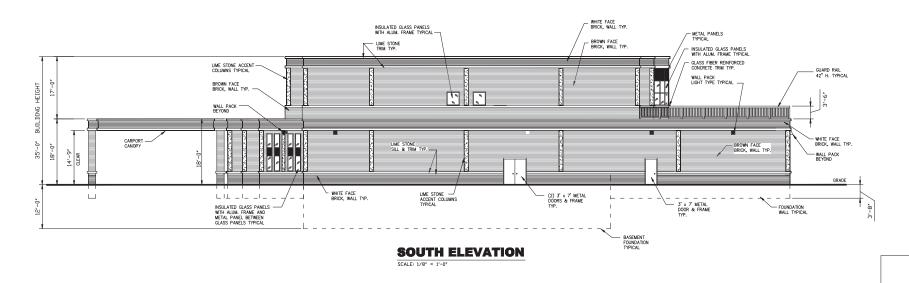


PHASE II: CULTURAL CENTER - EAST & WEST BUILDING ELEVATIONS
SV TEMPLE AND CULTURAL CENTER
NOT, MCHEN

DOWN NEWCOLE JUSTINE P

DRAWN BY
DP
CHECKED BY
PM
SCALE
18'-1-17'

DATE 6-21-20% JOS HAMBER



MANYAM GROUP

7

PHASE II: CULTURAL CENTER - NORTH & SOUTH BUILDING ELEVATIONS

SV TEMPLE AND CULTURAL CENTER
NOV. MCHON

PHASE I: CULTURA
SV TEMPLE
NOVI. MCHIGAN

MANYAM GROUP od n. Francia St. Francia Ca. 200 Appropriate - Bedesson Bessett



SV TEMPLE: PROPOSED CULTURAL CENTER 2223 TAFT ROAD NOVI, MICHGAM 48374 PHASE II : PROPOSED CULTURAL CENTER - WEST BUILDING ELEVATION


FEMILION / NOTES
CONSER REVISIONS
REVISION COLLON BLEV WEST

DRAWM BY DP CHECKED BY PM

80ALE

DATE 5-21-208

JOB NAMEER





PLANNING COMMISSION ACTION SUMMARY

CITY OF NOVI Regular Meeting

October 3, 2018 7:00 PM

Council Chambers | Novi Civic Center 45175 W. Ten Mile (248) 347-0475

CALL TO ORDER

The meeting was called to order at 7:00 PM.

ROLL CALL

Present: Member Anthony, Member Avdoulos, Member Lynch, Member

Maday, Chair Pehrson

Absent: Member Greco (excused)

Also Present: Barbara McBeth, City Planner; Sri Komaragiri, Planner; Lindsay Bell,

Planner; Rick Meader, Landscape Architect; Beth Saarela, City

Attorney

APPROVAL OF AGENDA

Motion to approve the October 3, 2018 Planning Commission Agenda. Motion carried 5-0.

PUBLIC HEARINGS

1. VILLAS AT STONEBROOK JSP17-62

Public hearing at the request of Pulte Homes of Michigan, LLC for approval of the Special Land Use Permit, Preliminary Site Plan, wetlands permit, woodlands permit and Stormwater Management Plan. The subject property is approximately 26 acres and is located on the east side of Wixom Road, north of Eleven Mile Road in Section 17. The applicant is proposing a 43 duplex (86 total units) "age-targeted" ranch style housing units. The subject property is currently zoned I-2, General Industrial with Planned Suburban Low-Rise Overlay. The development also proposes a shared public entrance to Wildlife Woods Park, which is zoned RA and some related minor parking improvements within the park.

In the matter of Villas at Stonebrook JSP17-62, motion to approve the Special Land Use Permit based on and subject to the following:

- a. The proposed use will not cause any detrimental impact on existing thoroughfares (as the results of the TIA indicated that the development and adjacent roadways will experience acceptable levels-of-service and delays);
- b. The proposed use will not cause any detrimental impact on the capabilities of public services and facilities;
- c. The proposed use is compatible with the natural features and characteristics of the land (because necessary mitigation measures are proposed for the proposed impacts to natural features on the site);

- d. The proposed use is compatible with adjacent uses of land (because the proposed use conforms to the PSLR agreement and all standards for a two family detached home);
- e. The proposed use is consistent with the goals, objectives, and recommendations of the City's Master Plan for Land Use;
- f. The proposed use will promote the use of land in a socially and economically desirable manner;
- g. The proposed use is (1) listed among the provision of uses requiring special land use review as set forth in the various zoning districts of this Ordinance, and (2) is in harmony with the purposes and conforms to the applicable site design regulations of the zoning district in which it is located.

This motion is made because the plan is otherwise in compliance with Article 3, Article 4, Article 5, and Article 6 of the Zoning Ordinance and all other applicable provisions of the Ordinance. *Motion carried 5-0.*

In the matter of Villas at Stonebrook JSP17-62, motion to approve the Preliminary Site Plan, described as the alternate plan, with a maximum total of 42 buildings/84 units, based on and subject to the findings of compliance with Ordinance standards in the staff and consultant review letters and the conditions and the items listed in those letters being addressed on the Final Site Plan. This motion is made because the plan is otherwise in compliance with Article 3, Article 4, and Article 5 of the Zoning Ordinance and all other applicable provisions of the Ordinance. *Motion carried 5-0*.

In the matter of Villas at Stonebrook JSP17-62, motion to approve the Wetland Permit based on and subject to the findings of compliance with Ordinance standards in the staff and consultant review letters, and the conditions and items listed in those letters being addressed on the Final Site Plan. This motion is made because the plan is otherwise in compliance with Chapter 12, Article V of the Code of Ordinances and all other applicable provisions of the Ordinance. *Motion carried 5-0*.

In the matter of Villas at Stonebrook JSP17-62, motion to approve the Woodland Permit based on and subject to the findings of compliance with Ordinance standards in the staff and consultant review letters, and the conditions and items listed in those letters being addressed on the Final Site Plan. This motion is made because the plan is otherwise in compliance with Chapter 37 of the Code of Ordinances and all other applicable provisions of the Ordinance. *Motion carried 5-0*.

In the matter of Villas at Stonebrook JSP17-62, motion to approve the Stormwater Management Plan based on and subject to the findings of compliance with Ordinance standards in the staff and consultant review letters, and the conditions and items listed in those letters being addressed on the Final Site Plan. This motion is made because the plan is otherwise in compliance with Chapter 11 of the Code of Ordinances and all other applicable provisions of the Ordinance. *Motion carried 5-0*.

MATTERS FOR CONSIDERATION

1. SRI VENKATESWARA CULTURAL CENTER JSP18-32

Consideration at the request of Manyam Group for Preliminary Site Plan and Storm Water Management plan approval. The subject property contains 9.65 acres and is located in Section 16, on the west side of Taft Road and south of Grand River

Avenue. The site contains the Sri Venkateswara Temple building, which received Special Land Use and Site Plan approval in 2009. The applicant is proposing to construct phase 2 of the project: a 24,136 square foot, 2-story Cultural Center on the eastern portion of the site. The parking, drive areas, and utilities were previously constructed in phase 1, with only minor changes proposed now.

In the matter of Sri Venkateswara Cultural Center JSP18-32, motion to approve the Preliminary Site Plan based on and subject to the following:

- Landscape waiver from Section 5.5.3.D for deficiency of the required foundation plantings (73% provided, 75% required) because additional landscaping is provided in alternate locations, which is hereby granted;
- b. Landscape waiver from Section 5.5.3.D for location of foundation plantings away from the building because the area is close to the building and will beautify the entryway, which is hereby granted;
- c. The applicant providing the required 3250 gallons per minute fire flow as required by IFC 2012 Table B105.1 and the Fire Chief approving all hydrant locations;
- d. The findings of compliance with Ordinance standards in the staff and consultant review letters and the conditions and the items listed in those letters being addressed on the Final Site Plan.


This motion is made because the plan is otherwise in compliance with Article 3, Article 4, and Article 5 of the Zoning Ordinance and all other applicable provisions of the Ordinance. *Motion carried 5-0.*

In the matter of Sri Venkateswara Cultural Center JSP18-32, motion to approve the Stormwater Management Plan based on and subject to the findings of compliance with Ordinance standards in the staff and consultant review letters, and the conditions and items listed in those letters being addressed on the Final Site Plan. This motion is made because the plan is otherwise in compliance with Chapter 11 of the Code of Ordinances and all other applicable provisions of the Ordinance. *Motion carried 5-0*.

ADJOURNMENT

The meeting was adjourned at 7:30 PM.

^{*}Actual language of the motions subject to review.





PLANNING COMMISSION MINUTES

CITY OF NOVI Regular Meeting

October 3, 2018 7:00 PM

Council Chambers | Novi Civic Center 45175 W. Ten Mile (248) 347-0475

CALL TO ORDER

The meeting was called to order at 7:00 PM.

ROLL CALL

Present: Member Anthony, Member Avdoulos, Member Lynch, Member

Maday, Chair Pehrson

Absent: Member Greco (excused)

Also Present: Barbara McBeth, City Planner; Sri Komaragiri, Planner; Lindsay Bell,

Planner; Rick Meader, Landscape Architect; Beth Saarela, City

Attorney

PLEDGE OF ALLEGIANCE

Member Maday led the meeting attendees in the recitation of the Pledge of Allegiance.

APPROVAL OF AGENDA

Moved by Member Lynch and seconded by Member Avdoulos.

VOICE VOTE TO APPROVE THE OCTOBER 3, 2018 AGENDA MOTION MADE BY MEMBER LYNCH AND SECONDED BY MEMBER AVDOULOS.

Motion to approve the October 3, 2018 Planning Commission Agenda. *Motion carried 5-0.*

AUDIENCE PARTICIPATION

Nobody in the audience wished to speak.

CORRESPONDENCE

There was no correspondence.

COMMITTEE REPORTS

There were no Committee Reports.

CITY PLANNER REPORT

There was no City Planner report.

CONSENT AGENDA

There were no items on the consent agenda.

PUBLIC HEARINGS

1. VILLAS AT STONEBROOK JSP17-62

Public hearing at the request of Pulte Homes of Michigan, LLC for approval of the Special Land Use Permit, Preliminary Site Plan, wetlands permit, woodlands permit and Stormwater Management Plan. The subject property is approximately 26 acres and is located on the east side of Wixom Road, north of Eleven Mile Road in Section 17. The applicant is proposing a 43 duplex (86 total units) "age-targeted" ranch style housing units. The subject property is currently zoned I-2, General Industrial with Planned Suburban Low-Rise Overlay. The development also proposes a shared public entrance to Wildlife Woods Park, which is zoned RA and some related minor parking improvements within the park.

Planner Komaragiri said this is a familiar project, as the Planning Commission has reviewed the layout as part of the Planned Suburban Overlay Concept Plan approval process. A public hearing was held on February 7, 2018 and a favorable recommendation was made to City Council. The City Council considered the application on February 26 and provided tentative approval with some additional clarifications to be provided. At their August 27, 2018 meeting, the Concept Plan and the PSLR Agreement were finally approved. Minutes from all previous meetings are included in your packets.

Since the last time you saw this plan in February, there are no major changes to the site layout. The applicant is proposing to construct 43 duplex buildings, 86 homes in total, on the east side of Wixom Road, north of Eleven Mile Road. These are age-targeted, ranch-style homes with an optional loft or basement, which our current Master Plan has identified a need for. The Concept Plan proposes a connection to Providence Park Hospital trail system to the east. The project also proposes additional enhancement to the existing trail system within the hospital campus. The project proposes removal and remediation of the existing industrial facility and brownfield site. A secondary access is provided across the ITC Corridor connecting to Providence Parkway.

The subject property is located west of Providence Park Hospital and north of Wildlife Wood Park. The ITC Corridor abuts the property to the east. The site is currently zoned I-2 General Industrial, with a Planned Suburban Low-Rise Overlay. The subject property is surrounded by I-1 Light Industrial, to the north, R-1 Single Family Residential to the east and south, ITC Corridor to the east, and OSC Office Service and Commercial across the Corridor.

Planner Komaragiri said the Future Land Use map indicated PSLR Overlay for the subject property, Office Research Development and Technology and Community Commercial to the north, Office Commercial across the ITC Corridor. A Special Land Use is required for proposing multiple-family units using the PSLR Overlay option.

Based on the Planning Commission's input from the previous public hearing, the applicant has eliminated all the deviations that were requested from the Façade Ordinance, eliminated one Landscape deviation, and reduced the intensity of another one. A total of nine elevations are provided as part of the current Preliminary Site Plan submittal.

At the Council meeting, there was discussion about the access to the oil well through the proposed residential private road. Following the discussion at the Council meeting, the applicant has contacted the well company and offered to provide a new driveway access point from a location splitting off from a shared access drive on Wixom Road, in

order to avoid well truck traffic traveling through the residential development. The applicant is also offering to install a more convenient parking lot for use by park visitors, as shown on the screen in front of you.

The subject property has regulated woodlands and wetlands on the property. There are a total of eleven areas of wetland that add up to 1.97 acres. Of those, 0.54 acres of wetlands are being impacted and 23,000 cubic feet of wetland fill is being proposed. There are a total of 357 woodland trees on site. 197 trees, approximately 55% of the regulated trees, are proposed to be removed. The Landscape plan indicates a majority of the replacement trees are provided along the perimeter of the site, a few along the entrance drive, and a few along the eastern side of the central courtyard, as indicated in the green shaded areas on the screen. Staff will continue to work with the applicant to identify the final locations for the replacement trees and the remaining will be paid into the tree fund.

The proposed wetlands impacts would require about one acre of wetland mitigation. The applicant has requested to defer the review of off-site mitigation at the time of Final Site Plan, as a condition of the PSLR Agreement. Based on comments from Staff, the applicant has provided an alternative plan indicating that if such off-site mitigation cannot be located, the applicant intends to construct "Plan B" as shown on the screen, with on-site mitigation shown as blue shaded areas on the screen, with the reduction of two units if this alternate plan is implemented. This is in case they cannot find a suitable off-site mitigation elsewhere.

Planner Komaragiri said all reviewers are recommending approval with additional comments to be addressed with Final Site Plan. The Planning Commission is asked tonight to hold a public hearing and to approve or deny the Special Land Use and Preliminary Site Plan. The applicant, Joe Skore, is here tonight with his engineer, Bill Anderson, who I understand wants to give a small presentation, to answer any questions you may have.

Bill Anderson, with Atwell, said I'm here with Joe Skore, Vice President of Pulte Homes of Michigan. Sri gave a nice overview, but I just wanted to add a couple things; since we saw you, a couple of things have been added to the plan and this is the updated rendering that provides it.

We did add an access drive to that City Park to the south, Wildlife Woods Park. It's a pavilion there, so we added drive access down to that park and actually an ADA sidewalk proposed to that pavilion. We're also providing some signage off of Wixom to that City Park, so you'll be able to have public residents coming in and using that access drive down to that pavilion. Again, there are twelve parking spaces there. As part of that drive access, there will be a new access point to that well location as part of it.

This is Plan B that assuming we get favorable recommendations tonight for Preliminary, our Final will show a reduction of a unit, as Sri indicated. If you look on this rendering, it shows that unit on the southeast corner as being removed. So we're actually going to end up with 84 units, so that would be a plan change since you have seen it, as well. So the park improvements, but minus that one building or two units.

Mr. Anderson said and then also, we have finalized all of our off-site easements with the ITC and Providence Hospital. We're looking forward to connecting with their paths – it's

going to be great for our residents and the residents to the west. And then, as you know, we completed the PSLR Agreement and got that approved at the Council meeting last month. So a couple things I just wanted to note, and we're certainly here for any questions you might have on the Preliminary Site Plan.

Chair Pehrson asked if there was anyone in the audience that wished to address the Planning Commission regarding this project. Seeing no one, he asked if there was any correspondence.

Member Lynch said there was no correspondence.

Chair Pehrson closed the public hearing and turned it over to the Planning Commission for their consideration.

Member Lynch said I have a couple things. I guess the first one is kind of a pet peeve of mine – this tree fund thing. There's no place on that site that you could put these trees? You've got to put money into the tree fund? I'm looking at the site plan, and there's no place on there that you could put the trees instead of donating to the tree fund? Is that what I'm hearing?

Planner Komaragiri said they require about 127 replacement trees, and they are showing that all trees are being placed on the site. Staff is still just working with them with a few trees that we don't agree with the locations. It's not many, but they may end up putting those into the tree fund.

Member Lynch said why is anything going into the tree fund? There's plenty of open space to put the trees in.

Planner Komaragiri said as you can see on the screen, the areas in green are where the replacements are being proposed, and the rest of the site is quite landscaped to comply with the landscape requirements. So I think I would like to defer the question to Rick for more clarification.

Landscape Architect Meader said they intend to plant them all on site, it's just a matter of the math. It's not quite right and we disagree with their math. Basically, if they can't fit them, they'll put money in the tree fund, but we think they can fit them all.

Member Lynch said ok, and you know my position. If you take the trees out of one area, they should remain there somewhere.

Landscape Architect Meader said they fully intend to plant them all there, it's just a matter of getting the counts right.

Member Lynch said ok. The second thing is this mitigation plan, can you explain that to me? You're removing a unit, and what was the need for two detention ponds?

Mr. Anderson said there's detention, but if you fill a regulated wetland you need to replace that wetland at 1.5 times, and again we generally try to do that on-site but you can't always do that. In Novi, I believe, you can do off-site mitigation. So if I fill an acre of wetland on property, I can build an acre and a half wetland mitigation somewhere else in

the City. We looked at multiple other sites to do it there, we're going to do that here. It connects and interfaces with some other wetlands on-site, so we're going to do the wetland mitigation right on site. The impact is one building for us.

Member Lynch said so when these detention ponds all fill up and discharge, where do they discharge?

Mr. Anderson said there's a drainage course that runs southwesterly across the site. So all the stormwater goes in there, it does treatment and detention through those.

Member Lynch said so it does do treatment?

Mr. Anderson said it does do quality treatment, absolutely. It treats three different storm events and detains.

Member Lynch said ok, because I think it flows west at the end of the day and that's all part of the Huron River watershed I think.

Mr. Anderson said I think this is the Huron River Watershed.

Member Lynch said ok, so you're going to clean it up before you discharge.

Mr. Anderson said there's a significant wetland bay that runs northeasterly to southwesterly through there.

Member Lynch said ok, I see it. And the final thing is that I'm looking at your renderings, it looks like row housing. The stuff that I got in my package looks like brick row houses.

Mr. Anderson said these are the updated approved renderings.

Member Lynch said ok, I don't remember seeing those before. I take that comment back. Those are all of my comments.

Member Anthony said first, as this one is towards the end, having gone through quite a few approvals, I do like how the zoning was changed so that it created a nice buffer between where we have residential, where we have the school, where we have the hospital, and then the other industrial office area. So I think that was done well.

Thank you for working with the staff on redoing the facades. Looking at that new façade that's up there, I like the peaks and the architectural features there. I think it fits well with Novi. I like how you're working with the staff on the trees. I also agree with trying to keep the trees on site, but thank you for working with the staff to see that that's done. The wetland mitigation, I'm also one that leans towards trying to get it as close to where they're abated. It looks good. So it essentially meets all of the requirements for abatement. Is this a state regulated or city regulated wetland?

Planner Komaragiri said they are both. They are supposed to get an MDEQ permit.

Member Anthony said which is a more difficult requirement to meet.

Mr. Anderson said it's been applied for.

Member Anthony said ok. And when I look at all of these pieces – the zoning, façade, abatement, trees, wetlands – I like this and this is certainly something I can support. I'd be willing to make a motion.

Motion made by Member Anthony and seconded by Member Avdoulos.

Member Maday said I just have a question because I wasn't here the first time around and I was just looking at everybody else's notes. When it comes to, and this could just be mistake on my end, but when it comes to the brownfield issue, is there known contamination on the site from the previous industrial facility?

Joe Skore, with Pulte Homes of Michigan, said yes that is true. The site has contamination.

Member Maday said is it completely 100% delineated?

Mr. Skore said we've done multiple investigations with our environmental consultant and to answer your question, we are going to clean it up to be below residential levels and criteria.

Member Maday said ok that was my question. Just because my biggest concern is with the vapors, especially being that it's residential.

Mr. Skore said we are going to remediate the entire site and remove the contamination.

Member Maday said and do we know, and you may not know this, but the adjacent oil well – from what I've been told, it's owned by the City of Novi being leased. Do we know if that has any contamination on it itself?

Mr. Skore said not to my knowledge.

Member Maday said ok, thank you.

ROLL CALL VOTE TO APPROVE SPECIAL LAND USE MOTION MADE BY MEMBER ANTHONY AND SECONDED BY MEMBER AVDOULOS.

In the matter of Villas at Stonebrook JSP17-62, motion to approve the Special Land Use Permit based on and subject to the following:

- a. The proposed use will not cause any detrimental impact on existing thoroughfares (as the results of the TIA indicated that the development and adjacent roadways will experience acceptable levels-of-service and delays);
- b. The proposed use will not cause any detrimental impact on the capabilities of public services and facilities;
- c. The proposed use is compatible with the natural features and characteristics of the land (because necessary mitigation measures are proposed for the proposed impacts to natural features on the site);
- d. The proposed use is compatible with adjacent uses of land (because the proposed use conforms to the PSLR agreement and all standards for a two family detached home);

- e. The proposed use is consistent with the goals, objectives, and recommendations of the City's Master Plan for Land Use;
- f. The proposed use will promote the use of land in a socially and economically desirable manner;
- g. The proposed use is (1) listed among the provision of uses requiring special land use review as set forth in the various zoning districts of this Ordinance, and (2) is in harmony with the purposes and conforms to the applicable site design regulations of the zoning district in which it is located.

This motion is made because the plan is otherwise in compliance with Article 3, Article 4, Article 5, and Article 6 of the Zoning Ordinance and all other applicable provisions of the Ordinance. *Motion carried 5-0.*

ROLL CALL VOTE TO APPROVE PRELIMINARY SITE PLAN MOTION MADE BY MEMBER ANTHONY AND SECONCDED BY MEMBER AVDOULOS.

City Attorney Saarela said because this is the alternative plan that is being proposed, if you can amend the Preliminary Site Plan motion to indicate approval of the alternative plan with 42 buildings.

Member Anthony said we will amend the motion that it is for 42 buildings, 84 units, instead of the 43 buildings shown on the drawing.

Member Avdoulos seconded.

In the matter of Villas at Stonebrook JSP17-62, motion to approve the Preliminary Site Plan, described as the alternate plan, with a maximum total of 42 buildings/84 units, based on and subject to the findings of compliance with Ordinance standards in the staff and consultant review letters and the conditions and the items listed in those letters being addressed on the Final Site Plan. This motion is made because the plan is otherwise in compliance with Article 3, Article 4, and Article 5 of the Zoning Ordinance and all other applicable provisions of the Ordinance. *Motion carried 5-0*.

ROLL CALL VOTE TO APPROVE WETLAND PERMIT MOTION MADE BY MEMBER ANTHONY AND SECONDED BY MEMBER AVDOULOS.

In the matter of Villas at Stonebrook JSP17-62, motion to approve the Wetland Permit based on and subject to the findings of compliance with Ordinance standards in the staff and consultant review letters, and the conditions and items listed in those letters being addressed on the Final Site Plan. This motion is made because the plan is otherwise in compliance with Chapter 12, Article V of the Code of Ordinances and all other applicable provisions of the Ordinance. *Motion carried 5-0.*

ROLL CALL VOTE TO APPROVE WOODLAND PERMIT MOTION MADE BY MEMBER ANTHONY AND SECONDED BY MEMBER AVDOULOS.

In the matter of Villas at Stonebrook JSP17-62, motion to approve the Woodland Permit based on and subject to the findings of compliance with Ordinance standards in the staff and consultant review letters, and the conditions and items listed in those letters being addressed on the Final Site Plan. This motion is made because the plan is otherwise in compliance with Chapter 37 of the Code of Ordinances and all other applicable

provisions of the Ordinance. Motion carried 5-0.

ROLL CALL VOTE TO APPROVE STORMWATER MANAGEMENT PLAN MOTION MADE BY MEMBER ANTHONY AND SECONDED BY MEMBER AVDOULOS.

In the matter of Villas at Stonebrook JSP17-62, motion to approve the Stormwater Management Plan based on and subject to the findings of compliance with Ordinance standards in the staff and consultant review letters, and the conditions and items listed in those letters being addressed on the Final Site Plan. This motion is made because the plan is otherwise in compliance with Chapter 11 of the Code of Ordinances and all other applicable provisions of the Ordinance. *Motion carried 5-0*.

MATTERS FOR CONSIDERATION

1. SRI VENKATESWARA CULTURAL CENTER JSP18-32

Consideration at the request of Manyam Group for Preliminary Site Plan and Storm Water Management plan approval. The subject property contains 9.65 acres and is located in Section 16, on the west side of Taft Road and south of Grand River Avenue. The site contains the Sri Venkateswara Temple building, which received Special Land Use and Site Plan approval in 2009. The applicant is proposing to construct phase 2 of the project: a 24,136 square foot, 2-story Cultural Center on the eastern portion of the site. The parking, drive areas, and utilities were previously constructed in phase 1, with only minor changes proposed now.

Planner Bell said as you mentioned, the subject property is in Section 16 on the west side of Taft Road, south of Grand River Avenue. It is zoned RA Residential Acreage, with parcels to the east, west, and south also zoned RA. The property to the north is zoned OST Office Service Technology on the western portion of the north, and R-2 One Family Residential along the eastern portion to the north. To the south is zoned R-1 One Family Residential along the western portion. One parcel to the east across Taft Road is zoned I-1 Light Industrial.

The Future Land Use map indicates Single Family for this property and for those surrounding it, except for a portion to the north that is planned for Industrial, Research and Technology.

There is a wetland on the northern portion of the site, which is protected by a conservation easement. Conservation easements also protect the western end of the site to the rear of the Temple, and along the southern property line around the center of the site to protect woodland and wetland areas. A total of 3.3 acres of the site are protected by conservation easements. No impacts to regulated woodlands or wetlands are proposed at this time.

The applicant is proposing to construct Phase 2 of the previously approved SV Temple project, which is the Cultural Center. The 24,136 square foot building would be located on the eastern portion of the site, and would contain a multipurpose hall, classrooms, a library, office and meeting spaces, and a roof terrace. The area of construction was prepared for Phase 2 when Phase 1 was completed, including drive aisles, parking, loading area, and much of the landscaping, so limited work is needed at this time.

Planner Bell said the existing driveway off Taft Road provides site access. The applicant has proposed bicycle parking near the entrances to both the Cultural Center and the Temple at this time. Traffic recommends approval of the Preliminary Site Plan.

All stormwater, site utilities, and services were previously constructed in Phase 1. Engineering recommends approval with additional details required a Final Site Plan submittal.

Two Landscape waivers related to foundation landscape requirements are requested, as listed in your motion sheet, which are both supported by staff. Landscape recommends approval.

The building is in full compliance with the Façade Ordinance.

The applicant has been working with the Fire Marshal to determine whether an additional fire hydrant is needed on the site. Flow tests were completed on Monday and Tuesday, and the results indicate that a third hydrant is needed. The applicant has proposed a location just south of the loading area for that hydrant, so that would be right in this area.

Planner Bell said all reviews are recommending approval with additional comments to be addressed in a revised Final Site Plan. The Planning Commission is asked tonight to approve or deny the Preliminary Site Plan and Stormwater Management Plan. Representing the project tonight are the architect Praveen Manyam and engineer Matt Diffin. Staff and consultants are also available to answer any questions you might have. Thank you.

Matt Diffin, with Diffin-Umlor & Associates, said I'm the civil engineer for the project. I'm here with Praveen Manyam, the architect and a member of the temple. We're here to answer any questions that you may have. Like Lindsay said, most of the stuff was built in Phase 1 so other than the building construction, there's not a lot to it. This is just kind of a reiteration of a plan that was already approved, so if there's any questions about how anything functions with the Temple or what the Cultural Center will be used for, Praveen will be more than happy to answer those for you.

Chair Pehrson turned it over to the Planning Commission for their consideration.

Member Avdoulos said I didn't see any color renderings in our package. I've been to the site and I drive by it, so I'm assuming that the materials and everything I was looking at what was in our packet mimics what is already there, so that it will be a cohesive mini complex.

Planner Bell said yes, the Façade consultant did look at it and determine that it was consistent. I do have the Façade board in the office, I'm sorry I forgot to bring it over. It's like a white brick.

Member Avdoulos said I think it's all good. I appreciate the community being able to expand and enhance their site. I appreciate the applicant and the community working with the City. I see all approvals recommended, I see waivers that are staff supported, I'm comfortable that the fire flow calculations will be worked out that we need another hydrant and the applicant is putting that in. With that, I am going to make a motion.

Motion made by Member Avdoulos and seconded by Member Anthony.

ROLL CALL VOTE TO APPROVE PRELIMINARY SITE PLAN MOTION MADE BY MEMBER AVDOULOS AND SECONDED BY MEMBER ANTHONY.

In the matter of Sri Venkateswara Cultural Center JSP18-32, motion to approve the Preliminary Site Plan based on and subject to the following:

- Landscape waiver from Section 5.5.3.D for deficiency of the required foundation plantings (73% provided, 75% required) because additional landscaping is provided in alternate locations, which is hereby granted;
- b. Landscape waiver from Section 5.5.3.D for location of foundation plantings away from the building because the area is close to the building and will beautify the entryway, which is hereby granted;
- c. The applicant providing the required 3250 gallons per minute fire flow as required by IFC 2012 Table B105.1 and the Fire Chief approving all hydrant locations;
- d. The findings of compliance with Ordinance standards in the staff and consultant review letters and the conditions and the items listed in those letters being addressed on the Final Site Plan.

This motion is made because the plan is otherwise in compliance with Article 3, Article 4, and Article 5 of the Zoning Ordinance and all other applicable provisions of the Ordinance. *Motion carried 5-0.*

ROLL CALL VOTE TO APPROVE STORMWATER MANAGEMENT PLAN MOTION MADE BY MEMBER AVDOULOS AND SECONDED BY MEMBER ANTHONY.

In the matter of Sri Venkateswara Cultural Center JSP18-32, motion to approve the Stormwater Management Plan based on and subject to the findings of compliance with Ordinance standards in the staff and consultant review letters, and the conditions and items listed in those letters being addressed on the Final Site Plan. This motion is made because the plan is otherwise in compliance with Chapter 11 of the Code of Ordinances and all other applicable provisions of the Ordinance. *Motion carried 5-0*.

SUPPLEMENTAL ISSUES

There were no supplemental issues.

AUDIENCE PARTICIPATION

Nobody in the audience wished to speak.

ADJOURNMENT

Moved by Member Lynch and seconded by Member Anthony.

VOICE VOTE ON THE MOTION TO ADJOURN MADE BY MEMBER LYNCH AND SECONDED BY MEMBER ANTHONY.

Motion to adjourn the October 3, 2018 Planning Commission meeting. *Motion carried 5-0.*

The meeting was adjourned at 7:30 PM.