

SPEEDWAY #2224 JSP17-63 with PRO Rezoning 18.720

SPEEDWAY #2224 JSP 17-63 AND ZONING MAP AMENDMENT 18.720

Public hearing at the request of McBride Dale Clarion for Planning Commission's recommendation to City Council for a Planned Rezoning Overlay Concept Plan associated with a Zoning Map amendment, to rezone from OST (Office Service Technology) and B-3 (General Business) to B-3 (General Business). The subject property is approximately 2.03 acres and is located on the southwest corner of 14 Mile Road and Haggerty Road (Section 1). The applicant is proposing to demolish the existing gas station and replace it with a larger convenience store with an outdoor seating area, 8 double-sided fuel dispensers, associated parking and storm water detention pond.

Required Action

Recommendation to the City Council for approval or denial of rezoning request from OST (Office Service Technology) and B-3 (General Business) to B-3 (General Business) with a Planned Rezoning Overlay.

REVIEW	RESULT	DATE	COMMENTS
Planning	Approval recommended	8-16-18	 Request to waive requirement for Noise Impact Study. (Staff supported) Request for deviations related to loading zone size and location (Staff supported) Items to be addressed by the applicant prior to Concept Plan approval
Engineering	Approval recommended	8-17-18	 Reduce the required buffer width from 25 feet to 10 feet around the proposed detention basin (Staff supported) Items to be addressed by the applicant prior to Concept Plan approval
Landscaping	Approval recommended	08-09-18	 Deficiency in parking lot landscape area (Staff supported) Deviation from Sec. 5.5.3.D for building for foundation landscaping located away from the building (Staff supported) Items to be addressed by the applicant prior to Concept Plan approval
Wetlands	Not applicable		
Woodlands	Not applicable		
Traffic	Approval recommended	8-14-18	 Deviation for driveway spacing along 14 Mile Road (Staff supported) Deviation for driveway width exceeding the standard 30 feet (35 feet proposed) (Staff supported) Items to be addressed by the applicant prior to Concept Plan approval

Traffic Study	Approval not recommended	8-14-18	 Insufficient information provided for the traffic impact study
Façade	Approval recommended	9-7-18	 Section 9 Waivers for the exceeding the percentage of asphalt shingles and flat metal panels on the fuel canopy (Staff supported)
Fire	Approval recommended	8-1-18	Meets Fire Department standards

MOTION SHEET

Recommend Approval

In the matter of Speedway #2224 JSP17-63 with rezoning 18.720, motion to recommend approval to the City Council to rezone the subject property from OST (Office Service Technology) and B-3 (General Business) to B-3 (General Business) with a Planned Rezoning Overlay Concept Plan, based on the following:

- 1. The recommendation shall include the following ordinance deviations and additional information requested by staff for consideration by the City Council:
 - a. Planning deviation from Section 4.29 to forgo the required noise impact statement for this project because the proposed use is the same as the existing use and no additional noise impacts are anticipated;
 - b. Planning Deviation from Sec. 5.4.2 of the Zoning Ordinance for loading space size and location:
 - i. 570 square foot loading zone proposed, 940 square feet required.
 - ii. Loading zone is located in the front yard where the ordinance indicates it should be located in the interior side yard of a double-frontage lot.
 - c. Section 9 Façade Waiver for the overage of Asphalt Shingles (maximum 25%; proposed 50% on east, 35% on south, 40% on north) on the building.
 - d. Section 9 Façade Waiver for the exceeding the percentage of flat metal panels on the fuel canopy, because the canopy consists of the maximum percentage of brick feasible due to relative proportions of the columns to fascia;
 - e. Landscape deviation from Sec. 5.5.3.C of Zoning Ordinance for deficiency in parking lot landscape area (2456 sf required, 1916 sf proposed) because the applicant has agreed to widen landscape islands near the detention pond, which will lessen the deviation;
 - f. Landscape deviation from Sec. 5.5.3.D for a portion of the building foundation landscaping being located away from the building;
 - g. Engineering deviation to reduce the required buffer width from 25 feet to 10 feet around the proposed detention basin because modifying the location will cause the slope of the detention basin to exceed the City's requirements;
 - h. Traffic deviation from opposite side driveway spacing requirement on Haggerty Road because the new driveway location has optimized site conditions and will improve safety along Haggerty Road from the existing location;
 - i. Traffic deviation to allow the driveway on 14 Mile Road to be located approximately 121 feet from the neighboring driveway to the west to allow the proposed driveway to align with the opposing driveway on the north side of 14 Mile Road, which will improve safety and site distance at the intersection;
 - j. Traffic deviation for the width of the driveways. The applicant is proposing 35 foot wide driveways rather than the City's standard of 30 feet to ensure the fuel delivery truck can access the site and maneuver without running over internal or external curbing or landscaping;
- 2. If the City Council approves the rezoning, the Planning Commission recommends the following conditions be requirements of the Planned Rezoning Overlay Agreement:

- a. Install a "Welcome to Novi" sign along the Haggerty Road property line.
- b. Dedicate 10 feet of Right of Way along 14 Mile Road.
- c. Redevelop the site with a building and canopy that is architecturally consistent with current zoning regulations.
- d. Pedestrian access is improved:
 - i. Sidewalks will be extended the length of the expanded property and will close gaps in the sidewalk system,
 - ii. An approximately 18 foot section of missing off-site sidewalk west of the development would be constructed, and
 - iii. Sidewalk connections from the convenience store to 14 Mile Road and Haggerty Road are provided.
- e. Safety improvements:
 - i. Relocation of driveway away from 14 Mile and Haggerty intersection and to align with opposing driveway and
 - ii. On-site circulation and visibility with new canopy.
- f. Applicant complying with the conditions listed in the staff and consultant review letters.

This motion is made because

- 1. The proposed plan meets several objectives of the Master Plan, as noted in the review letter, including:
 - a. The City, working with the development community and partners, should continue to foster a favorable business climate (by allowing an existing business to grow, provide an update to the visual aesthetic at an entryway to the City, and provide addition jobs, sales volume, sales tax and investment).
 - b. Support and strengthen existing businesses, as it is easier to keep a business in the City than attract a new one to fill a vacant facility (by allowing an existing business to expand and develop an available parcel).
- 2. The concept plan improves existing non-conformities (minimum site size from 0.7 acres to 2.03 acres, location of driveways away from intersection, and upgraded stormwater management).
- 3. The rebuild and expansion of this site provides an update to the visual aesthetic at an entryway to the City, modern fuel dispensers and convenience store, and replacement of underground storage tanks.
- 4. There is a negligible impact on the utilities due to expected utility demand reduced from 4 residential equivalent units to 3, minimal impact on available water capacity, pressure, and flow, and no apparent impact of the downstream sanitary sewer.
- 5. The proposed project would not
- 6. Submittal of a Concept Plan and any resulting PRO Agreement, provides assurance to the Planning Commission and to the City Council of the manner in which the property will be developed, and offers benefits that would not be likely to be offered under standard development options.
- 7. (Additional reasons here if any).

-OR

Recommend Denial

In the matter of Speedway #2224 JSP17-63 with rezoning 18.720, motion to recommend denial to the City Council to rezone the subject property from OST (Office Service Technology) and B-3 (General Business) to B-3 (General Business) with a Planned Rezoning Overlay Concept Plan, based on the following:

- a. The proposed rezoning is not consistent with the recommendations of 2016 Master Plan for Land Use.
- b. (Additional reasons here if any).

<u>MAPS</u> Location Zoning Future Land Use Natural Features





Subject Property



City of Novi

Dept. of Community Development City Hall / Civic Center 45175 W Ten Mile Rd Novi, MI 48375 cityofnovi.org

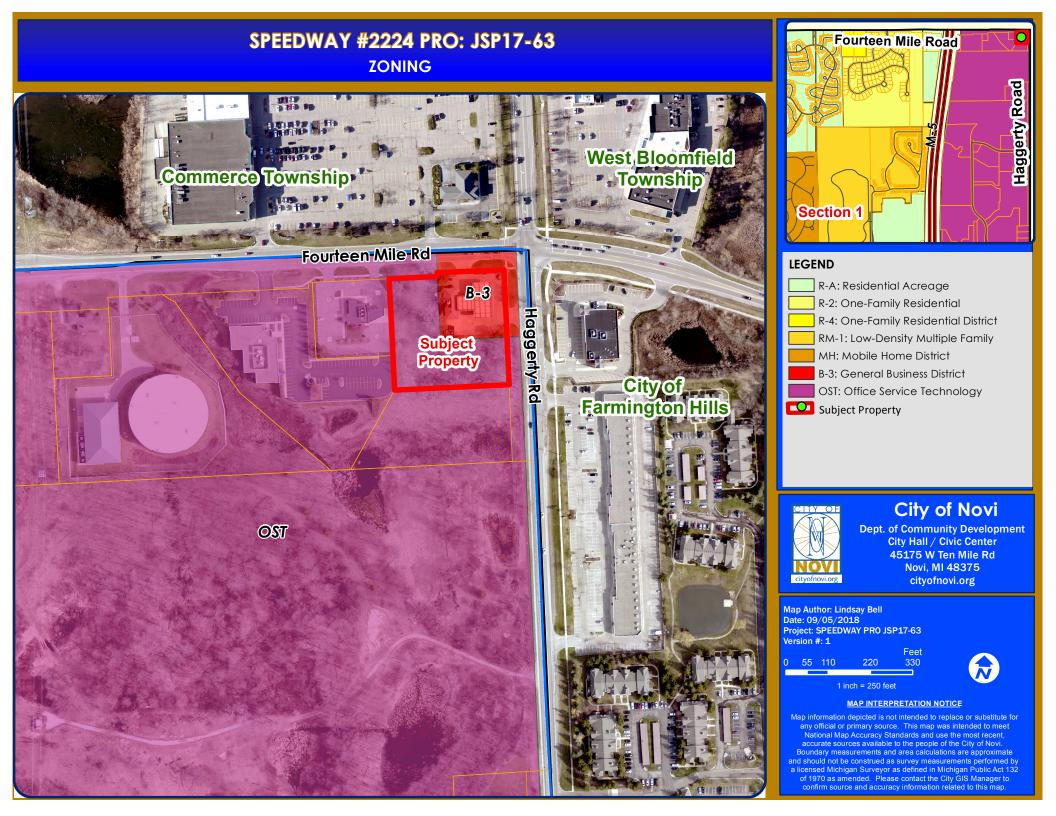
Map Author: Lindsay Bell Date: 09/05/2018 Project: SPEEDWAY PRO JSP17-63



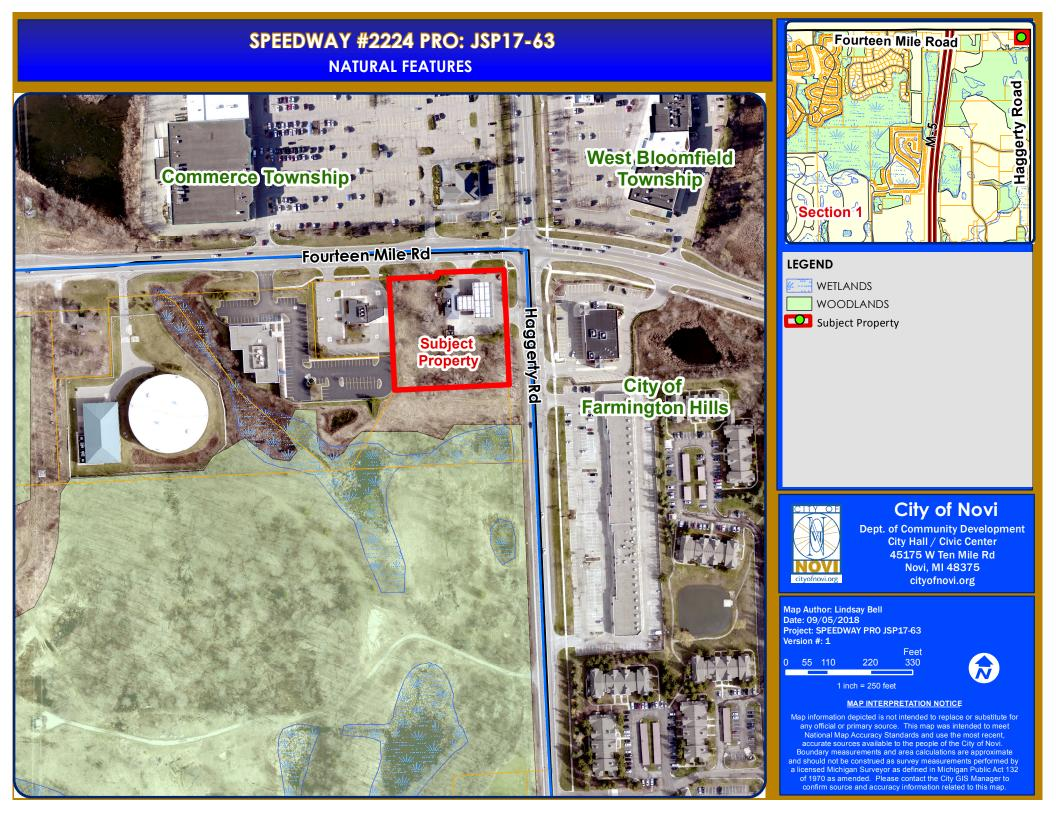


MAP INTERPRETATION NOTICE

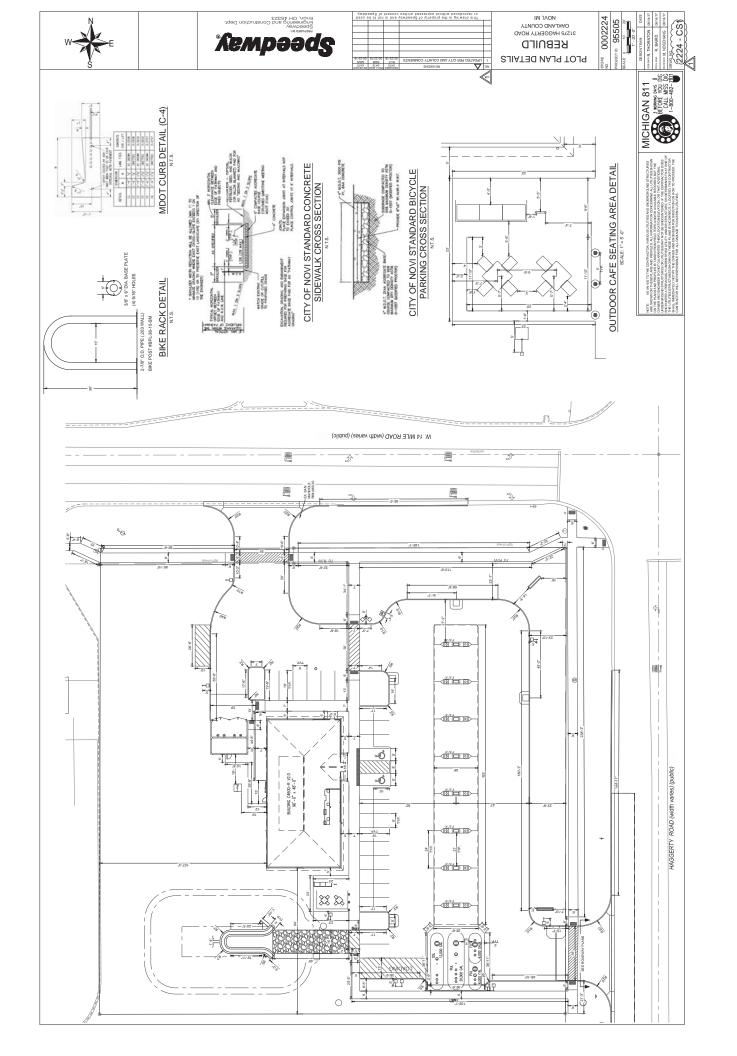
Map information depicted is not intended to replace or substitute for any official or primary source. This map was intended to meet National Map Accuracy Standards and use the most recent, accurate sources available to the people of the City of Novi. Boundary measurements and area calculations are approximate and should not be construed as survey measurements performed by a licensed Michigan Surveyor as defined in Michigan Public Act 132 of 1970 as amended. Please contact the City GIS Manager to confirm source and accuracy information related to this map.

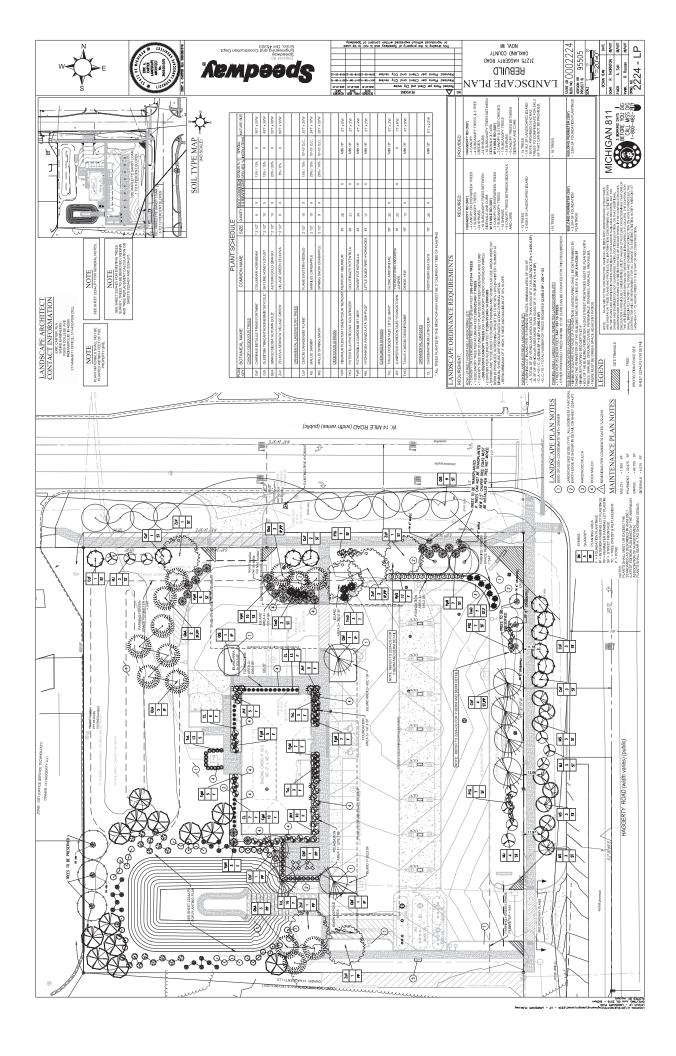


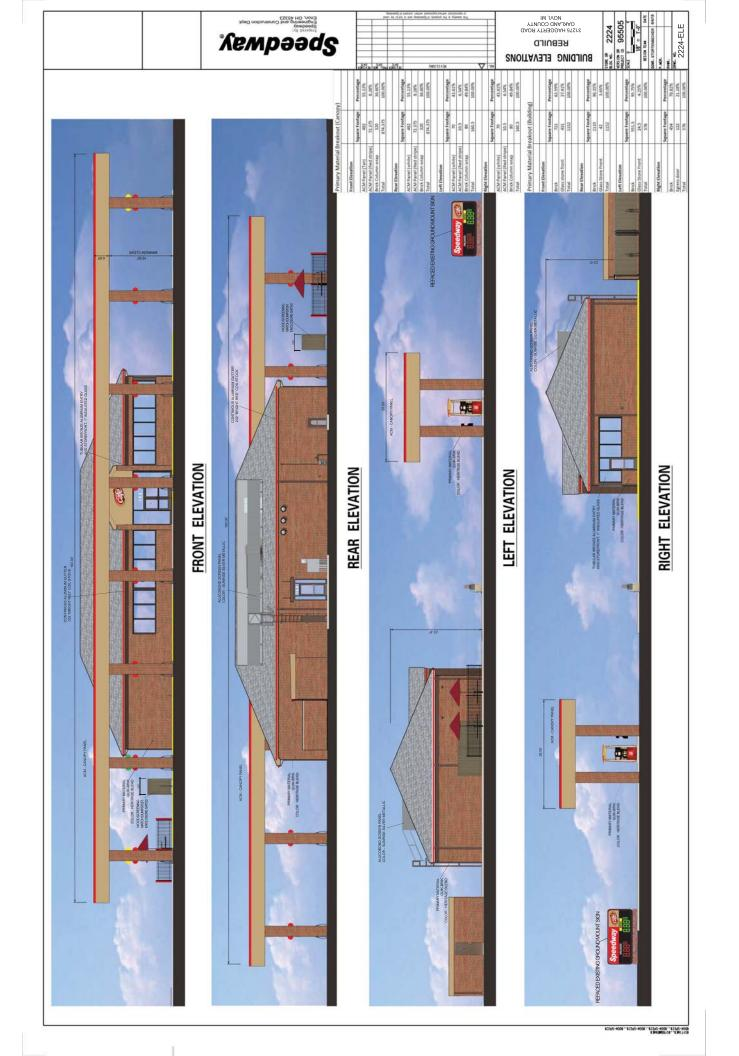




SITE PLAN (Full plan set available for viewing at the Community Development Department.)







PLANNING REVIEW



PLAN REVIEW CENTER REPORT

August 16, 2018 Planning Review

Speedway at 14 Mile & Haggerty JSP17-63 with PRO Rezoning 18.720

PETITIONER

McBride Dale Clarion

REVIEW TYPE

Rezoning Request from OST (Office Service Technology) & B-3 (General Business) to B-3 (General Business) with Planned Rezoning Overlay (PRO) – Second Revised Concept Plan

PROPERTY CHARACTERISTICS

•	Site Location:	Southwest corner of 14 Mile Rd. and Haggerty Rd. (Section 1)
•	Site Zoning:	OST – Office Service Technology & B-3 General Business
•	Adjoining Zoning:	North: Commercial (Commerce Charter Township);
	, , ,	Northeast: Commercial (West Bloomfield Township);
		East: Commercial (Farmington Hills);
		South: OST
		West: OST
•	Current Site Use:	Speedway Gas Station and Convenience Store & Undeveloped
•	Adjoining Uses:	North: Shopping plaza;
	, 0	Northeast: Shopping Plaza;
		East: CVS, Shopping plaza;
		South: Undeveloped
		West: Flagstar Bank and Office plaza
•	School District:	Walled Lake Consolidated School District
•	Site Size:	0.70 Acres (Existing) + 1.33 Acres (Rezoning) = 2.03 Acres (Total)

PROJECT SUMMARY

The petitioner is requesting a Zoning Map amendment for a 2.03 acre property on the west of Haggerty Road and south of 14 Mile Road (Section 1) from OST (Office Service Technology) & B-3 (General Business) to B-3 (General Business) utilizing the Planned Rezoning Overlay (PRO) option. The applicant states that the rezoning request is necessary to allow the rebuild of the Speedway gas station and convenience store on a larger site. This will allow the applicant to update and rebuild the whole site.

The applicant supplied a similar request in 2016, and a PRO Agreement was approved in December 2016. In 2017, the applicant contacted Planning staff and indicated that Speedway determined they intend to construct their "café style" store at this location. The café designation requires the construction of a larger convenience store and includes an outdoor seating area. The applicant has proposed a 4,608 sq. ft. convenience store (3936 square ft. was previously approved) and 5,400 sq. ft. fuel canopy over 8 double-sided fuel dispensers. This will include razing the 2,417 sq. ft. existing building and 6 double-sided fuel dispensers. Because of the changes to the concept plan, size of the building, and change in the deviations and offered public benefits, the process for rezoning recommence at the beginning and a public hearing was held in November of 2017. At that time there were issues with the driveway location on Haggerty Road, and the Planning Commission moved to postpone decision on the matter to allow additional time for the applicant

and City staff to resolve the taper lane issue. The applicant has addressed the issue in the current revised Concept submittal, as well as other items identified in the previous rounds of staff and consultant reviews.

As part of the proposed redevelopment, existing driveways will be shifted away from the intersection and aligned with the driveways across 14 Mile Road and Haggerty Road. Speedway is proposing to dedicate approximately 10 feet of ROW along 14 Mile Road. There will be an aboveground detention basin in the southwest corner of the enlarged property. The applicant is not proposing the sale of alcohol at this location.

The PRO option creates a "floating district" with a conceptual plan attached to the rezoning of a parcel. As part of the PRO, the underlying zoning is proposed to be changed (in this case from OST to B-3) and the applicant enters into a PRO agreement with the City, whereby the City and the applicant agree to tentative approval of a conceptual plan for development of the site. Following final approval of the PRO concept plan and PRO agreement, the applicant will submit for Preliminary and Final Site Plan approval under standard site plan review procedures. The PRO runs with the land, so future owners, successors, or assignees are bound by the terms of the agreement, absent modification by the City of Novi. If the development has not begun within two (2) years, the rezoning and PRO concept plan expires and the agreement becomes void.

PREVIOUS PLANNING COMMISSION ACTION

Planning Commission held a public hearing on November 08, 2017 and postponed making a recommendation to the City Council based on the following motion:

In the matter of Speedway JSP17-63 with Rezoning 18.720, motion postpone making a recommendation on the proposed PRO and Concept Plan to rezone the subject property from OST (Office Serve Technology) and B-3 (General Business) to B-3 (General Business). This recommendation is made for the following reasons:

a. To allow the applicant time to **work** with staff the proposed driveway along proposed deceleration lane as discussed in the review letters.

MASTER PLAN FOR LAND USE

The Future Land Use Map of the City of Novi Master Plan for Land Use identifies this property and all adjacent land within the City as office research development technology. The proposal would follow objectives listed in the Master Plan for Land Use including the following:

- 1. <u>Objective</u>: The City, working with the development community and partners, should continue to foster a favorable business climate. <u>The proposal would allow an existing business to expand</u>, provide an update to the visual aesthetic at an entryway to the City, and provide an estimated 19 additional jobs, an increase of \$5 million in sales volume, an increase of approximately \$250,000 in sales tax, and \$3.76 million in investment.
- 2. <u>Objective</u>: Support and strengthen existing businesses, as it is easier to keep a business in the City than attract a new one to fill a vacant facility. <u>The proposal would allow an existing business to expand and develop a vacant parcel.</u>

EXISTING ZONING AND LAND USE

The following table summarizes the zoning and land use status for the subject property and surrounding properties.

			Master Plan Land Use
	Existing Zoning	Existing Land Use	Designation
	OST: Office Service		Office Research
Subject Property	Technology	Undeveloped	Technology
	Technology		Development
	B-2: Community Business	Shopping Plaza	Community
Northern Parcels	(Commerce Charter	(Grocery, Bank,	Commercial
	Twp)	Cleaners, Restaurants)	
Northeast Parcels	B-1: Local Business	Shopping Plaza	General Business
Nultheast Faiceis	(West Bloomfield Twp)	Shopping Flaza	
Eastern Parcels	B-2: Community Business	Commercial (CVS),	Shopping Center Type
Lasteni Faiceis	(Farmington Hills)	Shopping Plaza	Business
	OST: Office Service		Office Research
Southern Parcels	Technology	Undeveloped	Technology
	Тестноюду		Development
	OST: Office Service		Office Research
Western Parcels	Technology	Bank, Office Plaza	Technology
	rechnology		Development

Land Use and Zoning: For Subject Property and Adjacent Properties

COMPATIBILITY WITH SURROUNDING LAND USE

The surrounding land uses are shown on the above chart. The compatibility of the proposed PRO concept plan with the zoning and uses on the adjacent properties should be considered by the Planning Commission in making the recommendation to City Council on the rezoning request with the PRO option.



The properties to the north, northeast, and east are developed commercial. All properties immediately adjacent to the south of the subject property are predominantly underdeveloped or vacant. The properties to the west are developed office.

The properties to the **north** across 14 Mile Road have a shopping plaza with a grocery store, bank, and various other retail and restaurants.

The properties to the **northeast** across 14 Mile Road and Haggerty Rd. have a shopping plaza with a Walgreens, FedEx, and various other retail and restaurants.

The properties to the **east** across Haggerty Road have a stand-alone CVS and a shopping plaza with an animal hospital and various retail and restaurants.

The properties to the **south** are vacant, undeveloped land with some wetlands and woodlands.

The properties immediately adjacent to the west have a bank and medical office building.

COMPARISON OF ZONING DISTRICTS

The following table provides a comparison of the current (OST) and proposed (B-3) zoning classifications.

		OST Zoning	B-3 Zoning	
		(Existing)	1	(Proposed)
Principal	1.	Professional office buildings, offices, and	1.	Retail businesses use
Permitted	~	office sales and service activities	2.	Retail business service uses
Uses	2.	Data processing and computer centers	3.	Dry cleaning establishments, or pick-up
	3.	Laboratories		stations, dealing directly with the
	4.	Research, testing, design, and		consumer
		development, technical training, an	4.	Business establishments which perform
	_	design of pilot or experimental products		services on the premises
	5.	Hotels and business motels	5.	Professional services
	6.	Colleges, universities, and other such post-secondary institutions of higher	6.	Retail business or retail business service establishments
		learning, public or private, offering	7.	Professional and medical offices
		courses in general, technical, or religious		including laboratories
		education	8.	Fueling station
	7.	Motion picture, television, radio and	9.	Auto wash
		photographic production facilities	10.	Bus passenger stations
	8.	Medical offices, including laboratories	11.	New and used car salesroom,
		and clinics		showroom, or office
	9.	Facilities for human care	12.	Other uses similar to the above uses
	10.	Off-street parking lots	13.	Tattoo parlors
	11.	Publicly owned and operated parks,	14.	Publicly owned and operated parks,
		parkways and outdoor recreational		parkways, and outdoor recreational
		facilities		facilities
	12.	Publicly-owned buildings, telephone	15.	Accessory structures and uses
		exchange buildings, and public utility		customarily incident to the above
		offices, but no including storage yard,		permitted uses
		transformer stations, substations or gas	16.	Public or private health and fitness
		regulator stations		facilities and clubs
	13.	Financial institution uses with drive-in	17.	Microbreweries
		facilities as an accessory use only	18.	Brewpubs
	14.	Public or private indoor and private		
		outdoor recreational facilities		
	15.	Day care centers and adult day care	ĺ	
		centers		
	16.	Secondary uses	ĺ	
		Site down restaurants	ĺ	
	18.	Other uses similar to the above uses and	ĺ	
		subject to the same conditions s noted	ĺ	
	19.	Accessory building and uses customarily	ĺ	
		incidental and integral to any of the	ĺ	
		above permitted uses		

	OST Zoning (Existing)	B-3 Zoning (Proposed)
Special Land Uses	 Retail businesses use Retail business service uses Restaurants, including sit down Fast food drive-through restaurants 	 Outdoor space for exclusive sale of new or used automobiles, campers, recreation vehicles, mobile home, or rental or trailers or automobiles Motel Business in the character of a drive-in or open front store Veterinary hospitals or clinics Plant materials nursery Public or private indoor and private outdoor recreational facilities Mini-lube or oil change establishments Sale of produce and seasonal plant materials outdoors Restaurant in the character of a fast food carryout, drive-in, fast food drive- through, or fast food sit-down
Building Height	46 ft. or 3 stories, whichever is less	30 ft.
Building Setbacks	All: 50 ft.	Front: 30 ft. Side: 15 ft. Rear: 20 ft.
Parking Setbacks	All: 20 ft.	Front: 20 ft. Side/Rear: 10 ft.

INFRASTRUCTURE CONCERNS

• Engineering

The Staff Engineer reviewed the PRO revised Concept Plan and request for rezoning. The proposed a 4,608 sq. ft. retail building with a demand of 3 REUs which is less than the current zoning. Therefore, the plan would have negligible impact on the utilities.

• Traffic

The City's traffic consultant has reviewed the PRO Concept Plan and the applicant's Rezoning Traffic Impact Study (RTIS). The RTIS does not meet the requirements of the Site Plan and Development Manual and additional information is required. However the estimated number of trips generated from the proposed redevelopment is not expected to diminish roadway operations.

MAJOR CONDITIONS OF PLANNED REZONING OVERLAY AGREEMENT

The Planned Rezoning Overlay process involves a PRO concept plan and specific PRO conditions in conjunction with a rezoning request. The submittal requirements and the process are codified under the PRO ordinance (Section 7.13.2). Within the process, which is completely voluntary by the applicant, the applicant and City Council can agree on a series of conditions to be included as part of the approval.

The applicant is required to submit a conceptual plan and a list of terms that they are willing to include with the PRO agreement. The applicant has submitted a conceptual plan showing the general layout of the rebuilt convenience store and fuel station, detention pond, and landscaping. The applicant has provided a narrative describing the proposed benefits to the public.

- 1. Install a "Welcome to Novi" sign along the Haggerty Road property line.
- 2. Dedicate 10 feet of Right of Way along 14 Mile Road.
- 3. Redevelop the site with a building and canopy that is architecturally consistent with current zoning regulations.
- 4. Pedestrian access is improved: (a) Sidewalks will be extended the length of the expanded

property and will close gaps in the sidewalk system, (b) an approximately 18 foot section of missing off-site sidewalk west of the development would be constructed, and (c) sidewalk connections from the convenience store to 14 Mile Road and Haggerty Road are provided.

5. Safety improvements: (a) relocation of driveway away from 14 Mile and Haggerty intersection and to align with opposing driveway and (b) on-site circulation and visibility with new canopy.

ORDINANCE DEVIATIONS

Section 7.13.2.D.i.c(2) permits deviations from the strict interpretation of the Zoning Ordinance within a PRO agreement. These deviations must be accompanied by a finding by City Council that "each Zoning Ordinance provision sought to be deviated would, if the deviation were not granted, prohibit an enhancement of the development that would be in the public interest, and that approving the deviation would be consistent with the Master Plan and compatible with the surrounding areas." Such deviations must be considered by City Council, who will make a finding of whether to include those deviations in a proposed PRO agreement. The proposed PRO agreement would be considered by City Council after tentative approval of the proposed concept plan and rezoning.

The concept plan submitted with an application for a rezoning with a PRO is not required to contain the same level of detail as a preliminary site plan. Staff has reviewed the concept plan in as much detail as possible to determine what deviations from the Zoning Ordinance are currently shown. In many cases, additional information is required to make a determination if a deviation is required. The applicant may choose to revise the concept plan to better comply with the standards of the Zoning Ordinance, or may proceed with the plan as submitted with the understanding that those deviations would have to be approved by City Council in a proposed PRO agreement. The following are deviations from the Zoning Ordinance and other applicable ordinances that may be requested by the applicant:

- 1. Deviation for the exceeding the percentage of flat metal panels on the canopy, are recommended by the City's Façade Consultant. Compliance for the minimum percentage of Brick on the canopy can be readily achieved by using full height brick on all columns. The most recent elevations submitted indicate full brick columns.
- 2. Deviation from opposite side driveway spacing requirement on Haggerty Road. The new driveway location on Haggerty Road has been moved further south from the intersection with 14 Mile Road. The proposed driveway aligns as close as Speedway can get without crossing the property line or extending the southern driveway radii onto the neighboring property. There are no other driveways on the west side of Haggerty Road within 700 feet. The new driveway location will improve safety along Haggerty Road. Supported by staff.
- 3. Deviation to allow the driveway on 14 Mile Road to be located approximately 121 ft. from the neighboring driveway to the west. The variation is requested to allow the proposed driveway to align with the opposing driveway on the north side of 14 Mile Road. The current driveway is approximately 119 ft. from the intersection, while the relocated driveway is approximately 203 ft. from the intersection. The new driveway location will improve safety and site distance at the intersection. Supported by staff.
- 4. Deviation for the width of the driveways. The applicant is proposing 35 foot wide driveways rather than the City's standard of 30 feet. Justification has been given that the width is the minimum necessary to ensure the fuel delivery truck can access the site and maneuver without running over internal or external curbing or landscaping. <u>The 35 foot width is within the allowable range and is supported by staff.</u>
- 5. Deviation to reduce the required buffer width from 25 feet to 10 feet around the proposed detention basin. If the basin is moved to meet the requirement, the bottom of the basin will

require more excavation, and the slope of the detention basin will exceed the City's requirements. <u>Supported by staff.</u>

- 6. Deviation to allow the proposed loading space in the front yard. Supported by staff.
- 7. Deviation to allow 570 square foot loading area rather than the required 940 square foot. Supported by staff.
- 8. Deviation to forgo the required noise impact statement for this project.
- 9. Deviation in minimum width of the parking lot island at the south edge of parking is insufficiently wide (8 feet). <u>This deviation is not supported by staff</u>.
- 10. Deviation in total parking lot landscape area provided (2456 sf is required, 1916 sf is proposed). <u>This deviation is not supported by staff</u>.
- 11. Deviation to allow parking lot perimeter trees more than 15 feet from the back of curb. <u>This</u> <u>deviation is not supported by staff</u>.
- 12. Deviation to allow 7 inch curbs rather than the 6 inch City standard. <u>This deviation is not</u> <u>supported by staff</u>.
- 13. Deviation to allow end islands that are not 3 feet shorter than the adjacent parking stalls. <u>This</u> deviation is not supported by staff.

The applicant should confirm in their response letter which of these items will be corrected and which deviations should be included in the PRO agreement.

APPLICANT BURDEN UNDER PRO ORDINANCE

The Planned Rezoning Overlay ordinance requires the applicant to demonstrate that certain requirements and standards are met. The applicant should be prepared to discuss these items, especially in part a, where the ordinance suggests that <u>the enhancement under the PRO request</u> would be unlikely to be achieved or would not be assured without utilizing the Planned Rezoning <u>Overlay</u>. Section 7.13.2.D.ii states the following:

- a. Approval of the application shall accomplish, among other things, and as determined in the discretion of the City Council, the integration of the proposed land development project with the characteristics of the project area, and result in an enhancement of the project area as compared to the existing zoning, and such enhancement would be unlikely to be achieved or would not be assured in the absence of the use of a Planned Rezoning Overlay.
- b. Sufficient conditions shall be included on and in the PRO Plan and PRO Agreement on the basis of which the City Council concludes, in its discretion, that, as compared to the existing zoning and considering the site specific land use proposed by the applicant, it would be in the public interest to grant the Rezoning with Planned Rezoning Overlay; provided, in determining whether approval of a proposed application would be in the public interest, the benefits which would reasonably be expected to accrue from the proposal shall be balanced against, and be found to clearly outweigh the reasonably foreseeable detriments thereof, taking into consideration reasonably accepted planning, engineering, environmental and other principles, as presented to the City Council, following recommendation by the Planning Commission, and also taking into consideration the special knowledge and understanding of the City by the City Council and Planning Commission.

IDENTIFYING BENEFITS TO PUBLIC RESULTING FROM THE REZONING AND THE PROPOSED DEVIATIONS

Section 7.13.2.D.ii states that the City Council must determine that the proposed PRO rezoning would be in the public interest and that the benefits to the public of the proposed PRO rezoning would clearly outweigh the detriments. The following benefits are suggested by the applicant (as listed in their narrative) as resulting from the development proposal:

1. Install a "Welcome to Novi" sign along the Haggerty Road property line.

PRO Concept Plan - Second Revision: Planning Review

- 2. Dedicate 10 feet of right-of-way along 14 Mile Road.
- 3. Redevelop the site with a building and canopy that is architecturally consistent with current zoning regulations.
- 4. Construct approximately 18 foot section of missing off-site sidewalk west of the development;
- 5. Pedestrian access is improved:
 - (a) Sidewalks will be extended the length of the expanded property and will close gaps in the sidewalk system; and
 - (b) Sidewalk connections from the convenience store to 14 Mile Road and Haggerty Road are provided.
- 6. Safety improvements:
 - (a) Relocation of driveway away from 14 Mile and Haggerty intersection and to align with opposing driveway; and
 - (b) On-site circulation and visibility with new canopy.

The proposed benefits should be weighed against the proposal to determine if they clearly outweigh any detriments of the proposed rezoning. Of the six benefits listed, three – architectural improvements, pedestrian access, and safety improvements – would be requirements of any new development on the subject property under the existing zoning. The three others – "Welcome to Novi" sign, off-site sidewalk construction, and right-of-way dedication along 14 Mile Road – would be considered enhancements that would benefit the public that would not be required as part of a development under the existing zoning. However, it should be noted that while it is not required the dedication of right-of-way is typical of developments.

RECOMMENDATION

Approval of the **PRO Concept Plan is recommended** because the rezoning request fulfills two objectives of the Master Plan for Land Use by fostering a favorable business climate and strengthening an existing business. The rebuild and expansion of this site provides an update to the visual aesthetic at an entryway to the City, modern fuel dispensers and convenience store, and replacement of underground storage tanks. The rezoning will also have negligible impact on the utilities due to expected utility demand reduced from 4 residential equivalent units to 3, minimal impact on available water capacity, pressure, and flow, and no apparent impact of the downstream sanitary sewer. The project also will provide sidewalk connections where there are gaps in the existing non-motorized transportation network along both 14 Mile and Haggerty Road, which addresses the goal in the Master Plan of enhancing the City's non-motorized transportation facilities. Finally, the plan improves existing non-conformities (minimum site size from 0.7 acres to 2.03 acres, location of driveways away from intersection, and upgraded stormwater management).

The plan generally conforms to the requirements of the Zoning Ordinance, with additional details required with the next site plan submittal. The PRO agreement and concept plan approval are step one in the process; the applicant will still need to seek the required approvals from Planning Commission for the Preliminary Site Plan, Section 9 Façade Waiver, and Stormwater Management Plan.

SUMMARY OF OTHER REVIEWS:

- a. <u>Engineering Review:</u> **Recommended for approval** with comments to be addressed in the response letter and in the next submittal.
- b. <u>Landscape Review</u>: **Recommended for approval** with comments to be addressed in the response letter and on the next submittal. **Deviations from ordinance requirements are not supported by staff.**
- c. <u>Wetland and Woodland Reviews:</u> It was determined at Pre-Application and again with PRO Concept Plan submittal that there are no regulated wetlands or woodlands on site. No further review is needed.

- d. <u>Traffic Review:</u> The revised Concept plan is recommended for Approval noting additional comments to be addressed on the next submittal. The RTIS is not recommended for approval at this time based on incomplete information in the study. See review letter for detailed comments.
- e. <u>Facade Review:</u> Recommended for Approval noting a Section 9 Façade Waiver for exceeding the maximum percentage of flat metal panels on the canopy. The Façade consultant recommends the waiver as full height brick on the canopy columns has been provided.
- f. <u>Fire Review:</u> Recommended for Approval.

NEXT STEP: PLANNING COMMISSION

This Site Plan is scheduled to go before the Planning Commission for public hearing on September 12, 2018. Please provide the following <u>no later than September 6, 2018 at noon</u> if you wish to keep the schedule.

- 1. A response letter addressing ALL the comments from ALL the review letters.
- 2. A PDF version of all the Site Plan drawings that were dated 5/23/18 (less than 10 MB). NO CHANGES MADE.
- 3. A color rendering of the Site Plan, if any.

If the applicant has any questions concerning the above review or the process in general, do not hesitate to contact me at 248.347.0484 or <u>Ibell@cityofnovi.org</u>.

Kindsmy Bell

Lindsay Bell - Planner



PLANNING REVIEW CHART: B-3 General Business District

Review Date:	August 16, 2018				
Review Type:	Concept PRO, Revised				
Project Name:	Speedway at 14 Mile and Haggerty				
Plan Date:	5.23.2018				
Prepared by:	Lindsay Bell, Planner				
Contact:	E-mail: lbell@cityofnovi.org	Phone: 248.347.0484			

Items in **Bold** need to be addressed by the applicant prior to the approval of the Preliminary Site Plan. Items <u>underlined</u> need to be addressed prior to the approval of the Final Site Plan.

Item	Required Code	Proposed	Meets Code	Comments					
Zoning and Use Red	Zoning and Use Requirements								
Master Plan (adopted August 25, 2010)	Office Research Development Technology	Fueling Station and Retail Food	Yes						
Area Study	The site does not fall under any special category	NA	Yes						
Zoning (Effective Dec. 25, 2013)	B-3: General Business District & OST: Office Service Technology	В-3	Yes	Proposing PRO Rezoning (See Sec.7.13.2 for details) Previous PRO Agreement was recorded January 30, 2014. Applicant is now seeking a modified plan.					
Uses Permitted (Sec 3.1.12.B & C)	Sec 3.1.12.B Principal Uses Permitted. Sec 3.1.12.C Special Land Uses	Rebuild of fueling station with addition of retail food business	Yes	Permitted Use under B-3					
Alcohol sales at gas station (Section 4.29)	Alcohol sales permitted subject to the standards of Zoning Ordinance Section 4.29	Alcohol sales not proposed	Yes						
Fueling Stations An	d Minor Automobile Service Es	ablishments (Sec. 4.29)							
Curb Cuts for Entrances (Sec 4.29.1.A)	Entrances shall be no closer than 100 ft. from street intersections or from adjacent residential districts	Changes to entrances proposed, 100 ft. from intersection	Yes						
Minimum Site Size (Sec 4.29.1.B)	Minimum lot area shall be 1 acre	Combining lots to equal 2.03 acres	Yes	Lot combination has been approved					

Item	Required Code	Proposed	Meets Code	Comments
Location of Fueling station (Sec 4.29.1.C)	 Minimize the impact on residential districts, OS-1, OSC or B-1 Ample space for vehicles waiting for service or picked up after service Sufficient stacking space shall be provided at the pump 	NA NA Show stacking spaces on site plan	NA NA Yes	
Canopies (Sec 4.29.1.D) (Sec. 4.19.2.C.i)	 Attached canopies shall comply with building setback requirements Detached canopies shall comply with Section 4.19: Canopies shall be 15 ft. from Right-of-way 	NA 52 ft. and 39 ft. 9 inches proposed	NA Yes	
Height, bulk, densit	y and area limitations (Sec 3.1.	12)		
Frontage on a Public Street. (Sec. 5.12)	Frontage on a Public Street is required	14 Mile and Haggerty	Yes	
Minimum Zoning Lot Size (Sec 3.6.2.D)	Except where otherwise provided in this Ordinance, the minimum lot area and width, and the maximum percent of lot coverage shall be determined on the basis of off-street parking, loading, greenbelt screening, yard setback or usable open space.	2.03 acres Minimum required is 1 acre (per section 4.29)	Yes	
Open Space Area				
Maximum % of Lot Area Covered (By All Buildings)	(Sec 3.6.2.D)		NA	
Building Height (Sec. 3.1.23.D)	30 ft.	23.6 ft. to peak of gas station roof, 20 feet to top of the canopy	Yes	
Building Setbacks ((Sec 3.1.23.D)			
Front (east)	30 ft.	144 ft.	Yes	
Exterior Side (north)	30 ft. (Sec. 3.6.2.C)	100 ft.	Yes	
Interior Side (south)	15 ft.	94 ft.	Yes	
Rear (west)	20 ft.	107 ft., 4 in	Yes	

Item	Required Code	Proposed	Meets Code	Comments
Parking Setback (S	ec 3.1.23.D)			
Front (east)	20 ft.	23 ft. 8 inches	Yes	
Exterior Side (north)	10 ft.	23 ft. 7 inches	Yes	
Interior Side (south)	10 ft.	23 ft.	Yes	
Rear (west)	10 ft.	107 ft.	Yes	
Note To District Star	ndards (Sec 3.6.2)			
Exterior Side Yard Abutting a Street (Sec 3.6.2.C)	All exterior side yards abutting a street shall be provided with a setback equal to the front yard setback requirement of the district in which located.	100 ft. proposed 30 ft. required	Yes	
Minimum Lot Area (Sec. 3.6.2.D)	The minimum lot area and width, and the maximum percent of lot coverage shall be determined on the basis of off-street parking, loading, greenbelt screening, yard setback or usable open space requirements	Proposed	Yes	
Off-Street Parking in Front Yard (Sec 3.6.2.E)	Off-street parking shall be permitted in the front yard, except that said parking shall observe the minimum off- street parking setback requirements in Sec. 3.1 and 5.5.3	Proposed	Yes	
Parking Setback from Residential District (Sec 3.6.2.L)	Wherever property directly abuts or is adjacent to residentially zoned property, the minimum parking setback shall be 20 ft.	NA	NA	
Wetland/ Watercourse Setback (Sec 3.6.2.M)	Refer to Sec 3.6.2 for more details.	NA	NA	
Parking setback screening (Sec 3.6.2.P)	Required parking setback area shall be landscaped per sec 5.5.3.	Landscape plan is provided	Yes	See landscape letter for additional details
Modification of parking setback requirements (Sec 3.6.2.Q)	Refer to Sec 3.6.2 for more details	None proposed	NA	

Item	Required Code	Proposed	Meets Code	Comments				
Parking, Loading, a	Parking, Loading, and Dumpster Requirements							
Number of Parking Spaces Fueling Station without accessory service garage (Sec.5.2.12.E)	 space per 200 sq. ft. of usable floor area + accessory uses; 3 spaces minimum per fueling station fueling stations 2609/200 = 13 spaces spaces required 	22 spaces provided for the building, plus one at each fueling station (16). 38 parking spaces proposed	Yes	Applicant provided floorplan showing 2609 SF usable floor area				
Parking Space Dimensions and Maneuvering Lanes (Sec. 5.3.2)	 90° Parking: 9 ft. x 19 ft. 24 ft. two way drives 9 ft. x 17 ft. parking spaces allowed along 7 ft. wide interior sidewalks as long as detail indicates a 4" curb at these locations and along landscaping 	All parking spaces are proposed to be 9 ft. x 19 ft. Proposed drives are at least 24 ft. wide	Yes					
Parking stall located adjacent to a parking lot entrance (public or private) (Sec. 5.3.13)	Shall not be located closer than twenty-five (25) feet from the street right-of-way (ROW) line, street easement or sidewalk, whichever is closer	NA	NA					
End Islands (Sec. 5.3.12)	 End Islands with landscaping and raised curbs are required at the end of all parking bays that abut traffic circulation aisles. The end islands shall generally be at least 8 feet wide, have an outside radius of 15 feet, and be constructed 3' shorter than the adjacent parking stall as illustrated in the Zoning Ordinance 	End islands proposed are not shown 3' shorter than parking stalls	No					
Barrier Free Spaces Barrier Free Code (2012 Michigan Building Code)	 2 barrier free parking spaces required for 26-50 parking requirement Every 6 or fraction of six accessible parking spaces, at least one shall be van- accessible 	2 van accessible spaces proposed	Yes					

Item	Required Code	Proposed	Meets Code	Comments
Barrier Free Space Dimensions Barrier Free Code (2012 Michigan Building Code)	 8' wide with an 8' wide access aisle for van accessible spaces 5' wide with a 5' wide access aisle for regular accessible spaces 	8 ft. wide spaces with 8 ft. wide access aisle proposed.	Yes	
Barrier Free Signs Barrier Free Code	One sign for each accessible parking space.	None shown	No	Show sign locations on plans
Minimum number of Bicycle Parking (Sec. 5.16.1)	2 spaces required for fueling stations	2 spaces proposed	Yes	
Bicycle Parking General requirements (Sec. 5.16)	 No farther than 120 ft. from the entrance being served When 4 or more spaces are required for a building with multiple entrances, the spaces shall be provided in multiple locations Spaces to be paved and 	75 ft. proposed NA Proposed	Yes	Detail to be provided at the time of Preliminary Site Plan submittal to confirm standards.
	 the bike rack shall be inverted "U" design Shall be accessible via 6 ft. paved sidewalk 	Part of the dining plaza	Yes Yes	
Bicycle Parking Lot layout (Sec 5.16.6)	Parking space width: 6 ft. One tier width: 10 ft. Two tier width: 16 ft. Maneuvering lane width: 4 ft. Parking space depth: 2 ft. single, 2 ½ ft. double	6 ft. minimum proposed	Yes	
Loading Spaces (Sec. 5.4.2)	 Loading, unloading space shall be provided in the rear yard at a ratio of 10 sq. ft. for each front foot of building Except in the case of a double frontage lot, loading-unloading, as well as trash receptacles may be located in an interior side yard beyond the minimum side yard setback requirement of the district; 	940 sq. ft. of loading area required. 570 sq. ft. proposed Located in the front yard	No	Deviation in the PRO requested Deviation in the PRO requested
	location subject to approval by the City.			

Item	Required Code	Proposed	Meets Code	Comments	
Dumpster (Sec 4.19.2.F)	 Located in rear yard or interior side yard in case of double frontage Attached to the building 	Proposed in the interior side yard NA	Yes		
	 OR No closer than 10 ft. from building if not attached Not located in parking setback If no setback, then it cannot be any closer than 	10 ft. from building	Yes		
		Not in setback, NA	Yes NA		
	10 ft, from property line. - Away from Barrier free Spaces	Proposed away from barrier free	Yes		
Dumpster Enclosure (Sec. 21-145. (c))	 Screened from public view A wall or fence 1 ft. higher than height of refuse bin And no less than 5 ft. on three sides Posts or bumpers to protect the screening Hard surface pad. Screening Materials: Masonry, wood or evergreen shrubbery 	Yes Yes Yes Yes Yes	Yes		
Lighting and Other	Equipment Requirements				
Exterior lighting (Sec. 5.7)	Photometric plan and exterior lighting details needed at time of Final Site Plan submittal	No Photometric plan provided	No	Photometric plan should be provided at the time of Final Site Plan submittal	
Roof top equipment and wall mounted utility equipment (Sec. 4.19.2.E.ii)	- All roof top equipment must be screened and all wall mounted utility equipment must be enclosed and integrated into the design and color of the building	Proposed	Yes		
Roof top appurtenances screening	Roof top appurtenances shall be screened in accordance with applicable facade regulations, and shall not be visible from any street, road, or adjacent property	Proposed	Yes		
B-3 District Require	B-3 District Required Conditions (Sec 3.10.3)				
Outdoor Storage	- No truck well, loading	No proposed service	NA		

Item	Required Code	Proposed	Meets Code	Comments
of above ground storage tanks (Sec 3.10.3)	 dock, overhead door or other type of service bay door shall face a major thoroughfare, nor an abutting residential district. Pedestrian exits or emergency doors are permitted on such building facades. 	doors Proposed	Yes	
Sidewalk Requirem	ents		1	
Sidewalks (Sec. 7.4.2 of the Engineering Design Manual)	 A 6 ft. – 8 ft. wide sidewalk or roadside pathway shall be constructed along all arterial and collector roads except in industrial districts 	6 ft. wide sidewalk connection proposed on 14 Mile, including off-site connection to existing sidewalk. Existing sidewalk on Haggerty is 5 ft. wide.	Yes	
Pedestrian Connectivity	Whether the traffic circulation features within the site and location of automobile parking areas are designed to assure safety and convenience of both vehicular and pedestrian traffic both within the site and in relation to access streets	Sidewalk connection to 14 Mile and Haggerty Roads provided.	Yes	
Building Code and	Other Design Standard Require	ments		
Building Code	Building exits must be connected to sidewalk system or parking lot.	Proposed	Yes	
Design and Construction Standards Manual	Land description, Sidwell number (metes and bounds for acreage parcel, lot number(s), Liber, and page for subdivisions).	Some details provided	Νο	Provide parcel number on the ALTA plans and include in plan set.
General layout and dimension of proposed physical improvements	Location of all existing and proposed buildings, proposed building heights, building layouts, (floor area in sq. ft.), location of proposed parking and parking layout, streets and drives, and indicate sq. ft. of pavement area (indicate public or private).	Provided	Yes	

Item	Required Code	Proposed	Meets Code	Comments
Economic Impact	 Total cost of the proposed building & site improvements Number of anticipated jobs created (during construction & after building is occupied) 	 Redevelopment would increase jobs by 19 employees. Sales volume would increase by \$5 million annually. Sales tax generation \$250,000. Estimated redevelop- ment cost is \$3.76 million. 	Yes	
Development/ Business Sign	 Signage, if proposed, requires a permit. Exterior Signage is not regulated by the Planning Division or Planning Commission. 	2 signs proposed; one ground and one wall Welcome to Novi Sign proposed on Haggerty Road.	NA	For sign permit information contact Maureen Underhill 248-735-5602.
Rezoning Signage Site Plan and Development Manual, Chapter 3	Applicant must install rezoning sign a minimum of 15 days prior to the Planning Commission Hearing. Dimensions and locations specified in the Site Plan Manual.	No details provided	No	Provide and post Rezoning Signage as required
Noise Impact Statement	A noise impact statement is required subject to the standards of Section 5.14.10.B.	Not provided	No	Applicant requests deviation in PRO Agreement.
Lighting and Photometric Plan (Sec. 5.7)				
Intent (Sec. 5.7.1)	Establish appropriate minimum levels, prevent unnecessary glare, reduce spillover onto adjacent properties & reduce unnecessary transmission of light into the night sky	Photometric plan not provided.	No	Previous review comments shown below as no lighting plan provided in this submittal.
Lighting Plan (Sec. 5.7.A.1)	Site plan showing location of all existing & proposed buildings, landscaping, streets, drives, parking areas & exterior lighting fixtures	Proposed	No	
Lighting Plan (Sec.5.7.A.2)	Specifications for all proposed & existing lighting fixtures: • Photometric data	Fixture height is proposed to be 15 ft. pole on 2 ft. concrete pad; total is 17 ft. high	Yes	

Item	Required Code	Proposed	Meets Code	Comments
	 Fixture height Mounting & design Glare control devices Type & color rendition of lamps Hours of operation Photometric plan illustrating all light sources that impact the subject site, including spill-over information from neighboring properties 	The store operation is 24/7 and lighting associated with store operation from dusk to dawn.		
Required Conditions (Sec. 5.7.3.A)	Height not to exceed maximum height of zoning district (or 25 ft. where adjacent to residential districts or uses)	30 ft. maximum 17 ft. proposed	Yes	
Required Conditions (Sec. 5.7.3.B)	 Electrical service to light fixtures shall be placed underground Flashing light shall not be permitted Only necessary lighting for security purposes & limited operations shall be permitted after a site's hours of operation 	Proposed?	Yes?	<u>Please include this</u> <u>note on the</u> <u>Preliminary Site Plan</u> <u>submittal</u>
Required Conditions (Sec.5.7.3.E)	Average to minimum light level of the surface being lit to the lowest light of the surface being lit not to exceed 4:1	Average light proposed is 4.49:1	No	Please modify the plan at the time of Preliminary Site Plan Submittal to comply with this standard
Required Conditions (Sec. 5.7.3.F)	Use of true color rendering lamps such as metal halide is preferred over high & low pressure sodium lamps	LED proposed	Yes	
Min. Illumination (Sec. 5.7.3.k)	 Parking areas: 0.2 min Loading & unloading areas: 0.4 min Walkways: 0.2 min Building entrances, frequent use: 1.0 min Building entrances, infrequent use: 0.2 min 	Lighting minimums and maximums proposed	Yes	
Max. Illumination adjacent to Non- Residential (Sec. 5.7.3.K)	When site abuts a non- residential district, maximum illumination at the property line shall not exceed 1 foot candle	NA	Yes?	

Item	Required Code	Proposed	Meets Code	Comments
Cut off Angles (Sec. 5.7.3.L)	 Cut off angles of fixtures must be 90° adjacent to residential districts Max illumination at the property line shall not exceed 0.5 foot candle 	NA	NA	
Illumination of gasoline service stations and convenience stores (Sec. 5.7.2 J.)	The illumination of gasoline service stations and convenience stores shall be the minimum level necessary to facilitate such uses. Excessive lighting for the purposes of attraction and advertising shall not be permitted. i. Areas away from gasoline pump islands that are used for parking and vehicle storage shall be illuminated in accordance with the parking area requirements of this Section. ii. Light fixtures mounted on canopies shall be recessed or flush with the bottom of the canopy. Where a drop- down fixture is used, the lens shall be flush with (i.e., no more than one inch beyond) the casing so that light is directed down and not sideways. All canopy lighting shall be shielded to provide a cut- off angle of eighty-five (85) degrees. Fixtures shall not be mounted on the top or sides of canopies.	To be determined To be determined		Applicant is asked to address these special considerations at the time of Preliminary Site Plan Review.

NOTES:

- 1. This table is a working summary chart and not intended to substitute for any Ordinance or City of Novi requirements or standards.
- 2. The section of the applicable ordinance or standard is indicated in parenthesis. Please refer to those sections in Article 3, 4, and 5 of the zoning ordinance for further details.
- 3. Please include a written response to any points requiring clarification or for any corresponding site plan modifications to the City of Novi Planning Division with future submittals.

ENGINEERING REVIEW



PLAN REVIEW CENTER REPORT

August 17, 2018

Engineering Review

Speedway - Rebuild - PRO JSP17-0063

Applicant

Speedway

<u>Review Type</u>

Revised Concept Plan for PRO

Property Characteristics

- Site Location: S. of 14 Mile Rd. and W. of Haggerty Rd.
- Site Size: 2.04 acres
 - Plan Date: 05/23/2018
- Design Engineer: Speedway Engineering & Construction Department

Project Summary

- Construction of an approximately 4,608 square-foot retail building and associated parking. Site access would be provided by new curb cuts onto 14 Mile Rd. and Haggerty Rd. replacing the existing curb cuts closer to the intersection. The 5/6-foot wide sidewalks along the 14 Mile Rd. and Haggerty Rd. frontages would be completed.
- Water service would be provided by 2-inch domestic lead from the existing 8-inch water main stub on the south side of 14 Mile Rd.
- Sanitary sewer service would be provided a 6-inch sanitary lead from the existing sanitary sewer on the south side of 14 Mile Rd.
- Storm water would be collected by a single storm sewer collection system and detained in an on-site basin.

Recommendation

Approval of the Concept Plan and the Concept Storm Water Management Plan is recommended.

Comments:

The Concept Plan meets the general requirements of Chapter 11 of the Code of Ordinances, the Storm Water Management Ordinance and/or the Engineering Design Manual, with the following review comments to be addressed with future submittals:

Additional Comments (to be addressed with Preliminary and Final Site Plan submittals):

General

- 1. Provide a minimum of two ties to established section or quarter section corners.
- 2. Right-of-way permits will be required from the City of Novi and Road Commission for Oakland County.
- Provide the City's standard detail sheets for water main (5 sheets-rev. 02/16/2018), sanitary sewer (3 sheets- rev. 02/16/2018), storm sewer (2 sheets- rev. 02/16/2018), and paving (2 sheets-rev. 03/05/2018) at the time of the Stamping Set submittal. These details can be found on the City's website at this location: http://cityofnovi.org/Government/City-Services/Public-Services/Engineering-Division/Engineering-Standards-and-Construction-Details.aspx
- 4. Soil borings shall be provided for a preliminary review of the constructability of the proposed development. Borings identifying soil types, and groundwater elevation should be provided at the time of Preliminary Site plan.
- 5. Provide a sign table listing the quantities of each sign type proposed for the development including accessible parking signs. Provide a note along with the table stating all signage will comply with the current MMUTCD standards.
- 6. Provide a construction materials table on the Utility Plan listing the quantity and material type for each utility (water, sanitary and storm) being proposed.
- 7. Provide a construction materials table on the Utility Plan listing the quantity and material type for each utility (water, sanitary and storm) being proposed.
- 8. Provide a note stating if dewatering is anticipated or encountered during construction a dewatering plan must be submitted to the Engineering Department for review.

Water Main

9. The proposed water lead is connecting to a water main in the Commerce Township water distribution system. Contact Commerce Township for review and any additional requirements.

Sanitary Sewer

10. Indicate invert elevations of sanitary sewer.

Storm Sewer

11. In situations where the minimum cover <u>cannot</u> be achieved, Class V pipe must be used with an absolute minimum cover depth of 2 feet. An explanation shall be provided where the cover depth cannot be provided.

Engineering Review of Concept Plan

- 12. Indicate ADS High Performance or RCP class IV or class V pipe for storm sewer. Ensure connections to structures are per pipe manufacturer's recommendation.
- 13. Storm sewer in the R.O.W. must be RCP, class IV or class V.
- 14. Provide profiles for all storm sewer 12-inches or larger.
- 15. Provide storm sewer sizing calculations.
- 16. Label all inlet storm structures on the profiles. Inlets are only permitted in paved areas and when followed by a catch basin within 50 feet.
- 17. Label the 10-year HGL on the storm sewer profiles, and ensure the HGL remains at least 1-foot below the rim of each structure.
- 18. Provide a four-foot deep sump and an oil/gas separator in the last storm structure prior to discharge to the storm water basin.
- 19. Provide a schedule listing the size, inverts and other relevant information for each proposed storm structure on the utility plan. Round castings shall be provided on all catch basins except curb inlet structures, as described on storm sewer standard details and notes.

Storm Water Management Plan

- 20. The Storm Water Management Plan for this development shall be designed in accordance with the Storm Water Ordinance and Chapter 5 of the new Engineering Design Manual. Refer to section 5.6.2 for pond geometry and location of inlet and outlet requirements.
- 21. Provide a cross-section for the proposed basin outlet.
- 22. Provide manufacturers details and sizing calculations for the pretreatment structure. Provide drainage area and runoff coefficient calculations specific to the area tributary to the treatment structure. The treated flow rate should be based on the 1-year storm event intensity (~1.6 In/Hr), resulting in a flow rate of approximately 2.35 CFS. Higher flows shall be bypassed.
- 23. Provide an access easement for maintenance over the storm water detention system and the pretreatment structure from the public road right-of-way, also known as a Storm Drainage Facility Maintenance Easement Agreement.
- 24. Provide release rate calculations for the three design storm events (first flush, bank full, 100-year).
- 25. Clearly show the emergency overland flow route for the proposed basin.

Paving & Grading

- 26. The end islands shall conform to the City standard island design, or variations of the standard design, while still conforming to the standards given in Section 2506 of Appendix A of the Zoning ordinance (i.e. 2' minor radius, 15' major radius, minimum 8' wide, 3' shorter than adjacent 19' stall).
- 27. Revise the grading plan to show limits of grading south beyond end of sidewalk with maximum 4:1 (25%) slope.
- 28. Provide signage indicating the end of sidewalk.

JSP17-0063

- 29. Refer to City standard paving details for pavement cross sections. Any alternative pavement sections proposed must be consistent with the pavement mixes shown in standard details.
- 30. Refer to standard paving detail sheets for standard curb details.
- 31. Provide top of curb/walk and pavement/gutter grades to indicate height of curb adjacent to parking stalls or drive areas.
- 32. The proposed driveway width of 35 feet exceeds the standard commercial driveway width. A variance from the Design and Construction Standards for a driveway width within the allowable range shown in Figure IX.1 can be supported.
- 33. Detectable warning plates are required at locations of road crossings and other crossing locations of high traffic volume. Barrier-free ramps shall comply with current MDOT specifications for ADA Sidewalk Ramps. Provide the latest version of the MDOT standard detail for detectable surfaces.
- 34. Label specific ramp locations on the plans where detectable warning surface is to be installed.
- 35. Verify the slopes along the ingress/egress routing to the building from the barrierfree stalls comply with Michigan Barrier-Free regulations.

Off-Site Easements

- 36. Any off-site easements anticipated must be executed by both parties **prior to final approval of the plans**. Drafts of the easement shall be submitted at the time of the Preliminary Site Plan submittal for review, and shall be approved by the City prior to final signatures.
 - a. A temporary grading easement is required from the property owner to the south.

The following must be submitted at the time of Preliminary Site Plan submittal:

37. A letter from either the applicant or the applicant's engineer highlighting the changes made to the plans addressing each of the comments listed above <u>and</u> <u>indicating the revised sheets involved</u> should be submitted with the Preliminary Site Plan.

The following must be submitted at the time of Final Site Plan submittal:

- 38. An itemized construction cost estimate must be submitted to the Community Development Department at the time of Final Site Plan submittal for the determination of plan review and construction inspection fees. This estimate should only include the civil site work and not any costs associated with construction of the building or any demolition work. <u>The cost estimate must be itemized</u> for each utility (water, sanitary, storm sewer), on-site paving, right-of-way paving (including proposed right-of-way), grading, and the storm water basin (basin construction, control structure, pretreatment structure and restoration).
- 39. A draft of the off-site temporary grading permit and associated exhibit(s) for review and approval by City of Novi Engineering and Legal staff.

JSP17-0063

40. Payment of legal fees (amount to be determined) to be held in escrow and refunded as determined at project close out.

The following must be submitted at the time of Stamping Set submittal:

- 41. A draft copy of the maintenance agreement for the storm water facilities, as outlined in the Storm Water Management Ordinance, must be submitted to the Community Development Department. Once the form of the agreement is approved, this agreement must be approved by City Council and shall be recorded in the office of the Oakland County Register of Deeds.
- 42. Executed copies of any required <u>off-site</u> easements must be submitted to the Community Development Department.

The following must be addressed prior to construction:

- 43. A pre-construction meeting shall be required prior to any site work being started. Please contact Sarah Marchioni in the Community Development Department to setup a meeting (248-347-0430).
- 44. A City of Novi Grading Permit will be required prior to any grading on the site. This permit will be issued at the pre-construction meeting. There is no fee for this permit.
- 45. A Soil Erosion Control Permit must be obtained from the City of Novi. Contact Sarah Marchioni in the Community Development Department (248-347-0430) for forms and information.
- 46. A permit for work within the right-of-way of 14 Mile Rd. and Haggerty Rd. must be obtained from the City of Novi. The application is available from the City Engineering Division and should be filed at the time of Final Site Plan submittal. Please contact the Engineering Division at 248-347-0454 for further information.
- 47. A permit for work within the right-of-way of 14 Mile Rd. and Haggerty Rd. must be obtained from the Road Commission for Oakland County. Please contact the RCOC (248-858-4835) directly with any questions. The applicant must forward a copy of this permit to the City. Provide a note on the plans indicating all work within the right-of-way will be constructed in accordance with the Road Commission for Oakland County standards.
- 48. Construction Inspection Fees to be determined once the construction cost estimate is submitted must be paid prior to the pre-construction meeting.
- 49. Material certifications must be submitted to Spalding DeDecker for review prior to the construction of any utilities on the site. Contact Ted Meadows at 248-844-5400 for more information.
- 50. A storm water performance guarantee, equal to 1.2 times the amount required to complete storm water management and facilities as specified in the Storm Water Management Ordinance, must be posted with Community Development.

51. A street sign financial guarantee in an amount to be determined (\$400 per traffic control sign proposed) must be posted with Community Development.

To the extent this review letter addresses items and requirements that require the approval of or a permit from an agency or entity other than the City, this review shall not be considered an indication or statement that such approvals or permits will be issued.

Please contact Darcy Rechtien at (248) 735-5695 with any questions.

Dary N. Rechtien Darcy N. Rechtien, P.E.

Theresa Bridges, Construction Engineer CC: George Melistas, Engineering Senior Manager Sri Komaragiri, Community Development

LANDSCAPE REVIEW



PLAN REVIEW CENTER REPORT

August 9, 2018

Revised PRO Concept Plan - Landscaping

Speedway Rebuild – 14 Mile Rd & Haggerty Rd

Southwest corner of 14 Mile Road and Haggerty Road

<u>Review Type</u> Revised PRO Concept Site Plan Landscape Review Project Number JSP17-0063

Property Characteristics

- Site Location:
- Site Zoning:
- Adjacent Zoning:
- Plan Date:

Recommendation:

This project is **recommended for approval** with the understanding that the items listed below and on the accompanying landscape chart will be addressed satisfactorily in the Preliminary and Final Site Plans and/or the applicant receives the necessary PRO deviation approvals.

OST, Commerce Township, Farmington Hills

OST - Proposed B-3 with PRO

May 22, 2018

Ordinance Considerations

This project was reviewed for conformance with Chapter 37: Woodland Protection, Zoning Article 5.5 Landscape Standards, the Landscape Design Manual and any other applicable provisions of the Zoning Ordinance. Items in **bold** below must be addressed and incorporated as part of the Preliminary Site Plan submittal. <u>Underlined</u> items must be addressed in Final Site Plans. Please follow guidelines of the Zoning Ordinance and Landscape Design Guidelines. This review is a summary and not intended to substitute for any Ordinance. Please consult the Landscape Chart for more detailed discussions of some items.

Deviations from Ordinance requirements:

- 1. Parking lot island at the south edge of parking is insufficiently wide (8 feet). <u>This deviation is not</u> <u>supported by staff</u>.
- 2. Insufficient total parking lot landscape area is provided (2456 sf is required, 1916sf is provided). <u>This</u> deviation is not supported by staff.
- 3. Many required parking lot perimeter trees are not proposed within 15 feet of the back of curb. <u>This</u> <u>deviation is not supported by staff.</u>

EXISTING ELEMENTS

Existing and proposed overhead and underground utilities, including hydrants.(LDM 2.e.(4))

1. Existing and proposed utilities are shown on landscape plans.

Existing Trees and Tree Protection (Sec 37 Woodland Protection, Preliminary Site Plan checklist #17 and LDM 2.3 (2))

- 1. All existing trees, tree removals and trees to be saved are shown on plans.
- 2. Tree protection fencing and fencing details have been provided.
- 3. Four 36" trees are being removed so 16 replacement credits are required.

LANDSCAPING REQUIREMENTS

Adjacent to Public Rights-of-Way - Berm (Wall) & Buffer (Zoning Sec. 5.5.3.B.ii and iii)

1. Twenty foot greenbelt and berms provided meet requirements.

- 2. 4 canopy or large evergreen trees are required per the ordinance and city clear vision zones for each frontage. 4 new trees are provided on each.
- 3. 7 subcanopy trees and 14 shrubs are required and are provided along each frontage. More than the required number of shrubs are provided along 14 Mile Road, unless some are being used to count toward the foundation landscaping. If that is the case, please quantify the area, show the SF on the plan and add it to the calculation.

Street Tree Requirements (Zoning Sec. 5.5.3.E.i.c and LDM 1.d.)

- 1. Six trees are required along each road, or 9 subcanopy trees along Haggerty due to the overhead lines. See the landscape chart for detailed calculations.
- 2. The extra trees can be removed from the plan if desired.

Parking Lot Landscaping (Zoning Sec. 5.5.3.C)

- 1. **2456sf of interior landscape space is required**, **1916sf is provided**. The deficiency is a landscape deviation. Adding extra trees to compensate for the discrepancy is not an available option.
- 2. Please see the landscape chart for detailed calculations.
- 3. Interior parking lot trees cannot be double-counted as perimeter trees, and vice versa. Please use the attached image to help assign and add trees in order to meet the requirements and avoid having deviations. Please note, except in the case of the trees near the snow deposit areas, all parking lot trees need to be inside of or within 15 feet of the curb to count toward those requirements.

Parking lot Perimeter Landscaping (Zoning Sec 5.5.3.C.iii footnote)

1. See above, and consult the landscape chart for detailed information.

Storm Basin Landscape (Zoning Sec 5.5.3.E.iv and LDM 1.d.(3))

- 1. All required detention basin landscaping is provided.
- 2. Please make the seed mix more legible.

Transformer/Utility Box and Fire Hydrant Plantings (LDM 1.3 from 1-5, Zoning Sec 5.5.3.C.ii.d

Please use a taller plant than globe arborvitae or use a 36" min. height at planting. The shrubs used should reach and maintain a height at least as tall as the utility box it is screening.

Building Foundation Landscaping (Zoning Sec. 5.5.3.D)

- 1. Please label clearly as foundation landscaping areas to be counted toward that total.
- 2. A landscape waiver is required for foundation areas not planted at the building foundation. This will be supported by staff if correct total area is provided. It appears that the area heavy in shrubs near 14 Mile could be counted to make up the difference.

OTHER REQUIREMENTS

Plant List, Notations and Details (LDM 2.h. and t.)

- 1. All have been provided satisfactorily.
- 2. The detail sheet was not included with the set. Please include all details specified in the last review letter.

Cost estimates for Proposed Landscaping (LDM 2.t.)

Cost estimates will be needed for Final Site Plans.

Irrigation (LDM 1.a.(1)(e) and 2.s)

A system for providing water for plant establishment and long-term survival is required. This can be an irrigation system, or use of xeriscaping or other drought-tolerant plants. If the

JSP 17-0063: 14 Mile Road & Haggerty Rd Speedway Rebuild

latter is to used, a description of how the plants will be watered to become established, and the species' watering requirements needs to be provided.

<u>Proposed topography. 2' contour minimum (LDM 2.e.(1))</u> **Please show the greenbelt contours on the landscape plans.**

<u>Snow Deposit (LDM.2.q.)</u> Snow deposit areas have been noted on the plans.

<u>Corner Clearance (Zoning Sec 5.9)</u> Required corner clearances are provided.

If the applicant has any questions concerning the above review or the process in general, please do not hesitate to contact me at 248.735.5621 or rmeader <u>rmeader@cityofnovi.org</u>.

The Meader

Rick Meader - Landscape Architect

LANDSCAPE REVIEW – Revised PRO CONCEPT SUMMARY CHART

Review Date:	August 9, 2018
Project Name:	14 & Haggerty Speedway Rebuild
Plan Date:	May 22, 2018
Prepared by:	Rick Meader, Landscape Architect E-mail: <u>rmeader@cityofnovi.org</u> ;
	Phone: (248) 735-5621

Items in **Bold** need to be addressed by the applicant before approval of the Preliminary Site Plan. <u>Underlined</u> items need to be addressed for Final Site Plan.

Deviations from Ordinance requirements

- 1. Parking lot island at south entrance is insufficiently wide (8 feet). This deviation is not supported by staff.
- 2. Insufficient total parking lot landscape area is provided (2456 sf is required, 1916sf is provided). This deviation is not supported by staff.
- 3. Many required parking lot perimeter trees are not proposed within 15 feet of the back of curb. This deviation is not supported by staff.

Item	Required	Proposed	Meets Code	Comments
Landscape Plan Requir	ements (LDM (2)			
Landscape Plan (Zoning Sec 5.5.2, LDM 2.e.)	 New commercial or residential developments Addition to existing building greater than 25% increase in overall footage or 400 SF whichever is less. 1" = 20' minimum with proper North. Variations from this scale can be approved by LA Consistent with plans throughout set 	Yes	Yes	Scale 1"=20' Pond plan: 1"=10'
Project Information (LDM 2.d.)	Name and Address	Yes	Yes	
Owner/Developer Contact Information (LDM 2.a.)	Name, address and telephone number of the owner and developer or association	Yes	Yes	
Landscape Architect contact information (LDM 2.b.)	Name, Address and telephone number of RLA/LLA	Yes	Yes	
Sealed by LA. (LDM 2.g.)	Requires original signature	Yes	Yes	Need for Final Site Plan
Miss Dig Note (800) 482-7171 (LDM.3.a.(8))	Show on all plan sheets	Yes	Yes	
Zoning (LDM 2.f.)	Include all adjacent zoning	<u>Site</u> : B-3&OST <u>North</u> : Commerce	Yes	

Item	Required	Proposed	Meets Code	Comments
		Twp commercial <u>East</u> : Farmington Hills SF Residential <u>South, West</u> : OST		
Survey information (LDM 2.c.)	 Legal description or boundary line survey Existing topography 	Sheet 2224-CD	Yes	
Existing plant material Existing woodlands or wetlands (LDM 2.e.(2))	 Show location type and size. Label to be saved or removed. Plan shall state if none exists. 	 Sheet 2224-Ex 6 trees being saved – shown being protected with tree fencing. 2 trees are shown as being transplanted. 	Yes/No	 4 trees with a dbh of 36" or greater are shown as being removed. 13 trees and 3 preserved trees are being used as replacements. Gray dogwood is a shrub, not a tree, and can't be counted as a replacement tree. Please use tree species from the attached Woodland Tree Replacement Chart.
Soil types (LDM.2.r.)	 As determined by Soils survey of Oakland county Show types, boundaries 	Sheet 2224-CE – Mostly Marlette Sandy Loam	Yes	
Existing and proposed improvements (LDM 2.e.(4))	Existing and proposed buildings, easements, parking spaces, vehicular use areas, and R.O.W	Yes	Yes	
Existing and proposed utilities (LDM 2.e.(4))	Overhead and underground utilities, including hydrants	Yes	Yes	 Overhead utility line along Haggerty Rd impacts plantings, underground lines impact plantings in islands north of parking along 14 Mile Road. Subcanopy trees are proposed – this is acceptable.
Proposed grading. 2' contour minimum (LDM 2.e.(1))	Provide proposed contours at 2' interval	Sheet 2224-CG	Yes	Please show greenbelt berms on Landscape Plan.
Snow deposit (LDM.2.q.)	Show snow deposit areas on plan	Yes	Yes	
LANDSCAPING REQUIRE				

Item	Required	Proposed	Meets Code	Comments
Parking Area Landscap	e Requirements LDM 1.c. &	Calculations (LDM 2.0).)	
General requirements (LDM 1.c)	 Clear sight distance within parking islands No evergreen trees 	Yes	Yes	
Name, type and number of ground cover (LDM 1.c.(5))	As proposed on planting islands	Yes	Yes	Please indicate seed or sod or other groundcover on plan
General (Zoning Sec 5.	5.3.C.ii)			
Parking lot Islands (a, b. i)	 A minimum of 200 SF to qualify Minimum of 200sf/tree planted in an island. 6" curbs Islands minimum width 10' BOC to BOC 	Yes	Yes/No	Please increase southern landscape island's width to at least 10' at back of curb by moving the northern curb north.
Curbs and Parking stall reduction (c)	Parking stall can be reduced to 17' and the curb to 4" adjacent to a sidewalk of minimum 7 ft.	No		
Contiguous space limit (i)	Maximum of 15	Longest bay is 14	Yes	
Plantings around Fire Hydrant (d)	Contiguous spaces No plantings with matured height greater than 12' within 10 ft. of fire hydrants	spaces Yes	Yes	 Single hydrant is near 14 Mile road, Trees should be placed at least 10 feet away from hydrants and all utility structures
Landscaped area (g)	Areas not dedicated to parking use or driveways exceeding 100 sq. ft. shall be landscaped	Yes	Yes	
Clear Zones (LDM 2.3.(5))	Due to the site's frontage on 2 roads under Road Commission for Oakland County jurisdiction, the clear zones must follow RCOC guidelines.	RCOC clear zones and City of Novi zones provided.	Yes	
	DS-2, OSC, OST, B-1, B-2, B- district (Zoning Sec 5.5.3.C.		C-1, RC, Sp	ecial Land Use or non-
A = Total square footage of vehicular use area up to 50,000 sf x 7.5%	• $A = x 7.5\% = sf$ • 32,752 * 7.5% = 2456 sf			
B= Total square footage of additional paved vehicular use areas over 50,000 SF x	• B = x 1% = sf	NA		

Item	Required	Proposed	Meets Code	Comments
1 %				
Category 2: For: I-1 and	l I-2 (Zoning Sec 5.5.3.C.iii)		I	
A. = Total square footage of vehicular use area up to 50,000 sf x 5%	A = 5% x xx sf = xx sf	NA		
B= Total square footage of additional paved vehicular use areas over 50,000 SF) x 0.5%	B = 0.5% x 0 sf = 0 SF	NA		
All Categories				
C = A+B Total square footage of landscaped islands	2456 + 0 = 2456 SF	1877 SF	No	 Please correct calculations. Please add additional landscape area. Please increase the island widths to at least 10' at backs of curbs, and 200sf per tree planted in an island.
D = C/200 Number of canopy trees required	2456/200 = 12 Trees	12 trees	 No. As shown, the plan is not correc t but it can be amen ded to meet rules. 	 Extra trees cannot compensate for a lack of interior space. The shortage of space is a landscape deviation. Perimeter trees can't be double-counted with interior trees, only greenbelt canopy trees that area within 15' of the parking lot curb. Please use attached image to re-assign and add trees to meet requirement. Trees marked in green can count as interior trees.
Perimeter Green space	 1 Canopy tree per 35 lf 544 lf/35= 16 trees 	18 trees	 No. As shown, the plan is not correc 	 Perimeter trees can't be double-counted with interior trees, only greenbelt canopy trees that area within 15' of the parking lot curb.

Item	Required	Proposed	Meets Code	Comments
			t but it can be amen ded to meet rules.	2. Please use attached image to re-assign and add trees to meet requirement. Trees marked in pink can count as perimeter trees.
Parking land banked	NA	No		
Berms, Walls and ROW	Planting Requirements			
Berms				
Berm should be locat	a maximum slope of 33%. G ed on lot line except in cor structed with 6″ of top soil.	•	ouraged. Sh	ow 1ft. contours
Residential Adjacent to	Non-residential (Sec 5.5.3.	A) & (LDM 1.a)		
Berm requirements (Zoning Sec 5.5.A)	Refer to Residential Adjacent to Non- residential berm requirements chart	NA		Site is not adjacent to residential
Planting requirements (LDM 1.a.)	LDM Novi Street Tree List	Yes	Yes	
Cross-Section of Berms	(LDM 2.j)			
Slope, height and width	 Label contour lines Maximum 33% Min. 5 feet flat horizontal area 	No	No	 See above. Berms must be constructed per requirements below and a typical cross section detail must be provided showing maximum slope, minimum height and minimum crest, as well as 6" deep top layer of topsoil and construction of loamy soils.
Type of Ground Cover		No	No	Indicate groundcover on detail
Setbacks from Utilities	Overhead utility lines and 15 ft. setback from edge of utility or 20 ft. setback from closest pole	Yes	Yes	Subcanopy trees are used along Haggerty due to overhead lines.
Walls (LDM 2.k & Zoning	y Sec 5.5.3.vi)			
Material, height and type of construction footing	Freestanding walls should have brick or stone exterior with masonry or concrete interior	No	No	

Item	Required	Proposed	Meets Code	Comments
Walls greater than 3 ½ ft. should be designed and sealed by an Engineer		NA		
ROW Landscape Scree	ning Requirements (Sec 5.5.	3.B. ii)		
Greenbelt width (2)(3) (5)	Parking: 20 ft.	Yes	Yes	
Berm requirements (Zoning Sec 5.5.3.A.(5))	Refer to ROW landscape screening requirements chart for corresponding requirements.	3' greenbelt berms are proposed on grading plan.	Yes	Please copy berm contours to landscape plan.
Min. berm crest width	Parking: 2 ft.	Yes	Yes	
Minimum berm height (9)	Parking: 3 ft.	Yes	Yes	
3' wall	(4)(7)	No		
Canopy deciduous or large evergreen trees Notes (1) (10)	Parking: 1 tree per 75 lf; (300-35)/75 = 4 trees each road	<u>Haggerty Rd:</u> 4 trees <u>14 Mile Rd:</u> 4 trees	Yes	 Please use the attached image to add and assign trees to meet all requirements. Trees marked in light blue can be greenbelt trees.
Sub-canopy deciduous trees & shrubs Notes (2)(10)	 Parking: 1 tree per 40 lf and 2 shrubs per 40 lf (300-35)/40 = 7 trees each road 2*(300-35)/40 = 14 shrubs 	Haggerty Rd: • 4 new subcanopy trees + 3 existing • 14 shrubs <u>14 Mile Rd:</u> • 7 subcanopy trees • 36 shrubs	Yes	 See above It appears that there are more shrubs than necessary, unless they are being used to fulfill building foundation requirements. Any excess shrubs may be removed from the plan if desired.
Canopy deciduous trees in area between sidewalk and curb (Novi Street Tree List)	 Parking: 1 tree per 35 lf Haggerty Rd: (300-80)/35 = 6 trees or 9 subcanopy trees 14 Mile Road: (300-85)/35 = 6 trees 	<u>Haggerty Rd:</u> 18 subcanopy <u>14 Mile Rd:</u> 9 canopy trees	Yes	Excess trees may be removed from the plan if desired.
	Sec 5.5.3.E.iii & LDM 1.d (2)		decembra	and LDM
Interior Street to Industrial subdivision (LDM 1.d.(2))	 N, building foundation land 1 canopy deciduous or 1 large evergreen per 35 l.f. along ROW No evergreen trees closer than 20 ft. 3 sub canopy trees per 	NA		

Item	Required	Proposed	Meets Code	Comments
	40 l.f. of total linear frontage Plant massing for 25% of ROW			
Screening of outdoor storage, loading/unloading (Zoning Sec. 3.14, 3.15, 4.55, 4.56, 5.5)		Yes	Yes	
Transformers/Utility boxes (LDM 1.e from 1 through 5)	 A minimum of 2ft. separation between box and the plants Ground cover below 4" is allowed up to pad. No plant materials within 8 ft. from the doors 	Yes	Yes	 The shrubs used should reach and maintain a height at least as tall as the utility box it is screening. If the Little Giant Arborvitae is going to be kept, due to its slow growth rate it needs to be at least 30" tall at planting.
Building Foundation Lar	ndscape Requirements (Sec	c 5.5.3.D)		
Interior site landscaping SF	 Equals to entire perimeter of the building x 8 with a minimum width of 4 ft. May deduct widths of man doors from perimeter. (288-39)If x 8ft = 1992sf 	1916 sf	No	Shrub borders along perimeter of parking can be counted toward foundation requirement but a landscape waiver to have the foundation landscape areas away from the building must be requested. Staff will support it.
Zoning Sec 5.5.3.D.ii. All items from (b) to (e)	If visible from public street a minimum of 60% of the exterior building perimeter should be covered in green space	More than 60% of visible foundation is landscaped.	Yes	
Detention/Retention Ba	sin Requirements (Sec. 5.5.	3.E.iv)		
Planting requirements (Sec. 5.5.3.E.iv)	 Clusters shall cover 70- 75% of the basin rim area 10" to 14" tall grass along sides of basin Refer to wetland for basin mix 	Yes	Yes	 Please show the high water line on Sheet LP2 and cluster the shrubs along that. Please make seed mix list more legible. The rightmost 7 columns are not needed.
LANDSCAPING NOTES, I	DETAILS AND GENERAL REQU	UIREMENTS		
Landscape Notes - Utili	ze City of Novi Standard No	otes		

ltem	Required	Proposed	Meets Code	Comments
Installation date (LDM 2.1. & Zoning Sec 5.5.5.B)	Provide intended date	Yes	Yes	
Maintenance & Statement of intent (LDM 2.m & Zoning Sec 5.5.6)	 Include statement of intent to install and guarantee all materials for 2 years. Include a minimum one cultivation in June, July and August for the 2-year warranty period. 	Yes	Yes	
Plant source (LDM 2.n & LDM 3.a.(2))	Shall be northern nursery grown, No.1 grade.	Yes	Yes	
Irrigation plan (LDM 2.s.)	A fully automatic irrigation system and a method of draining is required with Final Site Plan	No		Need for final site plan
Other information (LDM 2.u)	Required by Planning Commission	NA		
Establishment period (Zoning Sec 5.5.6.B)	2 yr. Guarantee	Yes	Yes	
Approval of substitutions. (Zoning Sec 5.5.5.E)	City must approve any substitutions in writing prior to installation.	Yes	Yes	
	clude all cost estimates	L		
Quantities and sizes		Yes	Yes	
Root type		Yes	Yes	
Botanical and common names	Refer to LDM suggested plant list	Yes	Yes	 Please use a tree with a minimum 20' wide canopy instead of the Carpinus betula that is specified. It is a very narrow tree that doesn't get to 20' in width. Please use a tree from the Woodland Replacement chart in place of the Gray Dogwood for the replacement trees, as the latter is a shrub, not a tree.
Type and amount of lawn		Yes	Yes	

Item	Required	Proposed	Meets Code	Comments
Cost estimate (LDM 2.t)	For all new plantings, mulch and sod as listed on the plan	No	No	Need for Final Site Plans
Planting Details/Info (LI	OM 2.i) – Utilize City of Novi	Standard Details		
Canopy Deciduous Tree		Sheet with details (L3) not included in set.		
Evergreen Tree				
Shrub	Refer to LDM for detail			
Perennial/ Ground Cover Tree stakes and guys. (Wood stakes, fabric guys)	drawings			
Tree protection fencing	Located at Critical Root Zone (1' outside of dripline)			
Other Plant Material Re				
General Conditions (LDM 3.a)	Plant materials shall not be planted within 4 ft. of property line	No	Yes	
Plant Materials & Existing Plant Material (LDM 3.b)	Clearly show trees to be removed and trees to be saved.	Sheet 2224-EX	Yes	
Landscape tree credit (LDM3.b.(d))	Substitutions to landscape standards for preserved canopy trees outside woodlands/ wetlands should be approved by LA. Refer to Landscape tree Credit Chart in LDM	6 tree preservation credits taken – 3 for replacements, 3 for Haggerty Road greenbelt.		
Plant Sizes for ROW, Woodland replacement and others (LDM 3.c)	Canopy Deciduous shall be 3" and sub-canopy deciduous shall be 2.5" caliper. Refer to section for more details	Yes/No	Yes/No	 Right of way canopy trees (street trees) should be 3" cal. Subcanopy trees can be 2-2.5" cal. Please change the plant list for the deciduous trees to 3" to avoid confusion.
Plant size credit (LDM3.c.(2))	NA	No		
Prohibited Plants (LDM 3.d)	No plants on City Invasive Species List	None	Yes	
Recommended trees for planting under overhead utilities (LDM 3.e)	Label the distance from the overhead utilities	Yes	Yes	Trees within 15' of overhead lines are subcanopy trees spaced appropriately.

Item	Required	Proposed	Meets Code	Comments
Collected or Transplanted trees (LDM 3.f)		2 trees are shown as being transplanted on site.		 2 year warranty will be required for all transplanted trees. If cost of transplanting trees is found to exceed the cost of new trees, new trees may be used, but please do not replace the pears with flowering pears as they are now prohibited species in Novi.
Nonliving Durable Material: Mulch (LDM 4)	 Trees shall be mulched to 4" depth and shrubs, groundcovers to 3" depth Specify natural color, finely shredded hardwood bark mulch. Include in cost estimate. Refer to section for additional information 	Yes	Yes	In General Note #9, please replace peat moss with compost.

1. This table is a working summary chart and not intended to substitute for any Ordinance or City of Novi requirements or standards.

2. The section of the applicable ordinance or standard is indicated in parenthesis. For the landscape requirements, please see the Zoning Ordinance landscape section 5.5 and the Landscape Design Manual for the appropriate items under the applicable zoning classification.

3. Please include a written response to any points requiring clarification or for any corresponding site plan modifications to the City of Novi Planning Department with future submittals.

TRAFFIC REVIEW

ΑΞϹΟΜ

AECOM 27777 Franklin Road Southfield MI, 48034 USA aecom.com

Project name: JSP17-0063 Speedway Revised PRO Concept Traffic Review

From: AECOM

Date: August 14, 2018

To: Barbara McBeth, AICP City of Novi 45175 10 Mile Road Novi, Michigan 48375

CC:

Sri Komaragiri, Lindsay Bell, George Melistas, Theresa Bridges, Darcy Rechtien, Hannah Smith

Memo

Subject: Speedway Revised PRO Concept Traffic Review

The revised PRO concept site plan was reviewed to the level of detail provided and AECOM **recommends approval** for the applicant to move forward with the condition that the comments provided below are adequately addressed to the satisfaction of the City.

GENERAL COMMENTS

- 1. The applicant, McBride Dale Clarion, is proposing plans to expand the existing building footprint, additional pump stations, and other site modifications of the Speedway Gas Station that is located on the southwest corner of the intersection of 14 Mile Road and Haggerty Road.
- 2. The site is currently zoned B-3; however, the applicant is proposing a planned rezoning overlay (PRO) to OS-T.
- 3. Both 14 Mile Road and Haggerty Road are under the jurisdiction of the Road Commission for Oakland County.
- 4. Summary of waivers/variances:
 - a. The applicant is seeking a waiver to reduce the number of parking spaces from the 39 required to 38.
 - b. The applicant is seeking a waiver to reduce the required 960 SF of loading space to 540 SF with a potential of increasing to 700 SF.
 - c. The applicant is seeking a waiver for driveway spacing along 14 Mile Road.
 - d. The applicant is seeking a waiver for driveway width exceeding the standard 30 feet.

TRAFFIC IMPACTS

1. AECOM performed an initial trip generation estimate based on the ITE Trip Generation Manual, 10th Edition, as follows:

ITE Code: 945 (Gasoline/Service Station with Convenience Market) Development-specific Quantity: 12 existing gasoline pumps. 16 proposed gasoline pumps. Zoning Change: B-3 to OS-T (PRO)

Trip Generation Summary				
	City of Novi Threshold	Existing Trips	New Trips	Net Additional Trips

AM Peak-Hour, Peak-Direction Trips	100	76	102	26
PM Peak-Hour, Peak-Direction Trips	100	86	114	28
Daily (One- Directional) Trips	750	2464	3286	822

 The number of trips does exceed the City's threshold of more than 750 trips per day or 100 trips per either the AM or PM peak hour. AECOM recommends performing the following traffic impact study in accordance with the City's requirements:

Traffic Impact Study Recommendation					
Type of Study	Justification				
Rezoning Traffic Impact Study	The applicant is required to submit a rezoning traffic impact study (RTIS) to the PRO.				

EXTERNAL SITE ACCESS AND OPERATIONS

The following comments relate to the external interface between the proposed development and the surrounding roadway(s).

- 1. The applicant is proposing to relocate the existing driveways farther away from the intersection of 14 Mile Road and Haggerty Road.
- 2. The applicant has provided compliant turning radii at each driveway; however, the driveway width exceeds the City's standard for width (30 feet). The applicant is requesting an administrative variance from the City due to 35 feet being the minimum width necessary to ensure that the fuel delivery truck can access the site.
- 3. The point of curvature for any driveway is not located within 17 feet of the right-of-way (ROW) of the intersection and complies with City standards.
- 4. The applicant has proposed relocation of the driveway along Haggerty Road in addition to improvements to on Haggerty Road so that the driveway is not located within the existing taper.
 - a. The applicant should indicate the dimensions for the proposed acceleration lane and taper to the south of the proposed driveway on Haggerty Road.
- 5. The applicant should include a "Road Work Ahead" (W20-1) sign north of 14 Mile Road on the Maintenance of Traffic Plan for the construction of the Haggerty Road improvements.
- 6. The applicant should indicate sight distance in both directions at each driveway in accordance with Figure XIII-E of the City's Code of Ordinances.
- 7. The applicant should indicate corner clearance zones at both driveways in accordance with Sec. 11-216.b.1 in the City's Code of Ordinances.
- 8. The applicant has aligned the proposed driveway along 14 Mile Road with minimal offset from the existing driveway on the north side of 14 Mile Road.
- 9. The applicant is seeking a waiver for the distance of the proposed driveway along 14 Mile Road to the driveway to the west of the site.

INTERNAL SITE OPERATIONS

The following comments relate to the on-site design and traffic flow operations.

- 1. General Traffic Flow
 - a. The applicant has provided fuel truck turning patterns throughout the site.
 - i. Confirm that the turning patterns of the fuel truck design vehicle are larger than or equal to those of a fire truck.
 - ii. Near the second dispensing station from the north, it appears as if a truck may not be able to maneuver around the corner should a car potentially be parked nearer the building on the west side of the gasoline pump as indicated by the car templates on the northernmost pump on the circulation plan.
 - b. The applicant is requesting a waiver for the size and location of the loading zone.
 - c. The trash enclosure area is fully accessible and is not expected to interfere with parking operations.
 - d. The proposed end islands are not in compliance with Section 5.3.12 of the City's Zoning Ordinance. The end island should be 3 feet shorter than the adjacent parking stall and be at least 10 feet wide. The outside radius of the end island should be 15 feet.
 - e. The applicant should update the grading plan to include the gutter and top of curb/top of walk grades to enable the reviewer to confirm proposed curb heights throughout,
- 2. Parking Facilities
 - a. The City requires one parking space per each fuel dispensing stand and one parking space for each 200 square feet of usable building space which results in a total of 39 required spaces. The applicant should revise the required parking section on sheet 2224-CS to reflect 39 spaces required.
 - b. The applicant has provided 38 total parking spaces including 20 standard parking spaces, 2 ADA spaces and 16 dispenser parking spaces. The applicant is seeking a waiver for the reduced number of parking spaces.
 - c. The applicant has proposed 19 foot long parking spaces with a seven inch curb. The applicant should reduce the curb height to six inches to be compliant with City standards. Reference Section 5.3.2 of the City's Zoning Ordinance for more clarification. Note E-9 on sheet 2224-CS refers to type F-4 curb which is six inches, however, the detail on sheet 2224-CS1 is type C-4 which is seven inches.
 - d. The proposed barrier free parking space dimensions are in compliance with ADA standards.
 - e. The applicant is required to provide two bicycle parking spaces, and has provided two spaces.
 - i. Bicycle parking calculations should be included in the parking calculations table.
 - ii. The applicant provided a detail of the inverted "U" design bicycle rack, which is in compliance with City standards.
 - iii. The applicant should provide a detailed layout of the bicycle parking spaces to ensure maneuverability. Please reference Section 5.16 of the City's Zoning Ordinance.
- 3. Sidewalk Requirements
 - a. The applicant is generally proposing 5' wide sidewalks throughout the site. The applicant should note that, where a 17' parking space abuts a sidewalk, the sidewalk is required to be a minimum of 7' wide to provide a 2' vehicle overhang and 2' clear walkway. Additionally, a 6' wide paved route shall be provided between the roadway and the bicycle parking area. The applicant should further review these requirements and update as applicable.
 - b. The applicant should provide details for the proposed sidewalk ramps.
 - c. Sidewalks along Haggerty Road and 14 Mile Road are proposed to be six feet wide, which is in compliance with the City's Non-Motorized Master Plan.
 - d. The applicant should provide dimensions for the sidewalk offset from the roadway.

SIGNING AND STRIPING

- 1. All on-site signing and pavement markings shall be in compliance with the Michigan Manual on Uniform Traffic Control Devices (MMUTCD).
- 2. The applicant should provide the following notes and details on future plans.
 - a. All roadside signs should be installed two feet from the face of the curb to the near edge of the sign.

- b. Single signs with nominal dimensions of 12" x 18" or smaller in size shall be mounted on a galvanized 2 lb.
 U-channel post. Multiple signs and/or signs with nominal dimension greater than 12" x 18" shall be mounted on a galvanized 3 lb. or greater U-channel post as dictated by the weight of the proposed signs.
- c. Traffic control signs shall use the Federal Highway Administration (FHWA) Standard Alphabet series.
- d. Traffic control signs shall have High Intensity Prismatic (HIP) sheeting to meet FHWA retroreflectivity requirements.
- 3. The applicant should provide signing quantities and details, including size, MMUTCD designation and post, in future submittals.
- 4. The speed limit sign on sheet 2224-SS should be 45 MPH for Haggerty Road and not 50 MPH.
- 5. The applicant should propose a stop sign (R1-1) at the driveway on 14 Mile Road.
- 6. The applicant has only labeled one (1) accessible parking sign, however, a sign is required for both accessible parking spaces.
- 7. The applicant should provide notes and details related to proposed pavement markings.
 - The applicant should update the Note F-3 on sheet 2224-CS to indicate white striping for standard spaces. Blue may be used for accessible parking spaces. Where a standard parking space is located next to an accessible parking space a white line shall abut a blue line.
 - 2. The international symbol for accessibility shall be white or white with a blue background and white border. The applicant should provide a detail.
 - 3. Provide details for any proposed pavement marking arrows.
- 8. The applicant should provide crosswalk marking details (color, width, spacing, etc.) in future submittals.
- 9. The applicant should indicate proposed loading zone pavement markings in future submittals.
- 10. The applicant indicates two (2) right turn arrow pavement markings on sheet 5 of the Haggerty Road improvement plans and indicates two (2) right turn arrow pavement markings with "Only" legends on sheet 7. The applicant should make the sheets consistent noting that only one (1) set of arrow/only markings is required due to the short distance of the right turn lane.
- 11. The applicant should include a distance between the right turn arrow and "Only" legend on sheet 7 along with a note that all pavement markings shall be in compliance with the MMUTCD.

Should the City or applicant have questions regarding this review, they should contact AECOM for further clarification.

Sincerely,

AECOM

Marce Deto

Maureen N. Peters, PE Senior Traffic/ITS Engineer

Paula K. Johnson

Paula K. Johnson, PE Senior Traffic Engineer

ΑΞϹΟΜ

AECOM 27777 Franklin Road Southfield MI, 48034 USA aecom.com

Project name: JSP17-0063 Speedway Rezoning Traffic Impact Study Review

From: AECOM

Date: August 14, 2018

To: Barbara McBeth, AICP City of Novi 45175 10 Mile Road Novi, Michigan 48375

CC:

Sri Komaragiri, Lindsay Bell, George Melistas, Theresa Bridges, Darcy Rechtien, Hannah Smith

Memo

Subject: Speedway Rezoning Traffic Impact Study (RTIS) Review

The rezoning traffic impact study was reviewed to the level of detail provided and AECOM **recommends denial** for the RTIS on the basis that requirements of the Site Plan and Development Manual for a RTIS are not complete, and under the condition that the comments provided below are adequately addressed to the satisfaction of the City; however, the AECOM recommends approval for the applicant to move forward with the site plan, based upon traffic review comments under a separate letter.

GENERAL COMMENTS

- 1. The applicant consulted CESO, Inc. to perform a rezoning traffic impact study for the proposed redevelopment of the Speedway site located on the south side of 14 Mile Road, west of Haggerty Road.
- 2. Haggerty Road and 14 Mile Road are under the jurisdiction of the Road Commission for Oakland County (RCOC) and experiences an average traffic volume of 15,900 vehicles per day.
- 3. The site is currently zoned B-3, and the applicant is requesting an OS-T planned rezoning overlay.
- 4. The rezoning study presents a trip generation comparison of the existing facility with 12 fueling stations to the proposed facility with 16 fueling stations.
- 5. The study presents available average daily traffic (ADT) data as gathered from the Southeast Michigan Council of Governments (SEMCOG) and notes that the counts were available for 12-05-07, but then lists the count date as 12-05-17. The preparer should clarify whether the traffic data was from 2007 or 2017. Additionally, the SEMCOG data should be included in an appendix.

TRIP GENERATION

- The study examines the trip generation under both existing and proposed site conditions, using the ITE Trip Generation Manual, 9th Edition.
 - a. The existing Speedway facility with 12 fueling stations generates 122 trips during the AM peak period, 162 during the PM peak period and 1,954 daily trips.
 - b. The proposed Speedway facility with 16 fueling stations is expected to generate 162 trips during the AM peak period, 216 trips during the PM peak period, and 2,604 daily trips.
 - c. The net increase is 40 trips during the AM peak period, 54 trips during the PM peak period, and 650 daily trips.

- 2. The trip generation section shall also compare trip generation of typical uses permitted under the requested zoning district with those in the existing zoning district, as required in the Site Plan and Development Manual.
- 3. The revised RTIS should reference the latest version of the ITE Trip Generation Manual, 10th Edition.

CONCLUSIONS AND RECOMMENDATIONS

- 1. The preparer should update the RTIS to include a comparison of trip generation estimates for typical uses permitted under the existing zoning and proposed zoning, in addition to the proposed development. It is recommended that the ITE Trip Generation Manual, 10th Edition be used for trip generation calculations.
 - a. As part of the rezoning trip generation comparison, the preparer should provide the methodology for how typical land uses were determined and how land use sizes were calculated in order for the reviewer to properly assess the traffic impacts of the rezoning.
- 2. The proposed redevelopment of the Speedway site is expected to generate a minimal amount of net new trips during the peak periods, and therefore, the impact of the redevelopment is not expected to diminish roadway operations below acceptable levels.

Should the City or applicant have questions regarding this review, they should contact AECOM for further clarification.

Sincerely,

AECOM

Maurer Deta

Maureen N. Peters, PE Senior Traffic/ITS Engineer

Paula K. Johnson

Paula K. Johnson, PE Senior Traffic Engineer FAÇADE REVIEW





August 15, 2018 (Rev 9/7/18)

Façade Review Status Summary: Approved, Section 9 Waivers Recommended

50850 Applebrooke Dr., Northville, MI 48167

City of Novi Planning Department 45175 W. 10 Mile Rd. Novi, MI 48375- 3024

Re: FACADE ORDINANCE REVIEW **Speedway Store 2224, Revised PRO Concept Plan, JSP17-63** Façade Region: 1, Zoning District: B-3

Dear Ms. McBeth;

The following is the Facade Review for the building and canopy located at 31275 Haggerty Rd. This review is based on the drawings prepared by Speedway Engineering, dated 6/4/18. Materials in non-compliance, if any, are highlighted in bold. The applicant is proposing demolishing the existing building and canopy and construction a new larger building and canopy.

Building	East (Front)	South	West	North	Façade Ordinance Section 2520 Maximum
Brick (Quick Brick, Heritage Blend)	42%	65%	72%	60%	100% (30% Minimum)
Asphalt Shingles (Color unknown)	50%	35%	16%	40%	25%
Flat Metal Panel (Roof Screen, Silver)	0%	0%	12%	0%	50%
EIFS (Color unknown)	8%	0%	0%	0%	25%

Сапору	East (Front)	South	West	North	Façade Ordinance Section 2520 Maximum
Brick (Quick Brick, Heritage Blend)	31%	43%	31%	43%	100% (30% Minimum)
Flat Metal Panel (Fascia, color unknown)	69%	57%	69%	57%	50%

As shown above the percentage of Asphalt Shingles on the building and the percentage of Flat Metal Panels on the canopy exceed the maximum amount allowed by the Ordinance. In the case of the Asphalt Shingles, the roof is proportional to and enhances the overall design of the building. In the case of the Flat Metal Panels on the canopy we believe that the overage is justified by the fact that the canopy consists of the maximum percentage of Brick that is feasible due to relative proportions of the columns and the fascia.

With respect to Section 5.15.12 of the Ordinance which requires that 30% of the façade of the canopy be a material identical to the primary material used on the building, the percentage of Brick on the canopy (31% minimum) meets this requirement.

Colors - The proposed colors for the canopy fascia, EIFS, Asphalt Shingles and other materials are not clearly indicated. The proposed "bright red" color proposed for the building gutters may be inconsistent with Section 5.15.2 of the Ordinance which prohibits dissonant or intense colors. If similar colors are proposed for the canopy fascia or other features, a similar concern would apply. A sample indicating the type and color of all proposed façade materials should be provided not less than 5 days prior to the Planning Commission meeting to verify compliance.

Recommendation – For the reasons stated above, it is our recommendation that the building and canopy are consistent with the intent and purpose of the Façade Ordinance and that a Section 9 Waiver be granted for the overage of Asphalt Shingles on the building and the overage of Flat Metal Panels on the canopy. This recommendation is contingent upon submission of sample board as required by Section 5.15.4.D of the Ordinance, illustrating carefully coordinated colors for all façade materials.

Notes to the Applicant:

1. It should be noted that all roof top equipment must be screened from view from all vantage points both on-site and off-site using materials in compliance with the Façade Ordinance.

2. It should be noted that all proposed signs are not regulated by the Façade Ordinance and must comply with the City's Sign Ordinance.

3. Inspections – The Façade Ordinance requires inspection(s) for all projects. Materials displayed on the approved sample board (in this case the adjacent existing material) will be compared to materials to be installed. It is the applicant's responsibility to request the inspection of each façade material at the appropriate time. Inspections may be requested using the Novi Building Department's Online Inspection Portal with the following link. Please click on "Click here to Request an Inspection" under "Contractors", then click "Façade". <u>http://www.cityofnovi.org/Services/CommDev/OnlineInspectionPortal.asp</u>.

If you have any questions regarding this review, please do not hesitate to call.

Sincerely, DRN & Architects PC

Douglas R. Necci, AIA

FIRE REVIEW



August 1,2018

TO: Barbara McBeth- City Planner Sri Ravali Komaragiri- Plan Review Center Lindsay Bell-Plan Review Center Hannah Smith-Planning Assistant

RE: Speedway #2224 Concept Plan

PSP# 18-0112

<u>Project Description:</u> Rebuild Speedway Gas Station at 14 mile and Haggerty Rds.

Comments:

MEETS FIRE DEPARTMENT STANDARDS

Recommendation:

APPROVED

Sincerely,

Kevin S. Pierce-Fire Marshal City of Novi – Fire Dept.

cc: file

CITY COUNCIL

Mayor Bob Gatt

Mayor Pro Tem Dave Staudt

Andrew Mutch

Wayne Wrobel

Laura Marie Casey

Gwen Markham

Kelly Breen

City Manager Peter E. Auger

Director of Public Safety Chief of Police David E. Molloy

Director of EMS/Fire Operations Jeffery R. Johnson

Assistant Chief of Police Erick W. Zinser

Assistant Chief of Police Scott R. Baetens

Novi Public Safety Administration 45125 Ten Mile Road Novi, Michigan 48375 248.348.7100 248.347.0590 fax

cityofnovi.org

APPLICANT RESPONSE LETTER



August 31, 2018

Ms. Lindsay Bell Planner City of Novi 45175 Ten Mile Road Novi, Michigan 48375

Via Overnight Mail

RE: JSP17-63 - Speedway #2224 - 31275 Haggerty Road - Comment Response Letter

Dear Sri:

The following responses are provided to the comments received from the City of Novi – Plan Review Center Report dated August 16, 2018 related to the proposed expansion and reconstruction of Speedway #2224 at 31275 Haggerty Road, Novi, Michigan. The letters addressing comments from the Landscape Plan Reviewer and Engineering Plan Reviewer are provided under separate cover.

Ordinance Deviations

- 9. Deviation in minimum width of the parking lot island at the south edge of parking is insufficiently wide (8 feet). <u>This deviation is not supported by staff</u>. Response: Members of the Speedway team, the City's Landscape Architect, and a representative of City Planning had a conference call on August 21, 2018 to discuss the landscape comments. During the call, Speedway agreed to increase the island in the southwest corner of the parking area (near the access drive to the detention basin) to 10' The island on the southeast corner (near the driveway) cannot be widened due to producing a greater driveway offset with the opposing driveway across Haggerty Road. This island will be planted with a tree. This solution was agreeable to parties.
- Deviation in total parking lot landscape area provided (2456 sf is required, 1916 sf is proposed). <u>This deviation is not supported by staff</u>.
 Response: This issue was discussed during the conference call on August 21, 2018. It was stated the City's Landscape Architect would support a deviation request if the landscape islands near the access drives to the detention pond were widened. Speedway agreed to these improvements.
- Deviation to allow parking lot perimeter trees more than 15 feet from the back of curb. <u>This deviation is not supported by staff</u>. **Response: Speedway agrees to plant the trees within 15' of the back of curb.**
- Deviation to allow 7-inch curbs rather than the 6-inch City standard. <u>This deviation is not</u> <u>supported by staff</u>.
 Response: Speedway agrees to construct 6" curbs.
- 13. Deviation to allow end islands that are not 3 feet shorter than the adjacent parking stalls.

This deviation is not supported by staff.

Response: Speedway will install a landscape islands as required by code, the City Landscape Architect, and the City Engineer.

<u>Planning Review Chart (To Be Addressed Prior To Approval of Preliminary Site Plan)</u> Responses to the comments received in the Planning Review Center Report dated August 16, 2018 are provided in bold.

- Required parking and setback area shall be landscaped per Sec. 5.5.3. See landscape letter for additional details
 Response: Please see the landscape response letter from Weihe Engineers dated August 23, 2018.
- 2. Provide barrier free sign locations at the time of Preliminary Site Plan submittal. Response: The sign locations will be detailed on the Preliminary Site Plan submittal.
- 3. Deviations related to the loading area (size and location) have been requested as part of the application.
- 4. Photometric plan should be provided at the time of Final Site Plan submittal. **Response: Speedway will comply.**
- 5. Provide one more ADA/ Barrier free parking space Response: An additional barrier free space will be added to the site plans.
- Provide parcel numbers on the ALTA plans.
 Response: The ALTA plan will be revised to include the parcel number.
- Provide and post rezoning signage as required.
 Response: The rezoning signage is installed and has been re-secured.
- Applicant is asked to provide Noise Impact Statement or request a deviation in PRO agreement
 Response: Speedway is requesting a deviation for the Noise Impact Statement.
- 9. Please modify the plan at the time of Preliminary Site Plan Submittal to comply with this standard. (Lighting 5.7.3.E)
 Response: Speedway will provide lighting plans and details as required.

Landscape Plan Review Comments – Please see the landscape response letter from Weihe Engineers dated August 23, 2018.

Engineering Plan Review Comments – Please see the Engineering Response letter dated August 31, 2018 responding to the comments.

Speedway Concept Traffic Review (by AECOM)



External Site Access and Operations:

- The wider driveways are proposed to allow the fuel delivery truck to access the site without running over landscape areas. The driveways are designed to be wide enough to allow the fuel delivery truck to exit the site without crossing into opposing traffic.
- Site distance, corner clearance zones, and spacing distances will be provided on the plans for the next submittal.
- The widths of the driveway are necessary to accommodate the fuel truck delivery routes.
- A traffic maintenance plan and dimensions on the taper lane will be provided during the Preliminary and Final Site Plan reviews.

Internal Site Operations:

- 1. The proposed fuel delivery truck is larger than most fire trucks. Truck turns were completed on the proposed layout and it has been determined the proposed fuel delivery truck and vehicles the same size or smaller can access the site.
- 2. Speedway will review the plans to ensure the landscape islands are consistent with the zoning requirements and comments from Landscape, Engineering, and Traffic Engineering.
- 3. Additional dimensions and details will be provided on the next plan sets. Dimensions of curbs will be adjusted to 6" per the City's standard.
- 4. All pavement markings will comply with the proposed requirements.

Rezoning Traffic Study (RTIS) Review:

• A copy of the RTIS memorandum was provided to staff for review on August 20, 2018. If additional details are needed, Speedway will coordinate these with proper City authority.

Speedway Concept Architectural Review (by DRN & Associates)

- All roof top equipment will be screened from view.
- Speedway will coordinate sign review with the City accordingly.
- Speedway will request inspections of the façade per the requirements of the City.

Please review the responses and contact me immediately if additional information is needed. Thank you for your continued assistance with this project. Our team looks forward to representing to the City of Novi Planning Commission on September 12, 2018.

Sincerely,

Robert C. Sweet

Enclosures cc: Jake Miller, Speedway Maggie Noschang, Speedway MDC #3675



August 31, 2018

Dear Ms. Darcy N. Rechtien:

Please see the engineering review comments and responses below.

Property Characteristics

- Site Location: S. of 14 Mile Rd. and W. of Haggerty Rd.
- Site Size: 2.04 acres
- Plan Date: 05/23/2018
- Design Engineer: Speedway Engineering & Construction Department

Project Summary

- Construction of an approximately 4,608 square-foot retail building and associated parking. Site access would be provided by new curb cuts onto 14 Mile Rd. and Haggerty Rd. replacing the existing curb cuts closer to the intersection. The 5/6-foot wide sidewalks along the 14 Mile Rd. and Haggerty Rd. frontages would be completed.
- Water service would be provided by 2-inch domestic lead from the existing 8-inch water main stub on the south side of 14 Mile Rd.
- Sanitary sewer service would be provided a 6-inch sanitary lead from the existing sanitary sewer on the south side of 14 Mile Rd.
- Storm water would be collected by a single storm sewer collection system and detained in an on-site basin.

Recommendation:

Approval of the Concept Plan and the Concept Storm Water Management Plan is recommended.

Comments:

The Concept Plan meets the general requirements of Chapter 11 of the Code of Ordinances, the Storm Water Management Ordinance and/or the Engineering Design Manual, with the following review comments to be addressed with future submittals:

Additional Comments (to be addressed with Preliminary and Final Site Plan submittals): General

1. Provide a minimum of two ties to established section or quarter section corners. **Refer to ALTA** survey date 12-6-17.

2. Right-of-way permits will be required from the City of Novi and Road Commission for Oakland County. **Noted and will apply for.**

3. Provide the City's standard detail sheets for water main (5 sheets-rev. 02/16/2018), sanitary sewer (3 sheets- rev. 02/16/2018), storm sewer (2 sheets- rev. 02/16/2018), and paving (2 sheets-rev. 03/05/2018) at the time of the Stamping Set submittal. These details can be found on the City's website at this location: http://cityofnovi.org/Government/City-Services/Public-Services/Engineering-Division/Engineering-Standards-and-Construction-Details.aspx Will include during the Stamping Set submittal

4. Soil borings shall be provided for a preliminary review of the constructability of the proposed development. Borings identifying soil types, and groundwater elevation should be provided at the time of Preliminary Site plan. **Refer to geotech report dated 5-13-16.**

5. Provide a sign table listing the quantities of each sign type proposed for the development including accessible parking signs. Provide a note along with the table stating all signage will comply with the current MMUTCD standards. **Refer to signage table on 2224-SS. ADA signs will be added to the table.**

Provide a construction materials table on the Utility Plan listing the quantity and material type for each utility (water, sanitary and storm) being proposed. **Refer to materials table on sheet 2224-CU. Table will be updated to reflect the correct quantities.**

6. Provide a construction materials table on the Utility Plan listing the quantity and material type for each utility (water, sanitary and storm) being proposed. **Duplicate comment #6.**

7. Provide a note stating if dewatering is anticipated or encountered during construction a dewatering plan must be submitted to the Engineering Department for review. **Refer to note on sheet 2224-CU.**

<u>Water Main</u>

8. The proposed water lead is connecting to a water main in the Commerce Township water distribution system. Contact Commerce Township for review and any additional requirements. **Proposed plans will be routed through the Commerce Township water distribution system.**

Sanitary Sewer

9. Indicate invert elevations of sanitary sewer. Refer to sheet 2224-CU.

Storm Sewer

10. In situations where the minimum cover cannot be achieved, Class V pipe must be used with an absolute minimum cover depth of 2 feet. An explanation shall be provided where the cover depth

cannot be provided. All pipes are currently designed with a minimum cover of greater than 3 feet except for pipe 6. The first 20' only has 2' of cover. This was unavoidable due to the grading of the site. Refer to 2224-CU

11. Indicate ADS High Performance or RCP class IV or class V pipe for storm sewer. Ensure connections to structures are per pipe manufacturer's recommendation. **Refer to sheet 2224-CU for piping material callouts.**

12. Storm sewer in the R.O.W. must be RCP, class IV or class V. Refer to sheet 2224-CU for piping material callouts.

13. Provide profiles for all storm sewer 12-inches or larger. **Refer to sheets 2224-CU-1 through 2224-CU-2.**

14. Provide storm sewer sizing calculations. **Storm sewer calculations will be provided with the next submittal.**

15. Label all inlet storm structures on the profiles. Inlets are only permitted in paved areas and when followed by a catch basin within 50 feet. **Refer to sheet 2224-CU.**

16. Label the 10-year HGL on the storm sewer profiles, and ensure the HGL remains at least 1-foot below the rim of each structure. **HGL lines will be added to the storm sewer profiles.**

17. Provide a four-foot deep sump and an oil/gas separator in the last storm structure prior to discharge to the storm water basin. **Refer to the Aqua swirl detail on 2224-CU3**

18. Provide a schedule listing the size, inverts and other relevant information for each proposed storm structure on the utility plan. Round castings shall be provided on all catch basins except curb inlet structures, as described on storm sewer standard details and notes. **Refer to sheet 2224-CU. All catch basins will be modified to be either 4' or 5' in diameter as noted in the city's standard storm sewer details.**

Storm Water Management Plan

19. The Storm Water Management Plan for this development shall be designed in accordance with the Storm Water Ordinance and Chapter 5 of the new Engineering Design Manual. Refer to section 5.6.2 for pond geometry and location of inlet and outlet requirements. **Noted. Refer to sheet 2224-SWMP.**

20. Provide a cross-section for the proposed basin outlet. **Refer to outlet control structure detail on sheet 2224-CU3.**

21. Provide manufacturers details and sizing calculations for the pretreatment structure. Provide drainage area and runoff coefficient calculations specific to the area tributary to the treatment structure. The treated flow rate should be based on the 1-year storm event intensity (~1.6 In/Hr), resulting in a flow rate of approximately 2.35 CFS. Higher flows shall be bypassed. **See Aqua Swirl detail on sheet 2224-CU3. Sizing calculations will be provided on this sheet for this structure.**

22. Provide an access easement for maintenance over the storm water detention system and the pretreatment structure from the public road right-of-way, also known as a Storm Drainage Facility Maintenance Easement Agreement. **Refer to 2224-CS.**

23. Provide release rate calculations for the three design storm events (first flush, bank full, 100year). **Refer to sheet 2224-CU3 for pond release rate calculations.**

24. Clearly show the emergency overland flow route for the proposed basin. **Emergency overflow** route will be added to sheet 2224-CG.

Paving & Grading

25. The end islands shall conform to the City standard island design, or variations of the standard design, while still conforming to the standards given in Section 2506 of Appendix A of the Zoning ordinance (i.e. 2' minor radius, 15' major radius, minimum 8' wide, 3' shorter than adjacent 19' stall). **Refer to 2224-CS. Parking Islands on will be modified to be 10' wide to comply with the landscape requirements.**

26. Revise the grading plan to show limits of grading south beyond end of sidewalk with maximum 4:1 (25%) slope. **25% slope will be added to sheet 2224-CG for the limits of grading.**

27. Provide signage indicating the end of sidewalk. **Refer to 2224-SS.**

28. Refer to City standard paving details for pavement cross sections. Any alternative pavement sections proposed must be consistent with the pavement mixes shown in standard details. **Standard city details will be added with the next submission.**

29. Refer to standard paving detail sheets for standard curb details. See comment above.

30. Provide top of curb/walk and pavement/gutter grades to indicate height of curb adjacent to parking stalls or drive areas. **Refer to sheet 2224-CG1.**

31. The proposed driveway width of 35 feet exceeds the standard commercial driveway width. A variance from the Design and Construction Standards for a driveway width within the allowable range shown in Figure IX.1 can be supported.

32. Detectable warning plates are required at locations of road crossings and other crossing locations of high traffic volume. Barrier-free ramps shall comply with current MDOT specifications for ADA Sidewalk Ramps. Provide the latest version of the MDOT standard detail for detectable surfaces. **Detail will be added to 2224 – CS1. Note E10 on 2224 – CS will reference this MDOT specs for ADA sidewalk ramps.**

33. Label specific ramp locations on the plans where detectable warning surface is to be installed. **Refer to sheet 2224-CS.**

34. Verify the slopes along the ingress/egress routing to the building from the barrier- free stalls comply with Michigan Barrier-Free regulations. Refer to sheet 2224-CG – for grading of barrier-free stalls. **Refer to sheet 2224-CS1 for dimensions of barrier-free stalls.**

Off-Site Easements

35. Any off-site easements anticipated must be executed by both parties prior to final approval of the plans. Drafts of the easement shall be submitted at the time of the Preliminary Site Plan submittal for review, and shall be approved by the City prior to final signatures.

a. A temporary grading easement is required from the property owner to the south.

If any off site easements are needed, they will be submitted at the time of the Preliminary Site Plan submittal for the city to review and approve.

The following must be submitted at the time of Preliminary Site Plan submittal:

36. A letter from either the applicant or the applicant's engineer highlighting the changes made to the plans addressing each of the comments listed above and indicating the revised sheets involved should be submitted with the Preliminary Site Plan.

The following must be submitted at the time of Final Site Plan submittal:

37. An itemized construction cost estimate must be submitted to the Community Development Department at the time of Final Site Plan submittal for the determination of plan review and construction inspection fees. This estimate should only include the civil site work and not any costs associated with construction of the building or any demolition work. The cost estimate must be itemized for each utility (water, sanitary, storm sewer), on-site paving, right-of- way paving (including proposed right-of-way), grading, and the storm water basin (basin construction, control structure, pretreatment structure and restoration).

38. A draft of the off-site temporary grading permit and associated exhibit(s) for review and approval by City of Novi Engineering and Legal staff.

39. Payment of legal fees (amount to be determined) to be held in escrow and refunded as determined at project close out.

The following must be submitted at the time of Stamping Set submittal:

40. A draft copy of the maintenance agreement for the storm water facilities, as outlined in the Storm Water Management Ordinance, must be submitted to the Community Development Department. Once the form of the agreement is approved, this agreement must be approved by City Council and shall be recorded in the office of the Oakland County Register of Deeds.

41. Executed copies of any required off-site easements must be submitted to the Community Development Department.

RE: JSP17-0063 - Speedway - Rebuild - PRO

The following must be addressed prior to construction:

42. A pre-construction meeting shall be required prior to any site work being started. Please contact Sarah Marchioni in the Community Development Department to setup a meeting (248-347-0430).

43. A City of Novi Grading Permit will be required prior to any grading on the site. This permit will be issued at the pre-construction meeting. There is no fee for this permit.

44. A Soil Erosion Control Permit must be obtained from the City of Novi. Contact Sarah Marchioni in the Community Development Department (248-347-0430) for forms and information.

45. A permit for work within the right-of-way of 14 Mile Rd. and Haggerty Rd. must be obtained from the City of Novi. The application is available from the City Engineering Division and should be filed at the time of Final Site Plan submittal. Please contact the Engineering Division at 248-347-0454 for further information.

46. A permit for work within the right-of-way of 14 Mile Rd. and Haggerty Rd. must be obtained from the Road Commission for Oakland County. Please contact the RCOC (248-858-4835) directly with any questions. The applicant must forward a copy of this permit to the City. Provide a note on the plans indicating all work within the right-of-way will be constructed in accordance with the Road Commission for Oakland County standards.

47. Construction Inspection Fees to be determined once the construction cost estimate is submitted must be paid prior to the pre-construction meeting.

48. Material certifications must be submitted to Spalding DeDecker for review prior to the construction of any utilities on the site. Contact Ted Meadows at 248-844- 5400 for more information.

49. A storm water performance guarantee, equal to 1.2 times the amount required to complete storm water management and facilities as specified in the Storm Water Management Ordinance, must be posted with Community Development.

50. A street sign financial guarantee in an amount to be determined (\$400 per traffic control sign proposed) must be posted with Community Development.



Build with confidence.

August 23, 2018

Mr. Rick Meader Novi Landscape Architect 45125 W. Ten Mile Road Novi, Michigan 48375 (248) 348-7100

RE: Speedway at 14 Mile & Haggerty JSP17-63 with PRO Rezoning 18.720

Dear Mr. Meader,

This letter is in response to your comment email dated August 16, 2018 for the above referenced project. We have prepared the following responses to the plan review comments listed below.

Deviations from Ordinance requirements:

1.	Comment:	Parking lot island at the south edge of parking is insufficiently wide (8 feet). This deviation is not supported by staff.
	Response:	Speedway will modify the island to be 10' wide. Based on conversations with Rick Meader on 8/21, only the East island will be modified due to having a tree in the island.
2.	Comment:	Insufficient total parking lot landscape area is provided (2456 sf is required, 1916sf is provided). This deviation is not supported by staff.
	Response:	Per conversations with Rick Meader on 8/21, This will be supported if the island was increased to 10' wide (see comment #1)
3.	Comment:	Many required parking lot perimeter trees are not proposed within 15 feet of the back of curb. This deviation is not supported by staff.
	Response:	Trees will be shifted to be within the 15' back of curb.
<u>Existin</u>	ng <u>Elements</u>	
1.	Comment:	Existing and proposed overhead and underground utilities, including hydrants. (LDM 2.e.(4)) Existing and proposed utilities are shown on landscape plans.
	Response:	Noted.



1.	Comment:	Existing Trees and Tree Protection (Sec 37 Woodland Protection, Preliminary Site Plan checklist #17 and LDM 2.3 (2)) All existing trees, tree removals and trees to be saved are shown on plans.
	Response:	Noted.
2.	Comment:	Tree protection fencing, and fencing details have been provided.
	Response:	Noted.
3.	Comment:	Four 36" trees are being removed so 16 replacement credits are required.
	Response:	Noted.

Landscaping Requirements: Adjacent to Public Rights-of-Way – Berm (Wall) & Buffer (Zoning Sec. 5.5.3.B.ii and iii)

1. Comment: Twenty-foot greenbelt and berms provided meet requirements.

Response: Noted.

2. Comment: 4 canopy or large evergreen trees are required per the ordinance and city clear vision zones for each frontage. 4 new trees are provided on each.

Response: Noted.

3. Comment: 7 subcanopy trees and 14 shrubs are required and are provided along each frontage. More than the required number of shrubs are provided along 14 Mile Road, unless some are being used to count toward the foundation landscaping. If that is the case, please quantify the area, show the SF on the plan and add it to the calculation.

Response: Noted.

Street Tree Requirements

1. Comment: Six trees are required along each road, or 9 subcanopy trees along Haggerty due to the overhead lines. See the landscape chart for detailed calculations.

Response: Noted.

2. *Comment:* The extra trees can be removed from the plan if desired.



Response: Trees will be removed to meet code.

Parking Lot Landscaping

- 1. Comment: 2456sf of interior landscape space is required, 1916sf is provided. The deficiency is a landscape deviation. Adding extra trees to compensate for the discrepancy is not an available option.
 - **Response:** Per conversations with Rick Meader on 8/21, This will be supported if the island was increased to 10' wide (see comment #1)
- 2. *Comment: Please see the landscape chart for detailed calculations.*

Response: Noted.

3. Comment: Interior parking lot trees cannot be double-counted as perimeter trees, and vice versa. Please use the attached image to help assign and add trees in order to meet the requirements and avoid having deviations. Please note, except in the case of the trees near the snow deposit areas, all parking lot trees need to be inside of or within 15 feet of the curb to count toward those requirements.

Response: Trees will be re-labeled based on recommendations.

Parking Lot Perimeter Landscaping

- 1. *Comment:* See above, and consult the landscape chart for detailed information.
 - Response: Noted.

Storm Basin Landscaping

1. *Comment:* All required detention basin landscaping is provided.

Response: Noted.

2. *Comment: Please make the seed mix more legible.*

Response: This will be updated to be more legible.

Transformer/Utility Box and Fire Hydrant Plantings (LDM 1.3 from 1-5 Zoning Sec. 5.5.3C.ii.d

1. Comment: Please use a taller plant than globe arborvitae or use a 36" min. height at



planting. The shrubs used should reach and maintain a height at least as tall as the utility box it is screening.

Response: A taller variety such as Arborvitea ' Bergmans' Gold will be selected to meet code.

Building Foundation Landscaping (Zoning Sec 5.5.3D)

- 1. *Comment:* Please label clearly as foundation landscaping areas to be counted toward that total.
 - **Response:** Each area is labeled currently as "Foundation Area 1, 2, etc.) Will label more clearly (darkening up the label?)
- 2. Comment: A landscape waiver is required for foundation areas not planted at the building foundation. This will be supported by staff if correct total area is provided. It appears that the area heavy in shrubs near 14 Mile could be counted to make up the difference.

Response: It appears we can add more landscape to the NE of the building meeting code.

Other Requirements

1. Comment: Plant list, Notations and Details (LDM 2.h and t.) All have been provided satisfactorily.

Response: Noted.

2. Comment: The detail sheet was not included with the set. Please include all details specified in the last review letter.

Response: Noted.

3. Comment: Cost estimates for Proposed Landscaping (LDM 2.t.) Cost estimates will be needed for Final Site Plans.

Response: Noted.

4. Comment: Irrigation (LDM 1.a.(1)(e) and 2.s) A system for providing water for plant establishment and long-term survival is required. This can be an irrigation system or use of xeriscaping or other drought-tolerant plants. If the latter is to use, a



description of how the plants will be watered to become established, and the species' watering requirements needs to be provided.

	Response:	Speedway will evaluate using an irrigation system.
5.	Comment:	Proposed topography. 2' contour minimum (LDM 2.e.(1)) Please show the greenbelt contours on the landscape plans.
	Response:	Will add contours on the Landscape plan.
6.	Comment:	Snow Deposit (LDM.2.q.) Snow deposit areas have been noted on the plans.
	Response:	Noted.
7.	Comment:	Corner Clearance (Zoning Sec 5.9) Required corner clearances are provided.
	Response:	Noted.

<u>Landscape Review</u> <u>Deviations from Ordinance Requirements</u>

1.	Comment:	Parking lot island at south entrance is insufficiently wide (8 feet). This deviation is not supported by staff.		
	Response:	This will be modified to be 10'.		
2.	Comment:	Insufficient total parking lot landscape area is provided (2456 sf is required, 1916sf is provided). This deviation is not supported by staff.		
	Response:	Per recent conversations staff will support if the item in #1 is addressed (10' wide island).		
3.	Comment:	Many required parking lot perimeter trees are not proposed within 15 feet of the back of curb. This deviation is not supported by staff.		
	Response:	These will be moved.		
Landscape Plan Requirements (LDM (2))				

1. Comment: Sealed by LA (LDM 2.g.), Requires original signature

Need for Final Site Plan



Response: Noted.

2. Comment: Existing plant material/Existing woodlands or wetlands (LDM 2.e.(2))

Gray dogwood is a shrub, not a tree, and can't be counted as a replacement tree. Please use tree species from the attached Woodland Tree Replacement Chart.

Response: A few Oak Species will be used which will be selected off of the Tree Replacement Chart.

3. Comment: Proposed grading. 2' contour minimum (LDM.2.e (1)) Provide proposed contours at 2' interval

Please show greenbelt berms on Landscape Plan.

Response: Will show contours.

General (Zoning Sec 5.5.3.C.ii)

- 1. *Comment:* Parking lot islands;
 - A minimum of 200 SF to qualify
 - Minimum of 200 sf/tree planted on an island
 - *6" curbs*
 - Islands minimum width 10' BOC to BOC

Please increase southern landscape island's width to at least 10' at back of curb by moving the northern curb north.

Response: This will be increased.

2. Comment: Plantings around Fire Hydrant (d) No plantings with matured height greater than 12' within 10 ft. of fire hydrants.

Trees should be placed at least 10 feet away from hydrants and all utility structures.

Response: Trees will be placed appropriately.

All categories:

1. Comment: C=A+B



Total square footage of landscaped islands 2456 + 0 = 2456 SF (required) 1877 SF (proposed)

Please correct calculations. Please add additional landscape area. Please increase the island widths to at least 10' at backs of curbs, and 200 sf per tree planted in an island.

Response: Islands will be 10' back of curb. Other requirements are supported by staff per discussions on 8/21.

2. *Comment:* D = C/200

Number of canopy trees required 2456/200 = 12 trees (required) 12 trees (proposed) Meets code: No, as shown, the plan is not correct but can be amended to meet rules.

- Extra trees cannot compensate for a lack of interior space. The shortage of space is a landscape deviation.
- Perimeter trees can't be double-counted with interior trees, only greenbelt canopy tree that area within 15' of the parking lot curb.
- Please use attached image to re-assign and add trees to meet requirement. Trees marked in green can count as interior trees.

Response: Trees will be modified to meet code matching marked up plan.

- 3. Comment: Perimeter Green space

 Canopy tree per 35 sf
 S44 sf/35 = 16 trees (required)
 trees (proposed)

 Meets code: no, as shown, the plan is not correct, but it can be amended to meet rules.
 - Perimeter trees can't be double-counted with interior trees, only greenbelt canopy trees that area within 15' of the parking lot curb.
 - Please use attached image to re-assign and add trees to meet requirement. Trees marked in pink can count as perimeter trees.

Response: Trees will be modified to meet code matching marked up plan.

<u>Berms:</u>



- All berms shall have a maximum slope of 33%. Gradual slopes are encouraged. Show 1 ft. contours.
- Berm should be located on lot line except in conflict with utilities.
- Berms should be constructed with 6" of top soil

1. *Comment: Slope, height and width*

Required

- Label contour lines
- Maximum 33%
- Min. 5 feet flat horizontal area Proposed: no Meet code: no
- See above.
- Berms must be constructed per requirements below and a typical cross section detail must be provided showing maximum slope, minimum height and minimum crest, as well as 6" deep top layer of topsoil and construction of loamy soils.
- **Response:** Detail will be on Landscape plan detail sheet.
- 2. *Comment: Type of ground cover*
 - Indicate groundcover on detail.

Response: Will add groundcover on plans.

ROW Landscape Requirements:

 Comment: Berm requirements (Zoning Sec 5.5.3.A (5)) Refer to ROW landscape screening requirements chart for corresponding requirements. Required: 3' greenbelt berms are proposed on grading plan Proposed: yes

Please copy berm contours to landscape plan.

Response: Will copy berm contours.

2. Comment: Canopy deciduous or large evergreen trees. (Notes (1) (10)) Parking: 1 tree per 75 lf; (300-35)/75 = 4 trees each road Required: Haggerty Rd: 4 trees 14 Mile Rd: 4 Trees Proposed: yes



- Please use the attached image to add and assign trees to meet all requirements.
- Trees marked in light blue can be greenbelt trees.

Response: Trees will be modified per attachment provided.

3. *Comment:* Sub-canopy deciduous trees and shrubs (Notes (2) (10))

- Parking: 1 tree per 40 lf and 2 shrubs per 40 lf
- (300-35)/40 = 7 trees each road
- 2*(300-35)/40 = 14 shrubs
- See above
- It appears that there are more shrubs than necessary, unless they are being used to fulfill building foundation requirements.
- Any excess shrubs may be removed from the plan if desired.

Response: Shrubs will be re-evaluated for removal.

4. Comment: Canopy deciduous trees in area between sidewalk and curb (Novi Street Tree List)

- Parking: 1 tree per 35 lf
- Haggerty Rd: (300-80)/35 = 6 trees or 9 subcanopy trees
- 14 Mile Road: (300-85)/35 = 6 trees
- Required: Haggerty Rd; 18 subcanopy

14 Mile Rd: 9 canopy trees

Proposed Yes

5.

Excess trees may be removed from the plan if desired.

Response: Trees will be removed as necessary.

Comment: Transformers/Utility boxes (LDM 1.e from 1 through 5)

- A minimum of 2ft. separation between box and the plants
- Ground cover below 4" is allowed up to pad.
- No plant materials within 8 ft. from the doors
- The shrubs used should reach and maintain a height at least as tall as the utility box it is screening.
- If the Little Giant Arborvitae is going to be kept, due to its slow growth rate it needs to be at least 30" tall at planting.

Response: A different variety of Arborvitae will be utilized.



Building Foundation Landscape Requirements (Sec 5.5.3.D)

- 1. Comment: Interior site landscaping SF
 - *Equals to entire perimeter of the building x 8 with a minimum width of 4 ft.*
 - May deduct widths of man doors from perimeter.
 - (288-39) lf x 8ft = 1992 sf
 - Required: 1916 sf

Proposed: No

Shrub borders along perimeter of parking can be counted toward foundation requirement but a landscape waiver to have the foundation landscape areas away from the building must be requested. Staff will support it.

Response: It appears additional landscape area can be added to the foundation.

- 2. Comment: Planting requirements (Sec. 5.5.3.E.iv)
 - Clusters shall cover 70-75% of the basin rim area
 - 10" to 14" tall grass along sides of basin
 - *Refer to wetland for basin mix*
 - Required: Yes Proposed: Yes
 - Please show the high-water line on Sheet LP2 and cluster the shrubs along that.
 - Please make seed mix list more legible. The rightmost 7 columns are not needed.

Response: High water line will be added / seed mix will be made more legible.

Landscape Notes, Details and general requirements

- 1. Comment: Irrigation plan (LDM 2.s.)
 - A fully automatic irrigation system and a method of draining is required with Final Site Plan

Need for final site plan

Response: Noted.

<u>Plant List (LDM 2.h) – Include all cost estimates</u>



Comment: Botanical and common names Refer to LDM Suggest plant list Proposed: Yes Meets code: Yes

- Please use a tree with a minimum 20' wide canopy instead of the Carpinus betula that is specified. It is a very narrow tree that doesn't get to 20' in width.
- Please use a tree from the Woodland Replacement chart in place of the Gray Dogwood for the replacement trees, as the latter is a shrub, not a tree.

Response: A different tree from the Woodland Replacement chart will be used.

 Comment: Cost estimate (LDM 2.t)
 For all new plantings, mulch and sod as listed on the plan Proposed: No Meets code: No

Need for Final Site Plans

Response: Noted.

Other Plant Material Requirements (LDM 3)

- 1. *Comment:*
- *Plant Sizes for ROW, Woodland replacement and others* (LDM 3.c)
- Canopy Deciduous shall be 3" and sub-canopy deciduous shall be 2.5" caliper. Refer to section for more details Proposed: Yes/No Meet code: Yes/No
 - *Right of way canopy trees (street trees) should be 3" cal. Subcanopy trees can be 2-2.5" cal.*
 - Please change the plant list for the deciduous trees to 3" to avoid confusion.

Response: See updated table to 3" cal.

2. Comment: Collected or Transplanted trees (LDM 3.f) Proposed: 2 trees are shown as being transplanted on site



- 2-year warranty will be required for all transplanted trees.
- If cost of transplanting trees is found to exceed the cost of new trees, new trees may be used, but please do not replace the pears with flowering pears as they are now prohibited species in Novi.

Response: Noted.

Comment:

Nonliving Durable Material: Mulch (LDM 4)

- Trees shall be mulched to 4" depth and shrubs, groundcovers to 3" depth
- Specify natural color, finely shredded hardwood bark mulch. Include in cost estimate.
- *Refer to section for additional information*

In General Note #9, please replace peat moss with compost.

Response: General note #9 will be modified.

Should you have any further questions or requests for additional information pertaining to this project review, please contact me at 317-846-6611.

Sincerely,

3.

Eine a Carter

Eric Carter, R.L.A. Project Manager, Commercial Development