CITY of NOVI CITY COUNCIL



Agenda Item M March 8, 2010

SUBJECT: Approval of City Code Amendment 10-125.23, to amend City of Novi City Code at Article V, "Wetlands and Watercourse Protection" of Chapter 12, "Drainage and Flood Damage Prevention", and adopt the updated Regulated Wetland and Watercourse Map. SECOND READING

SUBMITTING DEPARTMENT: Community Development Department - Planning

CITY MANAGER APPROVAL

BACKGROUND INFORMATION:

The Community Development Department has completed an update to the Regulated Wetland and Watercourse Map and Wetland Protection Ordinance. The City of Novi has had a long history of protecting natural resources through various ordinances, including the Wetland Protection Ordinance which was initially adopted in 1985. Throughout the years, this ordinance has allowed high quality developments to be constructed adjacent to and around the numerous watercourses and wetlands naturally existing through all areas of Novi.

The intent of the ordinance is to identify and protect wetlands and watercourses in the City. Wetlands and watercourses are considered indispensible and fragile natural resources, subject to floodwater capacity limitations, erosion, soil bearing capacity limitations and other hazards. The ordinance notes that, in their natural state, wetlands and watercourses provide many public benefits, such as the maintenance of water quality through nutrient cycling and sediment trapping, and flood and stormwater runoff control through temporary water storage, slow release and ground water recharge. The ordinance further notes that wetlands provide open space, passive recreation, fish and wildlife habitat, including habitat for migratory waterfowl and rare, threatened or endangered animal and plant species. The destruction and loss of wetlands and watercourses constitutes a distinct and immediate danger to the public's health, safety and general welfare.

Throughout the State, wetlands and watercourses have been lost or impaired by draining, dredging, filling, excavating, building, pollution, and by other acts that are inconsistent with the natural uses of such areas. Remaining wetlands are in jeopardy of being despoiled or impaired. It has been the policy of the City of Novi to prevent further net loss of wetlands that are:

- Contiguous to a lake, pond, river or stream
- Two acres in size or greater, or
- Less than two acres in size, but deemed essential to the preservation of the natural resources of the city.

The ordinance further provides standards and procedures for the review of proposed activities in wetlands and watercourses, and provides for the issuance of wetland use permits for approved activities. The ordinance requires coordination with other applicable ordinances, statutes and regulations (including the State's wetland regulations), and establishes penalties for violation of the ordinance.

The success of the ordinance can be seen not only in the attached updated map that shows the continued preservation of wetlands throughout the developed areas of Novi, but through the continued relationship the City's staff and consultants have with the State's employees who are also involved in wetlands regulations. Many times, the State will defer to the City's regulations and review procedures, as a level of trust has been established over the years, thereby allowing

the State to expend attention to other areas. Developers, who are sometimes initially wary of the City's regulations, have indicated after a development is completed, that the preservation and enhancement of natural wetlands and watercourses have made private developments more attractive to residents, employees and business owners.

We have also heard that the continued preservation of wetlands and natural resources have made Novi unique among developing communities. Last Fall, Novi was presented as the first recipient with the Oak Land Award from Oakland County. Novi was recognized for its ability to blend natural and built environments and for having made outstanding contributions and demonstrated successful efforts toward the planning, promotion, design, development or support of Green Infrastructure in Oakland County.

The mapping was last updated in 2001. This year's update process sought to identify wetland areas that have been altered or relocated, as well as to include any new areas of developing wetlands or constructed wetland mitigation projects. The mapping is used as a guideline for all development within the City, with the goal of protecting, conserving and preserving valuable environmental resources. Any applicant proposing development or alteration on a wetland site is required to provide a wetland delineation completed by a qualified environmental professional. This site specific delineation serves as the basis for all planning, design and engineering.

For the <u>map</u> update, Staff reviewed all areas of the City through use of Geographic Information Systems maps and an overlay of the City's most recent aerial photo information. Oakland County soils maps and federal floodplain maps were reviewed for pertinent information. All potential wetland areas were delineated and documented on a working copy of the map. The working map was then field verified throughout the City by Dr. John Freeland of Environmental Consulting and Technologies (ECT), and David Beschke, City of Novi Landscape Architect. Specific areas of concern raised by property owners and developers were field reviewed. One specific mapping question was recently reviewed; please see attached correspondence. Any necessary corrections or clarifications were completed on the draft final proposed map, as attached.

The existing Wetland Protection <u>Ordinance</u> has proven to be a solid document for the protection, conservation and management of wetland areas. Only minor alterations have been proposed in order to update terminology and bring the ordinance up to date. Recently, the State of Michigan introduced revisions to the State of Michigan's P.A. 451 of 1994, Natural Resources and Environmental Protection Act, (P.A. 451) Parts 301 (Lakes and Streams) and 303 (Wetland Protection), as amended. These changes to the State legislation were reviewed by city staff and the city's environmental consultant and were found to have no significant ramifications to the City's Wetland and Watercourse Map or Wetland Protection Ordinance. A letter of opinion in regard to the new State legislation by ECT, the City's environmental consultants is attached.

The proposed updated Regulated Wetland and Watercourse Map and Ordinance were displayed in the Civic Center Lobby and were exhibited at Fall for Novi. The map and ordinance information has been on the City of Novi website since August, 2009. A press release describing the intent, process and final recommendations was published and public comments were encouraged. The Planning Commission held a public hearing and has forwarded a <u>favorable recommendation</u> to the City Council for the approval and adoption of the updated Regulated Wetland and Watercourse Map and Article V - Wetland Protection Ordinance.

City Council <u>approved</u> the first reading of the request on February 22, 2010. Relevant meeting minutes are attached.

STAFF RECOMMENDATION: Approval of City Code Amendment 10-125.22, to amend City of Novi City Code at Article V, "Wetlands and Watercourse Protection" of Chapter 12, "Drainage and Flood Damage Prevention", and adopt the updated Regulated Wetland and Watercourse Map. **SECOND READING**

	1 2 Y N		1 2 Y N
Mayor Landry		Council Member Margolis	
Mayor Pro-Tem Gatt		Council Member Mutch	
Council Member Crawford		Council Member Staudt	
Council Member Fischer			

EXCERPT FROM CITY COUNCIL DRAFT MINUTES FEBRUARY 22, 2010

EXCERPT FROM DRAFT MINUTES

REGULAR MEETING OF THE COUNCIL OF THE CITY OF NOVI MONDAY – FEBRUARY 22, 2010 AT 7:00 P.M. COUNCIL CHAMBERS - NOVI CIVIC CENTER - 45175 W. TEN MILE ROAD

ROLL CALL: Mayor Landry, Mayor Pro Tem Gatt, Council Members Crawford, Fischer, Margolis, Mutch, Staudt

MATTERS FOR COUNCIL ACTION – Part I

1. Consideration of City Code Amendment 09-125.22, to amend City of Novi City Code at Article V, "Wetlands and Watercourse Protection" of Chapter 12, "Drainage and Flood Damage Prevention", and adopt the updated Regulated Wetland and Watercourse Map. First Reading

Mr. Pearson said there were positive recommendations from the Planning Commission and staff and it would get the City in comport with new State regulations.

CM-10-02-024 Moved by Margolis, seconded by Crawford; CARRIED UNANIMOUSLY: To approve City Code Amendment 09-125.22, to amend City of Novi City Code at Article V, "Wetlands and Watercourse Protection" of Chapter 12, "Drainage and Flood Damage Prevention", and adopt the updated Regulated Wetland and Watercourse Map. First Reading

DISCUSSION

Member Mutch said the change to the MDEQ to MDNRE was not reflected in the language of the ordinance and asked if it would be addressed in the Second Reading. He was told it would be.

Roll call vote on CM-10-02-024

Yeas: Fischer, Margolis, Mutch, Staudt, Landry, Gatt, Crawford Nays: None

LETTER FROM ECT REGARDING RECENT CHANGES TO STATE LAW

N. March & Stre

In the trace of the second seco

สีสตรีสีวิตรีแหล่งสาวที่สาวสีสสาว

HILL WE FALLER AND A MER



Environmental Consulting & Technology, Inc.

January 27, 2010

Ms. Barbara McBeth Deputy Director of Community Development City of Novi 45175 West Ten Mile Road Novi, MI 48375

Re: P.A. 120 of 2009, Enrolled Senate Bill No. 785 and Its Impact on the Novi Wetland and Watercourse Ordinance

Dear Ms. McBeth:

At the City of Novi's (City) request, Environmental Consulting & Technology, Inc. (ECT) has been assisting the City with an update of its Wetland and Watercourse Ordinance (Ordinance), which has included both an update of the City's Regulated Wetland Map and minor revisions to the Ordinance text. As you know, the City's local wetland ordinance is authorized under the State of Michigan's P.A. 451 of 1994, Natural Resources and Environmental Protection Act, (P.A. 451) Parts 301 (Lakes and Streams) and 303 (Wetland Protection), as amended. The Michigan legislature enacted P.A. 120, Enrolled Senate Bill 785, effective October 15, 2009, which appears to significantly amend P.A. 451. This letter presents ECT's assessment of the impacts of P.A. 120 on wetland regulation according to Novi's Ordinance. As the City's Wetland Consultant, our assessment is based on our understanding of P.A. 120 from on operational perspective as wetland scientists and is not intended as legal advice.

Key Points from P.A. 120

- 1. <u>State Wetland Regulatory Criteria</u>: there appears to be no change in the criteria used to regulate wetlands in Michigan. Wetlands are regulated if they are "contiguous to the Great Lakes, or Lake St. Clair, an inland lake or pond, or a river or a stream." Wetlands are regulated if they are non-contiguous but are more than five acres in size. Wetlands are regulated if they are non-contiguous, five acres or less in size "if the department determines that protection of the area is essential to the preservation of the natural resources of the state from pollution, impairment, or destruction and the department has so notified the owner." Under the City Ordinance, all state-regulated wetlands are automatically regulated and other smaller, non-contiguous wetlands not otherwise regulated by the state may be regulated in Novi according to the wetland "essentiality criteria" found in the Ordinance. Nothing in P.A. 120 appears to change these criteria.
- Wetland Delineation Methodology: A significant change contained in P.A. 120 pertains to technical methodology for doing wetland delineations. "The department and local units of government shall apply the technical wetland delineation standards set forth in the United States Army Corps of Engineers January 1987 wetland delineation manual, technical report Y-87-1 (1987 Manual), and appropriate regional United States Army Corps of Engineers supplements, in identifying wetland boundaries under this part, including, but not limited to,

2200 Commonwealth Boulevard, Suite 300 Ann Arbor, Mi 48105

> (734) 769-3004 FAX (734) 769-3164

Review of P.A. 120 Amendments to Parts 301 and 303, P.A. 451 (NREPA), 1994 January 27, 2010 Page 2

section 30307." These two (2) documents replace the Michigan Department of Environmental Quality's 2001 Wetland Delineation Procedures Manual (MDEQ Manual).

Technical Report Y-87-1 was prepared over twenty years ago. Since then, the U.S. Army Corps of Engineers has issued an "Interim Regional Supplement to Corps of Engineers Wetland Delineation Manual: Midwest Region, September 2008" (ERDC/EL TR-08-27) (Corps Supplement). The Corps Supplement contains numerous technical updates regarding field parameters used to delineate wetlands. It reflects, to some extent, over twenty years of scientific advancement in wetland science since publication of the 1987 Manual.

There are procedures in the 1987 Manual that would tend to exclude some wetlands previously delineated under the old MDEQ Manual, and the Corps Supplement contains new technical criteria that, when used, may result in areas meeting wetland criteria that wouldn't have under the old MDEQ Manual. Without detailed field delineation of individual wetlands, ECT is not prepared to predict whether or not the new wetland delineation rules will result in more or less regulated wetland area in the City. The adding and subtracting influences of the new wetland delineation rules may essentially balance.

 <u>Wetland Mitigation Banks</u>: P.A. 120 favors assisting local units of government with wetland mitigation banking. ECT believes this was done in an effort to expedite wetland permits in cases where compensatory wetland mitigation is required and options for potential mitigation sites are limited.

P.A. 120 says, "(t)he department shall implement a pilot program for assisting local units of government and partnering individuals or entities in the development of wetland mitigation banks. This assistance shall include, but not be limited to, supplying maps of potential wetland restoration areas for site selection, reviewing potential sites for mitigation banks, and, if the mitigation bank sponsor is a county with a population of 500,000 or more, expediting review of conceptual design plans. Within 180 days after the effective date of the amendatory act that added this section, the director shall designate 2 counties with a population of 500,000 or more. Those counties, or municipalities and partnering individuals or entities in those counties, are eligible to participate in the pilot program. A proposed designation under this subsection shall be posted on the department's website for at least 21 days before the designation is made, for public review and comment."

The City Ordinance requires that wetland mitigation for projects in Novi be mitigated in Novi. The development of a mitigation bank would not appear to offer an option for Novi developers, under the current Ordinance, unless the bank was located within the City limits.

4. <u>Pilot Program</u>: "The department shall implement a pilot program to facilitate the role of local units of government, conservation districts, nonprofit organizations, and wetland professionals in assisting persons seeking such assistance with completing permit applications, avoiding and minimizing impacts from a proposed project, using best management practices in a proposed project, and otherwise complying with this part. The goals of the pilot program include increasing the efficiency of the permitting process through better utilization of all available resources, including department staff, while protecting the wetland of this state. The pilot program shall not affect the department's authority to make



regulatory decisions in any way." This appears to be authorization to form a committee to look into ways to make the wetland program more efficient. Until the program puts forth a set of actionable recommendations, it's not clear how the Pilot Program would affect the City.

5. <u>Unreasonable Cost of Feasible and Prudent Alternative</u>. The City Ordinance states, in part, "A permit shall be issued if... (a) feasible and prudent alternative does not exist." The City Ordinance does not reference cost in judging what is or is not a feasible and prudent alternative. According to P.A. 120, "An alternative that entails higher costs... is not feasible and prudent if those higher costs are unreasonable..."

The change calls for the department to consider the increased cost of the alternative in relation to the overall cost of the project and whether or not the costs are atypical for that type of project. Although ECT has no reason to believe the City is required to adopt this change, it appears to be an available option.

6. <u>Contracts with Local Governments and Others</u>: "The department may enter into an agreement to make contracts with the federal government, other state agencies, local units of government, private agencies, or persons for the purposes of making studies for the efficient preservation, management, protection, and use of wetland resources. A study shall be available as a public record for distribution at cost as provided in section 4 of the freedom of information act, 1976 PA 442, MCL 15.234."

This is a notable item that may lead to mutually beneficial agreements between the City and the state.

7. Local Wetland Maps: Regarding local ordinances, wetland inventory maps are required. The City has recently updated its map to update the wetland changes that have occurred due to development over the past several years. The statement, "A wetland inventory map does not create any legally enforceable presumptions regarding whether property that is or is not included on the inventory map is or is not a wetland" appears in the state's wetland regulation, as well as in the City Ordinance. It is important for users of the Novi Wetland Map to understand that it does not substitute for a field wetland delineation.

Conclusion and Recommendations

There are many textual changes in P.A. 120 that amend P.A. 451 Natural Resources and Environmental Protection Act and Parts 301 (Lakes and Streams) and Part 303 (Wetland Protection). While some, as listed above, appear significant, many of the changes appear subtle, for example, the replacement of the term "impacts" with the term "effects," which may be important in some contexts, but do not seem to affect the City Ordinance, in our opinion. To understand the full ramification of the amending legislation, ECT recommends P.A. 120 be reviewed by the City's attorney.

On October 8, 2009, Governor Granholm issued Executive Order 2009-45, which eliminated the Departments of Environmental Quality (MDEQ) and Natural Resources (MDNR), and created the Department of Natural Resources and Environment (DNRE). Although we have tried to capture the significant rule changes found in P.A. 120 that the City needs to know as it goes forward with an



Review of P.A. 120 Amendments to Parts 301 and 303, P.A. 451 (NREPA), 1994 January 27, 2010 Page 4

updated wetland ordinance and inventory map, there may be future need to revisit this topic to clarify the changes in state regulations as administered by the newly created DNRE. We recommend that the City keep apprised of statements coming out of the DNRE as they relate to the City's Wetland Ordinance and be prepared to make amendments, as necessary.

If you have any questions regarding the contents of this letter, please contact us.

Respectfully,

ENVIRONMENTAL CONSULTING & TECHNOLOGY, INC.

John A. Freeland, Ph.D., PWS Environmental Scientist



STRIKE-THROUGH VERSION OF MODIFIED ORDINANCE LANGUAGE

11 11 12 12 12

的现在分词的名词复数

本常時間点1年

STATE OF MICHIGAN

COUNTY OF OAKLAND

CITY OF NOVI

ORDINANCE NO. 10-125.23

AN ORDINANCE TO AMEND ARTICLE V. AND "WETLANDS WATERCOURSE **PROTECTION" OF CHAPTER 12, "DRAINAGE** AND FLOOD DAMAGE PREVENTION" OF THE **CITY OF NOVI CODE, TO INCLUDE REFERENCES** DEPARTMENT TO THE OF NATURAL **RESOURCES AND ENVIRONMENT (DNRE); TO** CHANGE **CERTAIN** REQUIREMENTS FOR WETLAND MAPPING AND CLARIFY WHAT IS **INCLUDED THEREON; TO REVISE REFERENCES** TO THE COMMUNITY DEVELOPMENT DEPARTMENT; TO PROVIDE NEW SUBSTANTIVE **REGULATIONS CONCERNING REQUIREMENTS** FOR **WETLANDS** AND WATERCOURSE **PROTECTION WITHIN AND THROUGHOUT THE** COMMUNITY; AND TO ADOPT AN UPDATED **REGULATED WETLAND AND WATERCOURSE** MAP.

THE CITY OF NOVI ORDAINS:

PART I

That Article V, "Wetlands and Watercourse Protection" of Chapter 12, "Drainage and Flood Damage Prevention," Division 1, "Generally," Section 12-152, "Definitions," "Department of Environmental Quality" and "Wetland Inventory Map," shall be amended to read as follows:

Sec. 12-152. Definitions.

The following words, terms and phrases, when used in this article, shall have the meanings ascribed to them in this section, except where the context clearly indicates a different meaning:

* * *

Department of environmental quality Department of Natural Resources and Environment (or MDEQ)(or DNRE) means the Michigan Department of Environmental QualityDepartment of Natural Resources and Environment created by Executive Reorganization Order No. 1995-16, MCL 324.99903; as the transferee of certain statutory authority, powers, duties, functions and responsibilities of the former Michigan Department of Natural Resources.

* * *

Wetland inventory map <u>Regulated Wetland and Watercourse Map</u> means that map completed by the city pursuant to section 12-156 of this Code. **Cross references:** Definitions and rules of construction generally, § 1-2.

<u>PART II</u>

That Article V, "Wetlands and Watercourse Protection" of Chapter 12, "Drainage and Flood Damage Prevention," Division 1, "Generally," Section 12-153, "Notice to Department of Environmental Quality," shall be amended to read as follows:

Sec. 12-153. Notice to department of environmental qualityDepartment of Natural Resources and Environment.

The city shall notify the state department of environmental quality <u>Department of Natural</u> <u>Resources and Environment</u> -of the adoption of this article. The city shall coordinate the processing of permit applications with the <u>department of environmental quality</u> <u>Department of Natural Resources and Environment</u>, as required by Section 30307 of the Natural Resources and Environmental Protection Act, MCL 324.30307, as amended.

PART III

That Article V, "Wetlands and Watercourse Protection" of Chapter 12, "Drainage and Flood Damage Prevention," Division 1, "Generally," Section 12-154, "Interpretation, Application," shall be amended to read as follows:

Sec. 12-154. Interpretation, application.

In the interpretation and application, the provisions of this article shall be held to be minimum requirements adopted for the promotion of the public health, morals, safety, comfort, convenience or general welfare. It is not intended by this article to repeal, abrogate, annul or in any way impair or interfere with any existing provisions of law or ordinance, or with any rules, regulations or permits previously adopted or issued or which shall be adopted or issued pursuant to the law relating to activities within watercourses or wetland areas; provided, however, that where this article imposes a greater restriction than is required by an existing ordinance or rules, regulations or permits, the provisions of this article shall control.

2

The city, its officials, agents and employees may utilize the rules and regulations adopted by the department of environmental qualityDepartment of Natural Resources and <u>Environment</u> or its predecessor department of natural resources pursuant to Section 30319 of the Natural Resources and Environmental Protection Act, MCL 324.30319, as amended, or the predecessor Goemaere-Anderson Wetland Protection Act, 1979 PA 203, as amended.

PART IV

That Article V, "Wetlands and Watercourse Protection" of Chapter 12, "Drainage and Flood Damage Prevention," Division 1, "Generally," Section 12-155, "Violations," shall be amended to read as follows:

Sec. 12-155. Violations.

- (a) *Penalties.* Any person, firm or corporation determined to have been in violation of the provisions of this article shall be responsible for a municipal civil infraction and subject to the provisions of section 1-11 of this Code.
- (b) Declared nuisance. Any use or activity in violation of the terms of this article is hereby declared to be a nuisance per se, and may be abated by order of any court of competent jurisdiction. The city <u>eounselcouncil</u>, in additional to other remedies, including those provided in subsection (c) of this section, may institute any appropriate action or proceeding to prevent, abate or restrain the violation. All costs, fees and expenses in accordance in connection with such action shall be assessed as damages against the violation.
- (c) *Power of city to order restoration.* In the event of a violation, the city shall have the power to order complete restoration of the wetland area involved by the person or agent responsible for the violation. If such responsible person or agent does not complete such restoration within the time specified in the order (not to exceed eighteen (18) months), the city shall have the authority to restore the affected wetlands to the prior condition wherever possible and the person or agent responsible for the original violation shall be held liable to the city for the cost of restoration.
- (d) *Liability of violator*. Any person violating the provisions of this article shall become liable to the city for any expense or loss or damage occasioned by the city by reason of such violation.

PART V

That Article V, "Wetlands and Watercourse Protection" of Chapter 12, "Drainage and Flood Damage Prevention," Division 1, "Generally," Section 12-156, "Regulated Wetland and Watercourse Map," shall be amended as follows:

Sec. 12-156. Wetland inventory map. Regulated Wetland and Watercourse Map

- (a) The city shall, no later than June 18, 1994, complete and make available to the public at a reasonable cost an inventory of all wetland within the City of Novi. The city may utilize as such inventory map the official wetland and watercourse map adopted and revised pursuant to Ordinance No. 85-119.
- (b) A draft of the inventory map shall be made available to the public and an opportunity provided by public notice for comment regarding the inventory map prior to finalization of the inventory map. The city shall respond in writing to written comments regarding the proposed inventory map.
- (c) Upon completion of the inventory map, or any subsequent amendment, the city shall notify each record owner of property on the property tax roll of the city that the inventory map exists or has been amended, where the map may be reviewed, that the owner's property may be designated as a wetland on the inventory map, and that the city has an ordinance regulating wetland. The notice shall also inform the property owner that the inventory map does not necessarily include all of the wetlands within the city that may be subject to the wetland ordinance. The notice may be given by including the required information with the annual notice of the property owner's property tax assessment. In the event that the Regulated Wetland and Watercourse map is wholly revised, notice may be given through public announcement in the local newspaper.
- (d) The completion of the wetland inventory map does not create any legally enforceable presumptions regarding whether property that is or is not included on the inventory map is or is not in fact a wetland.
- (e) Navigable waterways or those bodies of water regulated by the Michigan Department of Environmental QualityDepartment of Natural Resources and Environment shall remain under the jurisdiction of the State of Michigan.

PART VI

That Article V, "Wetlands and Watercourse Protection" of Chapter 12, "Drainage and Flood Damage Prevention," Division 2, "Use Permit," Section 12-171, "Required," shall be amended to read as follows:

Sec. 12-171. Required.

- (a) [Unchanged]
- (b) The prohibition of subsection (a) of this section notwithstanding, the following activities are permitted in watercourse and wetland areas without a use permit, subject to all other laws of this state and the owner's regulation:
 - (1)-(18) [Unchanged]
 - (19) Activities within stormwater control or sedimentation basins necessary for the continued maintenance of the basin or built stormwater control structures.

<u>PART VII</u>

That Article V, "Wetlands and Watercourse Protection" of Chapter 12, "Drainage and Flood Damage Prevention," Division 2, "Use Permit," Section 12-172, "Contents of Application, Site Plan, Map, Fee," shall be amended to read as follows:

Sec. 12-172. Contents of application, site plan, map, fee.

- (a) A use permit applicant shall submit the following materials to the planning department:
 - (1) A use permit application, completed in full, on an application form prescribed by the city. Such form shall correspond to any application form promulgated by the department of environmental qualityDepartment of <u>Natural Resources and Environment</u> or its predecessor department of natural resources, for local ordinances pursuant to Section 30307 of the Natural Resources and Environmental Protection Act, MCL 324.30307, or the predecessor Goemaere-Anderson Wetland Protection Act, 1979 PA 203, as amended;
 - (2) A use permit application fee, in an amount set by resolution of the council, for the costs of reviews, inspections and administration of wetland use permits;
 - (3) A wetland plan; and
 - (4) Whenever the removal of material, placement of fill material or grading is proposed, a topographic map-<u>; and</u>
 - (5) A list of all federal, state, county or other local government permits or approvals required for the proposed activity, including those already the subject of approvals or denials. For those the subject of a denial, the reasons for the denial shall be provided. Copies of approved permits shall be attached.
- (b) Use permit applications shall include the following information:
 - (1)-(3) [unchanged];
 - (4) A detailed description and statement of purpose of the proposed activity-;
 - (5) The amount and type of material to be removed or deposited $\frac{1}{2}$:
 - (6) [unchanged];
 - (7) Where the applicant proposes an activity in a noncontiguous wetland of less than two (2) acres, the -applicant shall have an opportunity to submit data for the purposes of making the determination whether the wetland is essential to the preservation of the natural resources of the city. The applicant may make an election and response relative to each noncontiguous wetland less than two (2) acres, as follows:
 - a. In lieu of having the municipality or its consultant proceed with the analysis and determination, the applicant may acknowledge that one (1) or more of the criteria in subparts 12-174(b)(1)--(10) exist on the wetland in question, including a specification of the one (1) or more criteria which do exist; or
 - b. An election to have the municipality or its consultant proceed with the analysis on whether each of the criteria in subparts 12-174(b)(1)-(10) exist or do not exist in the wetland in question,

including specific reasons for the conclusion with respect to each eriterium. criterion.

- (c) [unchanged]
- (d) Topographic maps shall be prepared by a registered land surveyor or civil engineer to a scale of not less than 1:360 (one (1) inch equals thirty (30) feet) and shall contain:
 - (1) (9) [unchanged]
- (e) [unchanged]
- (f) [unchanged]

PART VIII

That Article V, "Wetlands and Watercourse Protection" of Chapter 12, "Drainage and Flood Damage Prevention," Division 2, "Use Permit," Section 12-173, "Review of Applications," shall be amended to read as follows:

Sec. 12-173. Review of applications.

- (a) The city administration or its designees shall review the submitted use permit application to ensure that all required information has been provided. Upon receipt, the city shall forward a copy of each application to the department of environmental quality. _At the request of the applicant or the city, an administrative review meeting may be held to review the proposed activity in light of the purpose and review standards of this article. The city administration or its designees shall, after review of the proposed activity, submit a report and recommendations as to the propriety of the proposed use under the review standards of section 12-174.
- (b) The granting or denying of use permit applications shall be by the following departments or bodies. The granting or denying of all use permits shall be governed by the standards contained in section 12-174.
 - (1) Residential minor use permit. The granting or denying of residential minor use permits shall be the responsibility of the department of building and safety. Community Development Department. A residential minor use permit is a permit for activity on property used for a single one-family residence. Provided, that if the activity for which a residential use permit is sought exceeds the limits contained within subpart 12-173(b)(2)a., the permit shall be submitted to the planning commission.
 - (2) Nonresidential minor use permit. The granting or denying of nonresidential minor use permits shall be the responsibility of the department of planning and community development. Community Development Department. A nonresidential minor use permit is a permit for activities consisting of no more than one (1) of the following activities which have a minimal environmental effect:
 - a. f. [unchanged]
 - (3) Determination of essentiality. In a procedure separate from those otherwise described in this subsection, an applicant may seek a

determination of whether a wetland is essential or nonessential under the criteria set forth in subsection 12-174(b).

- a. *Application*. An applicant shall submit the following materials to the planning department <u>Community Development Department</u>:
 - (i) An essentiality determination application, completed in full, on an application form prescribed by the city.
 - (ii) The name, address and telephone number of the applicant, owner, if different than the applicant, and the applicant's agent.
 - (iii) The wetland(s) location including, as applicable, the street, road or highway, section number, name of subdivision, and name of any watercourse within the subject property.
 - (iv) Location and dimensions of all boundary lines for the affected property. The graphic scale, north arrow and date shall be shown.
 - (v) Upon filing of the application, the applicant shall have the subject wetland boundary lines flagged or staked.
- b. and c. [unchanged]
- (4) [unchanged]
- (c) Prior to a determination by the planning commission on a use permit application, or recommendation by the planning commission to the city council on a use permit application, notice of the application and the date, time and location of a planning commission meeting at which the application will be considered shall be published in a paper of general circulation within the city. A copy of the notice shall be mailed to those persons to whom real property adjacent to the proposed activity is assessed. Prior to a determination on a minor use permit application by the department of building and safety or the department of planning and community development department, a notice of the pending application shall be mailed to those persons to whom real property adjacent to the proposed activity is assessed. The notice shall indicate a date prior to which written comments regarding the application may be submitted to said department.
- (d) A use permit application shall be approved, denied or modified within ninety (90) days of its receipt, unless the ninety-day period is extended pursuant to subpart 12-172(b)(6). Whenever a use permit is denied, the reasons for denial shall be transmitted in writing to the applicant. The failure to provide complete information with a permit application may be reason for denial. The city shall notify the Michigan Department of Environmental Quality of its decision.
- (e) Whenever a use permit application is granted, the body or department granting the permit shall:
 - (1) Impose such conditions on the manner and extent of the proposed activity or use as are necessary to ensure that the intent of this article is carried out and that the activity or use will be conducted in such a manner as will cause the least possible damage, encroachment, or interference with natural resources and natural processes within the watercourse and/or wetland area.

7

a. -c. [unchanged];

- d. A condition to every permit shall be that the activity is conducted in accordance with all applicable laws and ordinances, and in accordance with the Guidebook of Best Management Practices for Michigan Watersheds, promulgated by the Michigan Department of Natural Resources Surface Water Quality Division, as the same may be amended by the department of environmental quality Department of Natural Resources and Environment.
- [unchanged] (2) and (3)(4)When the use permit application is granted by the department of building and safety-Community_Development Department, send written notice of the granting of the permit to all persons who have submitted written
- comments on the application to the department. When a use permit application is approved, the permit shall not be issued until ten (f) (10) calendar days following the date of the department, commission or council approval. The applicant may request an appeal of the decision to deny a use permit to the council. A request for appeal must be filed within ten (10) calendar days following the grant or denial. If an appeal is requested during such ten-day period, the issuance of any permit shall be suspended pending the outcome of the appeal. The council, upon review, may reverse, affirm or modify the determination and/or permit issued. In addition to the ten-day appeal period provided above, when a use permit application is approved, the permit shall only be issued upon a determination that all other requirements of ordinance and law have been met relative to the proposed activity, including but not limited to site plan, plat or other land use approval, and including issuance of a permit by the department of environmental qualityDepartment of Natural Resources and Environment. If a permit granted by the department of environmental quality Department of Natural Resources and Environment allows activities not allowed by the use permit granted under this article, the restrictions of the permit granted under this article shall govern. If a permit granted by the department of environmental qualityDepartment of Natural Resources and Environment imposes additional restrictions upon the activities, such restrictions shall be conditions of the permit granted under this article.
- [unchanged]. (g)

PART IX

That Article V, "Wetlands and Watercourse Protection" of Chapter 12, "Drainage and Flood Damage Prevention," Division 2, "Use Permit," Section 12-176, "Mitigation," shall be amended to read as follows:

Sec. 12-176. Mitigation.

(a) In those cases where an activity results in the impairment or destruction of wetland areas of one-quarter (1/4) acre or greater that are determined to be: (1) essential under subsection 12-174(b); (2) two (2) acres in size or greater; or (3) contiguous to a lake, pond, river or stream, mitigation shall be required, and the applicant shall submit for approval a mitigation plan which provides for the establishment of replacement wetlands at a ratio of 1:1 through 2:1 times the area of the natural wetland impaired or destroyed. The replacement ratio shall be determined using the criteria set forth in subsection (b), below. Where an activity results in the impairment or destruction of wetland areas of less than one-quarter acre that are determined to be essential under subsection 12-174(b), are two (2) acres in size or greater or are contiguous to a lake, pond, river or stream, additional planting or other environmental enhancement shall be required on-site within the wetlands or wetland and watercourse setback where the same can be done within the wetland and without disturbing further areas of the site. Mitigation shall be provided on-site where practical and beneficial to the wetland resources. If on-site mitigation is not practical and beneficial, mitigation in the immediate vicinity, within the same watershed, may be considered. Mitigation at other locations within the city will only be considered when the above options are impractical. A mitigation plan shall include the following:

- (1)-(4) [unchanged]
- (5) Gross <u>Cross</u> sections of critical areas.

(6) - (10) [unchanged]

- (b) (e) [unchanged]
- (f) A condition of every permit shall be the completion of mitigation prior to the granting of a temporary certificate of occupancy, unless seasonal conditions precludes work within such time period. In such cases, a report regarding the status of such mitigation work shall be provided to the body approving the permit, and mitigation shall be completed within six (6) months of the granting of such temporary certificate of occupancy. In any case, completion shall be a condition to the granting of a final certificate of occupancy. In the case of a plat, mitigation shall be completed within one (1) year of final plat approval. As to all permits, actual construction of the replacement wetland shall be conducted prior to, or concurrently with, the rough grading of the permitted activity area.

PART X

<u>Savings Clause</u>. That the amendment of the Novi Code of Ordinances set forth in this Ordinance does not affect or impair any act done, offense committed, or right accruing, accrued, or acquired or liability, penalty, forfeiture or punishment, pending or incurred prior to the amendment of the Novi Code of Ordinances set forth in this Ordinance.

PART XI

<u>Severability</u>. That should any section, subdivision, clause, or phrase of this Ordinance be declared by the courts to be invalid, the validity of the Ordinance as a whole, or in part, shall not be affected other than the part invalidated.

PART XII

<u>Repealer</u>. All other Ordinances or parts of Ordinances in conflict herewith are hereby repealed only to the extent necessary to give this Ordinance full force and effect.

PART XIII

Effective Date: Publication. That the provisions of this Ordinance shall become effective fifteen (15) days after its adoption and shall be published within 15 days of its adoption by publication of a brief notice in a newspaper circulated in the City, stating the date of enactment and the effective date of the ordinance, a brief statement as to the subject matter of this Ordinance and such other facts as the Clerk shall deem pertinent, and that a copy of the Ordinance is available for public use and inspection at the office of the City Clerk.

CERTIFICATION

It is hereby certified that the foregoing Ordinance was adopted by the Novi City Council, Oakland County, Michigan, at a meeting of the Council duly called and held on the _____ day of _____, 2010.

CITY OF NOVI

By:_____

Maryanne Cornelius, City Clerk

ADOPTED:

EFFECTIVE:

PUBLISHED:

1386038

CLEAN VERSION OF MODIFIED ORDINANCE LANGUAGE

STATE OF MICHIGAN

COUNTY OF OAKLAND

CITY OF NOVI

ORDINANCE NO. 10-125.23

TO AMEND ARTICLE AN ORDINANCE V, "WETLANDS AND WATERCOURSE **PROTECTION" OF CHAPTER 12, "DRAINAGE** AND FLOOD DAMAGE PREVENTION" OF THE **CITY OF NOVI CODE, TO INCLUDE REFERENCES** TO THE DEPARTMENT OF NATURAL **RESOURCES AND ENVIRONMENT (DNRE); TO** CHANGE CERTAIN REQUIREMENTS FOR WETLAND MAPPING AND CLARIFY WHAT IS **INCLUDED THEREON; TO REVISE REFERENCES** TO THE COMMUNITY DEVELOPMENT **DEPARTMENT; TO PROVIDE NEW SUBSTANTIVE REGULATIONS CONCERNING REQUIREMENTS** FOR WETLANDS AND WATERCOURSE **PROTECTION WITHIN AND THROUGHOUT THE** COMMUNITY; AND TO ADOPT AN UPDATED **REGULATED WETLAND AND WATERCOURSE** MAP.

THE CITY OF NOVI ORDAINS:

PART I

That Article V, "Wetlands and Watercourse Protection" of Chapter 12, "Drainage and Flood Damage Prevention," Division 1, "Generally," Section 12-152, "Definitions," "Department of Environmental Quality" and "Wetland Inventory Map," shall be amended to read as follows:

Sec. 12-152. Definitions.

The following words, terms and phrases, when used in this article, shall have the meanings ascribed to them in this section, except where the context clearly indicates a different meaning:

* * *

Department of Natural Resources and Environment (or DNRE) means the Michigan Department of Natural Resources and Environment.

* * *

Regulated Wetland and Watercourse Map means that map completed by the city pursuant to section 12-156 of this Code.

Cross references: Definitions and rules of construction generally, § 1-2.

<u>PART II</u>

That Article V, "Wetlands and Watercourse Protection" of Chapter 12, "Drainage and Flood Damage Prevention," Division 1, "Generally," Section 12-153, "Notice to Department of Environmental Quality," shall be amended to read as follows:

Sec. 12-153. Notice to Department of Natural Resources and Environment.

The city shall notify the state Department of Natural Resources and Environment of the adoption of this article. The city shall coordinate the processing of permit applications with the Department of Natural Resources and Environment, as required by Section 30307 of the Natural Resources and Environmental Protection Act, MCL 324.30307, as amended.

PART III

That Article V, "Wetlands and Watercourse Protection" of Chapter 12, "Drainage and Flood Damage Prevention," Division 1, "Generally," Section 12-154, "Interpretation, Application," shall be amended to read as follows:

Sec. 12-154. Interpretation, application.

In the interpretation and application, the provisions of this article shall be held to be minimum requirements adopted for the promotion of the public health, morals, safety, comfort, convenience or general welfare. It is not intended by this article to repeal, abrogate, annul or in any way impair or interfere with any existing provisions of law or ordinance, or with any rules, regulations or permits previously adopted or issued or which shall be adopted or issued pursuant to the law relating to activities within watercourses or wetland areas; provided, however, that where this article imposes a greater restriction than is required by an existing ordinance or rules, regulations or permits, the provisions of this article shall control.

The city, its officials, agents and employees may utilize the rules and regulations adopted by the Department of Natural Resources and Environment or its predecessor department of natural resources pursuant to Section 30319 of the Natural Resources and Environmental Protection Act, MCL 324.30319, as amended, or the predecessor Goemaere-Anderson Wetland Protection Act, 1979 PA 203, as amended.

2

PART IV

That Article V, "Wetlands and Watercourse Protection" of Chapter 12, "Drainage and Flood Damage Prevention," Division 1, "Generally," Section 12-155, "Violations," shall be amended to read as follows:

Sec. 12-155. Violations.

- (a) *Penalties.* Any person, firm or corporation determined to have been in violation of the provisions of this article shall be responsible for a municipal civil infraction and subject to the provisions of section 1-11 of this Code.
- (b) *Declared nuisance.* Any use or activity in violation of the terms of this article is hereby declared to be a nuisance per se, and may be abated by order of any court of competent jurisdiction. The city council, in additional to other remedies, including those provided in subsection (c) of this section, may institute any appropriate action or proceeding to prevent, abate or restrain the violation. All costs, fees and expenses in accordance in connection with such action shall be assessed as damages against the violation.
- (c) *Power of city to order restoration.* In the event of a violation, the city shall have the power to order complete restoration of the wetland area involved by the person or agent responsible for the violation. If such responsible person or agent does not complete such restoration within the time specified in the order (not to exceed eighteen (18) months), the city shall have the authority to restore the affected wetlands to the prior condition wherever possible and the person or agent responsible for the original violation shall be held liable to the city for the cost of restoration.
- (d) *Liability of violator*. Any person violating the provisions of this article shall become liable to the city for any expense or loss or damage occasioned by the city by reason of such violation.

PART V

That Article V, "Wetlands and Watercourse Protection" of Chapter 12, "Drainage and Flood Damage Prevention," Division 1, "Generally," Section 12-156, "Regulated Wetland and Watercourse Map," shall be amended as follows:

Sec. 12-156. Regulated Wetland and Watercourse Map

- (a) The city shall complete and make available to the public at a reasonable cost an inventory of all wetland within the City of Novi. The city may utilize as such inventory map the official wetland and watercourse map adopted and revised pursuant to Ordinance No. 85-119.
- (b) A draft of the inventory map shall be made available to the public and an opportunity provided by public notice for comment regarding the inventory map

prior to finalization of the inventory map. The city shall respond in writing to written comments regarding the proposed inventory map.

- (c) Upon completion of the inventory map, or any subsequent amendment, the city shall notify each record owner of property on the property tax roll of the city that the inventory map exists or has been amended, where the map may be reviewed, that the owner's property may be designated as a wetland on the inventory map, and that the city has an ordinance regulating wetland. The notice shall also inform the property owner that the inventory map does not necessarily include all of the wetlands within the city that may be subject to the wetland ordinance. The notice may be given by including the required information with the annual notice of the property owner's property tax assessment. In the event that the Regulated Wetland and Watercourse map is wholly revised, notice may be given through public announcement in the local newspaper.
- (d) The completion of the wetland inventory map does not create any legally enforceable presumptions regarding whether property that is or is not included on the inventory map is or is not in fact a wetland.
- (e) Navigable waterways or those bodies of water regulated by the Michigan Department of Natural Resources and Environment shall remain under the jurisdiction of the State of Michigan.

<u>PART VI</u>

That Article V, "Wetlands and Watercourse Protection" of Chapter 12, "Drainage and Flood Damage Prevention," Division 2, "Use Permit," Section 12-171, "Required," shall be amended to read as follows:

Sec. 12-171. Required.

- (a) [Unchanged]
- (b) The prohibition of subsection (a) of this section notwithstanding, the following activities are permitted in watercourse and wetland areas without a use permit, subject to all other laws of this state and the owner's regulation:
 - (1) (18) [Unchanged]
 - (19) Activities within stormwater control or sedimentation basins necessary for the continued maintenance of the basin or built stormwater control structures.

PART VII

That Article V, "Wetlands and Watercourse Protection" of Chapter 12, "Drainage and Flood Damage Prevention," Division 2, "Use Permit," Section 12-172, "Contents of Application, Site Plan, Map, Fee," shall be amended to read as follows:

Sec. 12-172. Contents of application, site plan, map, fee.

4

- (a) A use permit applicant shall submit the following materials to the planning department:
 - (1) A use permit application, completed in full, on an application form prescribed by the city. Such form shall correspond to any application form promulgated by the Department of Natural Resources and Environment or its predecessor department of natural resources, for local ordinances pursuant to Section 30307 of the Natural Resources and Environmental Protection Act, MCL 324.30307, or the predecessor Goemaere-Anderson Wetland Protection Act, 1979 PA 203, as amended;
 - (2) A use permit application fee, in an amount set by resolution of the council, for the costs of reviews, inspections and administration of wetland use permits;
 - (3) A wetland plan;
 - (4) Whenever the removal of material, placement of fill material or grading is proposed, a topographic map; and
 - (5) A list of all federal, state, county or other local government permits or approvals required for the proposed activity, including those already the subject of approvals or denials. For those the subject of a denial, the reasons for the denial shall be provided. Copies of approved permits shall be attached.
- (b) Use permit applications shall include the following information:

(1)-(3) [unchanged];

- (4) A detailed description and statement of purpose of the proposed activity;
- (5) The amount and type of material to be removed or deposited;
- (6) [unchanged];
- (7) Where the applicant proposes an activity in a noncontiguous wetland of less than two (2) acres, the applicant shall have an opportunity to submit data for the purposes of making the determination whether the wetland is essential to the preservation of the natural resources of the city. The applicant may make an election and response relative to each noncontiguous wetland less than two (2) acres, as follows:
 - a. In lieu of having the municipality or its consultant proceed with the analysis and determination, the applicant may acknowledge that one (1) or more of the criteria in subparts 12-174(b)(1)--(10) exist on the wetland in question, including a specification of the one (1) or more criteria which do exist; or
 - b. An election to have the municipality or its consultant proceed with the analysis on whether each of the criteria in subparts 12-174(b)(1)-(10) exist or do not exist in the wetland in question, including specific reasons for the conclusion with respect to each criterion.
- (c) [unchanged]
- (d) Topographic maps shall be prepared by a registered land surveyor or civil engineer to a scale of not less than 1:30 (one (1) inch equals thirty (30) feet) and shall contain:
 - (1) (9) [unchanged]

- (e) [unchanged]
- (f) [unchanged]

PART VIII

That Article V, "Wetlands and Watercourse Protection" of Chapter 12, "Drainage and Flood Damage Prevention," Division 2, "Use Permit," Section 12-173, "Review of Applications," shall be amended to read as follows:

Sec. 12-173. Review of applications.

- (a) The city administration or its designees shall review the submitted use permit application to ensure that all required information has been provided. At the request of the applicant or the city, an administrative review meeting may be held to review the proposed activity in light of the purpose and review standards of this article. The city administration or its designees shall, after review of the proposed activity, submit a report and recommendations as to the propriety of the proposed use under the review standards of section 12-174.
- (b) The granting or denying of use permit applications shall be by the following departments or bodies. The granting or denying of all use permits shall be governed by the standards contained in section 12-174.
 - (1) Residential minor use permit. The granting or denying of residential minor use permits shall be the responsibility of the Community Development Department. A residential minor use permit is a permit for activity on property used for a single one-family residence. Provided, that if the activity for which a residential use permit is sought exceeds the limits contained within subpart 12-173(b)(2)a., the permit shall be submitted to the planning commission.
 - (2) Nonresidential minor use permit. The granting or denying of nonresidential minor use permits shall be the responsibility of the Community Development Department. A nonresidential minor use permit is a permit for activities consisting of no more than one (1) of the following activities which have a minimal environmental effect:
 - a. f. [unchanged]
 (3) Determination of essentiality. In a procedure separate from those otherwise described in this subsection, an applicant may seek a determination of whether a wetland is essential or nonessential under the

criteria set forth in subsection 12-174(b).

- a. *Application.* An applicant shall submit the following materials to the Community Development Department:
 - (i) An essentiality determination application, completed in full, on an application form prescribed by the city.
 - (ii) The name, address and telephone number of the applicant, owner, if different than the applicant, and the applicant's agent.

6

- (iii) The wetland(s) location including, as applicable, the street, road or highway, section number, name of subdivision, and name of any watercourse within the subject property.
- (iv) Location and dimensions of all boundary lines for the affected property. The graphic scale, north arrow and date shall be shown.
- (v) Upon filing of the application, the applicant shall have the subject wetland boundary lines flagged or staked.
- b. and c. [unchanged]
- (4) [unchanged]
- (c) Prior to a determination by the planning commission on a use permit application, or recommendation by the planning commission to the city council on a use permit application, notice of the application and the date, time and location of a planning commission meeting at which the application will be considered shall be published in a paper of general circulation within the city. A copy of the notice shall be mailed to those persons to whom real property adjacent to the proposed activity is assessed. Prior to a determination on a minor use permit application by the community development department, a notice of the pending application shall be mailed to those persons to whom real property adjacent to the proposed activity is assessed. The notice shall indicate a date prior to which written comments regarding the application may be submitted to said department.
- (d) A use permit application shall be approved, denied or modified within ninety (90) days of its receipt, unless the ninety-day period is extended pursuant to subpart 12-172(b)(6). Whenever a use permit is denied, the reasons for denial shall be transmitted in writing to the applicant. The failure to provide complete information with a permit application may be reason for denial.
- (e) Whenever a use permit application is granted, the body or department granting the permit shall:
 - (1) Impose such conditions on the manner and extent of the proposed activity or use as are necessary to ensure that the intent of this article is carried out and that the activity or use will be conducted in such a manner as will cause the least possible damage, encroachment, or interference with natural resources and natural processes within the watercourse and/or wetland area.
 - a. -c. [unchanged];
 - d. A condition to every permit shall be that the activity is conducted in accordance with all applicable laws and ordinances, and in accordance with the Guidebook of Best Management Practices for Michigan Watersheds, promulgated by the Michigan Department of Natural Resources Surface Water Quality Division, as the same may be amended by the Department of Natural Resources and Environment.
 - (2) and (3) [unchanged]
 - (4) When the use permit application is granted by the Community Development Department, send written notice of the granting of the

permit to all persons who have submitted written comments on the application to the department.

- When a use permit application is approved, the permit shall not be issued until ten (f) (10) calendar days following the date of the department, commission or council approval. The applicant may request an appeal of the decision to deny a use permit to the council. A request for appeal must be filed within ten (10) calendar days following the grant or denial. If an appeal is requested during such ten-day period, the issuance of any permit shall be suspended pending the outcome of the appeal. The council, upon review, may reverse, affirm or modify the determination and/or permit issued. In addition to the ten-day appeal period provided above, when a use permit application is approved, the permit shall only be issued upon a determination that all other requirements of ordinance and law have been met relative to the proposed activity, including but not limited to site plan, plat or other land use approval, and including issuance of a permit by the Department of Natural Resources and Environment. If a permit granted by the Department of Natural Resources and Environment allows activities not allowed by the use permit granted under this article, the restrictions of the permit granted under this article shall govern. If a permit granted by the Department of Natural Resources and Environment imposes additional restrictions upon the activities, such restrictions shall be conditions of the permit granted under this article.
- (g) [unchanged].

PART IX

That Article V, "Wetlands and Watercourse Protection" of Chapter 12, "Drainage and Flood Damage Prevention," Division 2, "Use Permit," Section 12-176, "Mitigation," shall be amended to read as follows:

Sec. 12-176. Mitigation.

In those cases where an activity results in the impairment or destruction of (a) wetland areas of one-quarter (1/4) acre or greater that are determined to be: (1) essential under subsection 12-174(b); (2) two (2) acres in size or greater; or (3) contiguous to a lake, pond, river or stream, mitigation shall be required, the applicant shall submit for approval a mitigation plan which provides for the establishment of replacement wetlands at a ratio of 1:1 through 2:1 times the area of the natural wetland impaired or destroyed. The replacement ratio shall be determined using the criteria set forth in subsection (b), below. Where an activity results in the impairment or destruction of wetland areas of less than one-quarter acre that are determined to be essential under subsection 12-174(b), are two (2) acres in size or greater or are contiguous to a lake, pond, river or stream, additional planting or other environmental enhancement shall be required on-site within the wetlands or wetland and watercourse setback where the same can be done within the wetland and without disturbing further areas of the site. Mitigation shall be provided on-site where practical and beneficial to the wetland resources. If on-site mitigation is not practical and beneficial, mitigation in the

immediate vicinity, within the same watershed, may be considered. Mitigation at other locations within the city will only be considered when the above options are impractical. A mitigation plan shall include the following:

- (1) (4) [unchanged]
- (5) Cross sections of critical areas.
- (6) (10) [unchanged]
- (b) (e) [unchanged]
- (f) A condition of every permit shall be the completion of mitigation prior to the granting of a temporary certificate of occupancy, unless seasonal conditions preclude work within such time period. In such cases, a report regarding the status of such mitigation work shall be provided to the body approving the permit, and mitigation shall be completed within six (6) months of the granting of such temporary certificate of occupancy. In any case, completion shall be a condition to the granting of a final certificate of occupancy. In the case of a plat, mitigation shall be completed within one (1) year of final plat approval. As to all permits, actual construction of the replacement wetland shall be conducted prior to, or concurrently with, the rough grading of the permitted activity area.

PART X

<u>Savings Clause</u>. That the amendment of the Novi Code of Ordinances set forth in this Ordinance does not affect or impair any act done, offense committed, or right accruing, accrued, or acquired or liability, penalty, forfeiture or punishment, pending or incurred prior to the amendment of the Novi Code of Ordinances set forth in this Ordinance.

PART XI

<u>Severability</u>. That should any section, subdivision, clause, or phrase of this Ordinance be declared by the courts to be invalid, the validity of the Ordinance as a whole, or in part, shall not be affected other than the part invalidated.

PART XII

<u>Repealer</u>. All other Ordinances or parts of Ordinances in conflict herewith are hereby repealed only to the extent necessary to give this Ordinance full force and effect.

PART XIII

Effective Date: Publication. That the provisions of this Ordinance shall become effective fifteen (15) days after its adoption and shall be published within 15 days of its adoption by publication of a brief notice in a newspaper circulated in the City, stating the date of enactment and the effective date of the ordinance, a brief statement as to the subject matter of this Ordinance and such other facts as the Clerk shall deem pertinent, and that a copy of the Ordinance is available for public use and inspection at the office of the City Clerk.

CERTIFICATION

It is hereby certified that the foregoing Ordinance was adopted by the Novi City Council, Oakland County, Michigan, at a meeting of the Council duly called and held on the _____ day of ______, 2010.

CITY OF NOVI

By:_____

Maryanne Cornelius, City Clerk

~


ADOPTED:

.

EFFECTIVE:

PUBLISHED:

1386038.2





Regulated Wetland and Watercourse Map

City of Novi, Michigan Map Printed: 1/28/2010

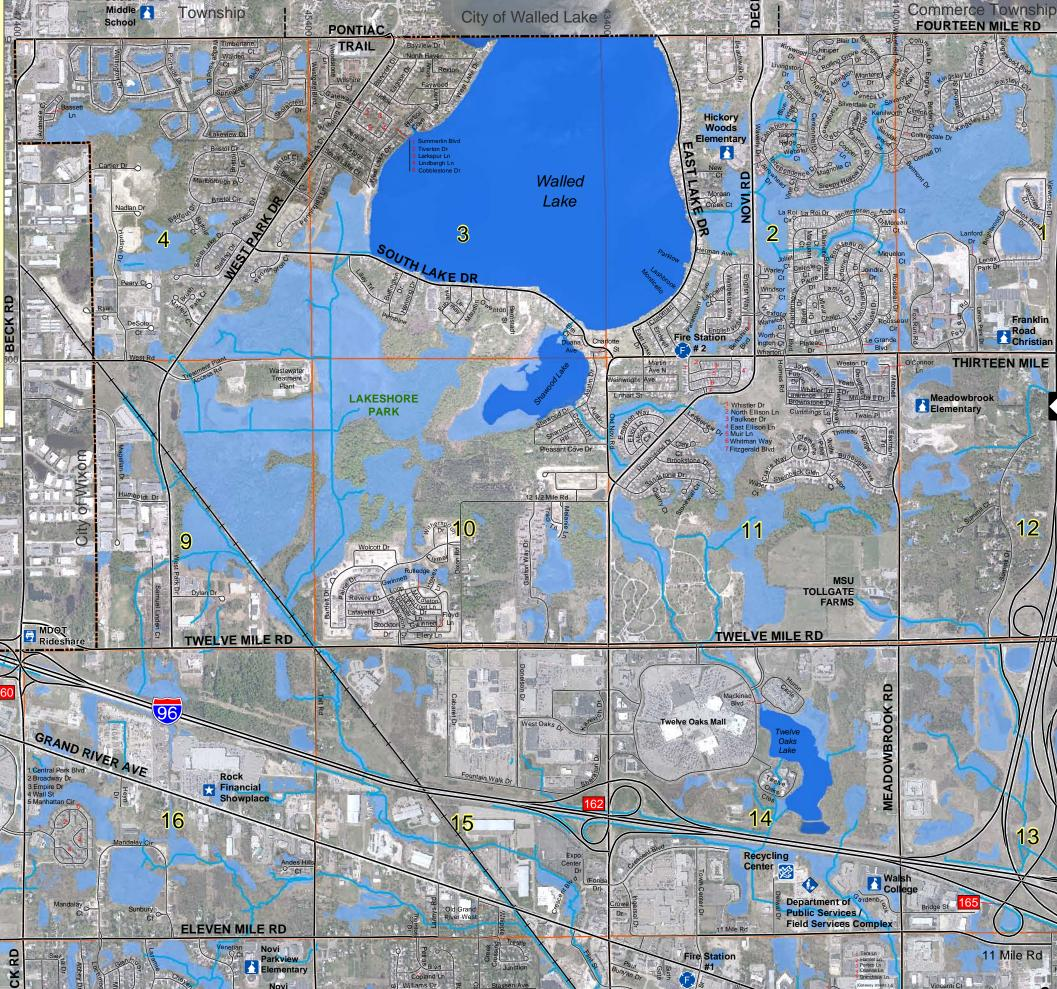








Commerce



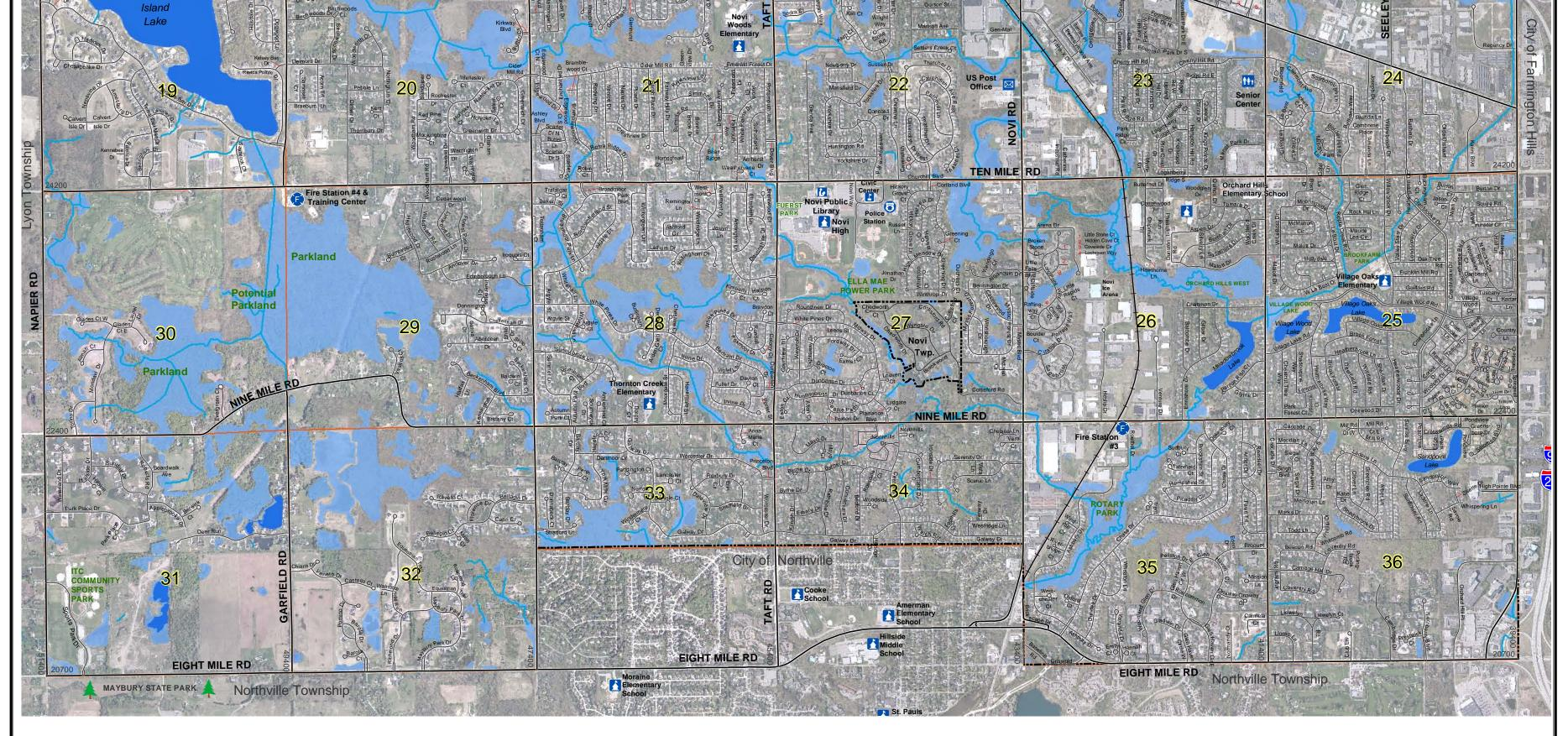
11 Mile Rd

13

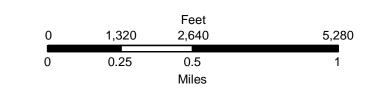
Franklin Road Christ

RD

5



Map Printed by the City of Novi Geographic Information Services Department of Information Technology 45175 W. Ten Mile Road Novi, MI 48375 Produced By: Eric Costa, City GIS Tech. Map Print Date: 1/15/2010 Proposed Wetland Update Areas Designated by Environmental Consulting & Technology, Inc. on 06/15/2009



MAP INTERPRETATION NOTES - THIS IS A DRAFT FOR REVIEW PURPOSES ONLY

Wetland areas were identified through land use inventory and soil survey classifications. This map is a guide and not a substitute for a site-specific, wetlands delineation. It should be interpreted according to the Novi Code of Ordinances Section 12-156. Contact the City of Novi Department of Community Development for more information about this map product. This map shall not be reproduced or redistributed without approval of the City of Novi. City of Novi, Michigan - Copyright 2009

EXCERPT FROM PLANNING COMMISSION MINUTES SEPTEMBER 30, 2009

- Children - Children

20 T

100 000 000



Excerpt From: PLANNING COMMISSION MINUTES Approved CITY OF NOVI Regular Meeting Wednesday, September 30, 2009 | 7 PM Council Chambers | Novi Civic Center |45175 W. Ten Mile (248) 347-0475

1. ZONING ORDINANCE TEXT AMENDMENT 09-125.22

Public Hearing for Planning Commission's recommendation to City Council for an ordinance to amend Article 5, Wetlands and Watercourse Protection, to amend the City Code related to an update to the Wetland and Watercourse Protection Ordinance and revised Regulated Wetland and Watercourse Map.

Planner Kapelanski stated that she was here to introduce the proposed map and amendments. The Community Development Department in conjunction with the city's Environmental Consultant, ECT recently completed an update to the Wetland and Watercourse Map and also to the Wetland Protection Ordinance, which is Chapter 12 of the City Code. In light of the recent woodland map and ordinance revisions and because the regulated wetland map has not been updated in a number of years, the city staff felt it appropriate to update the wetland map to ensure that all area's that may contain regulated wetlands are identified. Both the amended map and the proposed ordinance changes were also presented to the Environmental Committee. The Committee reviewed both documents and is in support of the map amendments and the ordinance amendments. Lastly, a significantly amount of public involvement was also done as part of the update process and this included posting the amended map and comment form on the city's website as well as posting materials and comment forms on a table located in the atrium of the Civic Center and soliciting input and presenting information at the recent Fall for Novi event. The Planning Commission is asked this evening to hold the public hearing and make a recommendation to the City Council. Dr. John Freeland of ECT and David Beschke, the city's Landscape Architect are here this evening to go over the specifics of the map update itself as well as the ordinance changes.

Chair Pehrson stated that this is a public hearing and if anyone would like to speak, please step forward at this time.

Matthew Sosin, Northern Equilies Group, stated that he sent a letter to the Planning Commission as this is an important issue for Northern Equilies and that it affects a large portion of their land. As he stated in his letter, Mr. Sosin does not want to talk about the ordinance itself, as the changes are minimal. At the end of the day, the Haggerty Corridor Corporate Park has more wetlands today then it did when it was developed in the mid 1990s. Mr. Sosin stated that he appreciated the meeting with Ms. McBeth and Mr. Beschke and thinks that we will end up doing a walk-through of some of the items he pointed out in his letter. Mr. Sosin stated that he is sure some changes to the map will be made once we've all gone through it. It is an important issue and the map should be right and it does create expectations on the part of the public as to what is there, and what's not there. Mr. Sosin's concern is that the map is correct, so that in the future, there are no issues with what is there and with what is not there.

Member Greco stated that we have one filled out questionnaire that was submitted by Amber King who is a resident of Section 18. She has comments regarding the regulated wetland and watercourse map. Ms. King essentially wants to maintain as many wetlands as possible and not have the map reflect doing away with or destroying wetlands. Ms. King has asked that the city keep whatever wetlands we have left in her Section in the city and does not want another subdivision.

Correspondence was received from Duane Bennett, President of D. Bennett Enterprises, Inc. He is writing to the city on behalf of his client at Ten and Beck, LLC who are the owners of the property at 47430 Ten Mile Road which is located at the northwest corner of Ten Mile Road and Beck Road. Mr. Bennett wanted to provide some comments regarding the proposed wetlands and watercourse map and indicated that the map was last revised in August 2003 and that it shows a small pocket at the southwest corner designated as open water. With the proposed map, it is regulated and relabeled as regulated wetlands and the letter indicates it is a natural topographic low spot and that the natural drainage conditions feed water into this low area creating a wet pocket. The development plans that they have for the property are to use that wet pocket as a retention basin. Mr. Bennett's concern, on behalf of his client, is that if the area is designated as a regulated wetland, it will increase the review and approval process beyond what he and his client feel is necessary. Mr. Bennett requests Mr. Beschke, or the city contact himself or Mr. David Goldberg.

The next correspondence received via email from Northern Equities Group, from Mr. Matthew Sosin who addressed

NOVI PLANNING COMMISSION

the public hearing. Mr. Sosin did address the Commission at the public hearing; however, Member Greco summarized his letter. Mr. Sosin represents properties along the Haggerty corridor and is concerned about the designation of wetlands in the area and indicates that the updated map may misrepresent the size of some existing wetlands. Mr. Sosin also indicated the map showed the presence of a wetland, where there are none. Mr. Sosin has been out to particular areas that are indicated on the map, to verify for himself, whether or not he believes it is an actual wetland. A map is attached to the letter, which is very helpful identifying nine locations and indicating Mr. Sosin's concerns with the respect to the designation on the proposed wetland map. It appears that Mr. Sosin and the city are going to be going out to these particular areas to look at his concerns.

Chair Pehrson stated that they would close the public hearing at this point and turn it over to the Planning Commission for their consideration.

Member Cassis asked for clarification on the two issues mentioned as part of the public hearing.

Landscape Architect Beschke stated that he is aware of the two letters Member Cassis is referring to and that we did get a few questions about the map and ordinance update. The city advertised this very heavily and kept it very public, so that we could get all the necessary input. Part of our process now is to go back and look at the areas that have been questioned. We will go out to each of those sites and look at them to see if modifications are necessary. We have met with Duane Bennett. We also met with Blair Bowman regarding questions on two different properties. On one of the properties, Mr. Bowman is doing exactly what we like to see done, and that is to delineate the wetland, so we will know exactly where it is. If the map needs to be altered, we will do it at that time.

Member Cassis asked in lieu of what we are going to approve tonight, is there something legal here.

Landscape Architect Beschke stated that the lines may change only slightly at the scale of this map since we are talking about almost 32 square miles. When you zoom in on the computer, you can see a lot more. We can get very close, but it doesn't actually delineate the wetland line itself and there is a disclaimer in the ordinance and on the map that represents the likelihood that there are probably wetlands in the vicinity of these lines. Every project that comes in to develop a site has to do a wetland delineation and show us exactly where those lines are. That's the science that the design, planning, and engineering are based upon.

Member Cassis asked specifically about Ten Mile Road and Beck Road and the statements from the property owner about the standing water.

Landscape Architect Beschke stated that Ten Mile Road and Beck Road is the one of the areas that is being delineated. We will know more about that in the near future. From what we saw, there is the pocket puddle out there that is semi-wooded and then there is also another larger system off to the corner which will probably be where the applicant will send the detention water. The applicant will be performing some additional study next week.

Member Lynch stated that this was presented to the Environmental Committee and there were several questions. Member Lynch thinks Landscape Architect Beschke and Dr. Freeland of ECT indicated that the current wetland map has been around since 1984. This is more of an administrative type thing, and you really cannot do a complete delineation of the wetlands until you have your boots on the ground. The city needed to update the wetland map, due to verbiage from the 1980's that had to be changed. Staff and consultants did the best they could, taking the information that they had and when someone comes and develops, they will do a detailed job of defining where the wetlands are. Another question that was brought up was if the wetland map takes away any existing buildable area, and the answer to that is no. My understanding is that this is more of an update, indicating the likelihood of a wetland area. But, as far as taking away buildable area, this map does not do that. This is a lot of tedious work and I appreciate what staff has done to get the map and the ordinance updated. I am sure staff will work with the applicants once a development is proposed and work through the normal process of identifying the wetland areas and regulated woodland areas. Overall, I think the Committee was happy with what has been done, and there is a disclaimer. I am satisfied and want to commend the group and Dr. Freeland for all the work done on this project.

Member Meyer wondered if Landscape Architect Beschke spoke to Mr. Sosin of Northern Equities.

Landscape Architect Beschke answered that he did speak to Mr. Sosin.

NOVI PLANNING COMMISSION

Member Meyer stated that in Mr. Sosin's letter, it states this map creates public expectations and perceptions that are difficult to change once presented with a development plan which may have wetland issues. Furthermore, designation of wetlands impairs the value of the land even if it is incorrect. Member Meyer asked Landscape Architect Beschke if staff was able to address that.

Landscape Architect Beschke stated that the city has to make it clear to the public that the map is just a generalization. It doesn't change what can or cannot be done on the property. Mr. Sosin's issue was that if you show it on the map, then people were going to get the perception that it is wetlands. If staff and consultants go out on the site and there are areas that are truly uplands, they would not be regulated. There is a disclaimer on the map and in the ordinance that says it is really the in-field delineation that will stand.

Member Meyer stated, so in essence, it does not impair the value of Mr. Sosin's land.

Landscape Architect Beschke said that it does not. However, we do want to show it as accurately as we can . If it means changing a few sites, that is fine. Adjustments were made to the woodlands map when it was updated.

Moved by Member Lynch, seconded by Member Larson:

In the matter of Text Amendment 09-125.22, a motion to recommend approval to City Council for an ordinance to amend Article 5, Wetlands and Watercourse Protection, to amend the City Code related to an update to the Wetland and Watercourse Protection Ordinance and revised Regulated Wetland and Watercourse Map.

City Attorney Kolb wanted to make a clarification on the motion that it is a recommendation for approval to the City Council.

Member Lynch answered correct.

ROLL CALL VOTE ON MOTION TO RECOMMEND APPROVAL OF ZONING ORDINANCE TEXT AMENDMENT 09-125.22.

In the matter of Text Amendment 09-125.22, a motion to recommend approval to City Council for an ordinance to amend Article 5, Wetlands and Watercourse Protection, to amend the City Code related to an update to the Wetland and Watercourse Protection Ordinance and revised Regulated Wetland and Watercourse Map. *Motion carried 8-0*.

and the second RECENT CORRESPONDENCE REGARDING MAP UPDATE **FEBRUARY 11, 2010**



CITY COUNCIL

Mayor David B. Landry

Mayor Pro Tem Bob Gatt

Terry K. Margolis

Andrew Mutch

Kathy Crawford

Dave Staudt

Justin Fischer

City Manager Clay J. Pearson

City Clerk Maryanne Cornelius

City of Novi 45175 W. Ten Mile Road Novi, Michigan 48375 248,347.0460 248,347.0577 fax

cityofnovi.org

February 11, 2010

Mr. Blair Bowman NOBE Property Group, LLC 46100 Grand River Avenue Novi, MI 48374

Re: Wetland Ordinance and Map Update

Dear Mr. Bowman:

This letter is in response to your February 4, 2010 letter to Clay Pearson regarding the updates to the Wetland Protection Ordinance and Map, specifically as the updates relate to the property commonly known as the Beck House site on the east side of Beck Road, north of Eleven Mile Road, and south of Central Park Estates. Our conversations with you regarding this topic date back to September 2009 when the Ordinance and Map updates were presented to the Planning Commission for a public hearing and recommendation to the City Council. Following a meeting with you on this matter, departmental staff and the City's environmental consultant visited the site to personally review the wetland mapping. The wetland mapping for that site was refined based on visual observations in the field at that time.

Your letter further details your concerns and we appreciate its clarity. This letter responds directly to the concerns identified in your letter.

To reference your first point, staff has reviewed the City's copy of the private development site plan for Central Park Estates, Visions Spa Salon and the Beck House, as approved in 2001. The plan shows preserved woodland and wetland areas, and identifies the Novi-Lyon Drain that runs primarily east/west through the south part of the property as well as several drainage courses in the vicinity of the planned Beck House. The wetland areas identified on the plan are very similar to the copy of the DEQ file for the property received August 6, 1999 for the area proposed for the Beck House. It appears that a couple of wetland swales were proposed to be filled, some wooded wetland areas were to remain, and the Novi-Lyon Drain would remain. During recent site visits, staff noted that the storm line installation did take place on the Beck House site, as part of the Central Park Estates construction.

Any wetland permits issued for the property by either the City or the State would have expired within the ten years that have elapsed since first issued. Given the decade since that wetland permit issuance, it can naturally be expected that any future development of the site will require a new wetland delineation and permitting process if a site plan proposes to fill or modify any regulated wetlands or watercourses. The City's wetland consultant has often stated that wetland systems are dynamic and it would not be unusual for wetlands to change in configuration and quality over time.

To reference your second point, we have confirmed with the Engineering Division that surveying, water main installation and grading of the ditch line along Beck Road did occur in this area in 2006. The files show that the grading of the ditch was adjusted several times to assure proper drainage. Plan sheets were reviewed again recently by Engineering staff to verify that the area grades were not adversely affected and would not cause Thompson, Carr and Huber documents that the grading was completed appropriately and the work done at that time actually improved the area drainage from its original condition prior to the project. That public improvement work has been closed.

With regard to your final point, additional field verification was performed on February 5, 2010 and the proposed wetland and watercourse map has been further refined to delete a portion approximately 400 feet in length of the watercourse designation from the Beck Road east ditch line as well as the northernmost extension into the site. Other minor mapping adjustments were made, as well, to provide the most accurate view of the wetlands that exist today, which may still be greater than the wetlands delineated in 2001 (see attached map detail). If you have an up-to-date field delineation, we invite you to provide it at this time for further review against the wetland map. Additionally, further inspection on February 5th of the concern regarding the water main installation along the Beck Road ROW confirms that the ditch appears to be functioning properly.

We note that when development is proposed for the site, the applicant will need to formally verify the wetland delineations at that time for approval and permitting. We also note that the wetland delineation may well be different than the map indicates. Please recall, the Regulated Wetland Map contains a disclaimer that states,

Wetland areas were identified though land use inventory and soil survey classifications. This map is a guide and not a substitute for a site-specific, wetlands delineation. It should be interpreted according to the Novi Code of Ordinances Section 12-156.

The ordinance section referenced further contains the statement,

The completion of the wetland inventory map does not create any legally enforceable presumptions regarding whether property that is or is not included on the inventory map is or is not in fact a wetland.

We trust that these statements will make it clear that the map is used as a guide for identifying potentially regulated wetland areas, and that a professionally prepared wetland delineation is required to be submitted and reviewed by the City prior to or concurrent with submittal of a site plan for a development project. We believe that after the two site visits and further review, the map as currently presented represents an accurate guide of conditions.

We hope that this letter and attachments address your concerns. Please feel free to contact the department if you have any questions. We expect that the final ordinance and map update will proceed to the City Council for consideration in the near future.

Sincerely,

Burgoon Mchr.R.

Barbara McBeth Deputy Director of Community Development

Clay Pearson, City Manager
 Charles Boulard, Director of Community Development
 Rob Hayes, Director of Public Services
 Tom Schultz, City Attorney
 David Beschke, Landscape Architect
 John Freeland, ECT

Attachments MDEQ file 99-10-854, FTC&H letter dated 2/16/07, updated wetland map

NOBE Property Group, L.L.C.

A limited liability company 46100 Grand River Ave. Novi, Michigan 48374 Phone: (248) 348-5600 Facsimile: (248) 347-7720

February 4, 2010

Clay Pearson, City Manager City of Novi 45175 West Ten Mile Rd. Novi, MI 48375

RE: Wetland Ordinance and Map Amendment

Dear Clay:

I just wanted to follow-up and summarize both the content of our conversation and the history as it relates to what is commonly known as the Beck House site, approximately 7 +/- acres of RM2 zoned property at the southwest corner of the Central Park Estates development. The site history is that this parcel was site planned along with the Central Park Estates apartments and ultimately accommodated the Visions Spa Salon facility also. These three projects, on a combined 50+/- acre parcel, accommodated the preservation of nearly 100% of the wetlands and almost 90% of the woodlands. We also dedicated a large preservation easement area directly to the east of the Beck House site and at the south end of the Central Park site. Further, this parcel was the subject of a DEQ permit for the development of the Beck House plan which included the installation of certain utilities such as storm water and water main which will serve both parcels. It is important to note that while the Beck House development itself did not proceed the installation of the utilities did occur including the storm water connection into the Lyon drain.

Secondly and of equal importance, is that when the City of Novi and its contractors completed certain improvements in the area, which there was a series of including installation and alteration of utilities and improvements to the road bed of Beck Road, roadside ditches and culverts were altered and/or installed. This resulted in concerns being expressed by other property owners and ourselves that the previously existing drainage had been altered or interrupted and was causing backup of water on our sites particularly along the east side of Beck Road. This was the subject of correspondence, emails and phone conversations in the January, February, March and April timeframe of 2007. These correspondences were with you, Aaron from the City of Novi and Karen Ellis from a third party engineering firm. The results of these discussions and

C. Pearson 2/4/2010 Page 2 of 2

correspondence was that although directly contrary to the actual conditions being experienced in the field we were assured drainage was if anything "improved" from that which previously existed. Our only concern then was to avoid exactly the situation that we are experiencing now where for whatever reason the City or some authority would attempt to regulate the site and indicate that there were expanded areas of wetlands even though we had then a MDEQ permit and delineations that did not show these areas at that time.

Finally, the proposed map is simply incorrect in that one of the connections it shows does not exist. I know that you are busy however I truly believe that a personal site visit with five minutes of your time would be worthwhile to look at the area that is being now called this "mosaic".

As I'm sure you can appreciate we have been paying taxes on this property as if it were a fully developable, highly valuable parcel of land and we intend, when the market allows, to proceed with a development of a high quality project on this location.

I hope this helps clarify once again our position relating to this matter. If you have any questions please do not hesitate to contact me.

Very truly yours, NOBE PROPERTY GROUP, LLC

Blair Bowman

CC: Barb McBeth David Beschke William Mayer February 16, 2007 Project No. G05143CI

Mr, Blair Bowman NOBE Properly Group 46100 Grand River Avenue Novi, MI 48374

Re: Beck Road Water Main Replacement Project Drainage Concerns

Dear Mr. Bowman:

On behalf of the City of Novi (City), Fishbeck, Thompson, Carr & Huber, Inc. (FTC&H), the engineering firm associated with the Beck Road Water Main Replacement project, would like to address your concerns with regard to drainage along the east side of Beck Road.

FTC&H has conducted pre-construction and post-construction as-built surveys of the drainage ditch along the east side of Beck Road. The scope of the construction and survey work included no activity outside the City's right-of-way. The project did not include the boardwalk in front of the Central Park Estates property, nor the area east of the boardwalk. Please note that there is no roadway drainage being directed to leave the City's right-of-way. The 24-inch cross culvert under Beck Road just south of the Central Park Estates property (Station 16+90 on the enclosed drawing) was not disturbed as part of this project. Therefore, the pre-construction and current elevation of the cross culvert is the same. The 24-inch cross culvert is the outlet for the drainage north and east of the culvert, including Beck Road and the Central Park Estates property.

The enclosed drawing illustrates the pre-construction and as-built survey of the drainage ditch from the Remax property to south of the Central Park Estates property at the 24-inch cross culvert.

The survey indicates an overall slope of 0.4% percent from the Remax property to the 24-inch cross culvert under Beck Road on pre-construction as well as post-construction record drawings,. The post-construction inverts of the drainage ditch and driveway culverts are slightly lower than the pre-construction inverts. Therefore, the drainage in this area was improved from that of pre-construction conditions.


If you have any questions or require additional information, please call our office at 248-324-2090.

Sincerely,

anan E Elles

Karen E. Ellis, P.E.

kro Enclosures By UPS co/enc: Mr. Robert Hayes - City Mr. Aaron Staup - City cc: Mr. Thomas L. Grav II, P.E. - FTC&H



RECEIVED BY ENGINEERING DIVISION

FEB 2.0 2007

CITY OF NOVI

39255 Country Club Dr. Suite B-25 Farmington Hills, Ml 48331 ph: 248,324,2090 fax: 248,324,2090 vew.41ch.com



