Attachment A

Supplemental Tables for Chapter 2 and 4

Segment Item #	Section #	Туре	Side of Street/ Other	Location	From	То	Segment Length (ft.)
					g developer complete egional/recreational t		
2019-20 0	Completed	l Non-M	otorized Im	provements			
52c (part)	20	S	South	Eleven Mile	Bosco Park entrand	се	375
53	20	S	West	Beck Road	Bosco Park (City Pr	oject)	1150
5132	20	С	N/S	Beck/Eleven Mile	Bosco Park project		
102b (part)	30	Ρ	North	Nine Mile	ITC Pathway		487
98b	30	Р	North	Nine Mile	ITC Pathway		830
5027	17, 20	С	N/S	Eleven Mile	ITC Trail crossing		
5028	20, 29	С	N/S	Ten Mile	ITC Trail crossing		
5029	29	С	N/S	Nine Mile	ITC Trail crossing		
5030	30	С	E/W	Garfield	ITC Trail crossing		
4002, 4004	20, 29	RT		ITC Pathway	9 Mile to 11 Mile		10,423
N/A	N/A	В	Boardwalk Reconstruc	Repairs and	Citywide		
						2019-20 Total	13,265
2018-19 C	ompleted	Non-Mo	otorized Imp	provements			
9a	4	S	South	Pontiac Trail	Wedgewood	West Park	2,438
9B	4	S	South	Pontiac Trail	Beck Road	Wedgewood	2,662
5038	4	С		Pontiac Trail	Mid-Block Crossing	and Geisler School	
5062	4	С	South	Pontiac Trail	Beck		
N/A	15, 16, 21, 22	Bike Lanes	Both	Taft	Ten Mile Road	Grand River	
5019	21	С	W/E	Taft	S of Jacob Dr	Novi Woods	
N/A	N/A	В	Boardwa	Ik Repairs and Re	construction	Citywide	
						Tota	al 5,100
2017-2018	Complete	ed Non-	Motorized I	mprovements			
Part 67	23	Р	South	Grand River	Fountain Park	Huntley Manor	167
4064	31	PR	ITC Sports Park		ITC	Eight Mile	3,259
105 Part	31	Ρ	North	Eight Mile	Garfield	Napier	5,200
5	3	S	South	Fourteen Mile	Beach Walk	East Lake Drive	535
N/A	N/A	В	Boardwa	lk Repairs and Re		Citywide	

							Total	9,161
	-	Non-M Mid	otorized Imp					
5037	21, 22	bloc		Taft Road	between south of	Jacob/Taft Knolls		
10	4	S	east	Beck	K&S Plaza			180
109	32	Р	north	Eight Mile	Garfield	Beck		2,888
NA	24	S	West/East	Karim Blvd	Ten Mile	Grand River		~2,363
129	1	S	South	Fourteen Mile	Haverhill Farms	Maples of Novi		600
4013	17	RT	N/A	Medilodge Providence	Medilodge	Beck		3,203
4003	31	RT	N/A	ITC Corridor	N. of ITC Sports Center Park	Garfield		5,800
							Total	15,034
2015-16 (Completed	Non-M	otorized Imp	rovements				
1b	1	S	South	Fourteen Mile	M-5	Haverhill Farms		867
69	23	S	south	Eleven Mile	Town Center	Meadowbrook		3,500
5016	28,29	Mid bloc		Beck Road	Between Nine & Ten Mile			
							Total	4,367
2014-15 (Completed	Non-M	otorized Imp	rovements				
27	14	Р	north	Eleven Mile	Pinnacle	Town Center		3,500
89	26	Р	east	Novi Rd.	Ten Mile	Ice Arena		500
76	24	Р	north	Grand River	Seeley	Haggerty		200
5016	28	С			Beck & White Pi	nes/Cheltenham		
5033	2	С			Meadowbro	ok & Bridge St		
5065	2	С			Twelve Mile & Me	adowbrook north		
4036	2	NBD	Hickory Woods	Novi Road	East	Lake		1,025
9079	2	NBD	New Ct	East Lake	School			296
							Total	5,52
2013-14 (Completed	Non-M	otorized Imp	rovements				
16	11	Р	south	Thirteen Mile	Sunshine	Holmes		275
12 part	9	S	north	Twelve Mile	West Park	Liberty Park		335
24	13	S	east	Meadowbrook	Bridge	Eleven Mile		700
73	24	S	east	Meadowbrook	Eleven Mile	Grand River		600
4342	13	RT	regional	Meadowbrook	Twelve Mile	Meadowbrook Business Park		2,240
4349	13	RT	regional	Meadowbrook	Metro trail	Meadowbrook Park		1,560
4350	13	RT	regional	Meadowbrook	Meadowbrook			800
5154	0	С		Nine & Haggerty	NW to	NE		crossing
5009		С		-	Haggerty and	Villagewood		crossing

5054	3	С		Wixom & Glenwood or Deerfield	mid-block crossing an	d signal project	crossing
89	26	Р	east	Novi Rd	Ten Mile	Ice Arena	500
145	23	S	north	Ten Mile	Supplier Investment Co	RR	220
						Total	7,230
2012-13	Complete	d Non-M	lotorized Imp	rovements			
92	27	S	west	Novi Rd.	Ten Mile	Nine Mile	2,135
36	16	Р	west	Taft	Eleven Mile	Andes	495
144	23	Р	west	Meadowbrook	Grand River	Cherry Hill	700
145 part	23	S	north	Ten Mile	Catherine Ind. Park	RR	705
4019	25	RT	regional	Brookfarm Park	Ripple Creek	Village Oaks Elem	633
5004		С			Nine Mile and Heathe	rbrae	
5007	24	С	mid-block	Grand River	Seeley	Joseph	crossing
5014	21	С	bike signs	Beck	Cidermill		crossing
5034	31	С	mid-block	Eight Mile	Community Sports Park	N to S	crossing
5035	31	С	mid-block	Eight Mile	Garfield	N to S	crossing
5143	32	С	crosswalks & signals	Beck	Eight Mile		crossing
			0			Total	4,668
2011-12	Complete	d Non-M	lotorized Imp	rovements			
145b	23	S	north	Ten Mile	RR	Brookhaven	225
65	23	Р	east	Novi Rd.	Grand River	Ten Mile	3,500
61	22	S	west	Novi Rd.	Cemetery	Pine Ridge Center	3,600
32c	15	S	west	Novi Rd.	West Oaks	N side I-96	876
5007	24	С	striping & signs	Grand River	Seeley	Joseph	crossing
5043	36	С	mid-block	Nine Mile	Sunrise		crossing
						Total	8,201
2010-11		d Non-N	lotorized Imp				
83	25	S	north	Nine Mile	Meadowbrook	Haggerty	3,800
15	11	S	south	Thirteen Mile	Novi Rd.	Old Novi Rd.	350
5044	22	С			Novi at Post Office		crossing
146	11	С	west	Old Novi	South Lake	crossing	crossing
						Total	4,150
			lotorized Imp				
	23	S	north	Ten Mile	Hampton Hill	Brookhaven	822
71	25	S	east	Willowbrook	Oaktree	Guilford	400
71 139	20			Ten Mile	Nilan	SW to NW	crossing
	25	С	crossing				
139	24 25	S	west	Haggerty	Ten Mile	Dunkin Donuts	220
139 141	24				Ten Mile Ten Mile	Dunkin Donuts NE to NW	
139 141 82C	24 25	S	west	Haggerty		NE to NW Thirteen Mile	220 crossing 5,280
139 141 82C 140 123a	24 25 23 1	S C RT	west crossing	Haggerty Hampton Hill M-5 Extension	Ten Mile	NE to NW	crossing

125	15	S	west	Clark	Eleven Mile	Grand River	205
75 part	24	Р	north	Grand River	Meadowbrook	Seeley	310
80A	24	S	north	Ten Mile	Meadowbrook	Haggerty	411
82A	25	S	west	Haggerty	Dunkin Doughnuts	Oak Ridge Place	1,180
60A	22	Р	south	Eleven Mile	Clark	Cedar Spring Estates	300
136	21	S	west	Bramblewood	Cidermill	subdivision	210
63	22	S	north	Ten Mile	Wildcat	Taft	1,580
91	26	Р	south	Ten Mile	Meadowbrook	Orchard Hills North	800
96	28	Р	south	Ten Mile	Beck	Broadmoor Park	250
95	28	S	east	Beck	Ten Mile	Baker	300
	36	S	south	Orchard Hills Place	Haggerty	west	375
54, 55 part	20, 29	Ρ	all	Ten & Beck legs			910
	20, 29	Ρ	all	Ten & Beck legs		Total	910 8,131
part				Ten & Beck legs		Total	
part					Roma ridge	Total Homestead	
part 2007-08 C	Completed	Non-M	lotorized In	nprovements	Roma ridge Ten Mile		8,131
part 2007-08 C 57	Completed	Non-M	lotorized In north	nprovements Ten Mile	0	Homestead	8,131 770
part 2007-08 C 57 85	21 26	Non-M S P	lotorized In north west	nprovements Ten Mile Meadowbrook	Ten Mile	Homestead Mallot	8,131 770 1,050
part 2007-08 C 57 85 86	Completed 21 26 26	Non-M S P P	lotorized In north west west	nprovements Ten Mile Meadowbrook Meadowbrook	Ten Mile Chattman	Homestead Mallot Nine Mile	8,131 770 1,050 2,025
part 2007-08 C 57 85 86 94	Completed 21 26 26 28	Non-M S P P S	lotorized In north west west north	nprovements Ten Mile Meadowbrook Meadowbrook Nine Mile	Ten Mile Chattman Taft	Homestead Mallot Nine Mile Beck	8,131 770 1,050 2,025 640
part 2007-08 C 57 85 86 94 117 118	Completed 21 26 26 28 35 35 35	Non-M S P P S P P	lotorized In north west west north west west	nprovements Ten Mile Meadowbrook Meadowbrook Nine Mile Meadowbrook Meadowbrook	Ten Mile Chattman Taft Mission Pines	Homestead Mallot Nine Mile Beck Mirabella Estates	8,131 770 1,050 2,025 640 450
part 2007-08 C 57 85 86 94 117 118	Completed 21 26 26 28 35 35 35	Non-M S P P S P P	lotorized In north west west north west west	nprovements Ten Mile Meadowbrook Meadowbrook Nine Mile Meadowbrook	Ten Mile Chattman Taft Mission Pines	Homestead Mallot Nine Mile Beck Mirabella Estates Eight Mile	8,131 770 1,050 2,025 640 450 480
part 2007-08 C 57 85 86 94 117 118	Completed 21 26 26 28 35 35 35	Non-M S P P S P P	lotorized In north west west north west west	nprovements Ten Mile Meadowbrook Meadowbrook Nine Mile Meadowbrook Meadowbrook	Ten Mile Chattman Taft Mission Pines	Homestead Mallot Nine Mile Beck Mirabella Estates Eight Mile	8,131 770 1,050 2,025 640 450 480
part 2007-08 C 57 85 86 94 117 118 2006-07 C	Completed 21 26 26 28 35 35 35 Completed	Non-M S P S P P P Non-M	lotorized In north west west north west west	nprovements Ten Mile Meadowbrook Meadowbrook Nine Mile Meadowbrook Meadowbrook	Ten Mile Chattman Taft Mission Pines Mirabella Estates	Homestead Mallot Nine Mile Beck Mirabella Estates Eight Mile Total	8,131 770 1,050 2,025 640 450 480 5,415

TABLE 4.2: Proposed Off-Road Recreational Pathways and On-Road Regional Pathway

No Mo Phase=: Former Top 20=0, Initial=1, Major Corridor=2, Neighborhood Connector=3 Surface: C=concrete, A=asphalt, D=dirt

Classification: L=local, R=regional, P=park

PR=Planned Regional; PP=Planned Paved; PF= Planned Foot Trail; OR=On-Road Regional; DP=Dirt to be paved

Scheduled Segment CIP Budget Year

Segment Item #	Section #	No Mo Phase	Type	Location	From / To	Length (ft.)	Width (ft.)	Surface	Classification	CIP Budget Year or Scheduled Segment Notes
Off-R	oad	Trails	s & Pa	aths						
4014	17	3	PP	Wildlife Woods Park	ITC to Wixom	3,393	10	А	Ρ	TAP Grant Awarded; expected 2021
4077	23	1	PP	Main St path	Capitol to Cherry Hill	779	10	А	Ρ	
4296	27	0	PP	Civic Center	Ten Mile to Novi Way	420	5	С	Ρ	was seg 127A
4295	27	0	PP	Civic Center/ Power Park	Novi Way to Power Park play ground	676	5	С	Ρ	was seg 127B
4030	26	1	PP	Orchard Hills West	Mallot to Chattman	860	10	А	L	NC-3
4010	3	2	PR	Lakeshore Park	Parking lot to 12 1/2	3,513	10	А	L	
4011	3	2	PR	Lakeshore Park	West Park to parking lot	5,759	10	А	R	
4012	15	2	PP	I-96	RR to Meadowbrook	9,677	10	А	L	
4020	25	2	PP	Village Wood Lake	Meadowbrook to Village Wood	1,147	10	А	L	CIP
4022	27	2	PP	Power Park	Taft to existing path	1,772	10	А	Р	
4023	27	2	PP	Power Park	Jonathan to park path	1,079	10	А	Ρ	
4028	17	2	PP	Beck to ITC	ITC to Cheltenham	1,878	10	А	L	
4037	26	2	PP	Orchard Hills West	Meadowbrook to Balcombe	1,804	10	А	L	
4039	26	2	PP	Novi Ridge Orchard Hills	Balcombe to RR	1,068	10	А	L	
4040	26	2	PP	lce Arena	RR to River Oaks	1,540	10	А	L	
4049	4	2	PR	Beck North	Spring Lake to West Park	4,209	10	А	R	
4050	4	2	PR	The Springs Apartments	Fireside to Beck North	1,256	10	А	R	
4006	17	3	PP	ITC Corridor	Grand River to 12 Mile	773	10	А	R	
4015	29	3	PP	Nottingham Woods	Woodworth to ITC	1,777	10	А	L	
4016	20	3	PP	Mockingbird	Sandpiper to ITC	557	10	А	L	
4017	22	3	PP	East of Taft Rd.	Kerri to Taft a	1,590	10	А	L	

TABLE 4.2: Proposed Off-Road Recreational Pathways and On-Road Regional Pathway

No Mo Phase=: Former Top 20=0, Initial=1, Major Corridor=2, Neighborhood Connector=3 Surface: C=concrete, A=asphalt, D=dirt

Classification: L=local, R=regional, P=park PR=Planned Regional; PP=Planned Paved; PF= Planned Foot Trail; OR=On-Road Regional; DP=Dirt to be paved

Scheduled Segment

CIP Budget Year

Segment Item #	Section #	No Mo Phase	Type	Location	From / To	Length (ft.)	Width (ft.)	Surface	Classification	CIP Budget Year or Scheduled Segment Notes
4018	22	3	PP	Cedar Springs	Kerri to Taft b	312	10	А	L	
4021	26	3	PP	River Oaks	Portage Way east boundary	353	10	А	L	
4024	27	3	PP	Dunbarton Pines	Midway to Power Park	2,002	10	А	L	
4025	11	3	PP	Tollgate Farms	Steinbeck to 12 Mile	4,407	10	А	L	
4026	21	3	PP	Yorkshire to Taft Rd	Emerald Forest to Taft	767	10	А	L	
4027	35	3	PP	Chase to Novi Rd.	Novi to Asbury	306	10	А	L	
4031	2	3	PP	Maples Chateau Estates	Independence to La Roi	1,270	10	А	L	
4033	27	3	PP	Orchard Ridge Arrowon	Greening to Algonquin	787	10	А	L	
4035	26	3	PP	Whispering Meadows Orchard Hill	Sovoio to Orchard Hills	1,324	10	А	L	
4038	27	3	PP	Arrowon Pines	Algonquin to Mystic Forest	135	10	А	L	
4041	26	3	PP	Orchard Hill	Tammera to Aspen	578	10	А	L	
4042	25	3	PP	Willowbrook	Le Bost to Park	324	10	А	L	
4044	36	3	PP	Haverhill Maples	Collingdale to Kingsley	2,807	10	А	L	
4045	19	3	PP	Knightsbridge Old Dutch	Victoria to Island Lake	2,832	10	А	L	
4046	22	3	PP	Churchill to Clark	Clark to Thatcher	147	10	А	L	
4047	15	3	PP	CSX	under 96	403	10	А	L	
4048	15	3	PP	1-96	Taft to RR	2,065	10	А	L	
4051	11	3	PP	Tollgate Woods	Steinbeck to west	164	10	А	L	
4052	11	3	PP	Tollgate Woods to Vista	Steinbeck to Sandstone	646	10	А	L	
4053	21	3	PP	Walden Simmons Orchard	Arcadia to Cidermill	1,137	10	А	L	
4054	22	3	PP	Legacy Park	10 Mile to Laurel	2,766	10	А	L	
4055	22	3	PP	Churchill to Novi Rd	Thatcher to Novi	1,624	10	А	L	
4063	16	3	PP	Taft Rd	GR to 96	1,373	10	А	L	

TABLE 4.2: Proposed Off-Road Recreational Pathways and On-Road Regional Pathway

No Mo Phase=: Former Top 20=0, Initial=1, Major Corridor=2, Neighborhood Connector=3 Surface: C=concrete, A=asphalt, D=dirt

Classification: L=local, R=regional, P=park PR=Planned Regional; PP=Planned Paved; PF= Planned Foot Trail; OR=On-Road Regional; DP=Dirt to be paved

	Sch	nedu	led Se	gment CIP Bud	dget Year					
Segment Item #	Section #	No Mo Phase	Type	Location	From / To	Length (ft.)	Width (ft.)	Surface	Classification	CIP Budget Year or Scheduled Segment Notes
4116	4	3	PR	Portsmouth	Pontiac Trail to Spring Lake	1,198	8	А	R	
4198	30	3	PP	Singh Trail	10 to 9 mile	10,106	10	А	L	
Off-Ro	ad Tra	ails &	Paths	Total		85,360				
Plann	ed O	n-Ro	ad Reg	gional						
4340	12	2	OR	Thirteen Mile S. side	M-5 to Meadowbrook	2,817	10	А	R	Metro Connector Phase 2
4348	16	3	OR	Beck E. side	GR north 250 ft	250	10	А	R	
4346	17	3	OR	Beck E. side	Providence to Grand River	2,200	10	А	R	
4347	9, 16	3	OR	Beck E. side & 12 Mile S. side	Bank, I-96, West Park	4,488	10	А	R	was seg 151 & 161
Planne	ed On	n-Roa	id Regi	ional Total		9,755				
Dirt Tra	ails to	be l	Paved							
4297	27	2	DP	Power Park		1,185	10	А	Ρ	
4298	27	2	OR	Power Park		853	10	А	Р	
4299	35	3	OR	Rotary Park		3,294	10	А	Ρ	
4300	35	3	OR	Chase Farms		596	10	А	Ρ	
4301	35	3	OR	Rotary Park		2,577	10	А	Ρ	
4302	35	3	OR	Chase Farms		2,831	10	А	Ρ	
4303	35	3	OR	Rotary Park		750	10	А	Ρ	
Dirt Tra	ails To	aved 1	fotal	12,086						

TABLE 4.3: P	TABLE 4.3: Proposed Crossings								
Crossing Item #	No Mo Phase	Proposed	Location	Notes					
5131	0	ramps crosswalks	Twelve Mile & Haggerty	NW to NE, NW to SW & SW to SE previously identified in PSPAP					
5133	0	ramps crosswalks	Wixom & Eleven Mile	Safe Routes to School project 2021					
5142	0	ramps crosswalks	Ten Mile & Churchill	NW to SW & NE to SE previously identified in PSPAP with ADA					

Crossing Item #	No Mo Phase	Proposed	Location	Notes
5059	1	ramps cross signals	M-5 & Fourteen Mile west	SW to SE with pathway seg 1
5060	1	ramps cross signals	M-5 & Fourteen Mile east	SW to SE with pathway seg 1; (NE to SE to Commerce completed 2020 – private dev.)
5061	1	crosswalk & signals	Haggerty & JR	NW to NE with seg 25
5064	1	ramps crosswalk	Twelve Mile & Meadowbrook south	SW-NW w/path seg 30
5001	2	mid-block	Novi & Algonquin	signage, ramps and crosswalk with neighborhood connector route seg 9067 mid- block crossing with road project
5012	2	mid-block	Meadowbrook north of Chattman	with local off road path seg 3020 & 3037
5039	2	bike crossing signs	Twelve Mile & West Park	with regional trail seg 122d
5048	2	mid-block	Taft & White Pines	signage, ramps and crosswalk with neighborhood connector route seg 9006 mid- block crossing with road project
5056	2	NW to SW & NE to SE	West Park & West	NW- SW w/regional seg 3049 NE-SE w/path seg
5002	3	mid-block	Nine Mile west of Center	signage, ramps and crosswalk with neighborhood connector route seg 9128 mid- block crossing with road project
5003	3	mid-block	Nine Mile & Ennishore	signage, ramps and crosswalk with local path seg 3034 or neighborhood connector route seg 9058 mid-block crossing with road project
5005	3	mid-block	Ten Mile west of Ripple Creek	with neighborhood connector route seg 9124
5006	3	mid-block	Ten Mile & Hampton Hill	with neighborhood connector route seg 9007 & 9070
5008	3	crosswalk & signs	Thirteen & Plateau	with neighborhood connector route 9052
5010	3	mid-block	Meadowbrook & Marks	signage, ramps and crosswalk and crosswalk with neighborhood connector route seg 9043 o
5011	3	mid-block	Novi & Galway	with neighborhood connector route seg 9071
5013	3	ramps signs	Nine Mile & Singh	with foot trail seg 3001
5015	3	mid-block	Wixom & Delmont	with neighborhood connector route seg 9016
5017	3	mid-block	Taft & Galway	signage, ramps and crosswalk with neighborhood connector route seg 9046 mid- block crossing with road project
5018	3	mid-block	Taft & Addington	signage, ramps and crosswalk with local off- road path seg 3022 mid-block crossing with roa project
5020	3	ramps cross signs	West Park & Bristol	with neighborhood connector route signage and crosswalk

Crossing Item #	No Mo Phase	Proposed	Location	Notes
5021	3	mid-block	Nine Mile & Darcey	signage, ramps and crosswalks with neighborhood connector route seg 9046 mid- block crossing with road project
5022	3	mid-block	Ten Mile & Simmons	with neighborhood connector route seg 9020
5023	3	mid-block	Fourteen Mile & Kingswood	with road project
5025	3	ramps cross signals	Twelve Mile & Twelve Oaks	with local off road trail seg 3025
5031	3	mid-block crossing	Twelve Mile & ITC path	with regional trail segment 3006
5032	3	mid-block crossing	Grand River & ITC path	with regional trail segment 3006
5036	3	ramps crosswalk	Eleven Mile & Arcadia	Safe Routes to School project 2021
5041	3	mid-block	Grand River & Fountain Park	with road project
5042	3	mid-block	Grand River west of Karim	with road project
5045	3	mid-block	Taft north of Byrne	with road project
5046	3	mid-block	Nine Mile west of Connemara	with road project
5047	3	mid-block	Taft & Dunbarton	with road project
5050	3	mid-block	Ten Mile & Bramblewood	with road project
5051	3	mid-block	Ten Mile & Linwood	with road project
5052	3	mid-block	Nine Mile & Autum Park	with road project
5053	3	mid-block	Beck north of Stratford	with road project
5054	3	mid-block or signals	Wixom & Glenwood or Deerfield	Completed. New traffic signal & non-motorized mid-block crossing
5055	3	mid-block	Novi & Ledgeview	with road project
5057	3	ramps crosswalk	Fourteen & Novi	SE to NE with road or ADA project
5058	3	ramps cross signal	Fourteen & Welch	with road or ADA project
5063	3	crosswalk signs	Beck & Tamarack	with road project

TABLE 4.4	TABLE 4.4: Proposed Neighborhood Connector Routes						
Segme nt Item	No Mo Master Plan Priority	Location	From/To	Length (ft.)	Notes		
9067	0	Algonquin Little Falls	Little Rapids west	2,521			
9060	0	Bristol	West Park to Pennington	1,713			
9113	0	Cabaret	Twelve Mile to Fountainwalk	2,427			

TABLE 4.4: Proposed Neighborhood	Connector Routes
----------------------------------	-------------------------

Segme nt Item	No Mo Master Plan Priority	Location	From/To	Length Notes (ft.)
# 9047	0	Chellenham	Novi west	2,120
9112	0	Dixon	Twelve Mile to 12 1/2 Mile	2,688
9071	0	Galway	Center to Novi	2,715
9069	0	High Meadow	Greening to Jonathan	1,017
9008	0	Jonathan	High Meadow to west end	297
9031	0	Village Wood	Heatherbrie to School	876
9049	0	Village Wood	School to Haggerty	3,720
9006	0	White Pine	Taft to Moorgate	2,778
9009	0	White Pine	Beck to Moorgate	3,488
9034	1	Addington	Taft to Devonshire	602
9019	1	Addington Jaslyn	Westmont 10 to Devonshire	2,917
9123	1	Bethany Cherry Hill	Brenda to Highlands	5,984
9124	1	Bethany Ripple Creek	MaudeLea to Brenda	3,238
9103	1	Broquet Glenn Haven	Meadowbrook to 8 Mile	4,287
9094	1	Center	Galway to Northville	483
9127	1	Christina Sussex	Sullivan to Churchill link	715
9021	1	Cidermill	Beck to Riverview Ln	3,972
9145	1	Clark	Eleven Mile south end	2,613
9082	1	Congress	Constitution to Capitol	759
9057	1	CortlandHickoryGrove	Ten Mile to Russet Power Park	1,596
9025	1	Eleven_Clark	Taft to Grand River	3,739
9140	1	Emerald Forest	school link to west end	1,037
9029	1	Flint	bend to Grand River	213
9028	1	Flint_Main	Potomic to bend in Flint	2,595
9046	1	Galway	Hillridge to Bradford of Novi	4,300
9075	1	Galway	Nine Mile to Dartmoor	530
9129	1	Galway	Center to Hillridge	621
9043	1	HeatherbraeMarks	Meadowbrook to Villagewood	6,138
9054	1	Kerri_Sullivan	West End to Christine	1,012
9072	1	Moorsgate	White Pine to Thornton School	713
9027	1	Potomic	Main to Congress	1,025
9020	1	RiverviewSimmons	Ten Mile to Cidermill	3,596
9126	1	SealyJosephBrenda	Eleven Mile to Bethany	4,604
9041	1	Seely_Old11	Eleven Mile to 275 trail	713
9056	1	ThatcherCavendish	Sussex link to 10 Mile	2,631
9090	2	Eleven Mile	Verizon access to Town Center	1,860
9125	2	Eleven Mile	Meadowbrook to Sealey	2,726
9053	2	Arcadia	Eleven Mile to end	1,569
9134	2	Arcadia	Cordoba to west end	1,675
9119	2	Bristol	West Park west part off road	3,060
9012	2	Brownstone	Meadowbrook to Hemingway	1,105
9058	2	Chase	Reindeer to 9 Mile	1,436

TABLE 4.4: Proposed N	leighborhood	Connector Routes
-----------------------	--------------	-------------------------

Segme nt Item	No Mo Master Plan Priority	Location	From/To	Length (ft.)	Notes
# 9026	2	Cresentwood Drakes Bay	Glenwood ReyesPoint loop	16,523	
9001	2	Eleven Mile	Meadowbrook to Verizon access	1,880	
9042	2	Ennishore Balcombe	Nine Mile to Chattman	2,699	
9044	2	Fawn Reindeer	Meadowbrook to Nine Mile	1,867	
9111	2	Garfield	ITC to Eight Mile	5,596	
9007	2	HamptonHill Ridge	Cherry Hill to Ten Mile	2,563	
9052	2	Liberty Montmorency	Chateau to LaRoi	2,435	
9128	2	NorthHill Midway	Dunbarton to Galway	3,983	
9011	2	Plateau Hemingway Wolf	Burroughs to Liberty	2,474	
9070	2	Quincey Tamara	Ten Mile to school	1,252	
9015	2	Reeds Pointe Kelsey	Drakes Bay to Wixom	1,894	
9066	2	Silvery	Borchart to Orchard Park cut	940	
9010	2	Steinbeck	Crane to Burroughs	1,418	
9098	2	Thatcher	at eyebrow	179	
9143	2	Thatcher	Clark link to Novi link	899	
9101	2	Town Center Main	Eleven Mile to Potomac	1,417	
9122	2	Twelve Oaks	East loop	4,093	
9133	2	Waverly Independence	Novi to Chateau link	581	
9121	3	12 1/2 Mile	All	2,696	
9013	3	12 Mile	Grand River to Napier	4,616	
9107	3	AlbertKnightsbridge	Twelve Mile Island Lake link	2,416	
9051	3	AmyLadeneSavoie	Orchard Hill link to Meridian	4,051	
9014	3	ApplebrookeRoberts	Deer Run to Nine Mile	2,885	
9018	3	CiderMill Sandpiper	Beck to ITC connector	2,688	
9110	3	Deer Run	Garfield to Applebrooke	2,238	
9016	3	Delmont	Wixom to Woodworth	1,545	
9093	3	Galway	Novi to Center	2,715	
9139	3	Hillside Sunday	Nine Mile to Roberts	2,242	
9132	3	Independance	Sleepy Hollow to Chateau link	606	
9106	3	KingswoodKingsley	Fourteen Mile Chateau link	2,380	
9138	3	LaurelTorino	Nine Mile to Links of Novi	3,531	
9142	3	Orchard Hill	Eight Mile to Whispering link	2,314	
9120	3	Sandstone	Novi to Tollgate link	2,040	
9104	3	SleepyHollow Colling	Independence to HaverHill link	1,743	
9136	3	Terra Del Mar	Ten Mile to Drakes Bay	2,900	
9017	3	Woodworth	Delmont to ITC loop	542	

Attachment B

Detail Maps of 2020-22 Top 20 Priority Segments Segments by Section Map

Rank 2: SEGMENT 81a (CIP 21-22)

Pathway south of Ten Mile from Meadowbrook Road to Willowbrook Estates: 2,529 ft.



LEGEND

- Future Pathway Major
 Future Sidewalk Major
 Future Pathway Multi-Use
 Under Construction or Scheduled for 2020-21
 Existing Major Pathway
 Existing Pathway Multi-Use
 Existing Major Sidewalk
 Boardwalks
 Developments
 Wetlands
 Woodlands
- Civic Center
- Hospital
- Library
- Post Office
- Places of Worship
- School
- Shopping Plaza
- 🚖 Hotels



295

City of Novi

590

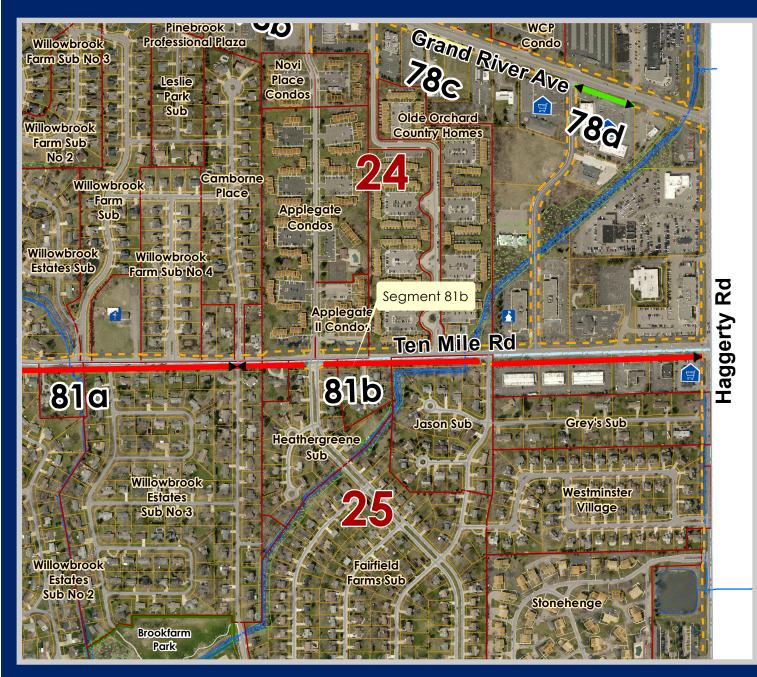


1.180 Fee

Map information depicted is not intended to replace or substitute for any official or primary source. This map was intended to meet National Map Accuracy Standards and use the most recent, accurate sources available to the people of the City of Novi. Boundary measurements and area calculations are approximate and should not be construed as survey measurements performed by a licensed Michigan Surveyor as defined in Michigan Public Act 132 of 1970 as amended. Pleased contact the City GIS Manager to confirm source and accuracy information related to this map.

Rank 3: SEGMENT 81b (CIP 21-22)

Pathway south of Ten Mile from Willowbrook Estates to Haggerty: 2,634 ft.



LEGEND

- Future Pathway Major
 Future Sidewalk Major
 Future Pathway Multi-Use
 Under Construction or Scheduled for 2020-21
 Existing Major Pathway
 Existing Pathway Multi-Use
 Existing Major Sidewalk
 Boardwalks
 Developments
 Wetlands
 Woodlands
- Civic Center Fire Station
- H Hospital
- 🚺 Library
- Post Office
- Places of Worship
- A School
- 😭 Shopping Plaza
- 🚖 Hotels



320

City of Novi

Dept. of Community Development City Hall / Civic Center 45175 W Ten Mile Rd Novi, MI 48375 cityofnovi.org

640 1,280 Feet

Map information depicted is not intended to replace or substitute for any official or primary source. This map was intended to meet National Map Accuracy Standards and use the most recent, accurate sources available to the people of the City of Novi. Boundary measurements and area calculations are approximate and should not be construed as survey measurements performed by a licensed Michigan Surveyor as defined in Michigan Public Act 132 of 1970 as amended. Pleased contact the City GIS Manager to confirm source and accuracy information related to this map.

Rank 4: SEGMENT 38 Sidewalk east of Beck from Eleven Mile to Grand River: 2,234 ft.



LEGEND

- 🕨 Future Pathway Major Future Sidewalk Major Future Pathway Multi-Use Under Construction or Scheduled for 2020-21 Existing Major Pathway Existing Pathway Multi-Use Existing Major Sidewalk Boardwalks **Developments** Wetlands Woodlands
- **Civic Center** Fire Station
- Η Hospital 6 Library

1

- Post Office
- đ Places of Worship
- School
- Shopping Plaza
- Hotels



410

City of Novi

820

Dept. of Community Development City Hall / Civic Center 45175 W Ten Mile Rd Novi, MI 48375 cityofnovi.org

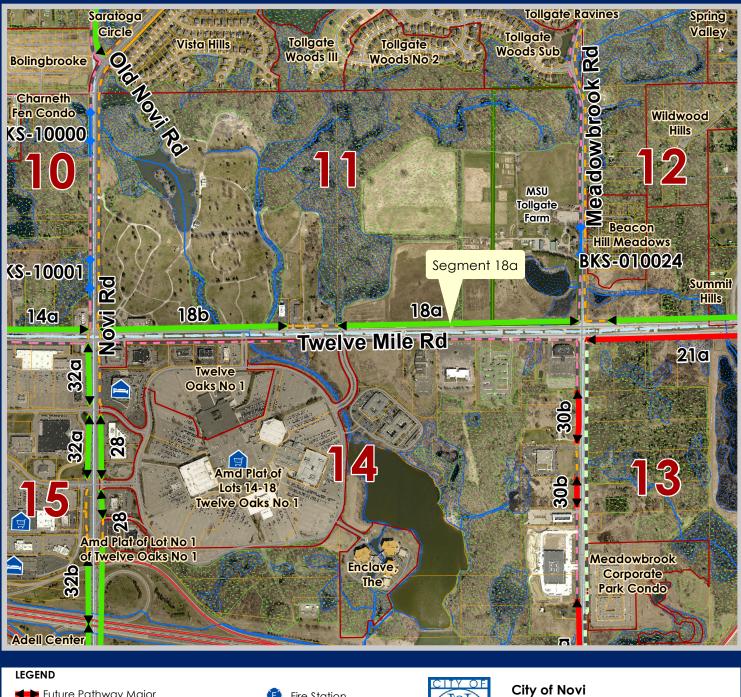



1.640 Fee

Map information depicted is not intended to replace or substitute for any official or primary source. This map was intended to meet National Map Accuracy Standards and use the most recent, accurate sources available to the people of the City of Novi. Boundary measurements and area calculations are approximate and should not be construed as survey measurements performed by a licensed Michigan Surveyor as defined in Michigan Public Act 132 of 1970 as amended. Pleased contact the City GIS Manager to confirm source and accuracy information related to this map.

Rank 5: SEGMENT 18a

Sidewalk north of Twelve Mile from Twelve Oaks to Meadowbrook: 2,613 ft.





Rank 6: SEGMENT 21a

Pathway south of Twelve Mile from Meadowbrook to Energy Way: 3,451 ft.



LEGEND

LEGEND						
Future Pathway Major	E	Fire Station	INT	City of Novi		
 Future Sidewalk Major Future Pathway Multi-Use Under Construction or Scheduled for 2019-20 		Hospital	NOV	Dept. of Community Development City Hall / Civic Center		
		Library		45175 W Ten Mile Rd Novi, MI 48375 cityofnovi.org		
		Post Office				
Existing Major Pathway			cityofnovi.org	cilyoinovi.org		
Existing Pathway Multi-Use	f	Places of Worship	ongomovilong			
Existing Major Sidewalk	f	Places of Worship-Hindu	0 550	1,100	2,200 Feet	
Boardwalks		School	Map information d	lepicted is not inter	nded to replace or substitute for	
Developments		Shopping - Major	, ,	,	s map was intended to meet s and use the most recent,	
Wetlands					people of the City of Novi.	
Woodlands	9	Shopping Plaza	,		ea calculations are approximate prvey measurements performed by	
Civic Center		Hotels	a licensed Michigan Surveyor as defined in Michigan Public Act of 1970 as amended. Pleased contact the City GIS Manager			
Map Author: Lindsay Bell Date: September 2, 2020 confirm source and accuracy information r						

Rank 6: SEGMENT 93b

Sidewalk north of Nine Mile from Taft to Plaisance: 619 ft.



LEGEND

- Future Pathway Major
 Future Sidewalk Major
 Future Pathway Multi-Use
 Under Construction or Scheduled for 2020-21
 Existing Major Pathway
 Existing Pathway Multi-Use
 Existing Major Sidewalk
 Boardwalks
 Developments
 Wetlands
 Woodlands
- Civic Center
- H Hospital
- Library
- Post Office
- Places of Worship
- A School
- 💼 🛛 Shopping Plaza
- 🚖 Hotels



387.5

City of Novi

Dept. of Community Development City Hall / Civic Center 45175 W Ten Mile Rd Novi, MI 48375 cityofnovi.org

775 1,550 Feet

Map information depicted is not intended to replace or substitute for any official or primary source. This map was intended to meet National Map Accuracy Standards and use the most recent, accurate sources available to the people of the City of Novi. Boundary measurements and area calculations are approximate and should not be construed as survey measurements performed by a licensed Michigan Surveyor as defined in Michigan Public Act 132 of 1970 as amended. Pleased contact the City GIS Manager to confirm source and accuracy information related to this map.

Rank 8: SEGMENT 153 Sidewalk east of Haggerty from City Limits to Taco Bell: 501 ft.



LEGEND

- Future Pathway Major
 Future Sidewalk Major
 Future Pathway Multi-Use
 Under Construction or Scheduled for 2020-21
 Existing Major Pathway
 Existing Pathway Multi-Use
 Existing Pathway Multi-Use
 Existing Major Sidewalk
 Boardwalks
 Developments
 Wetlands
 Woodlands
- Civic Center
- Fire Station
- Hospital
- 6 Library
- Post Office
- Places of Worship
- A School
- 💼 🛛 Shopping Plaza
- 🚖 Hotels



365

0

City of Novi

Dept. of Community Development City Hall / Civic Center 45175 W Ten Mile Rd Novi, MI 48375 cityofnovi.org



Map information depicted is not intended to replace or substitute for any official or primary source. This map was intended to meet National Map Accuracy Standards and use the most recent, accurate sources available to the people of the City of Novi. Boundary measurements and area calculations are approximate and should not be construed as survey measurements performed by a licensed Michigan Surveyor as defined in Michigan Public Act 132 of 1970 as amended. Pleased contact the City GIS Manager to confirm source and accuracy information related to this map.

Rank 9: SEGMENT 66Pathway south of Grand River from Sixth Gate to Main Street: 293 ft.



LEGEND

- Future Pathway Major
 Future Sidewalk Major
 Future Pathway Multi-Use
 Under Construction or Scheduled for 2020-21
 Existing Major Pathway
 Existing Pathway Multi-Use
 Existing Major Sidewalk
 Boardwalks
 Developments
 Wetlands
 Woodlands
- Civic Center
- Fire Station
- H Hospital
- Post Office
- Places of Worship
- School
- 💼 🛛 Shopping Plaza
- 🚖 Hotels



0

City of Novi

Dept. of Community Development City Hall / Civic Center 45175 W Ten Mile Rd Novi, MI 48375 cityofnovi.org

275 550



Map information depicted is not intended to replace or substitute for any official or primary source. This map was intended to meet National Map Accuracy Standards and use the most recent, accurate sources available to the people of the City of Novi. Boundary measurements and area calculations are approximate and should not be construed as survey measurements performed by a licensed Michigan Surveyor as defined in Michigan Public Act 132 of 1970 as amended. Pleased contact the City GIS Manager to confirm source and accuracy information related to this map.

Rank 10: SEGMENT 99a (CIP 25-26)

Pathway south of Ten Mile from Wixom to Valencia South Estates: 2,739 ft.



LEGEND

- Future Pathway Major
 Future Sidewalk Major
 Future Pathway Multi-Use
 Under Construction or Scheduled for 2020-21
 Existing Major Pathway
 Existing Pathway Multi-Use
 Existing Major Sidewalk
 Boardwalks
 Developments
 Wetlands
 Woodlands
- Civic Center
- H Hospital
- Post Office
- Places of Worship
- School
- Shopping Plaza
- 🚖 Hotels



410

City of Novi

820



1.640 Fee

Map information depicted is not intended to replace or substitute for any official or primary source. This map was intended to meet National Map Accuracy Standards and use the most recent, accurate sources available to the people of the City of Novi. Boundary measurements and area calculations are approximate and should not be construed as survey measurements performed by a licensed Michigan Surveyor as defined in Michigan Public Act 132 of 1970 as amended. Pleased contact the City GIS Manager to confirm source and accuracy information related to this map.

Rank 11: SEGMENT 68

Pathway south of Grand River from Funeral Home to Jaguar property: 457 ft.



LEGEND

- Þ Future Pathway Major Future Sidewalk Major Future Pathway Multi-Use Under Construction or Scheduled for 2020-21 Existing Major Pathway Existing Pathway Multi-Use Existing Major Sidewalk Boardwalks **Developments** Wetlands Woodlands
- **Civic Center** Fire Station
- Hospital Η 6 Library

Ы

- Post Office
- đ Places of Worship
- \mathbf{A} School
- Shopping Plaza
- Hotels



City of Novi Dept. of Community Development

City Hall / Civic Center 45175 W Ten Mile Rd Novi, MI 48375 cityofnovi.org

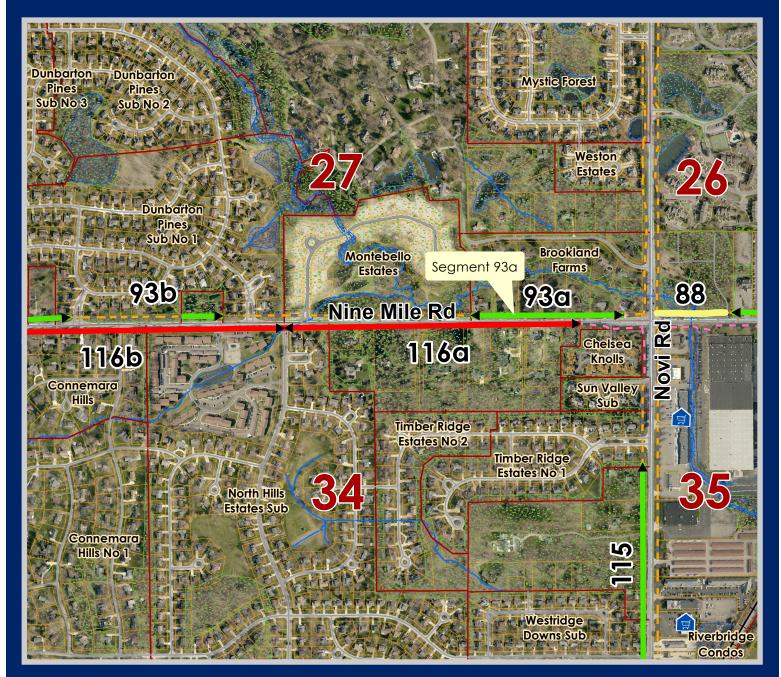
1.100 Fee

275 Map information depicted is not intended to replace or substitute for any official or primary source. This map was intended to meet National Map Accuracy Standards and use the most recent, accurate sources available to the people of the City of Novi. Boundary measurements and area calculations are approximate and should not be construed as survey measurements performed by a licensed Michigan Surveyor as defined in Michigan Public Act 132 of 1970 as amended. Pleased contact the City GIS Manager to confirm source and accuracy information related to this map.

550

Rank 12: SEGMENT 93a

Sidewalk north of Nine Mile from Montebello Estates to Novi: 1,122 ft.



LEGEND

- Future Pathway Major
 Future Sidewalk Major
 Future Pathway Multi-Use
 Under Construction or Scheduled for 2020-21
 Existing Major Pathway
 Existing Pathway Multi-Use
 Existing Major Sidewalk
 Boardwalks
 Developments
 Wetlands
 Woodlands
- Civic Center Fire Station
- H Hospital
- Library
- Post Office
- Places of Worship
- A School
- 💼 🛛 Shopping Plaza
- 🚖 Hotels



387.5

City of Novi

Dept. of Community Development City Hall / Civic Center 45175 W Ten Mile Rd Novi, MI 48375 cityofnovi.org

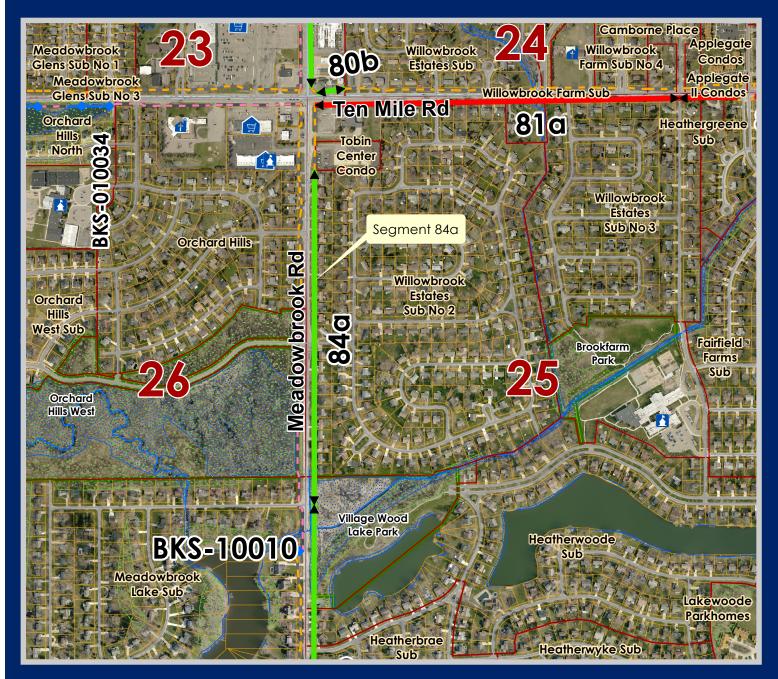
775 1,550 Feet



Map information depicted is not intended to replace or substitute for any official or primary source. This map was intended to meet National Map Accuracy Standards and use the most recent, accurate sources available to the people of the City of Novi. Boundary measurements and area calculations are approximate and should not be construed as survey measurements performed by a licensed Michigan Surveyor as defined in Michigan Public Act 132 of 1970 as amended. Pleased contact the City GIS Manager to confirm source and accuracy information related to this map.

Rank 13: SEGMENT 84a

Sidewalk east of Meadowbrook from Ten Mile to Chattman: 2,323 ft.



LEGEND

- Future Pathway Major
 Future Sidewalk Major
 Future Pathway Multi-Use
 Under Construction or Scheduled for 2020-21
 Existing Major Pathway
 Existing Pathway Multi-Use
 Existing Major Sidewalk
 Boardwalks
 Developments
 Wetlands
 Woodlands
- Fire StationH Hospital
- Library

11

- Post Office
- Places of Worship

Civic Center

- School
- 💼 Shopping Plaza
- 🚖 Hotels



365

City of Novi

Dept. of Community Development City Hall / Civic Center 45175 W Ten Mile Rd Novi, MI 48375 cityofnovi.org

730 1,460 Feet

Map information depicted is not intended to replace or substitute for any official or primary source. This map was intended to meet National Map Accuracy Standards and use the most recent, accurate sources available to the people of the City of Novi. Boundary measurements and area calculations are approximate and should not be construed as survey measurements performed by a licensed Michigan Surveyor as defined in Michigan Public Act 132 of 1970 as amended. Pleased contact the City GIS Manager to confirm source and accuracy information related to this map.

Rank 13 (b): SEGMENT 72

Pathway north of Grand River from Town Center to Amstaff Building: 677 ft.



LEGEND

- Future Pathway Major
 Future Sidewalk Major
 Future Pathway Multi-Use
 Under Construction or Scheduled for 2020-21
 Existing Major Pathway
 Existing Pathway Multi-Use
 Existing Major Sidewalk
 Boardwalks
 Developments
 Wetlands
 Woodlands
- Civic Center
 Fire Station
 Hospital
- H Hospita
- Post Office
- Places of Worship
- 🚹 School
- 💼 🛛 Shopping Plaza
- 🚖 Hotels



City of Novi

Dept. of Community Development City Hall / Civic Center 45175 W Ten Mile Rd Novi, MI 48375 cityofnovi.org

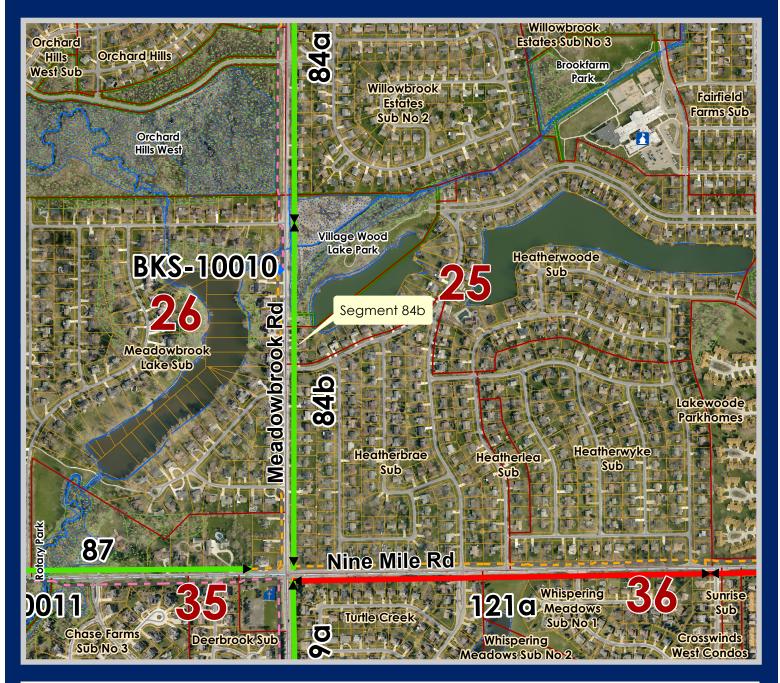
320 640 1,280 Feet



Map information depicted is not intended to replace or substitute for any official or primary source. This map was intended to meet National Map Accuracy Standards and use the most recent, accurate sources available to the people of the City of Novi. Boundary measurements and area calculations are approximate and should not be construed as survey measurements performed by a licensed Michigan Surveyor as defined in Michigan Public Act 132 of 1970 as amended. Pleased contact the City GIS Manager to confirm source and accuracy information related to this map.

Rank 15: SEGMENT 84b

Sidewalk east of Meadowbrook from Nine Mile to Chattman: 2,380 ft.



LEGEND

Woodlands

- Future Pathway Major
 Future Sidewalk Major
 Future Pathway Multi-Use
 Under Construction or Scheduled for 2020-21
 Existing Major Pathway
 Existing Pathway Multi-Use
 Existing Major Sidewalk
 Boardwalks
 Developments
 Wetlands
- Civic Center
- Hospital
- Library
- Post Office
- Places of Worship
- 🚹 School
- 💼 🛛 Shopping Plaza
- 🚖 Hotels



365

City of Novi

730



1.460 Feet

Map information depicted is not intended to replace or substitute for any official or primary source. This map was intended to meet National Map Accuracy Standards and use the most recent, accurate sources available to the people of the City of Novi. Boundary measurements and area calculations are approximate and should not be construed as survey measurements performed by a licensed Michigan Surveyor as defined in Michigan Public Act 132 of 1970 as amended. Pleased contact the City GIS Manager to confirm source and accuracy information related to this map.

Rank 16: SEGMENT 90 (CIP 25-26)

Pathway south of Ten Mile from Maly Dental to Novi Ridge Apts: 2,122 ft.



LEGEND

- Future Pathway Major
 Future Sidewalk Major
 Future Pathway Multi-Use
 Under Construction or Scheduled for 2020-21
 Existing Major Pathway
 Existing Pathway Multi-Use
 Existing Major Sidewalk
 Boardwalks
 Developments
 Wetlands
 Woodlands
- Civic Center
- Hospital
- Library
- Post Office
- Places of Worship
- School
- 💼 Shopping Plaza
- 🚖 Hotels



365

City of Novi

Dept. of Community Development City Hall / Civic Center 45175 W Ten Mile Rd Novi, MI 48375 cityofnovi.org

730 1,460 Feet

Map information depicted is not intended to replace or substitute for any official or primary source. This map was intended to meet National Map Accuracy Standards and use the most recent, accurate sources available to the people of the City of Novi. Boundary measurements and area calculations are approximate and should not be construed as survey measurements performed by a licensed Michigan Surveyor as defined in Michigan Public Act 132 of 1970 as amended. Pleased contact the City GIS Manager to confirm source and accuracy information related to this map.

Rank 17: SEGMENT 58b Sidewalk east of Beck from Cider Mill to Sierra: 2,553 ft.



LEGEND

- Future Pathway Major
 Future Sidewalk Major
 Future Pathway Multi-Use
 Under Construction or Scheduled for 2020-21
 Existing Major Pathway
 Existing Pathway Multi-Use
 Existing Major Sidewalk
 Boardwalks
 Developments
 Wetlands
 Woodlands
- Fire Station
- H Hospital

- Post Office
- Places of Worship

Civic Center

- 🚹 School
- 💼 🛛 Shopping Plaza
- 🚖 Hotels



410

City of Novi

820

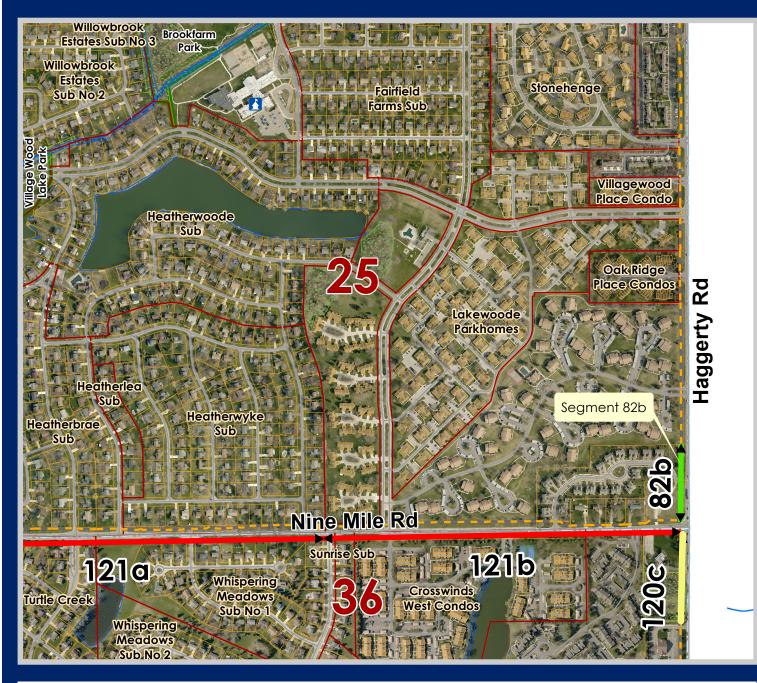
Dept. of Community Development City Hall / Civic Center 45175 W Ten Mile Rd Novi, MI 48375 cityofnovi.org

1,640 Feet

Map information depicted is not intended to replace or substitute for any official or primary source. This map was intended to meet National Map Accuracy Standards and use the most recent, accurate sources available to the people of the City of Novi. Boundary measurements and area calculations are approximate and should not be construed as survey measurements performed by a licensed Michigan Surveyor as defined in Michigan Public Act 132 of 1970 as amended. Pleased contact the City GIS Manager to confirm source and accuracy information related to this map.

Rank 18: SEGMENT 82b

Sidewalk west of Haggerty from Nine Mile to Novi Ridge Apts: 539 ft.



LEGEND

- Future Pathway Major
 Future Sidewalk Major
 Future Pathway Multi-Use
 Under Construction or Scheduled for 2020-21
 Existing Major Pathway
 Existing Pathway Multi-Use
 Existing Major Sidewalk
 Boardwalks
 Developments
 Wetlands
 Woodlands
- Civic Center
- Fire Station
- H Hospital
- Post Office
- Places of Worship
- School
- 💼 🛛 Shopping Plaza
- 🚖 Hotels



City of Novi

Dept. of Community Development City Hall / Civic Center 45175 W Ten Mile Rd Novi, MI 48375 cityofnovi.org



Map information depicted is not intended to replace or substitute for any official or primary source. This map was intended to meet National Map Accuracy Standards and use the most recent, accurate sources available to the people of the City of Novi. Boundary measurements and area calculations are approximate and should not be construed as survey measurements performed by a licensed Michigan Surveyor as defined in Michigan Public Act 132 of 1970 as amended. Pleased contact the City GIS Manager to confirm source and accuracy information related to this map.

Rank 19: SEGMENT 18b

Sidewalk north of Twelve Mile from Novi Road to Twelve Oaks: 2,027 ft.



LEGEND

💶 Future Pathway Major	🚺 Fire Station		City of Novi		
◄► Future Sidewalk Major	H Hospital		Dept. of Community Development City Hall / Civic Center		
Future Pathway Multi-Use	Library		45175 W Ten Mile	e Rd	
Under Construction or Scheduled for 2019-20		NOVI	Novi, MI 48375		
Existing Major Pathway	Places of Worship	cityofnovi.org	cityofnovi.org		
Existing Pathway Multi-Use					
Existing Major Sidewalk	Places of Worship-Hindu	0 500	1,000	2,000 Feet	
Boardwalks	School	Map information (depicted is not intenc	ded to replace or substitute for	
Developments	📄 Shopping - Major	<i>'</i>	,	map was intended to meet and use the most recent,	
🚟 Wetlands		accurate sources	s available to the p	eople of the City of Novi.	
🔢 Woodlands	🛒 Shopping Plaza	,		calculations are approximate measurements performed by	
Civic Center	Hotels	a licensed Michig	an Surveyor as define	ed in Michigan Public Act 132 act the City GIS Manager to	
Map Author: Lindsay Bell Date: September 2, 202	confirm source and accuracy information related to this map.				

Rank 20: SEGMENT 58a

Sidewalk east of Beck from Ashley to Cider Mill: 1,228 ft.



LEGEND

- Future Pathway Major
 Future Sidewalk Major
 Future Pathway Multi-Use
 Under Construction or Scheduled for 2020-21
 Existing Major Pathway
 Existing Pathway Multi-Use
 Existing Major Sidewalk
 Boardwalks
 Developments
 Wetlands
 Woodlands
- Fire Station
 Hospital
 Library
 Post Office
 Places of Worship

Civic Center

- 🚹 School
- 💼 🛛 Shopping Plaza
- 🚖 Hotels
- CITY OF NOVI cityofnovi.org

410

City of Novi



Map information depicted is not intended to replace or substitute for any official or primary source. This map was intended to meet National Map Accuracy Standards and use the most recent, accurate sources available to the people of the City of Novi. Boundary measurements and area calculations are approximate and should not be construed as survey measurements performed by a licensed Michigan Surveyor as defined in Michigan Public Act 132 of 1970 as amended. Pleased contact the City GIS Manager to confirm source and accuracy information related to this map.

Rank 21: SEGMENT 52a Pathway south of Eleven Mile from Wixom to ITC Corridor: 2,566 ft.



LEGEND

- Future Pathway Major
 Future Sidewalk Major
 Future Pathway Multi-Use
 Under Construction or Scheduled for 2020-21
 Existing Major Pathway
 Existing Pathway Multi-Use
 Existing Major Sidewalk
 Boardwalks
 Developments
 Wetlands
 Woodlands
- Fire StationHospital

Civic Center

Library

R

- Post Office
- Places of Worship
- School
- Shopping Plaza
- 🚖 Hotels



410

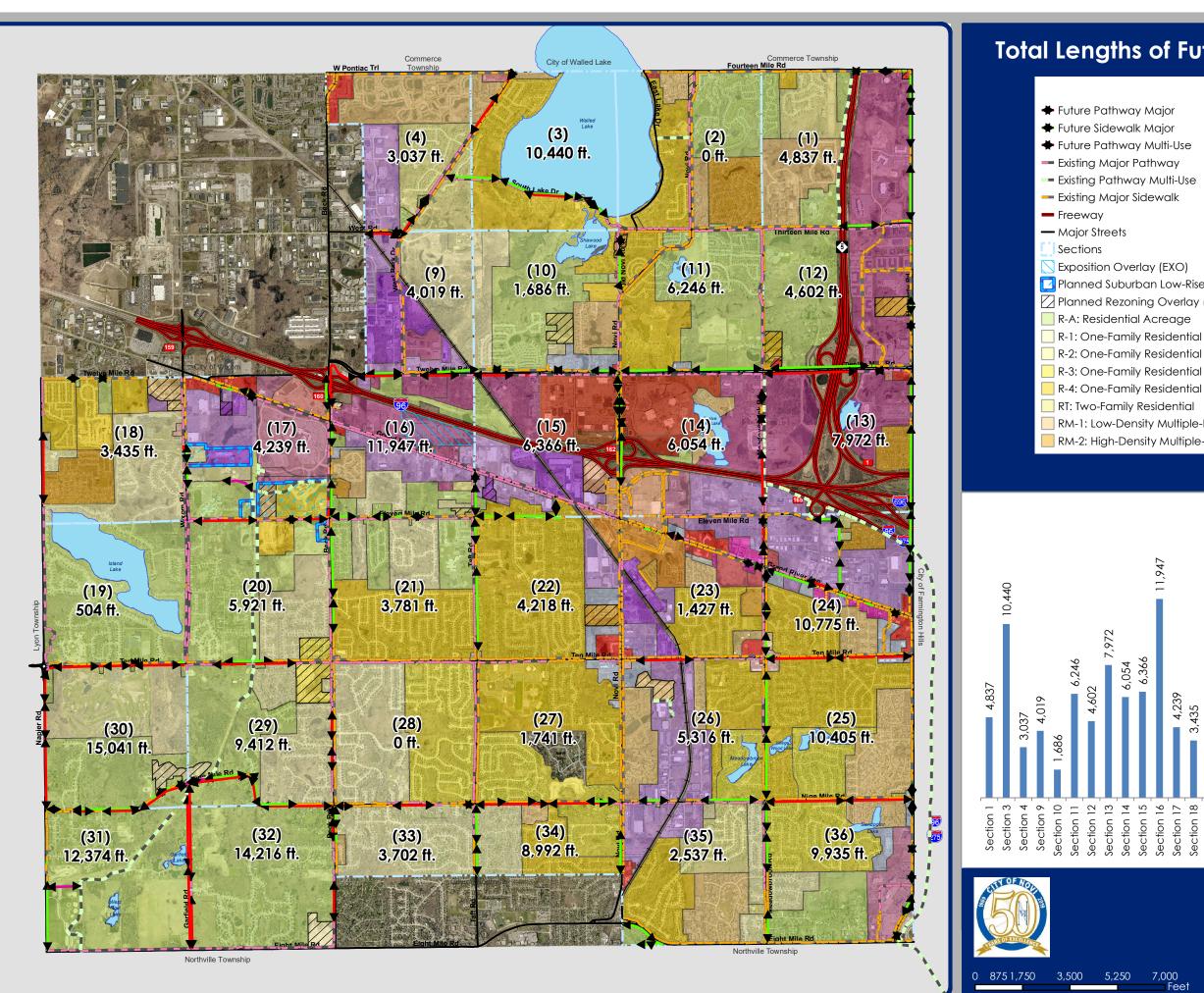
City of Novi

820



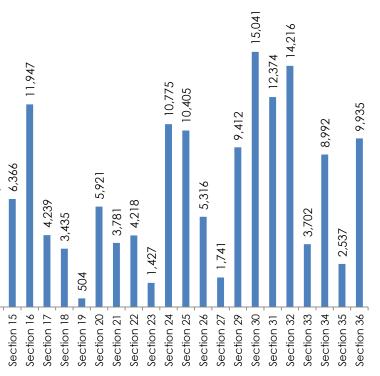
1.640 Fee

Map information depicted is not intended to replace or substitute for any official or primary source. This map was intended to meet National Map Accuracy Standards and use the most recent, accurate sources available to the people of the City of Novi. Boundary measurements and area calculations are approximate and should not be construed as survey measurements performed by a licensed Michigan Surveyor as defined in Michigan Public Act 132 of 1970 as amended. Pleased contact the City GIS Manager to confirm source and accuracy information related to this map.



Total Lengths of Future Segments by Section





Date Created: October 6, 2020; Created by: Lindsay Bell Copyright 2020, City of Novi, Michigan

No part of this product shall be reproduced or transmitted in any form or any means, electronic or mechanical, for any purpose without prior written permission from the City of Novi

This map complies with the National Map Accuracy Standards. The City of Novi and its Department of Information Technology assume no legal responsibility for the content and/or inappropriate use of this

