

CITY of NOVI CITY COUNCIL

Agenda Item 5 August 13, 2007

SUBJECT Consideration of Zoning Map Amendment 18.670 with Planned Rezoning Overlay (PRO) SP 07-22 from the applicant, Haggerty Road Development, to rezone property located east of Haggerty Road, north of Eight Mile Road FS, Freeway Service District to B-3, General Business and consideration of the PRO Concept Plan. The subject property is 0.41 acres.

SUBMITTING DEPARTMENT: Community Development Department - Planning

CITY MANAGER APPROVAL

BACKGROUND INFORMATION:

The petitioner is requesting consideration of a Planned Rezoning Overlay (PRO), in conjunction with rezoning request 18.670. The PRO acts as a zoning map amendment, creating a "floating district" with a conceptual plan attached to the rezoning of the parcel. As a part of the PRO, the underlying zoning is changed, in this case to B-3 as requested by the applicant, and the applicant enters into a PRO Agreement with the City, whereby the City and applicant agree to any deviations to the applicable ordinances and tentative approval of a conceptual plan for development for the site. After final approval of the PRO plan and agreement, the applicant will submit for Preliminary and Final Site Plan under the typical review procedures. The PRO runs with the land, so future owners, successors, or assignees are bound by the terms of the agreement, absent modification by the City of Novi. If the development has not begun within two years, the PRO concept plan expires and the agreement becomes void.

The parcel in question is vacant land located on the east side of Haggerty Road, north of Eight Mile Road in Section 36 of the City of Novi. The property totals 0.48 acres and contains an existing 20' wide utility easement which runs north and south through the center of the property. The current zoning of the property is FS, Freeway Service District. The rezoning request has been reviewed under a separate letter for the B-3, General Business District.

The applicant is proposing a 2500 square foot office or retail building on the site. The rezoning to B-3, General Business is requested to allow the office use, or a retail use that would not normally be associated with or provide service to the nearby freeway. The applicant has provided building elevations showing two options for either a retail or office use.

As part of the PRO, the applicant is required to provide a public benefit that would demonstrate more than just the usual benefits associated with standard rezoning and development of the property. The public benefit was recently updated based on further research and investigation by the applicant. In summary, the developer has proposed to extend the public sidewalk along the property to the south for a distance of approximately 180 feet to connect to the existing Taco Bell sidewalk, with additional landscaping to be provided within the right-of-way, or will provide landscaping along the City-owned detention basin property to the west. For additional items listed as public benefits and for the PRO conditions, please see the attached Planned Rezoning Overlay Conditions, as provided by the applicant.

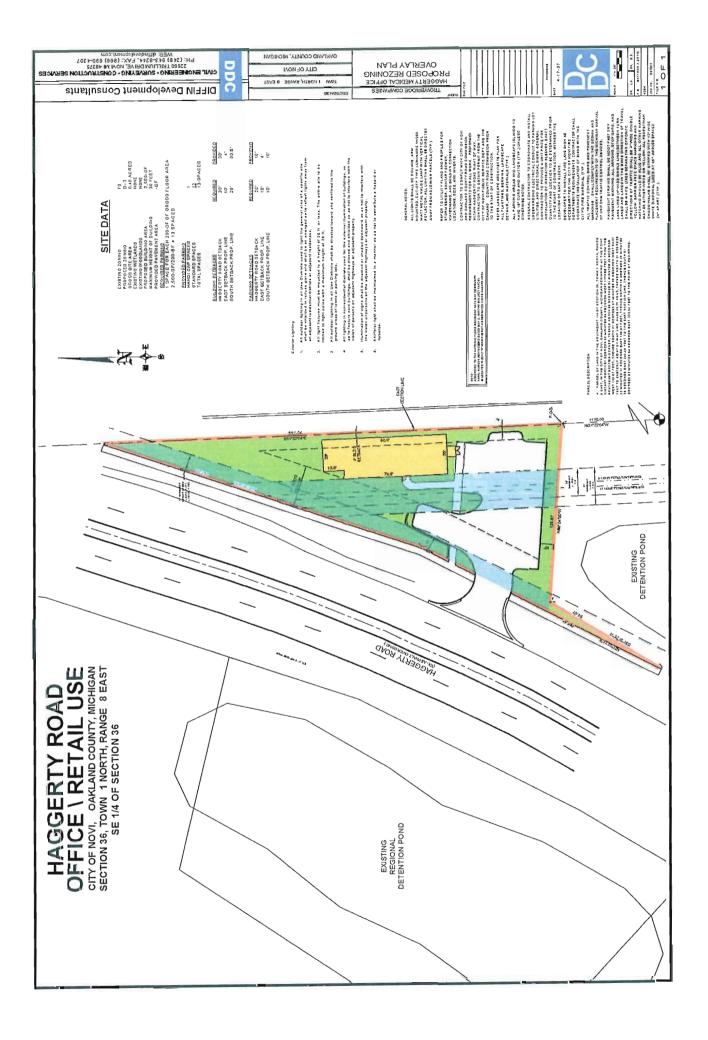
This matter was brought before the Planning Commission for a public hearing and their recommendation on June 28, 2007. At that time, the Planning Commission made a positive recommendation for the Haggerty Road Development PRO in conjunction with Rezoning 18.670.

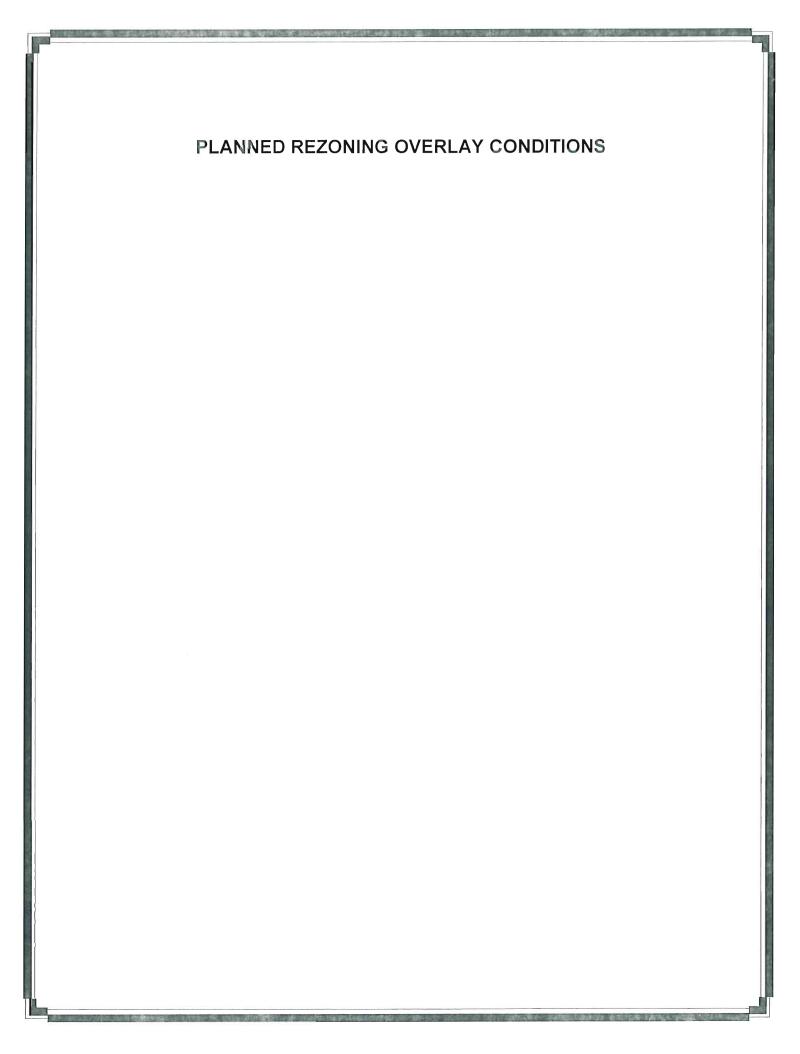
RECOMMENDED ACTION: Approval of Zoning Map Amendment 18.670 with Planned Rezoning Overlay (PRO) SP07-22 from the applicant, Haggerty Road Development, to rezone property located east of Haggerty Road, north of Eight Mile Road FS, Freeway Service District to B-3, General Business and consideration of the PRO Concept Plan, subject to the conditions listed in the staff and consultant review letters for the reasons stated in the Planning Review Letter.

	1	2	Υ	N
Mayor Landry				
Mayor Pro Tem Capello				
Council Member Gatt				
Council Member Margolis				

	1	2	Υ	N
Council Member Mutch				
Council Member Nagy				
Council Member Paul				







Planned Rezoning Overlay Conditions

Item 1 – Bulk Area, Landscaping, Buffering, Architecture

1. The location, size, height or other measure for and/or of buildings, structures, improvements, set backs, landscaping, buffers, design, architecture and other features shown on the PRO Plan.

Building to be placed along the east property line with adjacent parking located at the south end of the parcel. The maximum building height would be 30'. There will be only one building on the site. The site will be improved from a vacant site with an open ditch to a nicely landscaped building with 13 parking spaces. The front yard building setback will be 30', rear yard building setback will be 20', and we are requesting a 4' side yard building setback along the east property line near the hotel, which is in Farmington Hills. The front parking setback would be 20' except for the drive entrance and fire truck turn around area (approx. 50' long) which would have a 10' setback. Parking along the south property line would be setback 10' and the parking would be setback 4' along the east property line. Landscaping would be provided per city standards except the buffer strip along the fire truck turn around area would be 10'. A 3' high stacked stone or decorative block retaining wall would be constructed along the fire truck turn around area only, to provide the required 3' berm height. A 3' high berm would be constructed along the remainder of the frontage. Building design and architecture shall be submitted for approval at a later date.

Item 2 - Density & Intensity

2. Specification of maximum density or intensity of development and/or use, expressed in terms fashioned for the particular development and/or use, for example, and in no respect by way of limitation, units per acre, maximum usable floor area, hours of operation, and the like.

The maximum usable floor area of building would be 2,500 square feet.

Item 3 – Natural Resources

3. Preservation of natural resources and/or features.

No regulated woodland or wetlands currently exist on the site.

Item 4 - Drainage

4. Facilities to address drainage/water quality.

Storm water detention facilities shall be designed and constructed meeting the Oakland County Drain Commissioners requirements for a 100 year storm event. Storm water shall be detained onsite most likely with some subsurface detention and will be discharged at an agricultural rate into the Haggerty Road storm sewer and regional detention area. A storm water quality structure to eliminate pollutants and particles shall be provided prior to the discharge of the storm water into the proposed detention area. The existing drainage ditch shall be enclosed and catch basins provided within the Haggerty Road right-of-way and will connect to the existing storm sewer down stream.

Item 5 - Traffic Issues

5. Facilities to address traffic issues.

The site is planned to have 13 parking spaces, and the proposed driveway is approx. 330' from the neighboring drive approach to the north of the site and approx. 340' from the traffic signal at Haggerty and Orchard Hill Place. No drive approaches are located in this vicinity on the west side of Haggerty road so there will be no issues with turning conflicts from the site. The site will contribute more traffic to Haggerty Road than it did as a vacant site but the amount of traffic generated from the site will be insignificant and far less that the possible traffic that might be created by uses allowed under the current FS zoning.

Item 6 – Preserved Open Space

6. Preservation of open space.

No preserved open space as defined by the zoning ordinance is proposed with this development.

Item 7 – Facility and Property Maintenance

7. A written understanding for permanent maintenance of natural resources, features, and/or facilities to address drainage/water quality, traffic, open space and/or other features or improvements; and, provision for authorization and finance of maintenance by or on behalf of the City in the event the property owner(s) fail(s) to timely perform after notice.

Maintenance will be performed for on site improvements by the property owner. A mechanism can also be established within the agreement which under certain conditions would give the City the right to perform maintenance on these facilities and access the property owners if the commercial property owners or the condominium association fails to perform their maintenance obligations.

Item 8 - Other Provisions Proposed By Applicant

8. Other provisions proposed by the applicant and approved by the City.

None

Item 9 - Signage, Lighting, Landscaping, Building Materials

9. Signage, lighting, landscaping, building materials for the exterior of some or all structures.

These items will be constructed per City requirements.

Item 10 – Permissible Uses of Property

10. Permissible uses of the property.

All retail business or service establishments uses as follows:

- a. Any retail business whose principal activity is the sale of merchandise in an enclosed building,
- b. Any service establishment of an office, showroom or workshop nature of a decorator, dressmaker, tailor, bridal shop, art gallery, interior designer or similar establishment that requires a retail adjunct.
- c. Restaurants (sit down), or other places serving food or beverage.

Generally recognized retail businesses which supply commodities on the premises, such as but not limited to: groceries, meats, dairy products, baked goods or other specialty food products, drugs, dry goods, clothing and notions or hardware.

Personal service establishments which perform services on the premises, such as but not limited to: repair shops (watches, radio, television, shoe and etc.), tailor shops, beauty parlors or barbershops, and photographic studios.

Dry cleaning establishments, or pick-up stations, dealing directly with the consumer. Central dry cleaning plants serving more than one retail outlet shall be prohibited.

Business establishments which perform services on the premises, such as but not limited to: banks, loan companies, insurance offices and real estate offices.

Professional services including the following: offices of doctors, dentists and similar or allied professions.

Post office and similar governmental office buildings, serving persons living in the adjacent residential area.

Instructional centers for music, art, dance, crafts, martial arts, exam preparation and similar instruction.

Veterinary hospitals or clinics, provided all activities are conducted within a totally enclosed building and provided further that all buildings are set back at least two hundred (200) feet from abutting residential districts on the same side of the street.

Office buildings of any of the following occupations: executive, administrative, professional, accounting, writing, clerical, drafting, sales and medical offices, including laboratories and clinics.

Other uses similar to the above uses.

Uses Removed from District:

Off-street parking lots.

All retail business or service establishments uses as follows:

- c. Restaurants having the character of a drive in or having a drive-through window
- d. Theaters, assembly halls, concert halls, museums or similar places of assembly when conducted completely within enclosed buildings.
- e. Business schools and colleges or private schools operated for profit.

Day Care Centers and Adult Day Care Centers provided that all of the conditions contained within subsection 1102.4 are met.

Private clubs, fraternal organizations and lodge halls.

Hotels and motels, provided the site does not abut a residential district.

Gasoline service station for the sale of gasoline, oil and minor accessories only, and where no major repair work is done, other than incidental services, but not including steam cleaning or undercoating, vehicle body repair, painting, tire recapping, engine rebuilding, auto dismantling, upholstering, auto glass work, and such other activities whose external effects could adversely extend beyond the property line:

Auto wash when completely enclosed in a building.

Bus passenger stations.

New and used car salesroom, showroom, or office, except trucks and heavy off-road construction equipment.

Tattoo parlors, which are defined as business establishments where persons engage in any method of placing designs, letters, scrolls, figures, symbols or any other marks upon or under the skin with ink or any other permanent substance resulting in coloration of the skin by the aid of needles or any other instruments designed to touch or puncture the skin.

Publicly owned and operated parks, parkways and outdoor recreational facilities.

Outdoor space for exclusive sale of new or used automobiles, campers, recreation vehicles, mobile homes, or rental of trailers or automobiles, all subject to the following:

Business in the character of a drive-in or open front store, subject to the following conditions:

Plant materials nursery for the retail sale of plant materials and sales of lawn furniture, playground equipment and garden supplies subject to the following conditions:

Public or private indoor recreational facilities, including, but not limited to, health and fitness facilities and clubs, swimming pools, tennis and racquetball courts, roller skating facilities, ice skating facilities, soccer facilities, baseball and softball practice areas, indoor archery ranges and similar indoor recreational uses, and private outdoor recreational facilities, including, but not limited to, playfields, playgrounds, soccer fields, swimming pools, tennis and racquetball courts and ice skating facilities.

Mini-lube or quick oil change establishments, including the sale of oil and minor accessories only, and where no sale of gasoline or major repair work is done, other than incidental services, but not including steam cleaning or undercoating, vehicle body repair, painting, tire recapping, engine rebuilding, auto dismantling, upholstering, auto glass work, and such other activities whose external effects could adversely extend beyond the property line. Such establishments shall be subject to the following requirements:

Gasoline service station and automobile repair, subject to standards at Section 1402.1, parking garages, and bus passenger stations.

Motels, hotels and transient lodging facilities but not including tent sites and campgrounds, provided that each living unit shall not contain less than two hundred fifty (250) square feet of floor area, and provided further that no unit shall be occupied as a permanent residence.

Public Benefit

- 1. The public would benefit from the commercial tax base that would be generated from the site if developed. Under the existing condition the site is vacant and does not currently produce any significant tax revenue for the City's residence.
- 2. The public would benefit from the beatification that would result from the development of the site. Under the existing condition the site is an un-maintained eye sore of weeds, gravel, with a drainage ditch along the entire property frontage of Haggerty Road. The site will be bermed and landscape along the Haggerty Road frontage meeting the current City of Novi landscaping requirements. The drainage ditch will be enclosed with storm sewer, filled in, and planted with grass, perennial flowers, and other landscaping.
- 3. The public will benefit from the new side walk that will be installed along Haggerty Road which will connect to the existing side walk north of the site.
- 4. The public will benefit from the services, products, and new jobs the tenants of the new building will bring to the City.
- 5. The public will benefit from the proposed drainage improvements along Haggerty Road. The existing drainage ditch will be enclosed with storm sewer which will provide better storm water drainage and less maintenance then the existing ditch requires. Curbing will be installed along Haggerty Road to better direct the roadway runoff to the detention pond located south of the site.
- 6. Developer agrees to extend public sidewalk within the Haggerty Road right-of-way along the adjacent property between the subject parcel and the existing sidewalk located at 21090 Haggerty Road (Taco Bell) approx. 180-lf. The developer also agrees to provide landscaping along this 180-lf of road frontage within the road right-of-way with County Road Commission approval. If approvals are not granted for such additional landscaping to be provided within the right-of-way, the developer agrees to provide equivalent amount of said landscaping along the west side of Haggerty Road on the City owned property. A mutually agreed amount of landscaping as determined between the developer and the City shall be provided. The City shall be responsible for maintaining the publicly donated portion of sidewalk and landscaping.

PLANNING REVIEW FOR REZONING 18.670



PLAN REVIEW CENTER REPORT

April 3, 2007

Planning Review

Anthony Randazzo

Zoning Map Amendment 18.670

Petitioner

Mr. Anthony Randazzo

Review Type

Rezoning Request from FS (Freeway Service) to B-3 (General Business)

Property Characteristics

Site Location: Nort

North of Eight Mile Road, East of Haggerty Road

Site Zoning:

FS, Freeway Service

Adjoining Zoning:

North: Haggerty Road, OSC; East: ES (City of Farmington

Hills); West: OSC; South: FS

Current Site Use:

Vacant Land

Adjoining Uses:

Northwest: Haggerty Road, Pump House, Michigan Heritage Bank; Northeast: Benihana, Coney Island (Farmington Hills); West: Regional detention basin, Sheraton Hotel (further west); South: Detention basin, Taco Bell (further

500

south); East: Hotel under construction (Farmington Hills)

School District:


Novi Community School District

Site Size:

0.48 acres

Project Summary

The petitioner is requesting the rezoning of a property on the east side of Haggerty Road, north Eight Mile Road and west of Interstate 275 in Section 36 of the City of Novi. The 0.48 acres under review are currently zoned FS, Freeway Service. The applicant has requested a rezoning of the parcel to B-3, General Business. The applicant has indicated that the rezoning is being requested to facilitate the construction of an office building on the site in the future, which is not a permitted use in the FS zoning district. Many of the commercial and automotive uses permitted in the B-3 district are also permitted in



the FS district. (See chart on Page 5). The Planned Rezoning Overlay was discussed with the applicant. However due to the small size of the property and lack of natural features it is not a viable option.

Recommendation

Staff **recommends approval** of the proposed Zoning Map Amendment, which would rezone the property from FS, Freeway Service, to B-3, General Business. The rezoning request is consistent with the Master Plan for Land Use, which recommends Community Commercial land uses zoning on the parcel. Approval is recommended for the following reasons.

- The requested zoning is in compliance with the Master Plan for Land Use, which calls for community commercial land uses on the property.
- The request to rezone the property to B-3 would allow the submittal of a site plan to meet the one of the implementation strategies of the Master Plan for Land Use "Limit commercial uses to current locations, current zoning, or areas identified for commercial zoning in the Master Plan for Land Use." (Page 120)
- The rezoning would complement the existing uses on the surrounding properties.
- □ B-3 zoning would allow for greater development flexibility on this small site than the existing FS zoning.

Planning Commission Options

The Planning Commission has the following options for its recommendation to City Council:

- 1. Recommend rezoning of the parcel to B-3, General Business, (APPLICANT REQUEST, STAFF RECOMMENDATION)
- 2. Recommend rezoning to B-2, Community Business. (This is not recommended by staff since the parcel does not meet the minimum parcel size of 2 acres.)
- 3. Deny the request, with the zoning of the property remaining FS, Freeway Service
- 4. Recommend rezoning of the parcels to any other classification that the Planning Commission determines is appropriate. **NOTE:** This option would require the Planning Commission to hold and send notice for another public hearing with the intention of recommending rezoning to the appropriate designation. At this time, Staff has not reviewed any other alternatives.
- 5. Recommend rezoning to an office district, however this is not consistent with the Master Plan for Land Use.

Master Plan for Land Use

The Master Plan for Land Use currently designates this property for commercial zoning. A rezoning of the property to a B-3 zoning would be consistent with the recommended actions of the Master Plan.

The Master Plan for Land Use also has a specific goal statement (Chapter 7) that is relevant to the discussion at hand.

- Support retail commercial uses along established transportation corridors that are accessible for the community at large... The Eight Mile Road/Haggerty Road area is an established commercial area serving not only the City of Novi, but also the City of Northville and the City of Farmington Hills. A B-3 zoning would allow a number of different kinds of businesses on the site and would fit in well in a commercial corridor.

Existing Zoning and Land Use

The following table summarizes the zoning and land use status for the subject property and surrounding properties.

Land Use and Zoning
For Subject Property and Adjacent Properties

For Subject Property and Adjacent Properties				
	Existing Zoning	Existing Land Use	Master Plan Land Use Designation	
Subject Site	FS, Freeway Service	Vacant	Community Commercial	
Northwestern Parcels	OSC, Office Service Commercial	Detention Basin, Pump House, Sheraton Hotel, Michigan Heritage Bank	Office	
Northeastern Parcels	ES, Expressway Service; OS- 4, Office Research (City of Farmington Hills)	Benihana, Coney Island	Expressway Service, Quasi- Public (City of Farmington Hills)	
Southern Parcels	OSC, Office Service Commercial	Detention Basin	Community Commercial	
Eastern Parcels	ES, Expressway Service (City of Farmington Hills)	Hotel (under construction)	Expressway Service (City of Farmington Hills)	
Western Parcels	OSC, Office Service Commercial	Detention Basin, Pump House, Sheraton Hotel	Office	

Compatibility with Surrounding Land Use

The surrounding land uses are shown on the above chart. The compatibility of the requested B-3 zoning with the zoning and uses on the adjacent properties should be considered by the Planning Commission in making the recommendation to City Council on the rezoning request.

Directly to the north of the subject property is Haggerty Road. The properties to the **northwest** of the subject property are in the City of Novi and zoned OSC, Office Service Commercial. The closet properties contain a regional detention basin and pump house. Changing the zoning of the subject property to B-3 will likely have little impact upon these properties. It is unlikely the detention basin or pump house would be relocated as long as the surrounding development remains. Further to the

northwest is Sheraton Hotel and the Michigan Heritage Bank. Changing the zoning of the subject property will also have little impact on the nearby hotel. If anything, an office development has the potential to create more business for the hotel. Should the property eventually be developed as a commercial property, this would create additional commercial establishments for hotel patrons to visit. The bank would also be minimally affected by the potential zoning change.

The properties to the **northeast** of the subject property, east of Haggerty Road are in the City of Farmington Hills and zoned ES, Expressway Service and OS-4, Office Research District. The closest parcels have a Benihana restaurant and a Coney Island. The proposed B-3 district will not detract from the use of the property to the north. The suggested use, the development of a potential office building, would generate additional patrons for the already established businesses in the ES district and blend well with existing offices further down Haggerty Road in the OS-4 district.

The property to the **south** of the subject property is in the OSC, Office Service Commercial district and contains a regional detention basin for the surrounding area. This property is in the Master Plan for Land Use for Community Commercial. Changing the zoning of the subject property to B-3 will likely have little impact upon this property. It is unlikely the detention basin or pump house would be relocated as long as the surrounding development remains. Further to the south is Taco Bell. Changing the zoning of the subject property will also have little impact on the Taco Bell restaurant. An office development has the potential to create more business for the restaurant. If the parcel is developed as a commercial establishment at some point in the future, it would have little impact on the existing Taco Bell.

The property to the **west** of the subject property is in the OSC, Office Service Commercial district and contains the regional detention basin and pump house for the area as well as a Sheraton Hotel. This property is in the Master Plan for Land Use for Office. As previously mentioned, changing the zoning of the subject property to B-3 will likely have little impact on any of these properties.

The property to the **east** of the subject parcel is in the City of Farmington Hills and zoned ES Expressway Service. The City of Farmington Hills Master Plan indicates the property is master planned for Expressway Service and a hotel is currently under construction on the site. These parcels are directly adjacent to the I-275 exit ramp and expressway. If the subject property is developed as an office it has the potential to provide additional business for the hotel. If the parcel is developed as a commercial establishment at some point in the future, it could act as a complement, depending on the type of commercial business established.

The development of an office building in the Eight Mile Road/Haggerty Road area would add value to all of the surrounding properties and mesh well with the existing developments in the area, which includes hotel accommodations, offices, restaurants, and retail development.

Comparison of Zoning Districts

The following table provides a comparison of the current and proposed zoning classifications. One alternative has been provided at this time, the B-2, Community Business district. The B-2 district would be the only other logical district that would be in compliance with the master plan, which calls for community commercial on the site. Although the principal and special land uses would fit within the community commercial designation, the small site size (0.48 acres) would not meet the minimum lot size requirements for the B-2 district. The B-1 district would not be in compliance with Master Plan for Land Use, which calls for community commercial. The B-1 district is a local commercial district.

	FS Zoning (Existing)	B-3 Zoning (Proposed)	B-2 Zoning (Alternative, Not Preferred)	B-1 Zoning (Alternative, Not Preferred)
Principal Permitted Uses	(Existing) 1. Gasoline service station and automobile repair, subject to standards at Section 1402.1, parking garages, and bus passenger stations. 2. Retail establishments to service the needs of the highway travelers, including such facilities as, but not limited to,	(Proposed) 1. Any retail business or service establishment permitted in the B-1 and B-2 Districts as Principal Uses Permitted Subject to Special Conditions and subject to the restrictions therein. 2. Auto wash when	(Alternative, Not Preferred) 1. Any retail business or service establishment permitted in the B-1 Local Business Districts, subject to the regulations applicable in the following sections of this Article. 2. All retail business or service establishments uses as follows: a) Any retail	(Alternative, Not Preferred) 1. Generally recognized retail businesses which supply commodities on the premises, such as but not limited to: groceries, meats, dairy products, baked goods or other specialty food products (excluding all restaurants), drugs, dry goods, clothing and notions
USES	gift shops and restaurants, not including drive-ins. 3. Motels, hotels and transient lodging facilities but not including tent sites and campgrounds, provided that each living unit shall not contain less than two hundred fifty (250) square feet of	completely enclosed in a building. 3. Bus passenger stations. 4. New and used car salesroom, or office, except trucks and heavy off-road construction equipment. 5. Other uses similar to the above uses.	business whose principal activity is the sale of merchandis e in an enclosed building. b) Any service establishme nt of an office,	or hardware. 2. Personal service establishments which perform services on the premises, such as but not limited to: repair shops (watches, radio, television, shoe and etc.), tailor shops, beauty parlors or barbershops,

Planning Review of Rezoning Request Anthony Randazzo

FS Zoning	B-3 Zoning (Alternative, Not		B-1 Zoning (Alternative, Not
 (Existing)	(Proposed)	Preferred)	Preferred)
floor area, and provided further that no unit shall be occupied as a permanent residence. 4. Other uses similar to the above uses as determined by the Planning Commission. In determining the uses are similar, the Planning Commission shall find that the uses will primarily serve the needs of freeway traffic. 5. Accessory structures and uses customarily incident to the above permitted uses.	6. Tattoo parlors, which are defined as business establishments where persons engage in any method of placing designs, letters, scrolls, figures, symbols or any other marks upon or under the skin with ink or any other permanent substance resulting in coloration of the skin by the aid of needles or any other instruments designed to touch or puncture the skin. 7. Publicly owned and operated parks, parkways and outdoor recreational facilities. 8. Accessory structures and uses customarily incident to the above permitted uses.	showroom or workshop nature of a decorator, dressmaker, tailor, bridal shop, art gallery, interior designer or similar establishme nt that requires a retail adjunct. c) Restaurants (sit down), banquet facilities or other places serving food or beverage, except those having the character of a drive-through window. d) Theaters, assembly halls, concert halls, museums or similar places of assembly when conducted completely within enclosed buildings. e) Business schools and	photographic studios, and self-service laundries and dry cleaners. 3. Dry cleaning establishments, or pick-up stations, dealing directly with the consumer. Central dry cleaning plants serving more than one retail outlet shall be prohibited. 4. Business establishments which perform services on the premises, such as but not limited to: banks, loan companies, insurance offices and real estate offices. 5. Professional services including the following: offices of doctors, dentists and similar or allied professions. 6. Post office and similar governmental office buildings, serving persons living in the adjacent residential area. 7. Off-street parking lots. 8. Instruction centers for music, art, dance, crafts, martial arts, exam preparation and similar instruction. 9. Other uses similar to the above uses. 10. Accessory structures

	FS Zoning (Existing)	B-3 Zoning (Proposed)	B-2 Zoning (Alternative, Not Preferred)	B-1 Zoning (Alternative, Not Preferred)
			colleges or private schools operated for profit. 3. Day Care Centers and Adult Day Care	and uses customarily incident to the above permitted uses,
			Center provided that all of the conditions contained within subsection 1102.4 are met. 4. Private clubs,	
			fraternal organizations and lodge halls, 5. Hotels and motels,	
			provided the site does not abut a residential district. 6. Office buildings	
			of any of the following occupations: executive, administrative,	
			professional, accounting, writing, clerical, drafting, sales and medical offices, including	
			laboratories and clinics. 7. Other uses similar to the above uses.	
			8. Accessory structures and uses customarily incident to the above permitted uses.	
Special Land Uses	There are no special land uses in the FS zoning district	Outdoor space for exclusive sale of new or used automobiles, campers, recreation vehicles, mobile homes, or rental of trailers or automobiles	1. Gasoline service station for the sale of gasoline, oil and minor accessories only, and where no major repair work is done, other than incidental services, but not including	1. Mortuary establishments, when adequate assembly area is provided off-street for vehicles to be uses in funeral processions, provided further

FS Zoning (Existing)	B-3 Zoning (Proposed)	B-2 Zoning (Alternative, Not Preferred)	B-1 Zoning (Alternative, Not Preferred)
_	(Proposed) (subject to specific conditions). 2. Motel (subject to specific conditions). 3. Business in the character of a drivein or open front store (subject to specific conditions). 4. Veterinary hospital or clinics (subject to specific conditions). 5. Plant materials nursery for the retail sale of plant materials and sales of lawn furniture, playground equipment and garden supplies (subject to specific conditions). 6. Public or private indoor recreational facilities, including, but not limited to, health and fitness facilities and clubs, swimming pools, tennis and racquetball courts, roller skating facilities, ice skating facilities, baseball and softball practice		(Alternative, Not
	areas, indoor archery ranges, and similar indoor recreational uses, and private outdoor recreational		
	facilities, including, but not limited to, playfields, playgrounds, soccer fields, swimming pools, tennis and racquetball courts and ice skating		

	FS Zoning (Existing)	B-3 Zoning (Proposed)	B-2 Zoning (Alternative, Not Preferred)	B-1 Zoning (Alternative, Not Preferred)
		facilities (subject to specific conditions). 7. Mini-lube or quick oil change establishments, including the sale of oil and minor accessories only, and where no sale of gasoline or major repair work is done, other than incidental services, but not including steam cleaning or undercoating, vehicle body repair, painting, tire recapping, engine rebuilding, auto dismantling, upholstering, auto glass work, and such other activities whose external effects could adversely extend beyond the property line (subject to specific conditions).		
Minimum Lot Size	Based on the amount of off-street parking, landscaping, and setbacks required	Based on the amount of off-street parking, landscaping, and setbacks required	2 acres	Based on the amount of off-street parking, landscaping, and setbacks required.
Building Height	1 story -or- 25 feet	30 feet	2 stories –or– 30 feet	1 story – or- 25 feet
Building Setbacks	Front: 30 feet Sides: 10 feet Rear: 20 feet	Front: 30 feet Sides: 15 feet Rear: 20 feet	Front: 40 feet Sides: 30 feet Rear: 30 feet	Front: 20 feet Sides: 15 feet Rear: 20

Infrastructure Concerns

See Engineering review letter for specific discussion of water and sewer capacities in the area serving the subject property. Any specific and necessary improvements to the roadway will be reviewed at the time of Preliminary Site Plan submittal.

Natural Features

The regulated wetland and woodland maps indicates that there are no natural features in the City's inventory at this time. There is a small wetland located on the parcel directly to the south. The location of any woodlands and wetlands will need to be field verified by the applicant with the submittal of any site plan for the parcels. Impacts to these natural features will be reviewed and discussed during the site plan submittal for any project on the property.

Development Potential

Development under the current FS zoning could result in a commercial establishment of approximately 3,000 square feet, based on the potential yields indicated in the City of Novi's Fiscal Analysis. The development of a commercial establishment under the proposed B-3 zoning would also result in approximately 3,000 square feet of development. An office building on this site would increase this yield, due to the slightly lower parking demand when compared to a commercial/retail venue. The applicant has not indicated a specific size for the potential office building. Based on the City of Novi's Fiscal Analysis, an office building of approximately 3,500 square feet could be accommodated on this site if the property is zoned to B-3. However, due to the wedge shape of the site, access concerns, and the existence of utility easements on the site, the buildable area may be less resulting in an office building of less than 3,500 square feet.

Submittal Requirements

- The applicant has provided a survey and legal description of the property in accordance with submittal requirements.
- The rezoning sign was erected on the property, in accordance with submittal requirements and in accordance with the public hearing requirements for the rezoning request.
- A traffic impact statement was not needed at this time, due to the applicant switching between non-residential sites. The City's traffic consultant has provided expected trip generation numbers in their review letter.

Kristen Kapelanski, Planner- City of Novi 248-347-0586

ENGINEERING REVIEW FOR REZONING 18.670



CITY OF NOVI Engineering Division

MEMORANDUM

To:

Barbara McBeth, AICP

Planning Director

From:

Brian T. Coburn, P.E. 2

Civil Engineer

Date:

March 21, 2007

Re:

Rezoning Request 18.670

Randazzo/Haggerty Road


In response to your request, we have reviewed the proposed rezoning of the a parcel located east of Haggerty Road and north of Eight Mile Road in Section 36 for availability and potential impacts to public utilities. It is our understanding that the applicant is requesting that approximately 0.48 acres be rezoned from FS to B-3.

In reviewing the information provided, we have determined that the rezoning would result in a slight decrease in the water and sanitary sewer demands for this parcel. Therefore, we have no utility related concerns with the rezoning application as presented.

cc:

Rob Hayes, P.E.; City Engineer Ben Croy, P.E.; Plan Review Engineer Benny McCusker, Public Works Director

Utility Location Map Rezoning Request 18.670



TRAFFIC REVIEW FOR REZONING 18.670

March 28, 2007

Ms. Barbara E. McBeth Novi Planning Director 45175 West Ten Mile Road Novi, MI 48375-3024



Re: Rezoning 18.670 – 1st Review

Sidwell No. 50-22-36-476-006 OHM Job No. 163-07-0171

As requested, we have reviewed the rezoning application, dated February 19, 2007, for Parcel #3 of the Novi Corporate Campus site. We offer the following comments:

OHM RECOMMENDATION

At this time, we support the zoning change from FS to B-3 for this site.

DEVELOPMENT BACKGROUND

The applicant is requesting that a wedge-shaped 0.48-acre site located north of Eight Mile Road, west of Haggerty Road, be rezoned from FS (Freeway Service District) to B-3 (General Business District). The applicant has indicated possible office use that is not permitted under the current zoning.

The FS zoning is intended to serve the needs of automobile traffic at the interchange areas of arterial roads and freeway facilities, to avoid undue congestion on feeder roads, promote safe traffic flow at an interchange area, and to protect adjacent properties in other zones from adverse influences of traffic. The principal uses permitted in this zoning include: gasoline service station and automobile repair, gift shops and restaurants, motels, and hotels.

Under B-3 zoning, the intent is to provide sites for diversified business types which would typically be incompatible with pedestrian movement in B-1 and B-2 Districts. Principal land uses permitted under B-3 zoning include: auto wash, bus station, new & used car sales, tattoo parlors, and publicly-owned parks. Land uses permitted under the B-1 & B-2 zoning (such as retail, personal services, professional services, restaurants, and office buildings) are also allowed.

The City of Novi Master Plan calls for "Regional Commercial" zoning, which is designated for high intensity commercial uses that serve not only the shopping needs of the entire community, but cater to a regional market as well.

TRIP GENERATION

The land use that will generate the maximum number of trips under the current FS zoning would be a Gasoline Service Station with Convenience Market. Under B-3 zoning, the most intensive land use permitted would be a High-Turnover Sit-Down Restaurant. However, a Gasoline Service Station with Convenience Market may also be permitted as a special land use (SLU) in B-3 zoning.

Table 1, shown below, provides an average trip generation rate for each of these land uses, as well as for an office building. Because additional information about the size of the proposed development has not been provided, the rates shown in the table are based on average vehicle trips per 1,000 square feet of gross leasable area (GLA). Therefore, the table should be used for comparative purposes only, and not as an indication of the number of trips that a development on this site would generate.

Table 1: Trip Generation Rates

Zoning	Land Use ¹	AM Peak Hour Rate ²	PM Peak Hour Rate ²	Week Day Rate ²
Existing (FS)	Gasoline/Service Station with Convenience Market (945)	78.06	97.14	N/A
Proposed (B-3)	Gasoline/Service Station with Convenience Market ³ (945)	78.06	97.14	N/A
Proposed (B-3)	High-Turnover Sit-Down Restaurant (932)	13.53	18.80	127.15
Proposed (B-3)	Medical-Dental Office (720)	3.62	4.45	36.13

¹ Trip Generation – 7th Edition, Institute of Transportation Engineers, 2003

DISCUSSION

The table above shows that the greatest potential number of trips would be generated by a Gasoline/Service Station with Convenience Market. This land use is permitted under the current FS zoning, as well as under the proposed B-3 zoning as a SLU.

The table also shows that the most intensive 'standard' land use permitted under the requested B-3 zoning would create significantly fewer trips than that under the FS zoning. Since the applicant has indicated a "possible office use" on the site, but has not provided additional information about the size or type of development, a Medical-Dental Office building was assumed. Because Medical-Dental Office buildings typically generate the highest number of trips when compared to other types of office buildings, the rates shown in the table provide a conservative estimate. From a trip-generation perspective, the proposed change in zoning will not adversely affect traffic flow in the area. Therefore, we support the rezoning request.

If you have any concerns or questions, please feel free to contact us at 734-522-6711.

Sincerely,

Orchard, Hiltz & McCliment, Inc.

Stephen B. Dearing, P.E., PTOE.

Manager of Traffic Engineering

Sara A. Merrill

Traffic Engineer

P:\0126_0165\SITE_NoviCity\2007\0163070170_Rezoning 18.670_Traffic\163070171_Rezoning_18.670.doc

² Average trip generation rates based on a building with 1,000 SFT of gross leaseable area.

³ Gasoline/Service Station permitted as a Special Land Use (SLU) only under B-3 zoning.

PLANNING REVIEW FOR PLANNED REZONING OVERLAY



PLAN REVIEW CENTER REPORT

June 15, 2007

Planning Review

Haggerty Road Development Planned Rezoning Overlay SP #07-22

Petitioner

Anthony Randazzo

Review Type

Planned Rezoning Overlay, in conjunction with rezoning request 18.670

Property Characteristics

• Site Location: East side of Haggerty Road, north of Eight Mile Road

Site Zoning: FS, Freeway Service

• Adjoining Zoning: North: Haggerty Road, OSC; East: ES (City of Farmington

Hills); West: OSC; South: FS

Site Use(s): Vacant

Adjoining Uses: Northwest: Haggerty Road, Pump House, Michigan Heritage


Bank; Northeast: Benihana, Coney Island (Farmington Hills); West: Regional detention basin, Sheraton Hotel (further west); South: Detention basin, Taco Bell (further south); East: Hotel under construction (Farmington Hills)

• Proposed Use: General Office

Site Size: 0.48 acresPlan Date: 04/17/07

Project Summary

The petitioner is requesting consideration of a Planned Rezoning Overlay, in conjunction with rezoning request 18.670. The PRO acts as a zoning map amendment, creating a "floating district" with a conceptual plan attached to the rezoning of the parcel. PRO requests require a 15-day public hearing notice for the Planning Commission, which offers a recommendation to the City Council, who can grant the final approval of the PRO. As a part of the PRO, the underlying zoning is changed, in this case to B-3 as requested by the applicant, and the applicant enters into a PRO Agreement with the City, whereby the City and applicant agree to any deviations to the



applicable ordinances and tentative approval of a conceptual plan for development for the site. After final approval of the PRO plan and agreement, the applicant will submit for Preliminary and Final Site Plan under the typical review procedures. The PRO runs with the land, so future owners, successors, or assignees are bound by the terms of the agreement, absent modification by the City of Novi. If the development has not begun within two years, the PRO concept plan expires and the agreement becomes void.

The parcel in question is located on the east side of Haggerty Road, north of Eight Mile Road in Section 36 of the City of Novi. The property totals 0.48 acres and contains an existing 20' utility easement which runs through the center. The current zoning of the property is FS, Freeway Service. The rezoning request has been reviewed under a separate letter for the B-3, General Business.

Recommendation

The Planning Department recommends approval of the **Planned Rezoning Overlay** request for the reasons stated in this letter. The applicant has met the requirements of Article 34 and the concept plan and Planned Rezoning Overlay Agreement conform to the PRO ordinance. Once the applicant has received a recommendation from the Planning Commission and the approval of the City Council, he may proceed to Preliminary Site Plan submittal.

Major Conditions of Planned Rezoning Overlay Agreement

The Planned Rezoning Overlay process involves a PRO plan and specific PRO conditions in conjunction with a rezoning request. The submittal requirements and the process are codified under the PRO ordinance (Article 34). Within the process, which is completely voluntary by the applicant, the applicant and City Council can agree on a series of conditions to be included as part of the approval.

The applicant is required to submit a conceptual plan and a list of terms that they are willing to include with the PRO agreement. The applicant's conceptual plan and narrative have been reviewed and the following are items specifically mentioned by the applicant as conditions they are willing to attach to the approval of the PRO.

- A number of principal permitted uses have been left off the list of permissible uses listed as part of the applicant's Planned Rezoning Overlay Conditions. Please see the attached conditions to see the list of permissible uses and those omitted.
- 2. Extend the public sidewalk for 180 linear feet along the adjacent property to the south of the subject property to complete the sidewalk connection.
- 3. Provide additional landscaping along the adjacent property, if the adjacent property owner allows. If the adjacent property owner does not allow, developer will provide an equivalent amount of landscaping along the City owned property on the west side of Haggerty Road.
- 4. Extend the public sidewalk 500 linear feet along the City owned property on the west side of Haggerty Road.

Ordinance Deviations

Under Section 3402.D.1.c, deviations from the strict application of the Zoning Ordinance may be permitted by the City Council in the PRO agreement. These deviations must be accompanied by a finding by the City Council that "each Zoning Ordinance provision sought to be deviated would, if the deviation were not granted, prohibit an enhancement of the development that would be in the public interest, and that approving the deviation would be consistent with the Master Plan and compatible with the surrounding areas." For each such deviation, City Council should make the above finding if they choose to include the items in the PRO agreement. The following are areas where the current concept plan does not appear to meet ordinance requirements.

Setbacks

The chart below outlines the applicant's proposed setbacks and the required setbacks under the B-3 district standards.

	Front Yard	Rear Yard	Side Yards
Building Setback			
Applicant Proposal	30 feet	4 feet	70+ feet
B-3 Zoning	30 feet	20 feet	15 feet
Parking Setback			
Applicant Proposal	10 feet	4 feet	10 feet (south) 40+ feet (north)
B-3 Zoning	20 feet	10 feet	10 feet

Building Setbacks

- Front Yard: The applicant is proposing 30 feet of setback for the front yard of the building. The Planning Department finds no need for deviation in this situation as this meets the requirements of the ordinance.
- Rear Yard: The applicant is proposing a setback of 4 feet for the rear yard of the building. This appears to be deficient. The Community Development Department finds that the City Council should act on this ordinance deviation in the PRO Agreement.
- Side Yards: The applicant is proposing 70+ feet of setback in each of the side yards. The Planning Department finds no need for deviation in this situation as this meets the requirements of the ordinance.

Parking Setbacks

- Front Yard: The applicant is proposing 10 feet of setback. This appears to be deficient. The Community Development Department finds that the City Council should act on this ordinance deviation in the PRO Agreement.
- Rear Yard: The applicant is proposing 4 feet of setback for the rear yard parking. This appears to be deficient. The Community Development Department finds that the City Council should act on this ordinance deviation in the PRO Agreement.

- Side Yards: The applicant is proposing a 10 foot setback on the south side of the property and a 40+ foot setback on the north side of the property. The Planning Department finds no need for deviation in this situation as this meets the requirements of the ordinance.

Loading Zone

- It appears the applicant is proposing a loading zone on the west side of the building in the front yard of the property. A loading zone should be located in the rear yard of the building per Section 2507 of the Ordinance. The Community Development Department finds that the City Council should act on this ordinance deviation in the PRO Agreement.

Landscape Standards

- The property is adjacent to the City of Farmington Hills. A hotel is currently being built on the adjacent property to the east. A 6' to 8' high obscuring landscape berm will be required adjacent to the residential property. Installation of the berm would require a minimum of 41'. Considering the size and unusual shape of the property, the applicant may want to consider a wall in lieu of the required berm. The Community Development Department finds that the City Council should act on this ordinance deviation in the PRO Agreement.
- A 20' greenbelt and 3' high berm with a 2' crest is required along the Haggerty Road frontage along the parking lot. Based on the current configuration of the plan, a 10' wide greenbelt is provided along the northernmost side of the parking lot. The Community Development Department finds that the City Council should act on this ordinance deviation in the PRO Agreement.

Items for Further Review and Discussion

There are a variety of other items inherent in the review of any proposed development. At the time of Preliminary Site Plan, further detail will be provided, allowing for a more detailed review of the proposed development. After this detailed review, additional variances may be uncovered, based on the actual product being proposed. This would require amendments to be made to the PRO Agreement, should the PRO be approved. The applicant should address these items at this time, in order to avoid delays later in the project.

Accessory Structure

Presumably, the applicant will include a dumpster as part of the proposed development. The location of said dumpster should be indicated on the plans and setback a distance equal to the parking setback and setback 10 feet from any building. In addition, the dumpster should be located in the rear or interior side yard and be properly screened per the Zoning Ordinance requirements in Section 2503.

Loading Zone

It appears the applicant is proposing a loading zone on the west side of the building. The loading zone should be clearly indicated on the plan and located in the rear yard of the building at 10 square feet per front foot of building up to 360 square feet.

Public Benefit Under PRO Ordinance

At this time, the applicant has identified several items of public benefit. These items should be weighed against the proposal to determine if the proposed PRO benefits *clearly outweigh* the detriments of the proposal. The benefits proposed include:

- Creation of commercial tax base. (This would typically occur with any proposed development in the B-3 district.)
- Beatification of the site. (This would typically occur with any proposed development as each would have to be landscaped according to the Ordinance requirements.)
- Enclosure of the drainage ditch and landscaping above the enclosure. (This would depend on a finding and approval from the Road Commission for Oakland County to allow the enclosure of said ditch.)
- Sidewalk installed along Haggerty Road. (A sidewalk is required along all major thoroughfares per City Code Section 11-276(b).)
- Creation of jobs and availability of new services and products. (This would typically occur with any proposed development in the B-3 district.)
- Proposed drainage improvements along Haggerty Road including the enclosure of the drainage ditch and the installation of a curb along Haggerty Road. (This would depend on a finding and approval from the Road Commission for Oakland County to allow the enclosure of said ditch. A curb is typically installed with a proposed development.)
- A number of principal permitted uses have been left off the list of permissible uses listed as part of the applicant's Planned Rezoning Overlay Conditions.
 Please see the attached conditions to see the list of permissible uses and those omitted.
- Extend the public sidewalk for 180 linear feet along the adjacent property to the south of the subject property to complete the sidewalk connection.
- Provide additional landscaping along the adjacent property, if the adjacent property owner allows. If the adjacent property owner does not allow, developer will provide an equivalent amount of landscaping along the City owned property on the west side of Haggerty Road.
- Extend the public sidewalk 500 linear feet along the City owned property on the west side of Haggerty Road.

Applicant Burden under PRO Ordinance

The Planned Rezoning Overlay ordinance requires the applicant to make certain showings under the PRO ordinance that requirements and standards are met. The applicant should be prepared to discuss these items, especially in part a, where the ordinance suggests that the enhancement under the PRO request would be unlikely to

Planning Review of Planned Rezoning Overlay Haggerty Road Development

June 15, 2007 Page 6 of 6

<u>be achieved or would not be assured without utilizing the Planned Rezoning Overlay.</u> Section 3402.D.2 states the following:

- a. Approval of the application shall accomplish, among other things, and as determined in the discretion of the City Council, the integration of the proposed land development project with the characteristics of the project area, and result in an enhancement of the project area as compared to the existing zoning, and such enhancement would be unlikely to be achieved or would not be assured in the absence of the use of a Planned Rezoning Overlay.
- b. Sufficient conditions shall be included on and in the PRO Plan and PRO Agreement on the basis of which the City Council concludes, in its discretion, that, as compared to the existing zoning and considering the site specific land use proposed by the applicant, it would be in the public interest to grant the Rezoning with Planned Rezoning Overlay; provided, in determining whether approval of a proposed application would be in the public interest, the benefits which would reasonably be expected to accrue from the proposal shall be balanced against, and be found to clearly outweigh the reasonably foreseeable detriments thereof. taking consideration reasonably accepted planning, enaineerina. environmental and other principles, as presented to the City Council, following recommendation by the Planning Commission, and also taking into consideration the special knowledge and understanding of the City by the City Council and Planning Commission.

Krish Kupullui 06/15/07
Report by Planner Kristen Kapelanski (248) 347-0586

ENGINEERING REVIEW FOR PLANNED REZONING OVERLAY



PLAN REVIEW CENTER REPORT

May 30, 2007

Engineering Review

Haggerty Road Development SP #07-22

<u>Petitioner</u>

Trowbridge Companies

Review Type

Concept/PRO

Property Characteristics

Site Location:

West side of Haggerty, North of Eight Mile

Site Size:

0.48 acres

Date Received:

May 1, 2007

Project Summary

- Construction of a 2,500 square foot building and associated parking. Site access would be provided by a single access on Haggerty Road.
- Water service would be provided by a connection to the existing 12-inch water main along the west side of Haggerty Road.
- Sanitary sewer service would be provided by a connection to the existing 10-inch sanitary sewer along the west side of Haggerty Road.
- Storm water would be collected by an on-site storm sewer system and routed to the Orchard Hill Place regional detention basin immediately south of the site.

Comments:

General

- 1. A full engineering review was not performed due to the limited information provided in this submittal. Further information related to the utilities, easements, etc. will be required to provide a more detailed review. The site plan shall be designed in accordance with the Design and Construction Standards (Chapter 11) and the Storm Water Management Ordinance (Chapter 12-Appendix, Part II).
- A City Council Waiver will be required for the lack of a secondary access point to the development.
- Show all driveways on Haggerty Road within 200 feet of the site.

4. Please note that the standard parking stall/sidewalk configuration consists of 19-foot long stall adjacent to a 5-foot wide walk, or a 17-foot long stall adjacent to a 7-foot wide walk. The plan currently shows an 18-foot long stall adjacent to a 6-foot wide walk.

Water Main

5. Provide a note on the utility plans that the utility connections under Haggerty will be performed by means of bore and jack. Haggerty Road will not be permitted to be open cut.

Storm Water Management Plan

- 6. The regional detention basin to the south of the site must be surveyed to determine the actual extents and the current volume of the basin. City aerials indicate the limits of the basin extend onto this site. It is possible, based on contours, that the basin doesn't extend beyond the property limits. Regardless, grading may be required on the parcel to the south to redefine the banks of the basin. Approval from the neighboring property owner for any off-site grading must be submitted to the Engineering Division.
- 7. A storm water pretreatment structure will be required prior to discharge into the detention basin. Contact the Engineering Division for further information.
- 8. Provide information regarding the elimination or rerouting of the existing drainage swale along the Haggerty Road frontage. It is not clear how the roadside drainage and area tributary to the swale will be handled if this property is developed. Additionally, the culvert entering this site from the neighboring property to the east, if still existing, must be addressed.

Please contact Benjamin Croy, PE at (248) 735-5635 with any questions or concerns.

cc: Rob Hayes, City Engineer

B&=264

Kristen Kapelanski, Planning Department

Tina Glenn, Water & Sewer Dept.

TRAFFIC REVIEW FOR PLANNED REZONING OVERLAY

May 24, 2007

Ms. Barbara E. McBeth Deputy Director Community Development 45175 West Ten Mile Road Novi, MI 48375-3024



Re: Haggerty Road Office/Retail Use PRO – Conceptual – 1st Review

SP No. 07-22 OHM Job No. 163-07-251

As requested, we have reviewed the conceptual site plan submitted for Haggerty Road Office/Retail Use PRO. The plans were prepared by DIFFIN Development Consultants, Inc. and are dated April 17, 2007.

OHM RECOMMENDATION

At this time, we recommend approval of the conceptual site plan, subject to the corrections noted below being made prior to preliminary plan submittal.

DEVELOPMENT BACKGROUND

- The site is currently zoned as FS (Freeway Service).
- The proposed zoning is B-3 (General Business).
- The property is a pie-shaped wedge that contains approximately 0.48 acres.
- The applicant is proposing one drive approach.

ROADWAY NETWORK

The site is located east of Haggerty on the north side of Eight Mile Road. Both Haggerty Road and Eight Mile Road are functionally classified as arterial routes and are under the jurisdiction of the Road Commission of Oakland County (RCOC). Both roads have a posted speed limit of 45 MPH.

SITE PLAN CORRECTIONS

- Location Map: A map should be shown on either the cover sheet or overall site plan sheet that clearly
 indicates the project location.
- Topography: The plans should show the location of nearby driveways on both the same and opposite of Haggerty Road in the vicinity of the site.
- 3. <u>Accessible Parking:</u> The plans indicate an 8' wide van-accessible aisle to the west of the proposed van-accessible handicap parking stall. Since most handicap-accessible vans feature the lift on the passenger side, the aisle should be located on the east side of the accessible parking space.
- 4. <u>Sidewalk:</u> The proposed sidewalk connection from the building to the roadway currently extends through what we presume to be the loading zone. In this configuration, a truck would potentially block the sidewalk for an extended period of time. As such, the sidewalk should be shifted to the north of the loading area so as to safely facilitate pedestrian circulation.
- ADA Ramps: ADA-compliant sidewalk ramps should be provided at all areas where the sidewalk crosses or adjoins the parking lot or circulation aisle. Type P Parallel Sidewalk Ramps (per the MDOT Standard Detail for Sidewalk Ramps, R-28-F) should also be provided at the handicap parking stall.

- 6. Dimensions: All dimensions should be clearly labeled on the plans, including the driveway throat width, curb radii, turnaround depth, circulation aisle width, sidewalk widths, and the length & width of parking stalls and of the accessible aisle. We expect that the driveway and parking lot geometry conform to the City of Novi Design & Construction Standards.
- 7. Retaining Wall: It appears that there may be a retaining wall proposed along the west side of the site, extending north from the sidewalk along the paved area. This should be clearly labeled, and a detail should be provided.
- Dumpster: The plans should indicate the proposed dumpster location.
- Loading Area: A loading area should be provided, and clearly labeled on the plans.
- 10. Open Space: There is a large paved area to the west of the building, approximately 50' in length and 20' in width, with an unknown intended use. This area should be clearly labeled.
- 11. Traffic Signs: Subsequent plan submittals should show the location of all proposed traffic signs and pavement markings. Additionally, a traffic sign quantity table should be provided on the plans.

If you have any concerns or questions, please feel free to contact us at 734-522-6711.

Sincerely,

Orchard, Hiltz & McCliment, Inc.

Stephen B. Dearing, P.E., PTOE.

Manager of Traffic Engineering

Sara A. Merrill Traffic Engineer

Saw a Merrell

P:\0126_0165\SITE_NoviCity\2007\0163070250_Haggerty_Rd_Office_Retail_PRO_Traffic\163070251_Haggerty_Office_Retail_PRO_Conceptual.doc

LANDSCAPING REVIEW FOR PLANNED REZONING OVERLAY



PLAN REVIEW CENTER REPORT

May 29, 2007

PRO Landscape Review

07-22 Haggerty Road Development

<u>Petitioner</u>

Anthony Randazzo

Project Zoning

Proposed PRO B-3 Commercial (Currently FS)

Ordinance Considerations

Residential Adjacent to Non-residential Landscape Requirements (Sec. 2509.3.a)

- a. The property is adjacent to the City of Farmington Hills. A hotel is currently being rebuilt to the east of the project property. A 6' to 8' high obscuring landscape berm will be required adjacent to the residential property or a Planning Commission waiver will be required. Installation of the berm would require a minimum of 41'. The Applicant may wish to consider a waiver to allow for a screen wall.
- b. No buffering will be required along the south property line.

2. Adjacent to Rights-of-Way (Sec. 2509.3.b)

- a. Right-of-way berms will be required. See Sec. 2509.3.b. and Right-of-Way Landscape Screening Requirements Chart. A 20' greenbelt and 3' high berm with a 2' crest is required along the Haggerty Road frontage along the parking lot. Side slopes must be 3:1. Please clearly show the right-of-way and greenbelt on the site plan.
- b. A 25' greenbelt and 3' high berm with a 3' crest is required along the right-of-way where no parking is proposed. Please clearly show the right-of-way and greenbelt on the site plan.
- c. See chart in Section 2509.3 for the required number of canopy & subcanopy trees for the berm areas. Documented existing trees may count toward the requirements.
- d. Street trees are required at one per 35' adjacent to parking and one per 45' adjacent to the building. The Street Trees planting must be approved by the Road Commission for Oakland County and a permit will be necessary.

e. An opacity of 90% summer and 80% winter at 36" high must be achieved. Shrubs and perennials will be necessary.

3. Parking Area Landscape Requirements (Sec. 2509.3.c)

- a. Please provide calculations per Sec. 2509.3.c.(3) for required Interior Parking Area Landscape Islands and Canopy Trees.
- b. Please clearly delineate those areas qualifying as interior parking lot landscape islands under the Ordinance.

4. Building Perimeter Landscaping (Sec. 2509.3.d)

- a. Provide calculations (8' \times entire perimeter of building) for all buildings. See 2509.3.d in the Zoning Ordinance.
- b. A 4' wide landscape bed is required around the building foundation.

5. Plant List (LDM)

- a. Please provide a Plant List. All required canopy trees must be 3" caliper. Subcanopy trees must be 2.5" caliper.
- b. Please show the type and amount of sod and include on Plant List.
- c. Please show the type and amount of mulch and include on Plant List.
- d. Please provide plans and estimated costs for site irrigation at time of Final Site Plan submittal.

6. Plan Notes & Details (Sec. 2509. 4. 5. 6. & 7.)

- a. Please include all required City of Novi plan notations regarding installation, maintenance and warranty.
- b. Please include the City of Novi Planting Details.
- c. Please show any transformer locations and include the City of Novi Transformer Planting Detail.
- d. Please show cross sections including dimensions for all berms.


7. General Plan Requirements

- a. Please show proposed grade contours.
- b. Twenty-five foot clear zones must be shown per Corner Clearance Section 2513 of the Ordinance.

Please follow guidelines of the Zoning Ordinance and Landscape Design Guidelines. This review is a summary and not intended to substitute for any Ordinance. The appropriate section of the applicable ordinance is indicated in parenthesis. For the landscape requirements, see the Zoning Ordinance landscape section on 2509, Landscape Design Manual and the appropriate items in the applicable zoning classification.

Plan Review by: David R. Beschke, RLA - (248)-735-5621

FIRE REVIEW FOR PLANNED REZONING OVERLAY



city of novi

May 31, 2007

TO: Barbara McBeth, Director of Planning

Planning & Community Development, City of Novi

RE: Haggerty Road Development, Conceptual PRO, SP07-22

Fire Department Review

Dear Ms. McBeth,

Considering the small size and low impact of the proposed building, I do not have an objection to this conceptual plan. The applicant has provided an adequate turn-around for fire apparatus and service vehicles. A fire hydrant will be required to be located within 175' of the building.

Sincerely,

Michael W. Evans

Fire Marshal

cc: file

MASTER PLAN AND ZONING COMMITTEE MINUTES - EXCERPT APRIL 12, 2007 (DISCUSSION OF PROPOSED REZONING)



MASTER PLAN AND ZONING COMMITTEE

City of Novi Planning Commission April 12, 2007 at 6:30 p.m. Novi Civic Center – Conference Room C 45175 W. Ten Mile, Novi, MI 48375 (248) 347-0475

ROLL CALL

Present: Members John Avdoulos, Victor Cassis, Michael Lynch

Absent: Wayne Wrobel (excused)

Also Present: Barbara McBeth, Deputy Director of Community Development; Mark Spencer, Planner;

Tom Schultz, City Attorney

APPROVAL OF AGENDA

Moved by Member Avdoulos, seconded by Member Lynch:

VOICE VOTE ON AGENDA APPROVAL MOTION MADE BY MEMBER AVDOULOS AND SECONDED BY MEMBER LYNCH:

Motion to approve the Agenda of April 12, 2007. Motion carried 3-0.

AUDIENCE PARTICIPATION

No one from the audience wished to speak.

MATTERS FOR DISCUSSION

Haggerty Road FS to B-3 Rezoning Request

Request for discussion to provide comments, suggestions and questions on Rezoning a .48-acre parcel located on the east side of Haggerty Road north of Eight Mile in Section 36 from Freeway Service, FS, to General Commercial, B-3.

Planner Mark Spencer said that a few years ago a car wash came forward for this site but was denied. The Applicant is looking to change the zoning to B-3 for the purpose of placing an office on the site. The Master Plan designates the site for Community Commercial. The Applicant has not indicated that he would like to submit a plan using the PRO.

Matt Diffin of Diffin Development Consultants addressed the Committee. He said the site is difficult to develop because of its triangular shape and two gas lines that run through the middle of the site. There is an underground Detroit Edison line as well. There is a twenty-foot easement that cannot be built upon. A minimum-width building would be 29 feet, and this would require the Applicant to ask for a side yard variance. Mr. Diffin said he has been told that four feet would be the absolute minimum setback that could be requested.

Mr. Diffin said that he would only be able to provide one access point. The Fire Marshal will require space to turn around, and he said that his plan meets the international code requirements. He would require a ten-foot variance off of the right-of-way. He said he would try to provide the three-foot berm around the site. He would try to provide the landscape.

Mr. Diffin said that he would probably use this site for an office, which would be small, and the dumpster area would also be small and enclosed within the building. He would use 55-gallon dumpsters.

Joe Locricchio addressed the Committee. The design is for a 2,170 square-foot building. It will be a one-or two-tenant building. As an alternative, it could be a cellular store. The building cannot get much bigger. Their design allows for 13 spaces – 1:167 square feet was the standard they used (medical office building standard).

Member Avdoulos said that the Planning Commission previously agreed that a car wash was acceptable for the FS District. However, the plan that came forward was denied. The B-3 request allows for several different uses and he wondered whether it would bring more intense traffic. Mr. Spencer responded that FS could have intense traffic use, but the size of this site precludes something more intense like a restaurant, which is permitted. Generally, an Office use would be less intense.

Member Avdoulos' concern would be how the site's traffic would get in and out. He didn't think the B-3 request was too terribly different from the existing FS zoning.

Member Lynch thought that B-3 might be more applicable based on the geometry of the site. He thought that the Applicant was proactive in already working with the Fire Marshal. He thought that the thirteen parking spaces limit the use of the property.

Chair Cassis understood it was a difficult site. The Applicant said that the adjacent hotel was not interested in providing a secondary access. Chair Cassis wondered if it made more sense to rezone it for Office rather than B-3.

Mr. Spencer said that the PRO could be used to limit the B-3 from having certain uses, such as a tattoo parlor.

Chair Cassis said that a PRO could possibly help the Applicant and the City. He was trying to find a way to help advance this project. He thought that a PRO might help.

Deputy Director of Community Development Barbara McBeth said that rezoning the site to B-3 would make this the only B-3 parcel in that area, and the planners wondered if that could be considered spot zoning. Internally the department has been wondering whether the FS District, which only has five sites City-wide, is a necessary zoning category. Perhaps this could be discussed at some point in time.

Chair Cassis said that this is a small parcel. If the owner wants to bring the site forward as a B-3, that is already a benefit to the City – a fallow parcel being brought to life. He said that the PRO opens up the horizons for the Applicant.

City Attorney Tom Schultz said that City Council will have to determine whether the integration of the project, with the characteristics of the project area, will result in an enhancement of the overall area. These are discretionary findings. It is a PUD-like process. He said that the PRO could take away the "sting" of the B-3 zoning looking like a spot zone.

The Committee thought that the PRO was the best route. Chair Cassis told the Applicant that the traffic is the key problem with this site. Ms. McBeth thought that the B-3 with a PRO was a good idea. Mr. Schultz said that while the PRO is often used in conjunction with environmental features, it doesn't necessarily have to be.

Member Avdoulos suggested that the Applicant work with his neighbors on any plan that might provide a secondary access.

Ms. McBeth said that Farmington Hills would be informed when the plan comes in for review.

Mr. Spencer said that the Applicant could turn in PRO paperwork to accompany his rezoning request.

The Applicant asked whether there could be flexibility in allowing the building to grow a few hundred square feet yet not meet the parking requirements. Member Avdoulos said that the Applicant does not have much to work with in terms of property, but the Applicant should at least try to be close with the parking requirements.

The Committee discussed that the Applicant could provide more than one scenario with his PRO – one with a 2,100 square-foot building and one with a larger building.

APPLICANT'S RESPONSE LETTER



CIVIL ENGINEERING . SURVEYING CONSTRUCTION SERVICES

Municipal • Residential • Commercial • Industrial • Recreational

June 20, 2007

City of Novi Planning Commission 45175 W. Ten Mile Road Novi, MI 48375

Re:

Haggerty Road Office \ Retail Development

Haggerty Road, North of Eight Mile City of Novi, Oakland County, Michigan

Comments listed below directly correspond to the June 15, 2007 review comments provided by the City's consultants for the preliminary approval of the above mentions project.

Planning Review:

Major Conditions of Planned Rezoning Overlay Agreement

The developer is willing to provide the additional 500-lf of walk only if the City can get approval from Orchard Hills Place Condominiums to agree to allow this development to utilize their detention pond. This would eliminate the need for subsurface detention on the development site. The required detention for the site approximately 4025 cubic feet would raise the water elevation during a 100 year storm event in the two adjacent ponds less than 1".

Ordinance Deviations

Landscape Standards - We disagree with the staff finding that the newly constructed 5 story hotel is a residential property. The property in question is zoned "Expressway Service District" and a hotel use in every zoning ordinance including Novi's are always considered commercial uses. Further the majority of the development property abuts the hotel's 100 plus car parking lot screening the proposed small development from the adjacent large parking lot doesn't make sense.

Items for Further Review and Discussion

Accessory Structures - We have provided a small enclosure area at the south end of the building sized to enclose four 55 gallon roll out trash bins, similar to those used for residential use. This will be more than adequate for this small of a building.

Loading Zone - The only area on the site where we could accommodate a loading zone would be adjacent to the fire truck turn around area located at the front of the building.

We agree with all other findings of the Planning review letter dated June 15, 2007.

Engineering Review:

We agree with the findings of the engineering review, more detailed plans will be provided with our preliminary site plan submittal.

Michigan & Florida 22660 amilium leitiVsaNeVjrtVljetugan (18975 C)(et.(278) \$266924(2576) (1866) 690-2907.

PLANNING COMMISSION MINUTES EXCERPT JUNE 27, 2007



PLANNING COMMISSION

REGULAR MEETING
HAGGERTY ROAD DEVELOPMENT, SP07-22 AND REZONING 18.670 EXCERPT
WEDNESDAY, JUNE 27, 2007 7:00 PM
COUNCIL CHAMBERS - NOVI CIVIC CENTER
45175 W. TEN MILE, NOVI, MI 48375
(248) 347-0475

CALL TO ORDER

The meeting was called to order at or about 7:00 PM.

ROLL CALL

Present: Members John Avdoulos, Brian Burke, Victor Cassis, Andrew Gutman (7:06 PM), Michael Lynch, Michael

Meyer, Mark Pehrson, Wayne Wrobel Absent: Member David Lipski (excused)

Also Present: Steve Rumple, Director of Community Development Barbara McBeth, Deputy Director of Community Development; Kristen Kapelanski, Planner; David Beschke, Landscape Architect; Ben Croy, Civil

Engineer; Kristin Kolb, City Attorney

PUBLIC HEARINGS

1. HAGGERTY ROAD DEVELOPMENT, SP07-22

The Public Hearing was opened on the request of Anthony Randazzo for a recommendation to City Council for consideration of a Planned Rezoning Overlay, in conjunction with Zoning Map Amendment 18.670. The subject property is located in Section 36, east of Haggerty Road, north of Eight Mile, in the FS, Freeway Service District. The subject property is 0.41 acres and the Applicant is proposing a 2,500 square foot office building.

Planner Kristen Kapelanski explained the rezoning request was in conjunction with a PRO, Planned Rezoning Overlay. The property is zoned FS, Freeway Service, and the Applicant proposes B-3, General Business. The site is master planned for Community Commercial. To the northeast are the Benihana Restaurant and Coney Island in Farmington Hills, zoned Expressway Service and master planned for Expressway Service and Quasi Public Services; To the west are a regional detention basin owned by the City and the Sheraton Hotel, zoned OSC and master planned for Office; To the south are a detention basin and Taco Bell, zoned FS. To east in Farmington Hills is a hotel under construction. Farmington Hills has also reviewed this plan.

There are no wetlands or woodlands on the site. However, there is an existing twenty-foot utility easement that runs through the center of the site. The area can be paved over, but no structures can be built upon it.

The Staff supports the request as it is consistent with the Master Plan and existing character of the area as a commercial and office corridor. In addition, B-3 zoning will allow a small site greater development flexibility.

The Traffic Review supports the request and had no major comments. The Engineering Review also indicates no major issues with the request.

The Applicant appeared before the Master Plan and Zoning Committee on April 12, 2007 and at that time the Committee suggested that the Applicant consider a PRO. All disciplines reviewed the plan. The Traffic Review and Landscape Review recommend approval with minor items to be addressed at the time of Preliminary Site Plan submittal. The Engineering Review recommended approval and noted that a City Council Waiver for a secondary access will be required. The Fire Department Review recommended approval.

The Planning Review recommended approval as the Applicant has met the requirements of Article 34, and the Concept Plan and the PRO Agreement conform to the PRO Ordinance. There are a number of conditions proposed in the PRO. Major conditions include a limited list of approved uses, extension of the public sidewalk along the adjacent property to the south, additional landscaping to the south provided the owner of that site allows it, or an equivalent amount of landscaping on the City's property to the west, and the extension of the sidewalk 500 feet on the westerly City property, provided the southerly property owner allows the Applicant to discharge into the existing detention basin to the south. There are a number of conditions relating to the building and parking setbacks, the loading zone and the landscape standards that would be included in the PRO.

A new project in Farmington Hills has been proposed to the northeast of the subject property. This will be a gas

NOVI PLANNING COMMISSION HAGGERTY ROAD DEVELOPMENT EXCERPT, SP07-22 AND REZONING 18.670 JUNE 27, 2007, PAGE 2 APPROVED

station and an accessory carwash, and these will be adjacent to the hotel under construction. These two sites will share an access drive. The gas station was slated on a Farmington Hills Planning Commission agenda but Ms. Kapelanski did not know if the Planning Commission had approved the plan. There isn't much room for the project.

Mr. Matt Diffin of Diffin Development addressed the Planning Commission. He is the civil engineer on this project. He introduced Joe Locricchio, Mr. Randazzo's representative.

Chair Cassis opened the floor up for public comment:

Ron Katzman, Design Build, architect for Holiday Inn: He was speaking on behalf of Ned Hakim of Holiday Inn. Their site is zoned Expressway Service, and Farmington Hills would not allow them to change their designation. Farmington Hills wanted uniform zoning in that area. Their site complies with all requirements of the Expressway Service District. They noted that this building will only be four feet off of their property line, and they have extensive landscaping in that area. They are not in favor of this rezoning, though they wouldn't have a problem with an office building provided the Applicant meets the setback requirements.

Chair Cassis closed the Public Hearing.

Member Pehrson remembered that the last time they reviewed this site the Planning Commission was worried about the size of the property and what any development might do to the traffic. He applauded the Applicant for turning in the rezoning request with a PRO – this is a great mechanism to use when the parcel is tough to work with based on its size or shape. The differences between B-3 and FS are minor; Member Pehrson did not have a problem with the B-3 request. It has some compliance with the Master Plan. He promised to review the Preliminary Site Plan with the same scrutiny as before regarding the traffic, setback and all other potential ZBA issues. The City understands that this is a viable piece of property and the City can't stop the developers from doing what they want; he continues to struggle with the concept of a project that will have a laundry list of variance requests.

Any variations from the Ordinance will be incorporated into the PRO Agreement, Ms. Kapelanski said. This Applicant would not go to the ZBA – those issues would become part of the Agreement. The Applicant is leaving out several permissible uses – gas stations and other large traffic generators. Gas stations and car washes would be allowed in the FS District – and these would probably cause traffic concerns. With the PRO, this Applicant is proposing a lighter traffic use – an office building.

Member Lynch remembered meeting with this Applicant at the Master Plan and Zoning Committee level. He said that the PRO can eliminate the biggest nightmare – a high-traffic user. He did not have a problem with this request and found it to be a nice solution that would nip the traffic problem.

Member Wrobel asked how a PRO affects the future use of the property. City Attorney Kristin Kolb said that even if the building were to fall down, the owner would still be bound by the terms of the PRO. The PRO runs with the land. Member Wrobel felt that an office building is aesthetically out of place amongst the fast food restaurants and the gas station, though he conceded that this might be the best use in a bad situation.

Member Avdoulos remembered the history of this site and the issues with emergency exiting with the carwash design. This property is tight and is less than one-half acre. The Applicant has the right to try and put what they can on this site within the guidelines of the Zoning Ordinance. A more intense use could go on this site with the FS District. This development can work, though the site is tight. The Applicant has proposed a placement of his building that parallels the Holiday Inn. They have provided two options for the elevation. Elevation B mimics the Holiday Inn a bit, with a domed gable rather than a peak. He preferred Elevation A. He thought that the scale of this project could fit okay on this site.

Member Avdoulos asked about the Landscape Review. The Landscape Architect suggested that the hotel is residential and required a berm; the Applicant did not agree with that statement. Mr. David Beschke said that it is

NOVI PLANNING COMMISSION HAGGERTY ROAD DEVELOPMENT EXCERPT, SP07-22 AND REZONING 18.670 JUNE 27, 2007, PAGE 3 APPROVED

a quasi-residential use. If considered Commercial, no buffer is required. He assumed that some buffer might be wanted. Because this is a PRO, this can be addressed. It is not a requirement but it is something that the Planning Commission may wish to consider. He thought that this Applicant might want the buffer more than the hotel.

Member Avdoulos asked about the 550-foot walk. Ms. Kapelanski explained that the PRO conditions are all the conditions on the long list attached to the Planning Review. The bullets are just a summary. The City understands that if the Applicant can get permission to discharge into the detention basin to the south, they will provide the extra sidewalk.

Member Avdoulos appreciated the Traffic Review and the intensity of the traffic from this site. The medical office choice was used for a higher traffic count. A gas station would yield about 78 hourly AM trips versus about four for a medical office.

Member Avdoulos said that the intensity of this will be reduced with this PRO, but unfortunately, a gas station coming on board in Farmington Hills defeats this City's idea of reducing traffic along this road. Now there will be big, big traffic problems, right at the bend in the road. He supports the PRO for this site because it gives the City some discretion in maintaining the intensity of this site. Anything more intense would be too much. The Fire Marshal has looked at this plan. There may be some adjustments along the way. The parking is to the south, the widest area of the site. The hotel has done some work and Member Avdoulos suggested that this Applicant provide landscaping that complements the site and the neighboring site. Provide some screening for both the neighbor and the subject project. Enhance the building and allow some visual connection. It almost might be that the landscaping should also go behind the building to create a backdrop so the building doesn't get lost inside the building behind it.

Member Avdoulos appreciated the sketches provided. He thought this was a workable project and a better solution for this site than the car wash previously proposed.

Member Meyer found it fascinating that the PRO would eliminate the Applicant's need to go to the ZBA. He applicated this process as it reduces the hurdles over which an applicant must jump.

Member Burke said there wasn't a lot that can be done with this site. He supported the PRO as he thought it was making the best out of a difficult piece of property. He liked Elevation B.

Member Gutman also thought this was a good solution. He had no elevation preference.

Moved by Member Gutman, seconded by Member Burke:

In the matter of Zoning Map Amendment 18.670 and Planned Rezoning Overlay SP07-22 for Haggerty Road Development, motion to recommend approval to the City Council to rezone the subject property from FS (Freeway Service) to B-3 (General Business) with a Planned Rezoning Overlay, with the following considerations: 1) The Applicant's compliance with all the conditions listed in the Staff and Consultant review letters; for the reason that the Plan is in compliance with the Master Plan for Land Use and Article 34. Section 3402 of the Zoning Ordinance.

DISCUSSION

Ms. Kolb said that City Council would be looking for three items from the Planning Commission: Is the Applicant providing an actual public benefit? Does the Planning Commission offer a recommendation on the PRO Plan itself? Does the Planning Commission have recommendations on the needed variances? She asked that the Planning Commission include information on these items in the motion.

Chair Cassis asked the Applicant about whether he has explored cross access with the neighbor. Mr. Locricchio said they explored it with Mr. Hakim and he had no interest in the concept. Chair Cassis told both the Applicant

NOVI PLANNING COMMISSION HAGGERTY ROAD DEVELOPMENT EXCERPT, SP07-22 AND REZONING 18.670 JUNE 27, 2007, PAGE 4 APPROVED

and Mr. Katzman that the greatest importance here was that the area remain safe as it relates to the designing of the sites along Haggerty. This should be of utmost importance to both this Applicant and Holiday Inn. Mr. Katzman said he was only the architect and he was unaware of any discussions between the two. The Holiday Inn owner is against this building because it will block the view of his property. Mr. Katzman said that as a professional, he understood that a cross access would be beneficial and Holiday Inn would only lose one or two parking spaces. He explained that the owner of the Holiday Inn missed the MDOT auction and therefore could not buy the property.

Chair Cassis said that the Holiday Inn owner must continue to cooperate and not hold missing the chance to purchase this property against its new owner. Chair Cassis asked Mr. Katzman to help with this design. Mr. Katzman said perhaps he could take a copy of the proposal to Mr. Hakim and show him how the cross access could be beneficial to him as well.

Mr. Katzman told Chair Cassis that he thought the building looked like a nice design. Chair Cassis said that this is a nice design, and the Holiday Inn is who is putting up the gas station and increasing the traffic. Expensive gas stations don't generate much profit. Mr. Katzman said he explained to Mr. Hakim that if the gas station were to go in, the lights would have to be toned down so as not to affect the hotel residents. Mr. Katzman said he will talk to Mr. Hakim.

Chair Cassis said that the Planning Commission previously declined a carwash. This proposal with a PRO will result in an office building/service use. Mr. Diffin noted that Elevation B would lend itself more to the service uses.

Mr. Diffin said that the easement is the Buckeye Gas Pipeline Easement. The Applicant has already received approval from them.

Chair Cassis said the public benefits are listed on page five of the Planning Review. There is a tax benefit. There is beautification of the site. There will be improved drainage. There will be a sidewalk installed along Haggerty. There will be a creation of jobs. Certain permitted uses have been excluded. With these benefits, and the other conditions, Chair Cassis supported the plan. He thought this plan would be an improvement and he hoped the two owners could get together and cooperate.

Ms. Kolb asked about a specific recommendation on the PRO Plan and the variance. Member Gutman was asked to improve his motion. Member Gutman added the following, and Member Burke agreed to the changes:

- Planning Commission's favorable recommendation to the City Council of the PRO public benefit offered by the Applicant in its memo, and as indicated in Page 5 of the June 15th Planning Review letter and as provided in the Planning Commission discussion
- The Planning Commission's favorable recommendation to City Council of the PRO Plan
- The Planning Commission's favorable recommendation to City Council of the conditions of the PRO and the Ordinance deviations as identified and detailed on Pages 3 and 4 of the June 15th Planning review letter.

ROLL CALL VOTE ON ZONING MAP AMENDMENT 18.670 AND PRO SP07-22 POSITIVE RECOMMENDATION MOTION MADE BY MEMBER GUTMAN AND SECONDED BY MEMBER BURKE:

In the matter of Zoning Map Amendment 18.670 and Planned Rezoning Overlay SP07-22 for Haggerty Road Development, motion to recommend approval to the City Council to rezone the subject property from FS (Freeway Service) to B-3 (General Business) with a Planned Rezoning Overlay, with the following considerations: 1) The Applicant's compliance with all the conditions listed in the Staff and Consultant review letters; 2) Planning Commission's favorable recommendation to the City Council of the PRO public benefit offered by the Applicant in its memo, and as indicated in Page 5 of the June 15th Planning Review letter and as provided in the Planning Commission discussion; 3) The Planning Commission's favorable recommendation to City Council of the PRO Plan; and 4) The Planning

NOVI PLANNING COMMISSION HAGGERTY ROAD DEVELOPMENT EXCERPT, SP07-22 AND REZONING 18.670 JUNE 27, 2007, PAGE 5 APPROVED

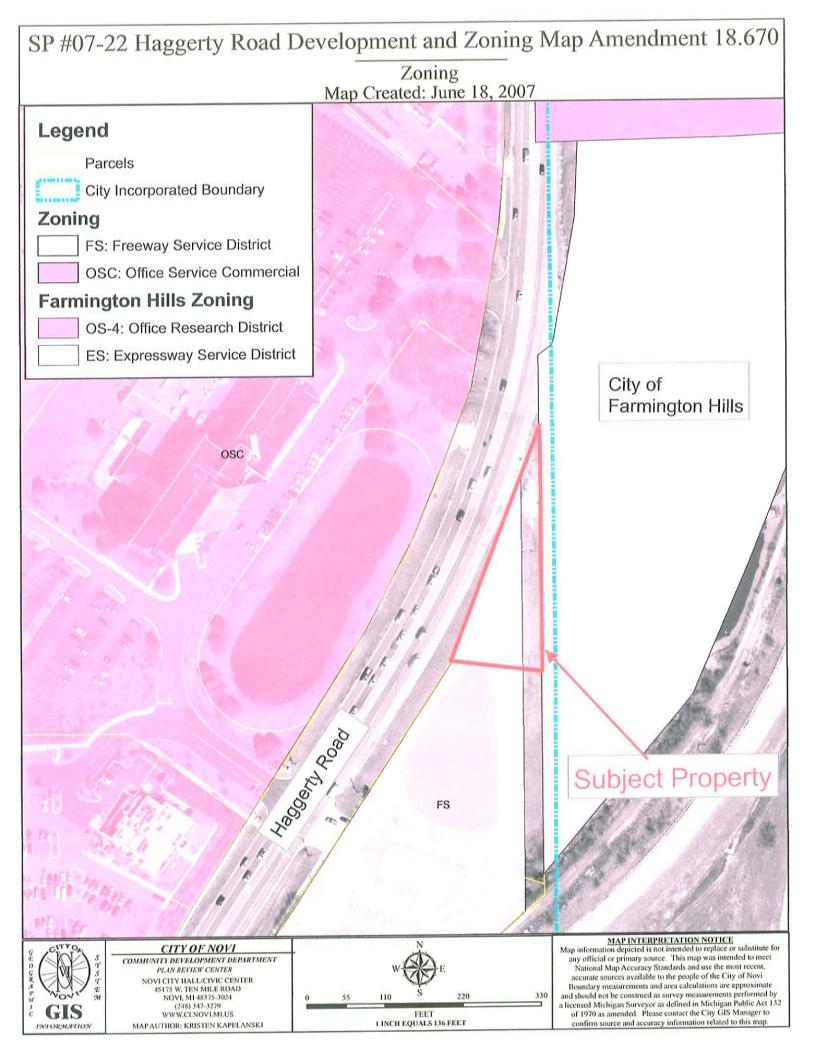
Commission's favorable recommendation to City Council of the conditions of the PRO and the Ordinance deviations as identified and detailed on Pages 3 and 4 of the June 15th Planning review letter; for the reason that the Plan is in compliance with the Master Plan for Land Use and Article 34, Section 3402 of the Zoning Ordinance. *Motion carried 8-0*.

Transcribed by Jane L. Schimpf, July 6, 2007 Date Approved: July 11, 2007 Signature on File Angela Pawlowski, Planning Assistant

Date

MAPS

LOCATION ZONING FUTURE LAND USE NATURAL FEATURES



SP #07-22 Haggerty Road Development and Zoning Map Amendment 18.670 Future Land Use Map Created: June 18, 2007 Legend Parcels City Incorporated Boundary **Future Land Use OFFICE** COMMUNITY COMMERCIAL City of Farmington Hills Subject Property MAP INTERPRETATION NOTICE

Map information depicted is not intended to replace or substitute for any official or primary source. This map was intended to meet National Map Accuracy Standards and use the most recent. CITY OF NOVI COMMUNITY DEVELOPMENT DEPARTMENT PLAN REVIEW CENTER accurate sources available to the people of the City of Novi Boundary measurements and area calculations are approximate and should not be construed as survey measurements performed by a licensed Michigan Surveyor as defined in Michigan Public Act 132 of 1970 as amended. Please contact the City GIS Manager to NOVI CITY HALL/CIVIC CENTER 45175 W. TEN MILE ROAD NOVI, MI 48375-3024 (248) 347-3279 WWW.CLNOVLMLUS FEET 1 INCH EQUALS 136 FEET confirm source and accuracy information related to this map MAP AUTHOR: KRISTEN KAPELANSK

SP #07-22 Haggerty Road Development and Zoning Map Amendment 18.670 Natural Features Map Created: June 18, 2007 Legend Parcels City Incorporated Boundary Wetlands Regulated Woodlands Light Medium Dense City of Farmington Hills Subject Property MAP INTERPRETATION NOTICE

Map information depicted is not intended to replace or substitute for any official or primary source. This map was intended to meet National Map Accuracy Standards and use the most recent, CITY OF NOVI COMMUNITY DEVELOPMENT DEPARTMENT PLAN REVIEW CENTER NOVI CITY HALL/CIVIC CENTER 45175 W. TEN MILE ROAD NOVI, MI 48375-3024 accurate sources available to the people of the City of Novi Boundary measurements and area calculations are approximate and should not be construed as survey measurements performed by a licensed Michigan Surveyor as defined in Michigan Public Act 132 of 1970 as amended. Please contact the City GIS Manager to (248) 347-3279 WWW.CLNOVI.MLUS FEET 1 INCH EQUALS 136 FEET confirm source and accuracy information related to this map MAP AUTHOR: KRISTEN KAPELANSKI